GREATER TZANEEN MUNICIPALITY



INTEGRATED
DEVELOPMENT
PLAN 2017-2022

VISION

"A Green, Prosperous and United Municipality that Provides Quality Services To All"



DRAFT IDP 2017/18

Contents	raye
TABLE OF CONTENT	2-5
ACRONYM AND ABREVIATIONS	6-8
MAYOR'S FOREWORD	12
WATOR'S FOREWORD	12
EXECUTIVE SUMMARY	13
PLANNING FRAME WORK	14-27
POWERS AND FUNCTIONS	27-28
STRATEGIC INTENT OF THE GREATER TZANEEN MUNICIPALITY	. 9
PREPARATORY PHASE	14 27
FILE ANATON I FILAGE	14-21
ANALYSIS PHASE	.9-182
KPA 1: SPATIAL RATIONALE	39
NI A I. OI AIIAE NATIONALE	33
Spatial Rationale	39-51
Environmental Health Management	51-56
KPA 2: BASIC SERVICES AND INFRASTRUCTURE DEVELOPMENT	57-101
Water and Sanitation	57-61

Roads and Stormwater	71-74
Waste Management	74-81
Public Transport	81-85
Human Settlement	85-87
Education	99-101
Health	99-101
Safety and Security	90-92
Disaster Management	92-93
Sport, Arts, Culture and Cemeteries	94-98
Library Services	99-101
KPA 3: LOCAL ECONOMIC DEVELOPMENT	101-114
Local Economic Profile	103-107
Tourism	107-108
Agriculture	108-110
GTEDA	111-113
KPA 4: GOOD GOVERNANCE AND PUBLIC PARTICIPATION	114-128
Public Participation	114-115

Special Programmes	116-118
Internal Audit	118-119
Risk Management	119
KPA 5: FINANCIAL VIABILITY AND MANAGEMENT	122-127
Overview of Budget Funding	1122-123
Grants Allocation	124
Operating and Expenditure Budget for	124-125
Property Valuation rates tarrifs and other charges	125
Financial Challenges	127
KPA 6: MUNICIPAL TRANSFORMATION AND ORGANIZATIONAL DEVELOPMENT	128-135
Legislative and Policy Requirement	128
Type of Municipality	128
Powers and Functions	128-129
Organizational Structure	129-131
Human Resource Management	128-133
Administration and Record Management	134

SWOT Analysis	135
COMMUNITY NEEDS	136-182
STRATEGIES PHASE	.183 - 219
Developing of the Strategic Blueprint	183
Vision, Mission and Values	
Key Strategic Thrusts	184
IDP Strategic Objective Map	185
Alignment of National, Provincial and Local Government Strategic Objectives	186
The Strategic Map and the Balance Scorecard	187
Balance Scorecard Perspective	187
Alignment of Perspective and Strategic Objectives	187-188
Results, Indicators and Projects	188
Strategic Balanced Scorecard	188 - 206
Operational Strategies	206-219
PROJECT PHASE	220-263
INTEGRATION PHASE	264-302
APPROVAL PHASE	302

ACRONYM AND ABREVIATION

ABET Adult Basic Education and Training

AG Auditor General

CASP Comprehensive Agricultural Support Programme

CBD Central Business District

CDF Community Development Facilitator

CDW Community Development Workers

CFO Chief Financial Officer

CS Community Services

COGHSTA Cooperative Governance, Human Settlement and Traditional Affairs

COGTA Cooperative Governance and Traditional Affairs

DBSA Development Bank of Southern Africa

DGP District Growth Point

DORA Division of Revenue Act

DoRT Department of Roads and Transport

DSAC Department of Sport, Arts and Culture

DWA Department of Water Affairs

EAP Employee Assistance Programme

EE Electrical Engineering

EECF Employment Equity Consultative Forum

ELMDP Executive Leadership Municipal Development Programme

EPWP Extended Public Works Programmes

ES Engineering Services

EXCO Executive Committee

FIFA Federation of Internationale de Footbal Association

Geographic Information System

GDP Gross Domestic Product

GTEDA Greater Tzaneen Economic Development Agency

GTTA Greater Tzaneen Tourism Association

GTM Greater Tzaneen Municipality

HCRW Health Care Risk Waste

HIV Human Immunodeficiency Virus

HR Human Resource

HRD Human Resource Development

IDC Industrial Development Cooperation

IDP Integrated Development Plan

IGR Intergovernmental Relation

INEP Integrated National Electrification Programme

IPMEF Integrated Performance Management and Evaluation Framework

KV Kilovolts

LED Local Economic Development

LEDET Economic Development, Environment and Tourism

LEGDP Limpopo Employment, Growth and Development Plan

LRAD Land Redistribution for Agricultural Development

LUMS Land Use Management Scheme

MDM Mopani District Municipality

MFMA Municipal Finance Management Act

MFMP Municipal Finance Management Programme

MGP Municipal Growth Point

MIG Municipal Infrastructure Grant

MIS Management Information System

MM Municipal Manager

MPAC Municipal Public Accounts Committee

MOU Memorandum of Understanding

MTAS Municipal Turnaround Strategy

MTEF Medium Term Expenditure Framework

MVA Mega Volt Ampere

NDP National Development Plan

NDPG Neighbourhood Development Partnership Grant

NERSA National Energy Regulator of South Africa

NT National Treasury

OHS Occupational Health and Safety

PED Planning and Economic Development

PGP Provincial Growth Point

PFMA Public Finance Management Act

PT Provincial Treasury

PTO Permission to occupy

RDP Reconstruction and Development Programme

RHIG Rural Household Infrastructure Grant

SANS South African National Standard

SALGA South African Local Government Association

SALGBC South African Local Government Bargaining Council

SAPS South African Police Service

SAQA South African Quality Assurance

SCADA Supervisory Control and Data Acquisition

SEDA Small Enterprise Development Agency

SETA Sector Education and Training Authority

SDBIP Service Delivery and Budget Implementation Plan

SDF Spatial Development Framework

SMME Small medium and micro-sized enterprises

VCT Voluntary Counselling and Testing

VEP Victims Empowerment Programme

WSP Workplace Skills Plan

Vision:

"A Green, Prosperous and United Municipality that Provides Quality Services to All"

Mission Statement

The Greater Tzaneen Municipality is committed to provide quality services to its community by:

- Promoting social and economic development;
- Providing and maintaining sustainable services;
- Ensuring efficient and effective utilization of all available resources;
- Ensuring Promoting Environmental sustainability;
- Promoting effective stakeholder and community participation."

Values:

- Commitment
- Integrity
- Accountibility
- Innovation
- Professionalism
- Transparency
- Consultation

LIST OF TABLES Pages

- 1. Powers and functions
- 2. Institutional arrangements
- 3. Phases of the IDP
- 4. Mopani District IDP Framework
- 5. IDP/ BUDGET Process Plan 2016/2017
- 6. Performance Management2016/2017
- 7. Population and households per ward
- 8. Statistics per Language GTM
- 9. GTM income levels
- 10. Annual household income
- 11. Highest education level
- 12. Proposed settlement cluster for the GTM area
- 13. Dominating Industry activities within Mopani
- 14. Energy usage for heating by municipalities
- 15. Water sources, quality and water services infrastructure
- 16. Water sources
- 17. Financial summary
- 18. List of major roads within the district
- 19. Provincial and District roads services levels
- 20. Backlog level of waste management, plans and cost for 3years
- 21. Minibus and Taxi facilities
- 22. List of Mopani circuit offices
- 23. Statistics information on crime
- 24. GTM Major Disaster risks

25

- 26. Labour force estimates for Mopani District and Greater Tzaneen Municipality
- 27. Gross value added at basic prices per sector in MDM
- 28. Gross value added at basic prices per sector in GTM
- 29. Employment status by gender in GTM 2013/2014
- 30. Summary of 2007 GTM thrusts and programmes
- 31. Social and environmental challenges
- 32. Tourism development challenges
- 33. SWOT analysis for Local Agriculture
- 34. Members of MPAC
- 35. Needs and challenges of the Youth & Children
- 36. Needs and challenges of Disabled persons
- 37. Needs and challenges of women and aged
- 38. Types of disability and Stats info
- 39. Employment Equity Representation
- 40. GTM Vacancy rate

LIST OF GRAPHS

- 1. GTM Population
- 2. GMT gender heads of households
- 3. GTM age of households heads
- 4. GTM employment status
- 5. Disability prevalence
- 6. Marital Status info
- 7. Self care info
- 8. GTM Settlement pattern
- 9. The scope of practice for Environmental Health
- 10. Average % of food handling premises per inspection area
- 11. Blue drop certification
- 12. Households access to Energy or fuel lighting
- 13. Organogram

MAPS

GTM Space economy

PICTURES

- 1. Greater Tzaneen Municipality Mayor Mangena Maripe Godfrey
- 2. Municipal Manager Monakedi Selemo Republic

FOREWORD BY THE MAYOR

EXECUTIVE SUMMARY BY THE MUNICIPAL MANAGER

Mr. S.R. Monakedi Municipal Manager

1. PLANNING FRAMEWORK

1.1. Introduction

The Integrated Development Plan (IDP) process is a process through which the municipalities prepare strategic development plans for a five-year period. An IDP is one of the key instruments for local government to cope with its new developmental role and seeks to arrive at decisions on issues such as municipal budgets, land management, promotion of local economic development and institutional transformation in a consultative, systematic and strategic manner. In order to ensure certain minimum quality standards of the IDP Review process and proper coordination between and within spheres of government, municipalities need to prepare IDP review process plan and formulate budget to implement the IDP.

1.2. Legislative Background

The preparation of the IDP and Budget processes are regulated by the Municipal Systems Act, No 32 of 2000 and the Municipal Finance Management Act, No 56 of 2003. This is to ensure certain minimum quality standards of the integrated development planning and budget process and proper coordination between and within the spheres of government.

As the IDP is a legislative requirement it has a legal status and it supersedes all other plans that guide development at local level. The Municipal Systems Act, No 32 of 2000 (as amended) and the Municipal Finance Management Act, No 56 of 2003 confer the responsibility on the Executive Mayor to provide political guidance over the budget process and the priorities that must guide the preparation of the annual budgets.

In terms of section 53 of the Municipal Finance Management Act the Mayor must also coordinate the annual revision of the integrated development plan in terms of section 34 of the Municipal Systems Act and the preparation of the annual budget, and determine how the integrated development plan is to be taken into account or revised for the purpose of the budget. The Municipal Systems Act further requires the following regarding the IDP process:

Chapter 5 and Section 25 (1) of the Municipal Systems Act (2000) indicate that:

Each municipal council must, within a prescribed period after the start of its elected term, adopt a single, all inclusive and strategic plan for the development of the municipality which:

- a. Links integrates and coordinates plans and takes into account proposals for the development of the municipality;
- b. Aligns the resources and capacity of the municipality with the implementation of the plan;
- c. Complies with the provisions of this Chapter; and
- d. Is compatible with national and provincial development plans and planning requirements binding on the municipality in terms of legislation.

In terms of the core components of the integrated development plan, Chapter 5 and Section 26 of the Municipal Systems Act (2000) indicate that:

An integrated development plan must reflect a:

- a. The municipal council's vision for the long term development of the municipality with special emphasis on the municipality's most critical development and internal transformation needs;
- b. An assessment of the existing level of development in the municipality, which must include an identification of communities which do not have access to basic municipal services;
- c. The council's development priorities and objectives for its elected term, including its local economic development aims and its internal transformation needs:
- d. The council's development strategies which must be aligned with any national and provincial sectoral plans and planning requirements binding on the municipality in terms of legislation;
- e. A spatial development framework which must include the provision of basic guidelines for land use management system for the municipality;

- f. The council's operational strategies;
- g. Applicable disaster management plans;
- h. A financial plan, which must include a budget projection for at least the next three years; and
- i. The key performance indicators and performance targets determined in terms of section 41.

Section 27 stipulates that:

- 1. Each district municipality, within a prescribed period after the start of its elected terms and after following a consultative process with the local municipalities within its area, must adopt a framework for integrated development planning in the area as a whole;
- 2. A framework referred to in subsection (1) binds both the district municipality and the local municipalities in the area of the district municipalities;
- 3. The framework must ensure proper consultation, co-ordination and alignment of the IDP Process of the district municipality and the various local municipalities.

1.3. Alignment between IDP, Budget and PMS

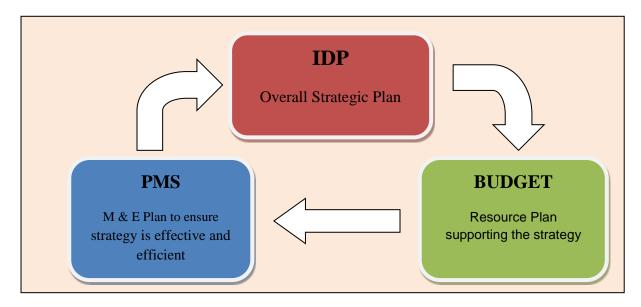
In terms of the Municipal Systems Act, municipalities are required to prepare organisational performance management system that must be linked to the IDP. Tremendous progress has been made with the process of aligning the IDP, Budget and Performance Management System (PMS). Every endeavour is made in the 2010-11 financial year to link and integrated these three processes to an even greater extent through the Process Plan. It should however, be noted that the PMS on its own requires an in-depth process comparable to that of the IDP.

Such PMS is tightly linked and guided by the IDP and Budget processes. The PMS process will address the following issues:

- Alignment of the PMS, Budget and IDP processes;
- Implementation of individual performance management system at managerial level.

The IDP, performance management systems (PMS) and budget are all components of one overall development planning and management system. The IDP sets out what the municipality aims to accomplish, how it will do this. The PMS enables the municipality to check to what extent it is achieving its aims. The budget provides the resources that the municipality will use to achieve its aims. As indicated earlier, every attempt has been made in this process plan to align the IDP and PMS formulation and/or review, and the budget preparation process.

The linkages of the three processes are summarized in the following diagram:



1.4. Basis for the IDP Review Process

1.4.1 National Planning Context

Greater Tzaneen Municipality take cognizance of the fundamental challenges facing the country as a whole and the electoral mandate for the next four years. The ruling party identified the following five priority areas:

- Creation of decent work and sustainable livelihoods;
- Education
- Health
- Rural development, food security and Land reform, and
- The fight against crime and corruption

Alignment of our national programmes and plans with our IDP becomes very important. Closer interact and cooperation between the three spheres of government is critical during the planning process.

1.4.2 Provincial Planning Context

After the April 2014 General Elections, Limpopo Provincial Government embarked on a process to align our growth and development direction to conform with the objectives and priorities of the manifesto of the ruling party.

The Limpopo Development Plan was the developed to guide the provincial planning for the next five vears

The LDP contextualized ten priority areas as contained in the Medium Term Strategic Framework (MTSF) as follows:

- Ensuring more inclusive economic growth, decent work and sustainable livelihoods;
- Economic and social infrastructure;
- Rural Development, food security and land reform;
- Access to quality education;
- Improved health care;
- Fighting crime and corruption;
- Cohesive and sustainable communities;
- Creation of a better world and better Africa
- Sustainable resource management and use, and
- A developmental state, including improvement of public services

Consideration will have to be given to the above provincial LDP priorities throughout our IDP process.

1.4.3 Local Planning Context

At local level, a number of fundamental issues impact on the planning processes of the Greater Tzaneen Municipality. The national priorities, NDP, LDP and District Growth and Development Summit are key plans to be considered by our municipality in the process of planning.

Community Based Planning (CBP) is also going to be a very important tool towards enhancing community participation in the 2016/2022 IDP process. This is profound important to ensure that our IDP repsonds to the issues raised by our communities

1.4.4 Internal Institutional Arrangements for the IDP Process

Structure	Composition	Responsibilities
1. Council	Members of Council	 Final decision making structure on the IDP, Budget and PMS
		 Consider and approve the IDP, Budget and PMS Process Plan
		 Approval of the Reviewed IDP, Budget and SDBIP
		 Monitors the conclusion of management performance agreements
2. Executive Committee	Executive Committee	Manage the drafting of the IDP, Budget and
	members	PMS Process Plan Co-ordinate the annual revision of the IDP,
		Budget and PMS in terms of section 34 of the Municipal Systems Act
		 Monitoring of the IDP, Budget and PMS
		process.
		 Assign responsibilities in this regard to the Municipal Manager
		 Make recommendations to Council for the adoption and approval of the Draft and Final
		IDP and Budget.
3. Municipal Public Accounts	Members of MPAC	❖ To monitor the implementation of the IDP and
Committee		Budget; To ensure accountability on non compliance
4. Municipal Manager	Municipal Manager	 ❖ Accounting Officer on the management of the
		IDP, Budget and PMS process
		Identify and appoint officials in charge of different roles.
		 Ensure that the contents of the IDP, Budget and
		PMS satisfy the legal requirements and the
		requirements as stipulated by various legal statutes.
		 Ensure that all relevant stakeholders are
		appropriately involved in the drafting of the IDP,
		Budget and PMS. Submission of draft SDBIP to the Mayor within
		14 days after approval
		The submission of the Annual Financial
		Statements to the AG within two months after the end of the Financial Year.
		 Submission of the Draft and Final IDP to
		COGHSTA and Treasury within 10 days after
5. IDP and PMS Officers	- IDP Officer	approval Day to day management of the IDP and PMS
		process
	- PMS Officer	Ensure that the contents of the IDP and PMS and the local requirements and the
		satisfy the legal requirements and the requirements of the District Framework
		 Consolidate inputs from various stakeholders to
		the IDP and PMS Provide secretariat and administrative support
		to all relevant meetings
6. Directors/Managers/Officials	- Municipal manager	 Directors, with the assistance of Managers and
	Directors	officials, will be responsible for coordination and submission of departmental inputs for all phases
	- Directors	of the IDP, Budget and PMS
	- Managers	 Reporting progress with regard to project
		implementation

Structure	Composition	Responsibilities
	- IDP/PMS Officers	 Provision of relevant technical and financial information for budget preparation.
7. IDP Steering Committee	 - Municipal Manager (Chairperson) - Directors - Managers - IDP & PM Officers - National and Provincial Departments 	 Serve as a working committee of the IDP, Budget and PMS Ensure integration between the IDP, PMS and Budget by adhering to process plan Ensure alignment with Provincial Departments and District Municipality plans
8. IDP Representative Forum	- Members of Council - Senior Municipal Official - Traditional Authorities - Ward Committee Representatives - NGO's and CBO's - State Owned Enterprises - National and Provincial Departments - Youth, Women and Disability organisations	 Provide an organizational mechanism for discussion, negotiation and decision-making between the stakeholders inclusive of all spheres of governance; Ensure communication between all the stakeholder representatives inclusive of all spheres of governance and Monitor the performance of the planning and implementation process.

Table 1: Institutional arrangements

1.5. Process Overview

1.5.1 Phases of the IDP

Phase 0: Planning

During Phase 0 of the IDP the municipality have to develop an IDP Process Plan that is in line with the District IDP Framework. All organizational arrangements for the development of the IDP should be put in place during this phase.

Phase 1: Analysis

The Analysis phase is aimed at establishing the current developmental status of the municipal area. This will be done by comparing community needs with statistical information that is available to be able to identify priority areas, jointly with the community.

Phase 2: Strategies

During the Strategies phase the developmental priorities identified during the analysis are used as the basis for developing a vision and a mission for the municipality. Thereafter strategic objectives and strategies are developed to ensure that the vision is achieved.

Phase 3: Projects

During the Projects phase projects are identified in line with the strategies developed during phase 2. These projects have to be prioritized.

Phase 4: Integration

During the integration phase all sector plans and programmes are developed e.g. Spatial Development Framework. Only summaries of these sector plans are included in the IDP document.

Phase 5: Approval.

During the Approval phase of the IDP the IDP document has to be advertised for 21 days to enable all stakeholders and members of the public to give inputs. Thereafter the IDP has to be adopted by council before the start of the new fiscal year

Table 2: Phases of the IDP

1.6. Mopani District Municipality IDP Framework for July 2016 – June 2017

IDP PHASES	TIME FRAMES
Preparatory phase	By the 31 st August 2016
Analysis Phase	By the 30 th September 2016
Strategies Phase	By the 31 st October 2015
Project Phase	By the 30 th November 2016
Integration Phase	By the 31 st January 2016
Approval Phase (Draft IDP/BUDGET)	By the 31 st Mach 2017
Approval Phase (Final IDP/ BUDGET)	By the 30 th May 2017

Table 3: Mopani District Municipality IDP Framework

8. IDP, BUDGET PROCESS PLAN.

8.1. IDP and Budget Time Table for July 2016 - June 2017

TARGET DATES	ACTIVITIES	CONVENER	STAKEHOLDERS
	Plannir	ng Phase	
July - August	Development of the IDP, Budget and PMS Process Plan	IDP Office	IDP, Budget and PMS Offices
10 Aug 2016	IDP Steering Committee (Process Plan and Vision 2030)	MM	MM, Directors and Managers, Sector Departments
19 Aug 2016	Executive Committee (Process Plan and Vision 2030)	Mayor and EXCO	Mayor, EXCO, Speaker, Chief Whip, MM, Directors and Managers
19 Aug 2016	Briefing Councillors (Process Plan and Vision 2030)	Mayor and EXCO	Mayor, EXCO, Speaker, Chief Whip, MM, Directors and Managers, All Councillors.
23 Aug 2016	Rep Forum meeting (Process	Mayor and EXCO	Mayor, EXCO, Speaker, Chief Whip, MM, Directors, Managers and

TARGET DATES	ACTIVITIES	CONVENER	STAKEHOLDERS
	Plan)		external stakeholders, Sector Departments.
25 Aug 2016	Finance Cluster meeting (Process Plan)	Cluster Chairperson and CORP	Finance Cluster Committee
30 Aug 2016	Table the Process Plan to Council	Mayor	Members of Council
	Analys	is Phase	
July- August 2016	Ward needs analysis	Ward Cllrs	Community stakeholders
August 2016	Cluster meetings — Priority needs	Cluster Chairpersons	Cluster chairperson, Ward Cllrs and ward committee members)
02 Sep 2016	IDP Steering Committee (Analysis Phase)	MM	MM, Directors and Managers
15 Sep 2016	Executive Committee (Analysis Phase)	Mayor and EXCO	Mayor, EXCO, MM, Directors and Managers
20 Sep 2016	Briefing Councillors (Analysis Phase)	Mayor and EXCO	Mayor, EXCO, MM, Directors and Managers
22 Sep 2016	Rep Forum meeting (Analysis Phase presentation)	Mayor and EXCO	Mayor, EXCO, All Councillors, Senior officials, Sector Dept. NGO's, Ward Committees etc.
	Strategi	ies Phase	
02 Sep 2016	Review Financial position	CFO	MM & Directors
15 Sep 2016	Draft initial allocations to functions: Budget	CFO	MM & Director
17 Sep 2016	IDP Steering Committee (Preparation for the Strategic Session)	MM	MM, Directors and Managers, Sector Departments
12-14 Oct 2016	IDP/Budget/PMS Strategic Planning Session	Mayor and MM	Mayor, Speaker, EXCO, All Cllrs, MM, Directors, Managers and

TARGET DATES	ACTIVITIES	CONVENER	STAKEHOLDERS
			external stakeholders
19 Oct 2016	Start preparing draft budget and plans for the next 3 years	All Directors	MM, Directors and Managers
20 Oct 2016	IDP Steering Committee (Strategies Phase presentation)	MM	MM, Directors and Managers and Sector Departments
22 Oct 2016	Executive Committee (Strategies Phase presentation)	Mayor and EXCO	Mayor, EXCO, MM and Directors
25 Oct 2016	Briefing Councillors Strategies Phase presentation)	Mayor and EXCO	Mayor, EXCO, All Cllrs, MM, Directors and Managers
29 Oct 2016	Rep Forum meeting (Strategies Phase)	Mayor and EXCO	Mayor, EXCO, All Councillors, Senior officials, Sector Dept. NGO's, Ward Committees etc.
	Projec	t Phase	
TARGET DATES	ACTIVITIES	CONVENER	STAKEHOLDERS
1-30 October 2016	Preparations and submission of 3 - 5 Years proposed Projects	All Directors	Directors, Managers and all officials
12 Nov 2016	IDP Steering Committee (Project Phase — Internal projects)	MM	MM, Directors and Managers and Sector Departments.
15 Nov 2016	Executive Committee (Project Phase — Internal projects)	Mayor and EXCO	Mayor, EXCO, MM and Directors
15 Nov 2016	Briefing Councillors (Project Phase-Internal Projects)	Mayor and EXCO	Mayor, EXCO and Councillors
12 Jan 2017	Submit 6 months actual figures to Directors	CFO	MM & Directors
19 Jan 2017	IDP Steering Committee (Project Phase- External Projects)	MM	MM, Directors and Managers and Sectors Departments
09 Feb 2017	Budget Steering Committee meeting to Discuss 2017/18 Draft Budget and 2016/17 Adjustment	Chairperson of Budget Steering	Budget Steering Committee

TARGET DATES	ACTIVITIES	CONVENER	STAKEHOLDERS
	Budget.	Committee	
14 Feb 2017	Executive Committee (Project Phase — External projects)	Mayor and EXCO	Mayor, EXCO, MM and Directors
14 Feb 2017	Briefing Councillors (Project Phase-External Project)	Mayor and EXCO	Mayor, EXCO and Councillors
25-27 Jan 2017	*Adjustment Budget meetings with Directors and Managers *Draft Budget meetings with Directors and Managers	CFO	Directors & Managers
1 Feb 2017	Submit Adjustment Budget Requests to CFO and MM for consideration	CFO (Manager Financial Services)	CFO & MM
06 Feb 2017	Finalise Adjustments, Discussed on Directors meeting	CFO	MM,CFO & Directors
06 February 2017	Present adjustments to be included in Adjustment Budget (Budget Steering Committee)	CFO	Mayor, Speaker, Finance Chairperson, MM & CFO
February 2017	Draft Adjustment Budget	CFO	Mayor, EXCO, MM and Directors
25-27 Jan 2017	Budget request submitted to Chief Financial Officer and MM	Directors	CFO
18 Feb 2017	Finalize detailed IDP projects, PMS and Sector plans for next 3 years.	CFO, Managers, Financial Services	MM, Directors & Managers
18 Feb 2017	Rep Forum meeting (Project Phase)	Mayor and EXCO	Mayor, EXCO, All Councillors, Senior officials, Sector Dept. NGO's, Ward Committees etc.
16 Feb 2017	Approval of adjustments by Budget Steering Committee	Budget Steering Committee	Budget Steering Committee
22 Feb 2017	*Finalise adjustment Budget	CFO (Manager	CFO

TARGET DATES	ACTIVITIES	CONVENER	STAKEHOLDERS	
	Report and present to Budget	Financial services &		
	steering committee	Rep		
	*Submit Budget Requests to			
	Budget Steering Committee.			
	Finalise projects to be included in the Draft Budget			
23 Feb 2017	Finance cluster meeting to	Cluster Chairperson	Finance Cluster Committee	
	Discuss Adjustment Budget			
28 Feb 2017	Special EXCO and Council to	Mayor & EXCO	EXCO and All Councillors	
	adopt Adjustment Budget			
	Integrati	ion Phase		
TARGET DATES	ACTIVITIES	CONVENER	STAKEHOLDERS	
07 March 2017	IDP Steering Committee	MM	MM, Directors and Managers and	
	(Integration Phase and Draft IDP)		Sector Departments	
09 March 2017	Executive Committee meeting	Mayor and EXCO	Mayor, EXCO, MM and Directors	
	(Integration Phase and Draft IDP)			
09 March 2017	Briefing Councillors (Integration	Mayor and EXCO	Mayor, EXCO, MM and Directors	
	Phase and Draft IDP)			
16 March 2017	Present Draft Budget to Budget	CFO	Budget Steering Committee	
	Steering Committee			
20 March 2017	Finalise Draft Budget Report and	CFO, Manager	CFO	
	Schedules	Financial Services		
17 March 2017	Rep Forum meeting (Integration	Mayor	Mayor, EXCO, All Councillors, Senior	
	and Draft IDP)		officials, Sector Dept. NGO's, Ward	
			Committees etc.	
21 Mar 2017	Finance Cluster meeting	Cluster Chairperson	Finance Cluster Committee	
	(Integration and Draft IDP and	and CORP		
	Approval Phase			
22 Mar 2017	Special EXCO & Council Adopts	Mayor and EXCO	EXCO and All Councillors	
	<u> </u>			

TARGET DATES	ACTIVITIES	CONVENER	STAKEHOLDERS
	the Draft IDP & Budget		
April 2017	Public Participation	PPP, IDP & Budget	Community and Stakeholders
	On Draft IDP and Budget		
07 April 2017	Publish Preliminary Budget and Draft IDP in newspapers and make it available on Councils website	CFO	Communication
07 April 2017	Submit Draft IDP and Budget to National Treasury, Provincial Treasury, COGHSTA and Mopani District Municipality	CFO	National Treasury, Provincial Treasury, COGHSTA and Mopani District Municipality
10 May 2017	IDP Steering Committee (Final IDP and Budget)	MM	MM, Directors and Managers and Sector Departments
12 May 2017	Briefing EXCO and Councillors (Final IDP and Budget)	Mayor and EXCO	Mayor, EXCO, MM, Directors and Managers
18 May 2017	Representative Forum Meeting (Final IDP and Budget)	Mayor and EXCO	Mayor, EXCO, All Councillors, Senior officials, Sector Dept. NGO's, Ward Committees etc.
19 May 2017	Present final Budget to Budget Steering Committee	CFO	Budget Steering Committee
22 May 2017	Finance Cluster meeting (Submit Final IDP/Budget changes to finance Study Group for consideration	Cluster Chairperson and CORP	Finance Cluster Committee
25 May 2017	Special EXCO and Council to approve Final Budget and IDP	Mayor and EXCO	EXCO and All Councillors
26 May 2017	Publish final Budget and IDP in newspaper and Website	IDP, Communication	Communities
29 May 2017	Submit IDP and Budget to National Treasury, Provincial Treasury, DPLG and Mopani	MM & CFO	IDP Officer and Budget Manager

TARGET DATES	ACTIVITIES	CONVENER	STAKEHOLDERS
	District Municipality		

Table 4: IDP/Budget process plan 2015/ 2016

8.2 Performance Management Calendar for July 2016-June 2017

Qtr.	Activity	Due Date	Responsible Agent
	Place current year SDBIP on the website	1-Jul	PMO
	Current year SDBIP Delivered to NT, PT & CoGHSTA	4-Jul	PMO
	B2B statistical report for June submitted to CoGTA	8-Jul	PMO
	Back to Basics Action Plan revised and submitted to CoGHSTA	8-Jul	Directors
	Annual Performance Agreements for MM & Directors signed	8-Jul	PMO
	Annual Performance Agreements for MM & Directors on website	15-Jul	РМО
	4th Qtr. SDBIP Electronic reporting System closure	18-Jul	Directors
1	Individual Performance Reporting System Closure	18-Jul	Directors
	Draft Annual Performance Report circulated to Directors	5-Aug	PMO
	B2B statistical report for July submitted to CoGTA	10-Aug	PMO
	Draft Annual Performance Report presented to Audit Committee	25-Aug	PMO
	Annual Performance Report presented to Council	30-Aug	ММ
	Annual Performance Agreements for MM & Directors submitted to Council	30-Aug	ММ
	Annual Performance Report submitted to AG & COGHSTA	31-Aug	РМО
	B2B statistical report for Aug submitted to CoGTA	9-Sep	PMO
	Annual Performance Assessments (MM & Directors)	12-16 Sept	MM & Directors
	Annual Performance Report presented to Representative Forum	30-Sep	Mayor
	Annual Employee Assessment report to Council	30-Sep	Directors
	B2B statistical report for Sept submitted to CoGTA	10-Oct	PMO
2	1st Qtr. SDBIP Electronic reporting System closure	17-Oct	Directors
	1st Qtr. Individual Performance Reporting System Closure	17-Oct	Directors
	Circulate Annual Report template to Directors	4-Nov	PMO

Qtr.	Activity	Due Date	Responsible Agent
	1st Quarter Informal assessments: MM assessing Directors	11-Nov	Mayor & MM
	B2B statistical report for Oct submitted to CoGTA	10-Nov	PMO
	1st Quarter SDBIP Report to Council	29-Nov	MM
	1st Quarter SDBIP Report to Rep Forum	30-Nov	Mayor
	B2B statistical report for Nov submitted to CoGTA	9-Dec	PMO
	B2B statistical report for Dec submitted to CoGTA	10-Jan	PMO
	2nd Qtr. SDBIP Electronic Reporting System Closure	16-Jan	Directors
	2nd Qtr. Individual Performance Reporting System Closure	16-Jan	Directors
	Draft Annual Report ready for Audit Committee	13-Jan	Directors
3	Mid-year Performance Report (SDBIP) to Council & COGHSTA, AG, PT & OP	25-Jan	Directors
	Draft Annual Report to Council	31-Jan	Directors
	Annual Report on Website & circulated to public	5-Feb	IT, PPP
	Annual Report submitted to COGHSTA, AG, PT & MDM	7-Feb	PMO
	Advertise Draft Annual Report for public comments	7-Feb	МРАС
	B2B statistical report for Jan submitted to CoGTA	10-Feb	PMO
	Adjustments to SDBIP completed	28-Feb	PMO
	Audit on Mid-year Assessment PoEs concluded	19-Feb	Internal Audit
	Mid-year 2nd Qtr. SDBIP Report to Council	28-Feb	ММ
	Mid-year Performance Report on website	28-Feb	PMO
	Mid-year Performance Report to REP Forum	26-Feb	Mayor
	Adjusted SDBIP to Council along with budget	28-Feb	Directors
	Adjusted SDBIP advertised for the public to note	7-Mar	PMO
	Mid-year Performance Assessments (MM & Directors)	7-10 Mar	MM & Directors, AC
	B2B statistical report for Feb submitted to CoGTA	10-Mar	PMO
	Mid-year Employee Assessment report to Council	31-Mar	PMO
	Oversight Report on Final Annual Report to Council	31-Mar	МРАС
	Annual Report & Oversight report to COGHSTA, AG & PT	7-Apr	МРАС

Qtr.	Activity	Due Date	Responsible Agent
	Annual Report & Oversight report placed on website	7-Apr	МРАС
	B2B statistical report for Mar submitted to CoGTA	8-Apr	PMO
	3rd Qtr. SDBIP Electronic Reporting System Closure	17-Apr	Directors
	3rd Qtr. Individual Performance Reporting System Closure	17-Apr	Directors
4	3rd Quarter Informal Employee Assessment: MM to assess Directors	10-May	Mayor & MM
	B2B statistical report for April submitted to CoGTA	10-May	PMO
	3rd Quarter SDBIP to Council	31-May	ММ
	3rd Quarter Performance Report to REP Forum	31-May	Mayor
	Draft SDBIP ready (submitted to Council with final budget)	31-May	PMO
	B2B statistical report for May submitted to CoGTA	9-Jun	РМО
	Draft Performance Agreements to Mayor	14-Jun	ММ
	SDBIP (next financial year) approved by Mayor	30-Jun	PMO

Table 5: Performance Management process Plan 2016/2017

1.9. Implimentation of the IDP, Budget and PMS Process Plan for 2016/17

The Process Plan did not unfold as initially adopted by Council in August 2016. The main challenges remain the postponement of meetings due to inavailbilty of key stakeholders. The other important issu to note was the election of new Council on 3 August 2016. This process further delayed the implementation of the Strategies phase particularly the Strategic Planning session that only took place in December as opposed to October. The Budget processes were also delayed due to the late conclusion of the subsequent project phase. The PMS was however implemented as planned except to the issues raised above. However we have been able to table the draft IDP before end of March 2016 if we conclude the remaining activities.

The summary of implimentation key timeframe is as follows:

IDP Phases	Planned Date	Implimented Date

Preparatory phase	By the 30 st August 2016	30 th August 2016
Analysis Phase	By the 22 nd September 2016	06 th October 2016
Strategies Phase	By the 29 th October 2016	06 th February 2017
Project Phase	By the 28 th February 2017	24 th March 2017
Integration Phase	By the 09 st March 2017	24 th March 2017
Approval Phase (Draft IDP/BUDGET)	By the 22 nd Mach 2017	31 st March 2017
Approval Phase (Final IDP/ BUDGET)	By the 25 th May 2017	th May 2017

1.9.1 Public Participation Outcome

Public Participation place for 2016/17 will take place during April 2017. As usuall we will be doing the Public participation in all the 35 Wards of Greater Tzaneen Municiplaity. The 2015/16 Public Participation unfolded as follows. After the adoption of the Draft IDP and Budget on the 14th of March 2016, the draft was placed on our website for public comments. The Public participation programme was advertised in the media which invited communities to come to the community engagement meetings. Our municipality has done Public participation in all the 34 wards. 27 wards managed to have their meetings successfully. Interested groups also commented by writing letters to the Office of the Speaker. The public participations highlighted the following top needs:

- Water
- Grading of Internal streets and streets to graveyards
- Borehole installations and refurbishments
- Grading and maintenance of sports and recreation facilities
- Renovations of schools
- · Street lights and strategic lights
- Apollo lights
- Electricity post connections and new extensions.
- Repairs and maintenance of roads and electricity.

The community inputs were taken into account when finalising the IDP and Budget. Most of the comments were raised as new needs and have been captured into the IDP section of community needs. The budget was revised into includes major inputs such Apollo lights, Repairs and Maintenance, Disaster Recovery equipment, EPWP etc. Our services Departments have resume with catering for requests which are operational.

1.10. External Institutional Arrangements for the IDP Process

1.10.1 District IDP Representative Forum and Planning Forum

Greater Tzaneen Municipality will attend the District IDP Representative Forum meetings in order to ensure the alignment of its processes, Spatial Development Framework and Strategies with that of Mopani District Municipality.

1.10.2 Provincial Planning Forum

Greater Tzaneen Municipality will attend the Provincial Planning Forum meetings in order to ensure the alignment of its processes, Spatial Development Framework and Strategies with that of the Province.

1.11. Powers and Functions

The Greater Tzaneen Municipality has the following powers and functions assigned to it in terms of section 84 (2) of the Local Government Municipal Structures Act, 1998 (Act No 117 of 1998):

	POWERS AND FUNCTIONS			
a.	The provision and maintenance of child care facilities.	p. Control of public nuisances.q. Control of undertakings that sell liquor to the public.		
b.	Development of local tourism.	r. Ensure the provision of facilities for the		
c.	Municipal planning.	accommodation, care and burial of animals.		
d.	Municipal public transport.(District)	s. Fencing and fences.		
e.	Municipal public works relating to the municipality's	t. Licensing of dogs.		
	functions.	u. Licensing and control of undertakings that sell food		
f.	Administer trading regulations.	to the public.		
g.	Administer billboards and display of advertisements	v. Administer and maintenance of local amenities.		
	in public areas.	w. Development and maintenance of local sport		
h.	Administer cemeteries, funeral parlours and	facilities.		
	crematoria.	x. Develop and administer markets.		
i.	Cleansing	y. Development and maintenance of municipal parks		
j.	Administer pounds	and recreation.		
k.	Development and maintenance of public places	z. Regulate noise pollution		
I.	Refuse removal, refuse dumps disposal.	aa. Receipt and allocation of grants made to the		
m.	Administer street trading	municipality.		
n.	The imposition and collection of taxes and	bb. Provision of Electricity		
	surcharges on fees as related to the municipality's			
	functions.			
0.	Imposition and collection of other taxes, levies and			

Table 6: Powers and Functions

1.12. MEC COMMENTS FOR FINAL IDP 2016/2017

duties as related to municipality's functions

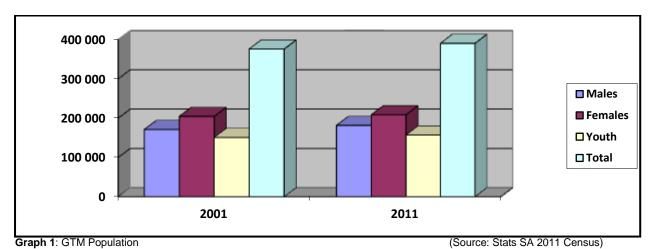
The Integrated Development Plans for all Municipalities in Limpopo was assessed by the MEC of Cooperative Governance Human Settlements and Traditional Affairs. The final assessment report indicated a High rating on Assessment but a Low rating on alignment. This means that our IDP is prepared according to the relevant format and processes as outlined by various legislations. However the challenge remains aligning the Budget and SDBIP to the IDP. The resource constraints is the most contributing factor to this. Going forward we need to budget accordining to the priorities of communities as outlined in the IDP.

2. MUNICIPAL PROFILE

SITUATIONAL ANALYSIS

2.1 Population of the Greater Tzaneen Municipality

According to the South African Statistics Census 2011, the Greater Tzaneen Municipality has increased its population from **375 588** to **390**, **095** (an increase of **14 504**) comprising of **181 558** males (Census 2001, **171 119**) and **208 536** females (Census 2001, **204 469**). Females still outnumber males as they comprise 53% of the population (54% during Census 2001). Young people between the ages of 14 – 35 constitute 40% (**156 900**) of the total population of the municipality. It must also be noted that the Community Survey 2016 concluded that the population stands at **416 488**. The slow growth maybe attributed to various factors such as migration, birth and death rates, etc. the tables below indicates the population statistics in terms of Census 2011



2.2 Population and households per ward

Population	Households
11 459	3 271
10 455	2 830
11 335	3 119
11 364	3 111
13 526	3 429
10 253	2 743
10 781	2 792
9 062	2 187
17 930	4 175
6 246	1 476
7 719	2 096
11 228	2 721
13 239	4 551
13 831	5 925
6 053	1 979
	11 459 10 455 11 335 11 364 13 526 10 253 10 781 9 062 17 930 6 246 7 719 11 228 13 239 13 831

Voting District and Ward no	Population	Households
93303016: Ward 16	17 609	6 385
93303017: Ward 17	12.026	3 679
93303017: Ward 17	12 936	3679
93303018: Ward 18	12 765	3 384
93303019: Ward 19	8 319	2 229
93303020: Ward 20	12 050	3 248
93303021: Ward 21	14 356	4 077
93303022: Ward 22	9 123	2 487
93303022. Walu 22	9 123	2 407
93303023: Ward 23	9 174	2 716
93303024: Ward 24	10 368	2 849
93303025: Ward 25	11 573	3 381
93303026: Ward 26	9 441	2 613
93303027: Ward 27	11 563	3 047
93303028: Ward 28	11 253	2 944
93303029: Ward 29	15 588	4 268
93303030: Ward 30	7 124	1 695
93303031: Ward 31	12 080	3 169
93303032: Ward 32	12 163	3 125
93303033: Ward 33	16 046	4 097
93303034: Ward 34	12 079	3 129
93303035: Ward 35		
TOTAL 35	TOTAL 390 095	TOTAL 108 926

Table 7: Population and Households per ward GTM

Source: Stats SA (Census 2011)

It is evident from the table that population statiscs for Ward 35 is not shown. This is because Ward 35 has just been re0-demarcated in 2016. This was also done after the Community Survey 2016.

2.3 Statistics per Languages GTM

The following are the languages found in the Greater Tzaneen Municipality according to the 2011 Census:

Total no. of people
10, 063
6, 129
946
384

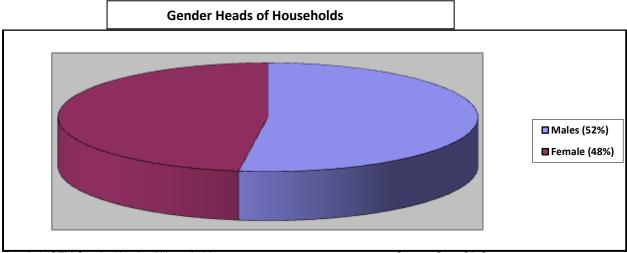
Language	Total no. of people
	1 -10
IsiZulu	1, 713
Sepedi	179, 572
Sesotho	16, 815
Setswana	972
Sign Language	600
SiSwati	658
TshiVenda	1, 675
Xitsonga	159, 074
Other	9, 964
Not applicable	1, 529
Grand Total	390, 092

Table 8: Statistics per Languages GTM

Source: Stats SA (Census 2011)

2.4 Heads of Households

The graph below represents the gender heads of households within the municipality. According to the Statistics South Africa Census 2011, the municipality comprises of 108 926 households (Stats Census 2001, 89,831) this represents an increase of 19 092. Males constitute 56,884 of heads of households whereas female constitute 52 052. The above information shows a shift of gender heads of households to males from females.

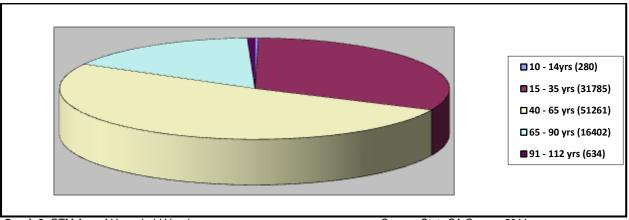


Graph 2: GTM Gender Heads of Households

Source: Stats SA Census 2011

2.5 Age of Households Heads

Greater Tzaneen Municipality has a worrying trend of households headed by orphans (10 - 14 years) and older people (90 - 112 years). The graph below represents statistical information of heads of households according to different age's brackets:

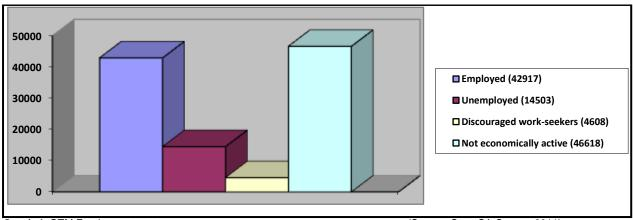


Graph 3: GTM Age of Household Heads

Source: Stats SA Census 2011

2.6 Employment Status

The employment status within Greater Tzaneen Municipality according to the Stats SA Census 2011 shows a not impressive situation. We still have the majority of our people in our households comprising of the unemployed, discouraged work-seekers and those who are not economically active. Our LED strategy and other related programmes should begin to be geared towards decreasing these figures through the creation of decent work for our people.



Graph 4: GTM Employment status

(Source: Stats SA Census 2011)

2.7 Individual Monthly Income levels

The figure below show that 160 254 individuals, who makes 41% of the total population in the municipality do not have any source of income. While the rest of the individuals do have sources of income, 45% of them earn an income below the minimum living levels, that is R 9,600 per annum or lower than R 1,600.00 as defined by Statistics South Africa. This then requires concerted and

integrated efforts by the municipality to create decent work and sustainable livelihoods for the people. It is also worth noting that only 0.2% of individuals earn above R50, 000 per annum within our municipality.

Individual monthly income level	Total
No Income	160 254
R 1 - R 400	
R 1 - R 400	105 823
R 401 - R 800	15 004
R 801 – R 1, 600	56 634
R 1 601 – R 3 200	15 148
R 3 201 – R 6 400	8 057
R 6 401 – R 12 800	7 793
R 12 801 – R 25 600	5 779
R 25 601 - R 51 200	1 507
R 51 201 – R 102 400	367
R 102 401 – R 204 800	226
R 204 401 or more	190
Unspecified	11 785
Not applicable	1 529
Total	390 095

 Table 9: GTM Income Levels
 (Source: Stats SA 2011 Census)

2.8 Annual Household Income

Household Annual income level	Total Households	
No Income	14 573	
R 1 - R 4800	7 647	
R 4801 - R 9 600	12 995	
R 9 601 – R 19 600	27 206	
R 19 601 – R 38 200	23 922	
R 38 201 – R 76 400	9 614	
R 76 401 – R 153 800	5 474	

Household Annual income level	Total Households
R 153 801 – R 307 600	4 227
R 307 601 - R 614 400	2 285
R 614 001 – R 1 228 800	594
R 1 228 801 – R 2 457 600	200
R 2 457 601 or more	188
Unspecified	1
Not applicable	1 529
Total	108 926

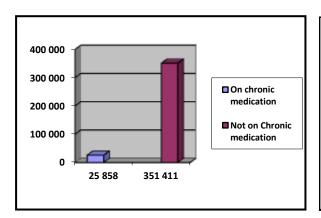
Table 10: GTM Household Annual Income

(Source: Stats SA 2011 Census)

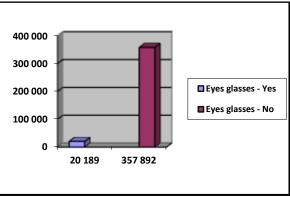
The Table 10 above show that 14 573 households, who makes 4% of the total households in the municipality do not have any source of income. The majority of employed households (about 10%) earn between R 9 601-R 19 600. This then requires that our planning and programmes should respond to the 4% of our households who do not have any source of income. It is also worth noting that only 0.5% of households earn above R1, 000, 000 per annum within our municipality.

2.9 Disability Prevalence

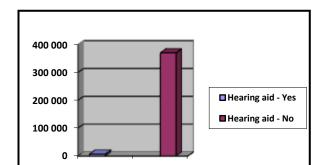
(a) Persons: Chronic medication



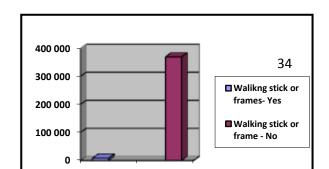
(b) Persons: Eye glasses



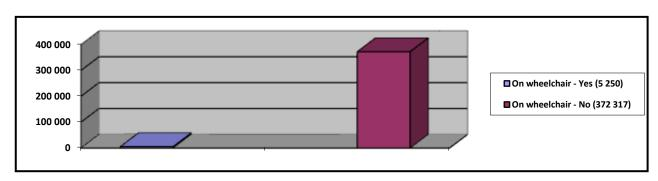
(c) Persons: Hearing aid



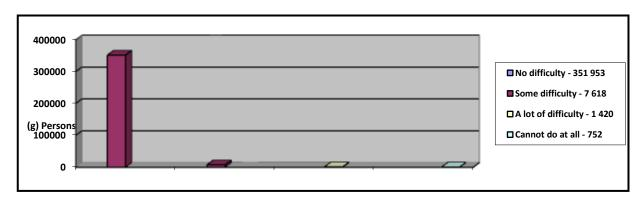
(d) Persons: Walking stick or frame

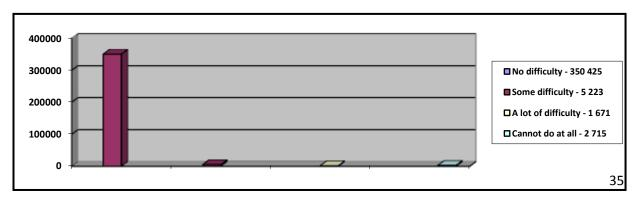


(e) Persons: On wheelchair

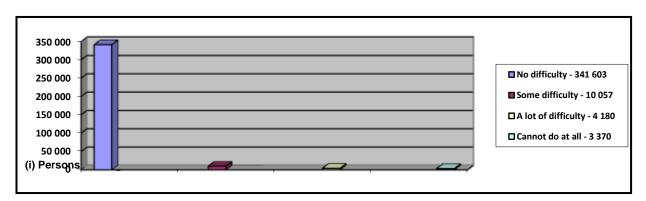


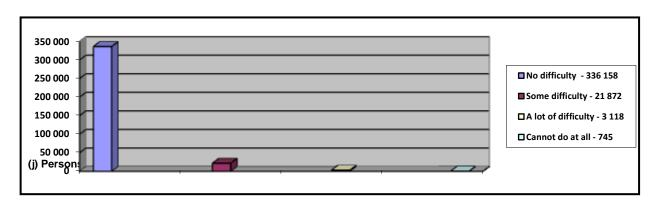
(f) Persons: Hearing






(h) Persons: Concentrating







Graph 5: GTM Disability Prevalence

(Source: Stats SA 2011 Census)

The above graph illustrates the local disability prevalence within the municipality. People with disabilities have often been overlooked during planning processes of government at all levels. These graphs clearly demonstrate the fact that we have people with various disabilities with the municipality. This then requires the municipality to put a special focus to mainstream this section of the community in all planning and budgeting processes.

2.10 Highest Educational Level

This results below illustrates a decline of education after Grade 12/Std 10 within the municipality. Access to higher education remains a challenge not only locally, but nationally as well. The large number of people with no schooling must be a course for concern within the municipality.

Therefore our planning must seek to address and respond to these realities through interaction with the local Further Education and Training institutions within and without the municipality and the department of education.

Grade 0 13 038 Grade 1/Sub A 11 383 Grade 2/Sub B 11 374 Grade 3/Std 1/ABET 1 Khari Gude 12 685 Grade 4/Std 2 13 949 Grade 5/Std 3/ABET 2 14 628 Grade 6/Std 4 14 705 Grade 6/Std 4 14 705 Grade 7/Std 5/ABET 3 18 885 Grade 8/Std 6/Form 1 24 818 Grade 9/Std 7/Form 2/ABET 4 24 518 Grade 10/Std 8/Form 3 31 688 Grade 11/Std 9/Form 4 31 847 Grade 12/Std 10/Form 5 51 433 NTC I /N1 /NIC /V Level 2 540 NTC II /N3 /NIC /V Level 4 450 N4 /NTC 4 325 N6 /NTC 5 231 N6 /NTC 6 544 Certificate with less than Grade 12/Std 10 Diploma with less than Grade 12/Std 10 Diploma with less than Grade 12/Std 10 Diploma with less than Grade 12/Std 10	Highest Educational Level	Figure
Grade 2/Sub B 11 374 Grade 3/Std 1/ABET 1 Khari Gude 12 685 Grade 4/Std 2 13 949 Grade 5/Std 3/ABET 2 14 628 Grade 6/Std 4 14 705 Grade 6/Std 4 14 705 Grade 8/Std 6/Form 1 24 818 Grade 8/Std 6/Form 2/ABET 4 24 518 Grade 10/Std 8/Form 3 31 688 Grade 10/Std 8/Form 4 31 847 Grade 11/Std 9/Form 4 31 847 Grade 12/Std 10/Form 5 51 433 NTC I /N1 /NIC /V Level 2 540 NTC II /N2 /NIC /V Level 3 472 NTC III /N3 /NIC /V Level 4 450 N4 /NTC 4 325 N6 /NTC 5 231 N6 /NTC 6 544 Certificate with less than Grade 12/Std 10	Grade 0	13 038
Grade 3/Std 1/ABET 1 Khari Gude 12 685 Grade 4/Std 2 13 949 Grade 5/Std 3/ABET 2 14 628 Grade 6/Std 4 14 705 Grade 7/Std 5/ABET 3 18 885 Grade 8/Std 6/Form 1 24 818 Grade 9/Std 7/Form 2/ABET 4 24 518 Grade 10/Std 8/Form 3 31 688 Grade 11/Std 9/Form 4 31 847 Grade 12/Std 10/Form 5 51 433 NTC I I/N1 /NIC /V Level 2 540 NTCII /N2 /NIC /V Level 3 472 NTC III /N3 /NIC /V Level 4 450 N4 /NTC 4 325 N5 /NTC5 231 N6 /NTC 6 544 Certificate with less than Grade 12/Std 10 367	Grade 1/Sub A	11 383
Grade 4/Std 2 13 949 Grade 5/Std 3/ABET 2 14 628 Grade 6/Std 4 14 705 Grade 7/Std 5/ABET 3 18 885 Grade 8/Std 6/Form 1 24 818 Grade 9/Std 7/Form 2/ABET 4 24 518 Grade 10/Std 8/Form 3 31 688 Grade 11/Std 9/Form 4 31 847 Grade 12/Std 10/Form 5 51 433 NTC I /N1 /NIC /V Level 2 540 NTC II /N2 /NIC /V Level 3 472 NTC III /N3 /NIC /V Level 4 450 N4 /NTC 4 325 N6 /NTC 5 231 N6 /NTC 6 544 Certificate with less than Grade 12/Std 10 367	Grade 2/Sub B	11 374
Grade 5/Std 3/ABET 2 Grade 6/Std 4 14 705 Grade 7/Std 5/ABET 3 18 885 Grade 8/Std 6/Form 1 24 818 Grade 9/Std 7/Form 2/ABET 4 Grade 10/Std 8/Form 3 31 688 Grade 11/Std 9/Form 4 31 847 Grade 12/Std 10/Form 5 51 433 NTC I /N1 /NIC /V Level 2 NTC III /N3 /NIC /V Level 4 450 N4 /NTC 4 325 N6 /NTC 5 Certificate with less than Grade 12/Std 10 367	Grade 3/Std 1/ABET 1 Khari Gude	12 685
Grade 6/Std 4 Grade 7/Std 5/ABET 3 18 885 Grade 8/Std 6/Form 1 24 818 Grade 9/Std 7/Form 2/ABET 4 Grade 10/Std 8/Form 3 31 688 Grade 11//Std 9/Form 4 31 847 Grade 12/Std 10/Form 5 51 433 NTC I /N1 /NIC /V Level 2 NTC II /N2 /NIC /V Level 3 NTC III /N3 /NIC /V Level 4 N450 N4 /NTC 4 325 N5 /NTC5 231 N6 /NTC 6 Certificate with less than Grade 12/Std 10 385	Grade 4/Std 2	13 949
Grade 7/Std 5/ABET 3 Grade 8/Std 6/Form 1 Grade 9/Std 7/Form 2/ABET 4 Grade 10/Std 8/Form 3 Grade 11/Std 9/Form 4 Grade 12/Std 10/Form 5 51 433 NTC I /N1 /NIC /V Level 2 NTC II /N2 /NIC /V Level 3 TC III /N3 /NIC /V Level 4 N4 /NTC 4 N5 /NTC5 N6 /NTC 6 Certificate with less than Grade 12/Std 10 18 885 24 818 24 518 31 688 31 688 51 433 AT 40 AT 5 AT 6 Standard 10/Std 8/Form 3 A 7 10/Std 8/Form 3 A 10/St	Grade 5/Std 3/ABET 2	14 628
Grade 8/Std 6/Form 1 24 818 Grade 9/Std 7/Form 2/ABET 4 24 518 Grade 10/Std 8/Form 3 31 688 Grade 11/Std 9/Form 4 31 847 Grade 12/Std 10/Form 5 51 433 NTC 1/N1 /NIC /V Level 2 540 NTC II /N2 /NIC /V Level 3 472 NTC III /N3 /NIC /V Level 4 450 N4 /NTC 4 325 N5 /NTC5 231 N6 /NTC 6 544 Certificate with less than Grade 12/Std 10 367	Grade 6/Std 4	14 705
Grade 9/Std 7/Form 2/ABET 4 Grade 10/Std 8/Form 3 Grade 11/Std 9/Form 4 Grade 12/Std 10/Form 5 51 433 NTC I /N1 /NIC /V Level 2 NTCII /N2 /NIC /V Level 3 472 NTC III /N3 /NIC /V Level 4 450 N4 /NTC 4 325 N5 /NTC5 231 N6 /NTC 6 Certificate with less than Grade 12/Std 10 32 4518 24 518 24 518 24 518 24 518 24 518 24 518 24 518 24 518 24 518 24 518 25 450 31 847 472 472 540 A72 NTC III /N3 /NIC /V Level 3 472 5450 546 Certificate with less than Grade 12/Std 10	Grade 7/Std 5/ABET 3	18 885
Grade 10/Std 8/Form 3 Grade 11/Std 9/Form 4 Grade 12/Std 10/Form 5 NTC I /N1 /NIC /V Level 2 NTCII /N2 /NIC /V Level 3 NTC III /N3 /NIC /V Level 4 450 N4 /NTC 4 325 N5 /NTC5 231 N6 /NTC 6 544 Certificate with less than Grade 12/Std 10 31 688 31 688 31 688 31 688 472 540 472 472 472 472 472 540 472 450 325 76 /NTC 6 544	Grade 8/Std 6/Form 1	24 818
Grade 11/Std 9/Form 4 31 847 Grade 12/Std 10/Form 5 51 433 NTC I /N1 /NIC /V Level 2 540 NTC III /N2 /NIC /V Level 3 472 NTC III /N3 /NIC /V Level 4 450 N4 /NTC 4 325 N5 /NTC5 231 N6 /NTC 6 544 Certificate with less than Grade 12/Std 10 367	Grade 9/Std 7/Form 2/ABET 4	24 518
Grade 12/Std 10/Form 5 51 433 NTC I /N1 /NIC /V Level 2 540 NTCII /N2 /NIC /V Level 3 472 NTC III /N3 /NIC /V Level 4 450 N4 /NTC 4 325 N5 /NTC5 231 N6 /NTC 6 544 Certificate with less than Grade 12/Std 10 367	Grade 10/Std 8/Form 3	31 688
NTC I /N1 /NIC /V Level 2 540 NTC III /N2 /NIC /V Level 3 472 NTC III /N3 /NIC /V Level 4 450 N4 /NTC 4 325 N5 /NTC5 231 N6 /NTC 6 544 Certificate with less than Grade 12/Std 10 367	Grade 11/Std 9/Form 4	31 847
NTCII /N2 /NIC /V Level 3 472 NTC III /N3 /NIC /V Level 4 450 N4 /NTC 4 325 N5 /NTC5 231 N6 /NTC 6 544 Certificate with less than Grade 12/Std 10 367	Grade 12/Std 10/Form 5	51 433
NTC III /N3 /NIC /V Level 4 450 N4 /NTC 4 325 N5 /NTC5 231 N6 /NTC 6 544 Certificate with less than Grade 12/Std 10 367	NTC I /N1 /NIC /V Level 2	540
N4 /NTC 4 325 N5 /NTC5 231 N6 /NTC 6 544 Certificate with less than Grade 12/Std 10 367	NTCII /N2 /NIC /V Level 3	472
N5 /NTC5 231 N6 /NTC 6 544 Certificate with less than Grade 12/Std 10 367	NTC III /N3 /NIC /V Level 4	450
N6 /NTC 6 544 Certificate with less than Grade 12/Std 10 367	N4 /NTC 4	325
Certificate with less than Grade 12/Std 10 367	N5 /NTC5	231
	N6 /NTC 6	544
Diploma with less than Grade 12 /Std 10 380	Certificate with less than Grade 12/Std 10	367
	Diploma with less than Grade 12 /Std 10	380
Certificate with Grade 12/ Std 10 3 450	Certificate with Grade 12/ Std 10	3 450

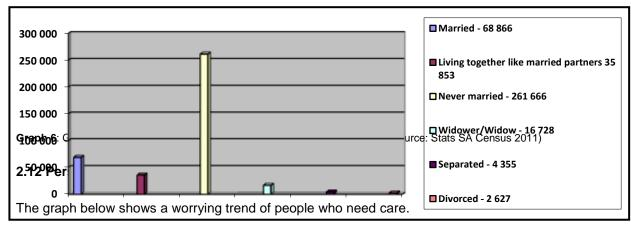
Highest Educational Level	Figure
Diploma with Grade 12/Std 10	4 322
Higher Diploma	3 841
Post Higher Diploma Masters/Doctoral Diploma	628
Bachelors Degree	2 638
Bachelors Degree and Post graduate Diploma	948
Honours Degree	1 375
Higher Degree Masters/Phd	673
No schooling	44 075

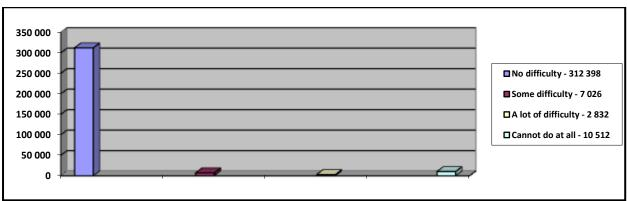
Table 11: GTM Highest Educational Level

(Source: Stats SA Census 2011

2.11 Marital Status

The graph below shows a worrying trend of people living together like married partners and those who never married.





Graph 7: GTM Self Care info

(Source: Stats SA Census 2011)

3. MUNICIPAL PRIORITIES

The IDP and Prioritization Committee through Council provide the development paradigm that promotes economic development, environmental sustainability and poverty eradication. It is also the foundation for Capital expenditure allocation in the Municipality. The Greater Tzaneen Municipality has the following priorities in order to make service delivery to the communities:

- 1. LED Support
- 2. Land Purchases
- 3. Township Establishment
- 4. Roads & Stormwater
- 5. Electricity Capacity
- 6. Low Level bridges
- 7. IT Equipment
- **8.** Furniture and Equipment
- 9. Renewal Repairs and Maintenance
- 10. Sport and Recreation Facilities
- 11. Apollo and Streetlights
- 12. Buildings, Ablution Facilities

KPA 1: SPATIAL RATIONALE

2. SPATIAL ANALYSIS

LEGISLATIVE FRAMEWORK

The Spatial Planning and Land Use Management Act, 2013 (Act 16 of 2013) came into operation on 1 July 2015 as well as the regulations, Land use Management and General Matters. From hereafter abbreviated as "**SPLUMA**". The Act replaces the plethora of planning legislations viz.

- Physical Planning Act,
- Development Foundation Act, 1985,
- Less Formal Township Development Act, etc.

The objective of SPLUMA is:

"To provide a framework for spatial planning and land use management in the Republic; to specify the relationship between the spatial planning and the land use management system and other kinds of planning; to provide for the inclusive, developmental, equitable and efficient spatial planning at the different spheres of government; to provide a framework for the monitoring, coordination and review of the spatial planning and land use management system; to provide a framework for policies, principles, norms and standards for spatial development planning and land use management; to address past spatial and regulatory imbalances; to promote greater consistency and uniformity in the application procedures and decision-making by authorities responsible for land use decisions and development applications; to provide for the establishment, functions and operations of Municipal Planning Tribunals; to provide for the facilitation and enforcement of land use and development measures; and to provide for matters connected therewith".

To date the Municipality has made significant stride in streamlining the process leading towards full implementation of via." **SPLUMA":**

- Establishment of a District Planning Tribunal.
- The bylaw has now been gazetted on the 29th July 2016.
- Establishment a Technical Task Team to formulate Municipal By-Laws
- Delegation resolution was adopted by Council October, 2015 to deal with category 2 applications as alluded I SPLUMA.
- The planning Tribunal is placed only pending gazetting buy Mopani District Municipality, which process is anticipated to be completed by end of October 2016.
- Resolution to establish a district appeal tribunal has also been passed by council.
- The Municipality is currently engaged in the review of its Spatial Development Framework, which process is likely to be completed in the 6 months.

Clearly from the objectives elaborated in the preceding paragraph, it is evident that the legislation seeks to address the historical imbalances in areas of racial inequality, segregation and unsustainable settlement patterns.

The Guidelines also provide for establishment of a "Spatial Development Forum", which primary objective is to ensure comprehensive participation of all stakeholders in Land Development matters.

2.1. Purpose of Spatial Analysis

The purpose of the spatial analysis is to ensure that the municipality's spatial strategies and land-use management decisions are based on a general awareness of:

- Spatial constraints, problems, opportunities, trends and patterns;
- The necessity for spatial restructuring;

- The need for land reform; and
- The spatial dimension of development issues.
- To review the targets and access progress made pertaining to backlogs.
- Align the policy prescript to those of Province and National

Spatial challenges with regard to Land Use Management Tools

The municipality is facing various challenges with regard to the LUMS tools. Our SDF was not reviewed for a very long time and that created spatial planning gaps. Some of the challenges with regard to the Land Use Management systems include the following:

- The land use management tools are not yet in place because the SPLUMA has not yet been fully implemented.
- The SDF is currently under review and will be finalised by middle of 2017.
- The municipality has not yet finalised the bylaws.
- After the finalisation of the by-laws the municipality will have to create the new land use management schemes. The projects to do this will be done in the 2016/17 financial year.

2.2. Settlement Patterns and Development

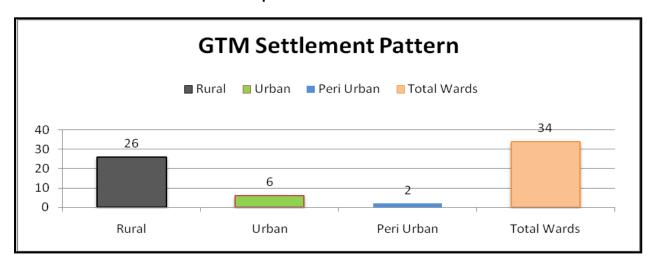


Table 7: GTM Settlement Pattern

(Source: GTM Spatial Development Framework)

Challenges for Settlement and Development

- The patterns is highly rural
- Unemployment
- High crime rate
- Emigration
- Underdevelopment
- Lack of Poverty alleviation projects
- Occupation of grazing land

2.3. Informal Settlements and Land Invasions

Nine (9) areas were identified as informal settlements in the jurisdiction of the Greater Tzaneen Municipality, according to the pre-feasibility study conducted by the Housing Development Agency (HDA) survey in 2013. The respective areas are the following;

- Mokgolobotho
- Mapolankeng
- Burgersdorp Extension
- Pulaneng
- Mbambamencisi
- Mohlaba Cross
- Kuwait

Nkambako general plan has been finalised pending approval by the Minister of Department of Rural Development & Land Reform.

The Housing Development Agency recommended that G.T.M Council approves the future upgrading of 8 of the 9 informal settlements (Mogkolobotho, Mapolankeng, Burgersdorp Extension, Nkambako, Pulaneng and Mbambamencisi).

Challenges

- Deeply rural
- · Lack of access roads
- There are no internal streets
- Sporadic building of shacks
- No space to build amenities like schools, clinics, community hall, sports facilities

2.4. Land invasions on state land under Traditional Council.

There is a mushroom of land invasions. People invade land which is not occupied. Most of the land fall within the jurisdiction of the state under the trust of Traditional leaders. Some of these areas are wet land, some earmarked for business development.

Other illegal occupations identified by the Greater Tzaneen Municipality took place at the following areas;

- Morokolotsi, near the atchar processing firm
- Dan Extension 2
- Runnymede and
- Lenyenye, adjacent to the Lydenburg road
- Tzaneen Ext 11 (Talana)
- Mafarana-Lydenburg road
- · Burgersdorp.

Challenges

- Wetlands
- Flood lines
- · Lack of electricity and water
- Criminal activities
- Difficulty and high cost of formalisation

2.5. Opportunities (i.e. Land availability of the Municipality)

The following are spatial opportunities existing within the municipality:

2.5.1 Capital Investment Framework

The compilation of a capital investment framework for the implementation of the Spatial Development Framework is comprised of the following cost components:

- · Purchase of Land
- · Geotechnical Survey
- Environmental Impact Assessment
- Township Establishment
- Land Survey
- Legal Work

The capital investment framework could be extended to include the provision of infrastructural services. The costs to this component are extremely variable as proximity and capacity of bulk services and the level of services impact on the end cost per unit.

2.5.2 Land vacancy

- The municipality has a lot of vacant land on state land under Traditional Council which could be used for development
- The municipality must work together with the Traditional leaders to utilise the land
- High vacancy rate of land attracts illegal occupation and breeds opportunity of crimes

2.5.3 Migration

 The municipality has been experiencing migration pattern which is a good sign in terms of availability of labour

2.5.4 Planned Bulk Infrastructure

The Mopani District Municipality National Council of provinces Report of 10 September 2014 identified a number of planned bulk infrastructure projects that are on tender and those that have already started and reached a certain level in terms of progress. These bulk infrastructure projects are the following;

- Joppie Mawa bulk water supply
- · Lephephane bulk water supply

- Mopani Rural Household sanitation phase 5 (Greater Tzaneen and Giyani Municipalities)
- Upgrading of Nkowankowa sewage works
- · Lenyenye sewage plant
- Municipal building (Tzaneen)

2.5.5 Private sector investments

 The private sector has been responding well by investing within our area through the development of shopping malls in town and rural areas

2.5.6 Provision of planned integrated human settlements

Greater Tzaneen municipality is spearheading the provision of planned integrated human settlements such as;

- Tzaneen extension 78 (Proclaimed)
- Tzaneen extension 89
- Tzaneen extension 103 (Proclaimed)
- Talana (Ptn 292 & 293, Pusela) and;

2.5.7 Basic planning of arterial and provincial roads

- Both the national and provincial departments of roads and transport are busy with improvement of strategic roads within our municipality. The Mopani district Municipality's National council of Provinces report of 10 September 2014 listed a number of arterial roads that have been identified for future upgrades as follows;
- Agatha Street (Only investigations concluded)
- Claude Wheatly (Completed)
- Mafarana to Sedan Tar (6km) (Completed)
- Thapane to Moruji tar (Completed)
- Sapekoe drive (Only investigations concluded)
- Bankuna street (Only investigations concluded)

2.6 Land use management tools

Regulations and policies are primary tools for land-use and development management.

- Spatial Development Frameworks
- IDP
- Tzaneen Town Planning Scheme 2000
- Town Planning and Townships Ordinance 15 of 1986
- Spatial Planning and Land Use Management Act

Land Claims

The following communities has lodged various land claims.

- Kgatle community
- Berlyn Community
- Bathlabine BaMogoboya Land claim (Phase 1)
- Bathlabine BaMogoboya Land claim (Phase 2)
- Bathlabine BaMogoboya Land claim (Phase 3)
- Bathlabine BaMogoboya Land claim (Phase 4)
- Maitjene Community
- Maitjene Community (Phase 2)
- Bakgaga Ba Maake Tribe (Phase1)
- Valoyi Traditional Authority (Phase 1)
- Mapaana Community
- Letsoalo SM

2.7 Degradation of the Natural resources.

The Greater Tzaneen Municipalities has a variety of natural resources in the form of fauna and flora. Water remains the source of life and is obtained from various catchment areas. There are plenty of fish which are found in both the dams and rivers. Haenertzburg boast a large number of species which attract tourists. The Mopani trees is also found in some areas within our jurisdictions. If these natural resources are not cared for the following challenges will be prevalent.

Challenges

- · Fish in danger due to the recent drought.
- Water is being depleted.
- · Environmental impact of underground water
- · Lack precious metals.
- Endangered species around Haenertzburg area.

2.8 Growth points

According to the Mopani Spatial Development perspective (2007) a Growth Point is a town/village where some form of economic, social and institutional activities and substantial number of people is usually found. These growth points seem to have a natural growth potential, but do not develop to their full potential due to the fact that capital investments are made on an ad hoc basis without any long term strategy for the area as a whole.

The GTM Spatial Development Framework (2009) identified the following growth points of G.T.M

Traditional Authorities land-Southern area:

- Mohlaba Cross/Sasekani
- Mulati Village
- Galedikela Village
- · Kgampakga and Mangweni Village
- Petanenge
- Mokotlo Village
- Burgersdorp/Ramalema/Sunnyside/Myakayaka area
- Mogoboya/Longvalley/Craighead Villages
- Dan Extension/Nkowankowa

Letsitele

Traditional Authorities' land-Northern area:

- Jokong village
- Semarela/ Seopeng Villages
- Botludi Village
- Runnymede and Serolorolo
- Lwandlamuni/ Fofoza/ Nwamitwa/ Mandhlakazi villages

The Demacon Market studies of 2010 identified nodal growth points on the eastern part of G.T.M with economic potential as follows;

- Tzaneen
- Nkowankowa
- Dan and
- Lenyenye

The G.T.M area has a dualistic economy with a highly developed commercial sector existing next to an informal subsistence sector, according to the Greater Tzaneen Municipality SDF (2009). The commercial sector has established itself largely in accordance with the spatial location of the production sector. Due to the nature of the informal sector, very little accurate information is readily available on the level of the various activities

Challenges

- Fish in danger due to the recent drought.
- Water is being depleted.
- Environmental impact of underground water
- Lack precious metals.
- Endangered species around Haenertzburg area.
- **2.9 Hierarchy of settlements** (i.e. PGP, DGP, LSC or 1st to 5th order settlements within municipal area)

The proposed settlement hierarchy is as follows:

First order Settlements (Growth Points) - which are further divided into three categories, viz.:

- Provincial growth point (PGP);
- District growth point (DGP); and
- Municipal growth point (MGP).
- Second Order Settlements (Population Concentration Points)
- Third Order Settlements (Local Service Points)
- Fourth Order Settlements (Village Service Areas)
- Fifth order Settlements (Remaining Service Areas)

Development	Designation	Affected Towns &	Function	Development Focus

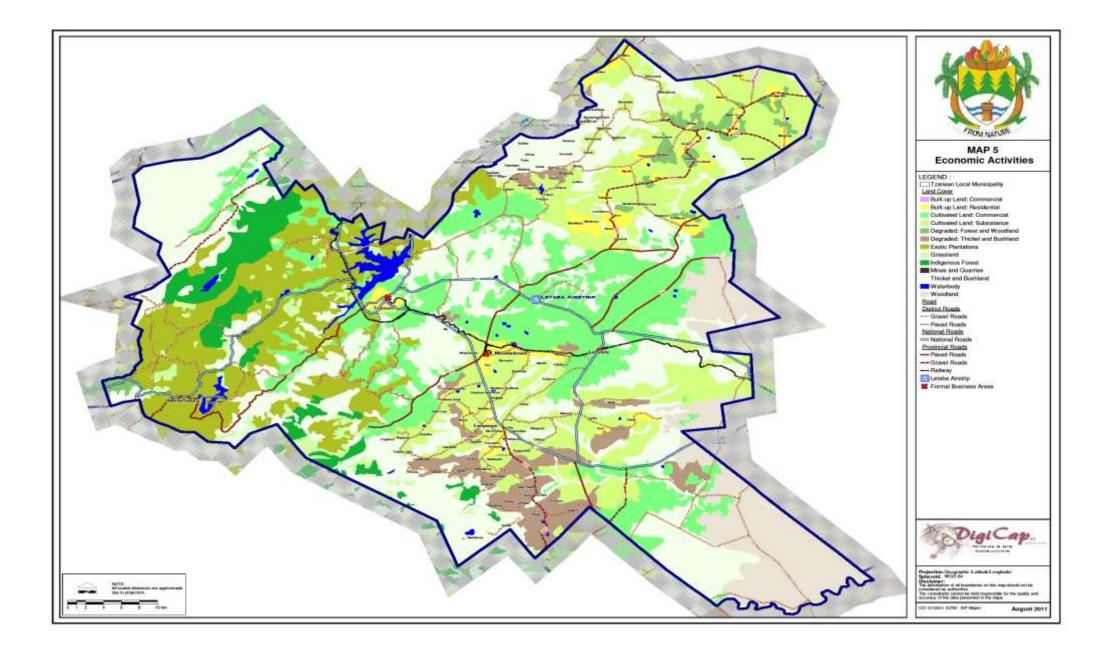
	Area		Villages		
2.	Area 1st Order Growth Points: High Potential for development. Have sizeable economic Sector providing jobs. Has regional function and large number of social and institutional facilities. High population	Tzaneen (Provincial Growth Point) Nkowankowa Lenyenye (District Growth Point)	Nkowankowa, Dan, Mokgolobotho, Mohlaba Headkraal, Petanenge, Lenyenye, Sasekani, Mohlaba, Moime	Residential, business, industries, institutional Residential, business, industries, institutional	To sustain the area as primary development area through receiving first priority for provision and encouragement of residential, formal business, industrial, infrastructural, social and economic development. Acquisition of land and township establishment to timeously provide for serviced sites. Transfer of Portion 292 and 293, Pusela 555-LT from Dept. of Public Works priority to provide for social housing and to prevent the illegal occupation of vacant land, especially river beds. Adams farm (Tzaneen Ext 78) as integrated human settlement development. First priority for tourism development (Tzaneen Dam, Tourist Information Centre. Construction of Provincial by-pass road to receive priority. To become the primary development area which attracts people from the region or beyond, through the creation of a conducive environment for business, industrial and institutional development. Unlocking the development potential of the towns to attract investors and retain spending. Acquisition of land and township establishment to timeously provide for serviced sites. Prevention of illegal settlement. First priority to provide and encourage residential, formal business, industrial, infrastructural, social and economic development. Revival of Bindzulani centre and the Nkowankowa industrial area. Formalization of informal settlements and prevention of

5.	Letsitele (Municipal Growth Point	Letsitele, Mariveni, Makotlo, Khwitini	Residential, business, industries, institutional	Third priority for residential, infrastructural, social, and economic development. First priority Tourism development.
	Mandlakazi (Municipal Growth Point)	Motupa, Jokong, Thako, Moruji, Sethone, Relela, Bokuta, Fobeni, Lerejene, Thapane, Mapitlula, Marinoni, Kobjana, Mandlakazi, Mbekwana, Nwamitwa, Fofoza, Lwandlamuni, Babanana, Rwanda	business, industries, institutional	infrastructural, social and economic development. Development of community hall. 1st priority for development of filling station with taxi rank and hawker facilities. First priority for development of Nwamitwa Shopping Centre. Prevention of indiscriminate settlement. Community and village tourism development
3.	Burgersdorp (Municipal Growth Point)	Burgersdorp, Maake, Gabaza, Ramalema, Rita, Myakayaka, Makhwibidung, Co-op, Matselapata, Shiluvane.	Residential, business, industries, institutional	Upgrading of R36 of high priority. Second priority for residential, infrastructural, social and economic development. Development of community hall. 1st priority for development of filling station with taxi rank and hawker facilities. First priority for development of Maake Shopping Centre. First priority for provision of a cemetery. Community Prevention of indiscriminate settlement. Community and village tourism development. Second priority for residential,
				First priority for provision of a cemetery at Lenyenye and Nkowankowa extension.

Table 5: Proposed Settlement Cluster for the GTM area.

2.10 Strategically located Land

- All the vacant land on the periphery of **Tzaneen**, **Nkowankowa** nodes of which most of them have already been seeded to the municipality
- Opportunities exists in **Nkowankowa** and **Tzaneen** factory sites
- The Valoyi Tribal Authority vacant land for shopping mall



The map above indicates that Agricultural activities dominate spatially within the G.T.M municipality. The co-ordinates of the munciplaity is -23.8291776846248 latitude and 30.15877604898 longitude. The table below from the Mopani District Municipality National Council of Provinces' Report of 10 September 2014 indicates that within the district of Mopani, Agriculture is the second highest creator of jobs after Social and infrastructure projects.

Industry	TOTAL NUMBER OF JOB	S CREATED FOR NUMBE	R OF PERSONS
	Temporary	Permanent	Total
Agriculture	785	763	1548
New Agriculture projects	500	56	556
Manufacturing projects	0	178	178
New Manufacturing projects	14	28	42
Tourism	165	14	179
Social and Infrastructure Projects	7049	205	7254
New Social and Infrastructure Projects	7099	205	7304
TOTALS	15612	1449	17061

2.11 Land Claims

Our municipality has quite a number of parcels of land under claims by different communities. The issues of land claims impact negatively to our spatial planning in our municipality as there cannot be any form of development on land under claims.

2.12 Dispensed settlements

- The population densities of settlements illustrate the scale of displacement of settlements from each other as well as the location of nodal points.
- Approximately 125 settlements varying in size are scattered throughout the GTM municipal area (see Map 3).
 This spatial pattern was mostly determined by political rather than economic processes and forces.
- Almost all these settlements have no or a very small economic base and function as dormitory settlements.
- Many of the residents are therefore also dependant on subsistence agriculture and/or from money, which is sent home from family members working as migrants elsewhere in primarily the metropolitan areas (Gauteng Province).
- Economic and political processes and forces are undoubtedly the two most important development determinants for spatial development in the GTM Municipality area. These two processes and forces, which shaped the existing spatial pattern, will most definitely also be the most important influencing factors to guide spatial development in the future.

2.13 Land ownership

- The higher percentage of commercially viable land is in hand of private sector and is located in close proximity to urban centre's.
- Approximately 66% of the total land area is privately owned while 33% of the total land area is owned by the state
 mainly in Traditional Authority areas. A negligible extent is municipal commonage. Map 6 indicates land owned by
 the state versus land owned privately.

2.14 Land restitution and redistribution

- Land restitution and land redistribution are all part of the Government's policy on land reform. Land restitution is a
 programme to restore land to people who were dispossessed since 1913. It is a precious resource that forms the
 basis of a nation's wealth, security, pride and history. It is a major resource on which all spatial development
 proposals are based.
- Land and its ownership and use play an enormous role in shaping the political, economic and social processes.
 The importance of land claims and land redistribution in the compilation of a spatial plan for the Greater Tzaneen Municipality cannot be over-emphasized.

2.15 Illegal settlements and occupation of land

The following are some of the illegal occupation of land within our municipality in addition the ones mentioned on point number 4:

- a) Talana Hostel there's lot of illegal shacks behind each house, the Municipality has appointed Talana Attornyes to evict those illegal occupants
- b) Illegal car washes along Mariven Road, Land & Human Settlement Division issue notices to illegal business, we also inform the Engineering Dept. to cut off water supply to the illegal business.
- c) Lenyenye Taxi Rank, there's illegal structure and car washes, we have issue letters of illegal occupation to the owners but they do not adhere to the notices.
- d) Illegal activities along Lydenburg road (Tilly Ramphala) who is doing brickyard just before entrance to Lenyenye from Town, we served him with letter of illegal occupation, these includes all people who were given by Bakgaga to occupy the portion opposite to Lenyenye entrance, including Lenyenye entrance however Chief Mhlava has appointed Steven Van Rensburg Attornyes to evict the occupants, this include the illegal structure after Lenyenye bridge, fortunately some of them has been vacated voluntarily.

2.16 Engineering Infrastructure Constraints

- Inadequate and fragile infrastructure is a challenge within the municipality
- The challenge is compounded because we have to deal with inherited shortcomings of existing infrastructure regarding age, access, and an unprecedented demand for new infrastructure driven by rapid urbanization

2.17 Incoherent Public Transportation

- The Integrated Transport Plan with municipal chapters is being developed.
- There is generally only one mode of public transport (buses and taxis)
- The other challenge is that not all areas are serviced by this mode of transport
- Other areas within the municipality also experience transportation through bakkies (Vans) which is risky and unreliable.

2.18 Environmental Constraints

 There are areas within the municipality where there is a serious environmental constraints such as mountainous areas etc.

2.19 Land Use Management System

Currently there is no system to regulate LUMS in the municipality. However the Land Use Management Scheme is beign developed in the 2016/17 financial year.

2.20 Greater Tzaneen Spatial Challenges

The municipality is faced with several spatial challenges that are not necessarily unique to Greater Tzaneen but a common phenomenon in most towns and cities in South Africa due to the apartheid policy of planning which advocated for separate development.

ENVIRONMENTAL ANALYSIS

3.1 ENVIRONMENTAL HEALTH

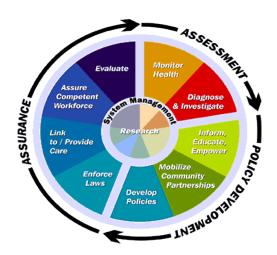
The following acts/legislations regulate all matters relating to Environmental Management in our country:

Legislation	Summary/Scope of Legislation
National Environmental Management Act no 107 of 1998	To provide for co-operative, environmental governance by establishing principles for decision-making on matters affecting the environment, institutions that will promote co-operative governance and procedures for co-ordinating environmental functions exercised by organs of state;
National Environmental Management: Biodiversity Act No 10 of 2004	To provide for the management and conservation of South Africa's biodiversity within the framework of the National Environmental Management Act;
	The protection of species and ecosystems that warrant national protection;
	The sustainable use of indigenous biological resources;
	The fair and equitable sharing of benefits arising from bio prospecting involving indigenous biological resources;
	The establishment and function of a South African National

	Biodiversity Institute
National Environment Management: Air Quality Act No 39 of 2004	To reform the law regulating air quality in order to protect the environment by providing reasonable measures for the prevention of pollution and ecological degradation and for securing ecologically sustainable development while promoting justifiable economic and social development;
	To provide for national norms and standards regulating air quality monitoring, management and control by all spheres of government; for specific air quality measures

3.1.1 The Scope of Practice for Environmental Health

Environmental Health comprises those aspects of human health, including quality of life, that are determined by physical, chemical, biological, social and psychosocial factors in the environment. It also refers to the theory and practice of assessing, correcting, controlling and preventing those factors in the environment that can potentially affect adversely the health of present and future generations



Graph 9: The scope of practice for Environmental health

3.1.2 Environmental Health Services includes performance of the following:

- 1) Water quality monitoring;
- 2) Food control;
- 3) Waste management;
- 4) Health surveillance of premises;
- 5) Surveillance and prevention of communicable diseases, excluding immunisations
- 6) Vector control;
- 7) Environmental pollution control;
- 8) Disposal of the dead; and
- 9) Chemical safety

3.1.3 Water quality monitoring:

Water that is unsafe for human consumption poses serious health risks and those at greatest risk of waterborne disease are infants and young children, the elderly and those individuals whose immune systems are compromised and living under unsanitary conditions. Safe drinking-water is required for all usual domestic purposes, including drinking, food preparation and personal hygiene. Water samples are collected on a monthly basis at strategic points to ensure that water for domestic, industrial and food production is safe in respect of its microbiological, chemical and physical quality. A total of 284 water samples were taken during the period July 2013 to June 2014. With only 14.52%. There is 100% compliance to water quality.

3.1.4 Water samples taken in 2015- 2016

	Jul	Aug	Sep	Oct	Nov	Dec	Jan	Feb	Mar	Apr	May	Jun
Complying	24	25	27	25	27	27	26	26	26	28	24	28
Not	4	0	2	4	0	1	1	2	0	0	3	0
complying												

% of samples complying 94.8

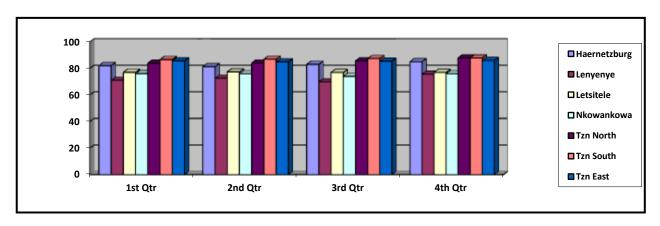
% of samples not complying 4, 2

3.1.5 Environmental pollution control

This entails conducting Environmental Health Impact Assessments on proposed developments, advising on projects which require Environmental Authorizations and commenting on Environmental Impact Assessment Applications. A total of 21 pre-assessment committee applications have been commented on, 12 Environmental Impact Assessment applications have been commented on. Monitoring of industrial premises and any other facility which might give rise to a health hazard has been done.

3.1.5 Food control

This entails evaluating food handling premises to ensure food safety in respect of acceptable microbiological and chemical standards, quality of all food for human consumption and optimal hygiene control throughout the food supply chain from the point of origin, all primary raw material or raw products production, up to the point of consumption. There are a total of 356 formal food handling premises including accommodation facilities in our area of jurisdiction. As Greater Tzaneen Municipality EHS, we are currently serving 164 food premises and 13 accommodation facilities. In the period under review we have seen an increase in the volumes of foodstuff that had to be declared unfit for human consumption. There is an increase in home industries and spaza shops. The spaza shops are rented out to foreign Nationals, in most instances there is a language barrier which makes health education ineffective.



3.1.6 Biophysical Environment

We have one of the highest levels of biodiversity in the country and in particular our municipal area. We have thirteen areas which fall under the Kruger to Canyon bio-sphere. These are:

- Lenyenye
- Rita
- Burgersdorp
- Shilubane
- Mogapeng
- Rhulani
- Pharare
- Haenertsburg
- Nyanyukani
- Solani
- Hovheni
- Ga-Masoma
- Hweetsi

3.1.7 Global warming and climate change

Greater Tzaneen Municipality has both an urban and rural setting within its area of jurisdiction. Its main economic driver is agriculture followed by tourism then rest is made up of various sectors including the informal sector. Intense weather events such as flash floods in the urban area with associated infrastructural damage may lead to the spread of water borne diseases. Crop failure for both commercial and subsistence farmers will impact on food security. Malaria was endemic in the area; increased temperature and erratic wet weather create an environment conducive for the breeding of malarial mosquitoes. We are a signatory to the Durban Adaptation charter on Climate change.

3.1.8 Air Quality

To prevent air pollution and ecological degradation, the municipality is mandated to develop an Air Quality management Plan. This will set out mechanisms and systems to attain compliance with ambient air quality standards. The main source of air pollution is the burning of fossil fuels for energy. The table below lists the various types of sources of energy in use by residents within municipalities in Mopani

Туре	GGM	GLM	GTM	BPM	MLM	MDM
			HOUSE HOLD	S		
Electricity	12433	13160	34802	20353	6353	87101
Gas	0	242	80	149	175	646
Paraffin	303	1119	2031	1741	180	5374
Wood	43866	44586	50672	11285	17645	168054
Coal	59	122	286	60	0	527
Animal dung	0	0	0	0	0	0
Solar	0	0	187	0	0	187
Other	876	310	1773	203	237	3399

Table 14: Energy usage for heating by municipalities

Source: Community Survey, 2007, STATSSA

3.1.9 Waste Management

Monitoring is done to ensure that approved methods of waste collection, storage, transportation and disposal are adopted and implemented. The collection, storage and disposal of general waste, must be managed in accordance with the requirements as specified in *Part U* of the *National Building Regulations and Section 2-5 of the Norms and Standards for Waste Management*. Most major centres have an approved refuse area for the storage of all refuse pending removal.

Waste collection in rural areas

Greater Tzaneen Municipality has development a comprehensive rural waste minimization programme. The rural areas has been divided into different zones. The schools in the rural areas have been identified as Drop Off centres. There are litter bins which been placed around the schools. Communities collect their waste and drop them in the nearby schools into the litter bins. These bins are collected regularly and the waste transported to the central place where they are sorted. Disposable waste is disposed off and the recyclable are stored and recycled accordingly. There is a challenge of funding. The programme is currently co-funded through Expanded Public Works Programme.

3.1.10 Overgrazing

Subsistence farming; and small scale cattle ranching are part of economic activity in the rural area. Development in the rural areas has resulted in the encroachment of residential area onto grazing land. Grasslands are diminishing due to overgrazing. The negative impact of overgrazing is loss of bio diversity of the land. It displaces habitats and lead to erosion

3.1.11 Veld fire

The South African Weather Services regards the period from June to October as a fire season. Our municipal area is affected by veld fires which in the recent year were catastrophic. Land use patterns are changing rapidly under the influence of diverse factors, including the expansion of towns and cities, causing an expanding urban-rural interface, and exposing more assets to the hazard of wildfires. The areas which are affected are: Hasivuna, Lushof, Broederstroom drift, and Yarmona and Adams farms.

3.1.12 Heritage sites

Section 27 of the National Heritage Resources Act (NHRA) of South Africa provides for places of historic or cultural importance to be designated National heritage sites. A State of the Heritage study needs to be undertaken to in order to document the rich heritage of our area. There are land marks, natural and man-made which in terms of the act need to be preserved.

3.1.13 Natural Water bodies and wetlands

Greater Tzaneen municipal area falls within the Letaba/Levubu and the Olifants catchment areas. Due to the topography of our area; we have a lot of drainage areas which develop into wetlands.

3.1.14 Chemical Spills

We have had major one major chemical spillage which occurred at the temporary asphalt plant set up during the reconstruction of the Magoebaskloof pass. An emergency response team involving various stake holders has been set up to deal with incidents of chemical spillages. A significant occurrence was the mushrooming of bush mechanics along the Letaba River.

3.1.15 Informal Settlement

The establishment of informal settlements has along with it associated health risks. The informal settlement around Talana Hostel is a classical example. In the face of re-emerging diseases, its location and lack of basic services may lead to a quick spread of communicable diseases in the event of an outbreak.

3.1.16 Integrated Waste Management Plan

The Municiplaity has reviewd its Integrated Waste Management Plan in the year 2015/16. The IWMP provides details for the processes regarding Waste Management within the Muncipality.

KPA 2: BASIC SERVICE DELIVERY AND INFRASTRUCTURE SERVICES

4. WATER AND SANITATION

4.1 Legislative Framework

The following acts/legislations regulate all matters relating to water and sanitation in our country:

Legislation	Summary/Scope of Legislation
Constitution of the Republic of South Africa, Act 106 of 1996, Chapter 2, section 27 (1) (b)	Everyone has the right to sufficient food and water;
Water Services Act 108 of 1997	To provide for the rights of access to basic water supply and basic sanitation; To provide for the setting of national standards and of norms and standards for tariffs; To provide for water services development plans; To provide a regulatory framework for water services institutions and water services intermediaries; To provide for the establishment and disestablishment of water boards and water services committees and their powers and duties; To provide for the monitoring of water services and intervention by the Minister or by the relevant Province; To provide for financial assistance to water services institutions;
National Water Act 36 0f 1998	To provide for fundamental reform of the law relating to water resources; to repeal certain laws
SANS 241:2011	Provides for monitoring of drinking Water and setting of minimum and maximum levels of determinants.
Water and Wastewater by-laws	Provides for regulation of water and wastewater use as well as its relevant management requirements.
ISO 17025:2005	Specifies the general requirements for the competence to carry out tests and/or calibrations, including sampling by water laboratory.

4.2 POWERS AND FUNCTIONS

4.2.1 Water Service Authority

Mopani District Municipality MDM has been assigned as Water Services Authority.

4.2.2 Water Service Provider

• Mopani District Municipality MDM has been assigned as Water Services Authority.

4.3 Water catchment areas

Greater Tzaneen municipality

4.4 Water sources and quality and Water services Infrastructure

Greater Tzaneen Municipality is supplied through these systems:

No Area Served Plant/Water Source Capacity Managed by Quality

No	Area Served	Plant/Water Source	Capacity	Managed by	Quality
1	Letsitele	Letsitele WW	1.4 Ml/day	GTM	Class 1
2	Lenyenye	Thabina WW	12 MI/day	MDM	To be confirmed
3	Tzaneen	Georges Valley WW	9.0 Ml/day	GTM	Class 1
		Tzaneen D WW	6.5 Ml/day	GTM	Class 1
4	Nkowankowa	Ritavi WW	24 MI/day	Lepelle N Water	Class 1
5	Haenerstburg	Ebernezer WW	50 Ml/day	Lepelle N Water	Class 1
6	Bolobedu	Thapane WW	4.5 Ml/day	MDM	To be confirmed
7	N'wamitwa	Nkambako WW	12 MI/day	MDM	To be confirmed
8	Ward 1	Modjadji WW	12 Ml/day	Lepelle N water	Class 1
9	Politsi	Politsi WW	5.5 MI/day	Lepelle N water	Class 1
10	Tours	Tours WW	4.5 Ml/day	MDM	To be confirmed
11	Rural Segments	Boreholes (280 plus)	Variation	MDM and GTM	To be confirmed

Table 15: GTM Water sources and quality and Water services Infrastructure

4.5 Water Sources

Source of water	Percentage
Regional/Local water scheme (operated by municipality or other water services provider)	44,1%
Borehole	18,8%
Spring	2,8%
Rain water tank	0,7%
Dam/Pool/Stagnant water	11,2%
River/Stream	8,8%
Water vendor	6,1%
Water tanker	2,3%
Other	5,2%

Table 16: Water sources Source: Statssa census 2011

4.6 Increase on Water quota

Our application for an increase in water allocation by DWA is still hanging as their latest report was that both Tzaneen and Ebenezer Dams are over allocated. Options given are:

- Introduction of Water Demand Management Systems
- Raising of Tzaneen Dam level which will increase water availability
- Revisiting of other unused water allocated to farmers and negotiates with them for transfer.

DWA is manning the "Groot Letaba River Water Development Project" which includes construction of Nwamitwa Dam and rising of Tzaneen Dam level by three meters (3m) with the aim of increasing the yield of the dam. However it must be emphasized that GTM must implement Water Demand Management System which will ensure that the available allocated water is used sparingly.

4.7 Blue Drop Water System Award

The Greater Tzaneen Municipality has retained its Blue Drop (Drinking Water Quality) status for the third year running. The award which was handed over by Minister of Water Affairs, Edna Molewa at the Cape Town International Convention Center (ICC) on the 30th of June 2012 is for the Tzaneen and Letsitele Systems. GTM is one of the two

local municipalities to be certified blue drop in Limpopo and one of the 98 countrywide. The systems (starting from abstraction to the tap) which produce a combine 25 mega million litres had to meet the following requirements.

- Water Safety Plan Process and Incident Report Management
- 2. Process Control, Maintenance and Management Skill
- 3. Drinking Water Quality Monitoring Programme
- 4. Drinking Water Sample Analysis Credibility
- 5. Submission of Drinking Water Quality Results
- 6. Drinking Quality Compliance
- 7. Publication of Drinking Water Quality Management Performance
- 8. Drinking Water Asset Management

The award is an indication of GTM's high level of professionalism, performance and compliance.

The award will also boost GTM's tourism prospects and investment. The Blue Drop status is recognised globally and has a potential to a allay tourists fears of contacting disease. High Water quality is also essential for the production of food and beverages, hence ensuring GTM's commitment to ensuring a quality of human life.

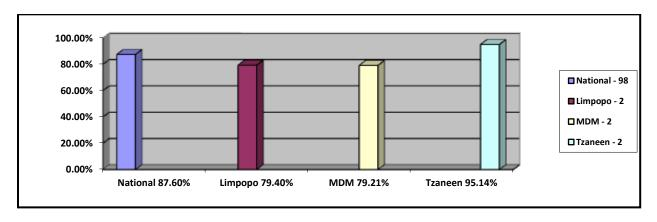


Table 16: GTM Blue Drop Certification Assessment 2011

Please provide the latest

Performance Area	Tzaneen 2011	Tzaneen 2012	Letsitele 2011	Letsitele 2012
Water Safety Plan	95	90	95	89
Process Control &	100	100	100	100
Maintenance				
competency				
DWQ compliance	94	100	94	100
Management	93	84	93	84
Accountability				
Data Submission to DWA	100	88	100	88
Bonus Score		2.09		2.13
Penalties		0		0
Blue Drop Score + trend	95.08	95.14	95.05	95.02

Table 17: Blue Drop Performance Records for Tzaneen and Letsitele Systems

4.8 Water challenges

Water supply challenges is being experienced in the entire municipality especially where boreholes are dysfunctional due to lack of regular maintenance, theft of electrical cables while others being that they never operated from the time of construction. Some water schemes initially designed to cater certain number of households are unable to supply due to increase in demand while those schemes were not upgraded.

Water tankers are being used to supply the villages without water and this exercise is exerting extreme stress on financial situation of the municipality. Our current budget cannot cater for those areas and these results in overspending or compromise other responsibilities to cater for these community needs.

4.9 Sanitation challenges

- Huge backlog against small allocation making it difficult to reduce or close the backlog.
- Increase on number of household which also need the services in areas where there are no services.
- Wastewater works not big enough to cater for rapid increase of households who need to be connected.
 (Funds needed for upgrading of treatment works)
- Huge sanitation backlog caused by construction of many RDP houses without VIP's or sanitation.

4.10 Indicate FREE basic water and sanitation

4.10.1 Water

 Number of Households with access to Free basic Water in Greater Tzaneen Municipality 2273 and number of backlogs 85475.

4.10.2 Sanitation

 Number of Households with access to Free Basic sanitation in Greater Tzaneen Municipality 1360 and number of backlogs 86388

4.12 HIV/AIDS mainstreaming on Water and Sanitation

The following are challenges to be addressed in order to mainstream HIV/AIDS in relation to water and sanitation in our municipality:

- People affected by HIV/AIDS are often marginalized by society and face extraordinary difficulties in accessing safe water and sanitation, while both is vital to their health.
- Diseases related to poverty, such as diarrhoeal and skin diseases, are the most common for people suffering from HIV/AIDS. Moreover, access to improved Water, Sanitation and Hygiene services is also important for health and livelihoods in general, helping to prevent exposure to infection.

- That there is general risk of women and children being raped due to the location of standpipe, rivers and toilets.
- Limited or no access to water and sanitation Increases the disease burden and presents challenges to providing care; and how do HIV-positive mothers mix infant formula?
- Mothers cannot mix infant formula if there is no clean water, instead of adhering to bottle feeding can also give breast feeding.
- Availability of water plays an important role in doing their home garden for vegetables.

4.13 Gender mainstreaming on Water and Sanitation

- Women and girls, far more than men and boys, face difficult issues of privacy, safety and health in finding spaces to relieve themselves.
- Sanitation facilities should be improved at the household and community levels to mitigate safety, convenience, and hygiene issues in our municipality.
- The need to construct separate and appropriate latrines for boys and girls in schools is also an urgent issue
- In our rural areas, it is generally women and especially girls who are more affected than men by inadequate provision of water because they have the responsibility for collecting water, often queuing for long periods in the process and often having to get up early or go late at night to get the water.
- Poor sanitation can cause spread of infection through water pollution.

4.14 Disability mainstreaming on Water and Sanitation

- The needs of most disabled people can be met by ordinary facilities and services. Minor changes can enable them
 to be included in regular water and sanitation service provision. This would make a great difference to a group of
 people who are often excluded from access and who are particularly vulnerable to the causes and consequences
 of poverty.
- Improving disabled people's access to and use of the domestic water cycle could assist in restoring the social
 integration and dignity of the individual disabled person. It would reduce the burden of personal care placed on
 family members and release valuable time, enabling disabled people and their families to apply more effort to
 improving income and reducing poverty.

5. Energy and Electricity

5.1 Legislative Framework

The following acts/legislations regulate all matters relating to energy and electricity in our country:

Legislation	Summary/Scope of Legislation
Occupational Health and Safety Act 85 of 1993	To provide for the Health and Safety of persons at work and for the health and safety of persons in connection with the use of plant and machinery; the protection of persons other than persons at work against hazards to health and safety arising out of or in connection with the activities of persons at work; to establish an advisory Council for Occupational health and Safety; and to provide for matters connected therewith.
National Energy Regulator Act no 40 of 2004	To establish a single regulator to regulate the electricity, piped-gas and petroleum, industries; and to provide for matters connected therewith.
National Energy Act no 34 of 2008	To ensure that diverse energy resources are available, in sustainable quantities and at affordable prices, to the South African economy in support of economic growth and poverty alleviation, taking into account environmental management requirements and interactions amongst economic sectors; To provide for energy planning, increased generation and
	To provide for energy planning, increased generation and

	consumption of renewable energies, contingency energy supply, holding of strategic energy feed stocks and carriers, adequate investment in, appropriate upkeep and access to energy infrastructure;
	To provide measures for the furnishing of certain data and information regarding energy demand, supply and generation; to establish an institution to be responsible for promotion of efficient generation and consumption of energy and energy research;
White paper on Renewable Energy 2003	To bring about integration of renewable energies into the mainstream energy economy; To ensure that the renewable energy resources are used optimally; To ensure renewable energy for rural communities, far from the national electricity grid, remote schools and clinics, energy for rural water supply and desalination, and solar passive designed housing and solar water heating for households in urban and rural settings and commercial applications
Eskom Conversion Act no 13 of 2001	To provide for the conversion of Eskom into a public company having a share capital incorporated in terms of the Companies Act;
Electricity Regulation Act no 4 of 2006	To establish a national regulatory framework for the electricity supply industry; To make the National Energy Regulator the custodian and enforcer of the national electricity regulatory framework; To provide for licences and registration as the manner in which generation, transmission, distribution, trading and the import and export of electricity are regulated

5.2 Powers and Functions

The Greater Tzaneen Municipality is a licensed service provider for electricity within the proclaimed towns and townships (Tzaneen, Letsitele, Haenertsburg, and Gravelotte).

5.3 Distribution Area

The Greater Tzaneen Municipality is one of the largest non-Eskom distributors (in terms of distribution area size) of electricity in the country. The municipality currently distributes, under License, to an area approximately 3500 km² in extent.

The distribution area does not correspond with the municipality's jurisdiction area. The two main areas of difference is the general areas of Nkowankowa, Lenyenye and Southern most areas, which are serviced by Eskom, but fall within the Tzaneen Municipal area. The Municipality has bulk supply points to these areas at Nkowankowa and Lenyenye T-Off.

The second general area of difference is that of Letsitele (farming area), Eland and Gravelotte, which forms part of the Ba-Phalaborwa Municipality, but has electricity supplied to it by the Greater Tzaneen Municipality. GTM has also bulk

supply points to Eskom's licensed distribution area at Spitzkop (Segwashe – Polokwane Municipality) and Three (3) at Selwane (Ba-Phalaborwa Municipality).

Electricity is currently being distributed to areas including Letaba Ranch, Eiland, Waterbok, Gravelotte, Letsitele, Letaba, Deerpark, Tzaneen, Haenertsburg, Politsi, Magoebaskloof and bulk supplies to Nkowankowa, Lenyenye, whilst all the in between farming areas are also part of the distribution area.

Income from the electricity supply to the above areas amounts to almost 68% of the total Council's operating income.

5.4 Electricity infrastructure

The bulk electricity supply from Eskom with a firm capacity of 120 MVA, is supplied through 3 x 60 MVA, 132/66 kV transformers at Tarentaalrand substation. Five other main substations (66/33 kV and 66/11 kV) comprising of the Tarentaalrand T-off, Letsitele Main, Tzaneen Main, Western Substation, Rubbervale and Letsitele Valley serve as main distribution substations.

The main distribution network (66 kV primary) consists of the following:

- 3 x 60 MVA, 132/66 kV transformers with outdoor switchgear at Tarentaalrand substation which is the main bulk intake point from Eskom.
- 4 x 10 MVA 66/33 kV transformers with outdoor switchgear at Letsitele substation.
- 2 x 15 MVA and 1 x 10 MVA, 66/11 kV transformers with indoor switchgear at Tzaneen substation (Town feed).
- 3 x 10 MVA, 66/33 kV transformers with outdoor switchgear at Tzaneen substation (Rural feed)
- 2 x 1.6 MVA, 66/11 kV transformer with outdoor switchgear at Letsitele Valley.
- 1 x 10 MVA, 66/33 kV transformer with outdoor switchgear at Rubbervale Substation.
- 1 x 5 MVA, 66/11 kV transformer with outdoor switchgear at Tarentaalrand T-off Switchyard.
- 2 x 20 MVA, 66/11 kV transformers with indoor switchgear at Western Substation (Town Feed).

The 33/11 kV rural network consists of more than 40 transformers with a total capacity exceeding 60-MVA. The rest of the network is 33/0.400-kV and 11/0.400-kV which forms a bulk of end-use consumer points. The total length of the overhead power lines is estimated at exceeding 2000-km.

The 11-kV urban network consists of 41 substations and 97 mini-substations in the 4 towns of Haenertsburg, Tzaneen, Letsitele and Gravelotte. The 11-kV cable network in towns is estimated at 133-km. (Greater Tzaneen Municipality: Status Quo Survey Report; 2003)

5.5 Electrical Distribution System Capacity

A combination of phenomenal growth and insufficient capital reinvestment had culminated in the entire Tzaneen distribution area not having sufficient electrical capacity to allow any further growth. This was a major concern for Council and consequently applications for funding to the tune of R162 million (for Tzaneen capacity), R247 million (for Tzaneen and other 4 towns capacity)) and R408 million (infrastructure and capacity, total area) were submitted to various government departments during the first part of 2007.

A loan of R30 million and R15 million for system capacity was approved for the 2010/11 financial year and financed by the DBSA and ABSA respectively. A further R8.5 million was budgeted for the 2011/12 financial year and phase1 of

the project completed in December 2011. Phase1 of the project consisted of a 40MVA substation behind Unicorn Primary school and strengthening of the cable network up to the new Church Switching Station area. Phase II of the project consisted of a cable ring from Prison substation to the new Church substation in Aquapark and was completed in October 2013 for the total amount of R11.3 million. It is estimated that the total cost to reinforce the cable network back to Tzaneen main substation is in the region of R16.5 million and will have to be budgeted for in phases from 2017/18.

5.6 Tzaneen Town Distribution Network

The firm 11-kV capacity at Tzaneen main substation is 25 MVA, and the new Western Substation is 20 MVA. Tzaneen substation consists of 1 x 10 MVA and 2 x 15 MVA transformers and the Western substation consists of 2 x 20 MVA transformers. The maximum recorded network demand at Tzaneen Main Substation is 26,31 MVA, thus exceeding the firm capacity by 1.31-MVA or 5.24%. A master plan study was commissioned to detail the requirements for the alleviation of the problem over a short term and long term periods.

Although the capacity project has been initiated, there is a need to ensure all the projects phases are completed. The existing and outdated sections of the town distribution system will not be able to handle the increased electrical demand as a result of the increased development. There is a need to attend to:

- Upgrading/replacement of existing cable network.
- Upgrading/refurbishment of existing substations.

5.7 Rural Distribution Network

Also historically neglected, the rural system capacity also needs urgent attention. Certain substations are already overloaded. The following substations need to be attended to:

- Agatha (New 2 MVA substation),
- Riverside (Autoreclosers and Capacitor Banks)

5.8 Electrical Distribution System Status

a) Status of the urban network

The infrastructure in Greater Tzaneen Municipality is generally older than 25 years which exceeds the life expectancy of a cable, especially in light of the fact that most cables are being utilized at more than 100% capacity. Old switchgear technology combined with the age of the switchgear is of great concern to safety of both the workers and the public. Tzaneen town has grown with a very consistent percentage each year and the infrastructure couldn't handle the expected growth.

b) Status of the rural network

Along with a sudden and pronounced increase in demand due to surging development, the Electrical Engineering Department has recently experienced increased power outages and customer complaints due to various reasons regarding continuous power supply and the quality of supply. Measures were implemented to log customer complaints and power outages to determine the extent of the problem. Instructions were also given to "maintenance" personnel to report on the state of the system.

It transpired from the findings that the system has deteriorated to unacceptable levels which will ultimately cause the total and imminent collapse of some parts of the network, unless drastic and immediate intervention is undertaken. There are also increased incidences of lines falling to the ground during storms because of old and rotten poles.

The implications of these problems are:

- Potential negative impact on development.
- Loss of revenue due to unnecessary power outages.
- Possible sanctions by NERSA for non-compliance.
- Dissatisfied customers.
- Increased power losses in the system.
- Increased maintenance costs and overheads
- De-motivated and overworked employees due to recurring breakdowns and overtimes.
- Increased wages caused by unplanned overtime due to recurring breakdowns.
- Unsafe conditions for both public and private property (fires, electrocution, etc.)

The following salient factors also need to be highlighted:

- Some parts of the network (±50%) exceeded the end of their projected lifespan. Indicators are the rotten poles
 and breaking of overhead conductors due to aging. It should also be noted that rotten poles are the main cause
 for the need to rebuild lines.
- Sometime ago a decision was made in the Electrical Department that all 'old technology' steel earth wires used as conductors should be replaced by 0.05" ACSR (aluminium conductor steel reinforced) conductor. The reason is that the steel wire is old and breaks easily because it becomes brittle with aging and overload. The steel lines also breaks easily if a tree falls on the line during storms, a common event especially during the rainy season. The length of steel line in the system is estimated at ±20% of the total length in the 11 kV network.
- A high percentage of existing auto re-closers (±40%) are not in good working condition. Not only is this due to them being old generation technology, but in most instances counters are not even working and it is therefore not possible anymore to determine their number of operations, or monitor their efficiency. Not only must the old auto re-closers be replaced, but the number of units in the system needs to be increased. An initial 20 of the most critical auto re-closers have to be replaced, with an additional 6 per annum thereafter.

It is also obvious that it is not possible to conduct follow-up investigations of power outages due to the frequency with which breakdowns occur. Recurring problems can thus not be adequately addressed and eliminated.

- More than 70% of the rural personnel's man-hours are used for breakdowns. Concerted efforts should be made to
 reverse the situation so that more than 70% is used for planned maintenance and less than 30% for breakdowns.
- Some of the distribution transformers have exceeded their life-span and loading capacity and must be replaced by new transformers.

5.9 Overhead Power lines

In order to address the neglected state of the system and the future maintenance of the system, distinction has been made between the two main aspects of remedying the situation. Addressing backlogs, this entails either the refurbishing or total rebuilding of overhead lines, which are regarded as severely neglected. The following is applicable:

Lines rebuild : +200km
Remaining Backlog : +380km

Lines Refurbished : +146km Remaining Backlog : +154km

5.10 Electrification

a) Integrated National Electrification Programme

In accordance with the White Paper on Energy Policy for the republic of South Africa, published in December 1998, government through the Department of Minerals and Energy took responsibility for the electrification programme. The Integrated National Electrification Programme (INEP) commenced during the year 2002. The programme, which is within the Department of Energy, was aimed at eliminating electrification backlogs of household dwellings and schools and clinics in South Africa.

Funds are made available as part of the Medium Term Expenditure Framework of National Government budgeting process on the line budget of the Department of Energy. The implementing agencies for the programme are the licensed distribution entities, i.e. Eskom and municipalities.

Municipalities' involvement with Eskom's programme is through the Integrated Development Plans (IDP) which guides the implementation priorities. Progress and annual connections achieved depend on the allocated funds and cost per connection as determined by Eskom.

b) Electrification Backlog and Free Basic Electricity

The Greater Tzaneen Municipality (GTM) benefits from the INEP through both Eskom's programme and direct applications by the municipality.

The municipality has more than 125 villages, with an estimated 108,926 households. All villages have access to electricity. The only recorded households without access to electricity are in newly established settlements or extensions to existing villages. A total number of 4,775 out of 108,926 households in the municipality receive Free Basic Electricity.

c) Electrification in GTM licensed distribution areas

Farm Labour housing projects, funded by the Department of Energy (DoE), were initiated in 2004/2005 financial year. The Municipality is responsible for the management of the programme as well as the design and implementation of electrification projects. The backlog is dependent on applications received from farmers and no applications were received since 2012/13.

d) Pre-Paid metering in GTM licensed area

The Electrical department embarked on a project to develop a smart pre-paid system with the main focus on revenue enhancement. This project entails the conversion of domestic customers in town areas to pre-payment metering. This project kicked off as a pilot project in 2005/2006 and since then 650 meters were installed on 4 rural pilot sites and Tzaneen Town. The project is now being fully rolled out to all qualifying households.

5.11 Solar Energy

Municipalities have a significant role in climate mitigation and promotion of the green economy. As electricity distributors responsible for managing the interface with domestic and industrial consumers of power, municipalities have critical role to play in the rollout of renewable energy programmes. As planners and local regulators municipalities can also crucially influence and enable the development of renewable energy projects by private developers. Furthermore, municipalities own and operate infrastructure that have significant renewable energy potential, such as landfills and sewage treatment plants.

Greater Tzaneen Municipality can also begin to plan towards rolling out the renewable energy programme within our area of jurisdiction as part of our contribution towards the promotion of the green economy. Some of the renewable energy supply sources that could be looked upon are as follows:

- a) Biogas
- b) Concentrated solar power
- c) Landfill gas
- d) Solar water heaters, and
- e) Solar photovoltaic

5.12 System Performance

a) Metering

A total number of 34 substations (33-kV / 11-kV substations) need 33-kV metering. We currently have 30 metering units and a backlog of 4 metering units.

b) System Protection

We currently have around 100 auto re-closers in the system. The need for auto re-closers is done on an ongoing basis with changes in the system configuration. Substation protection relays are also being replaced on an ongoing basis during substation refurbishment or upgrading

c) Main rings

The building of main rings is necessary to enable the department to minimize the number of consumers without power during outages or maintenance and also to allow the shifting of loads when networks become over-loaded due to seasonal or other reasons. This is done on an ongoing basis.

d) Management Information System (MIS)

To a large degree this department finds itself in a crisis situation due to the lack of a comprehensive MIS system. Unbelievably, use is still made of a manual paper system to record customer complaints and queries. Lack of monitoring systems make it very difficult to track the systems performance. In order to bring us into line with the minimum acceptable standards, there is a to install, implement and populate a comprehensive MIS system at an estimated short term cost of around R 2 500 000.00.

e) Quality of supply

Suitable test equipment such as fault locating equipments and quality of supply monitoring equipment were procured in the 2010/2011 financial year. SCADA systems, modern line building equipment and vehicles are a necessity if we are to maintain the system at a high standard over the next few decades. These requirements are also short term and are estimated to cost around R10, 000,000.00.

5.13 New Developments

Tzaneen town is currently experiencing a massive growth in residential and business units. This trend is mirrored in the surrounding GTM towns and farming areas, an occurrence which clearly defines the investor and developer confidence as extremely positive, whilst Greater Tzaneen Municipality is often praised and highlighted as a leader and example of a South African success story.

The phenomenal growth and expansion coupled with the unfortunate occurrence of our predecessors to insufficiently financially invest in the maintenance and expansion of our distribution system has placed us in a crisis situation.

As food for thought and for the sake of adding some perspective, it needs to be noted that the Tzaneen electrical distribution system is not only one of the most expansive (3500 square kilometres) in the country, but our electrical loading compares to that of Polokwane. The maximum demand metered for Tzaneen was 121-MVA, whilst Polokwane registered just over 150-MVA during the corresponding period. Comparing the electrical budgets of the two electrical departments will indicate the severe and unrealistic financial challenges faced by the Greater Tzaneen Municipality and will clarify just how the Electrical Engineering Department found itself in this crisis.

Serious financial intervention into the electrical infrastructure is required to ensure that the Tzaneen area retains its position as preferred and prime development area.

Short-term funding of **R 161,949,066.00** and long-term funding of **R 247,035,000.00** will not only resolve the crisis facing our electricity, it will also place us in an ideal position to meet the future demands of the Developers whom are flocking to Tzaneen because of the beauty of the area, the friendliness of our people, the strength of our Municipality and the drive and pride of its officials to excel.

The current replacement value of the Electrical Engineering Department and related equipment is around R700 million. The upgrading and/or refurbishment of the electrical infrastructure in terms of the minimum NERSA or EDI reinvestment benchmarks is beyond the financial capability of the Council. External funding is the only possible solution to eliminate the current backlogs.

It needs to be noted that as far as personnel capacity, drive, commitment and passion is concerned, the GTM has sufficient resources, albeit external outsourcing of specialised services.

5.14 Energy Master Plan Study

On informally hearing of developers intending to build many varied and large developments, the department took a proactive step and in July 2006 procured the services of Africon Engineering International Energy and Industrial Consulting Services to conduct a study with the purpose of compiling a long term (15 years) Electrical Master Plan for the electrical distribution network, to account for the expected growth, expansion and necessary reinforcements or refurbishment thereof.

An amount of R400 000 was budgeted for the review of the Energy Master Plan in the 2016/17 financial year. It consists of a short term plan (5 years) to strengthen the reticulation system and a long term plan (15 years) to ensure capacity and sustainability of the distribution system.

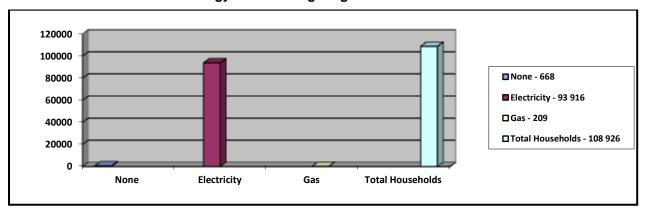
DIVISION	SHORT TERM (Urgent)	MEDIUM TERM
Rural	R 33,060,000.00	R 132,600,000.00
Urban	R 105,000,000.00	
Strategic light and streetlights	R 5,400,000.00	R 15,000,000.00
Miscellaneous requirements	R 12,500,000.00	
Total	R 155,960,000.00	R 147,000,000.00
Grand Total	•	R 303,560,000.00

Table 18: Financial Summary

5.15 Energy Efficiency and Demand Side Management

This project is a material response from the DOE to reduce the electricity demand on the National grid. This entails the installation of the latest energy efficiency technology on street lights, buildings and pump stations on municipal assets. This project began in the 2013/2014 financial year with a budget of R15 million funded by the DOE over a 3 year period.

15.16 Household Access to Energy or fuel for lighting



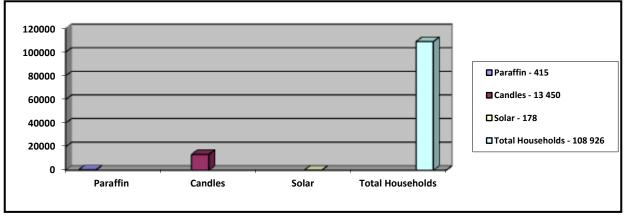


Table 19: GTM Household Access to electricity

(Source: StatsSA Census 2011)

5.17 Challenges

- Expansion & Strengthening of electrical network and related auxiliary services
- Operations & Maintenance of electrical network and related auxiliary services
- Customer and retail services
- Quality of supply and quality of service

5.18 HIV/AIDS mainstreaming on Energy and Electricity

In modern medicine, electricity provides the backbone for any functional medical center. In a country where the infection rates of HIV and tuberculosis (TB) are extraordinarily high, electricity is essential for medical technologies such as lab analysis, medical equipment, and diagnostic testing at hospitals and clinics.

The provision of reliable electricity to our health facilities and communities is critical for the provision of quality health care for our people.

5.19 Gender mainstreaming on Energy and Electricity

- As a sphere related to technology, energy is a highly male dominated issue. Because of the predominating division of labour by gender, women are represented marginally in this domain.
- Moreover, energy is considered as dangerous and risky, in terms of the risks of nuclear power, as well as for electricity in private households. Boys are expected to face and master these dangers. Whereas they are encouraged to get acquainted with electricity step by step, girls are kept away not only from electric power but also from the power of knowledge.
- As a result of this socialization, a clear gender separation is found as regards energy equipment and
 environmental friendly energy use in private households: Men are primarily considered to be responsible for the
 technical side and the investments in thermal insulation of homes, boilers, and hot water installations.
- In contrast to this, women are expected to save energy based on behaviour, and to communicate the necessary rules of conduct to the rest of the family, such as abstaining from the use of electric applications, reasonable loading of washing machines and dishwashers, etc., similar to other environmental fields

5.20 Disability mainstreaming on Energy and Electricity

- The provision of basic services such as electricity could assist in restoring the social integration and dignity of the individual disabled person in our communities.
- Whilst it is easy for able bodied persons to access other forms of cooking and boiling water such as fire woods, for the disabled persons it becomes a burden.
- Hence it is very important to prioritize households with disabled persons in the provision of electricity in our communities

6. ROADS AND STORM WATER DRAINAGE

6.1 Legislative Framework

The following acts/legislations regulate all matters relating to roads and storm water in our country:

Legislation	Summary/Scope of Legislation
National Roads Act no 7 of 1998	To make provision for a national roads agency for the Republic
	to manage and control the Republic's national roads system and
	take charge, amongst others, of the development, maintenance

Constitution of South Africa act no 400	and rehabilitation of national roads within the framework of government policy; for that purpose to provide for the establishment of The South African National Roads Agency Limited, a public company wholly owned by the State; To provide for the governance and management of that company ("the Agency") by a board of directors and a chief executive officer, respectively, and to define the Agency's powers and functions and financial and operational accountability, and regulate its functioning; To prescribe measures and requirements with regard to the Government's policy concerning national roads, the declaration of national roads by the Minister of Transport and the use and protection of national roads;
Constitution of South Africa act no 108 of 1996, Schedule 5B	Make provision for maintenance local roads

6.2 POWERS AND FUNCTION

6.2.1 Powers and function on Roads and Storm water

• Greater Tzaneen Municipality is responsible for providing and maintaining local roads as stated in Schedule 5B of the Constitution of the Republic of South Africa.

6.2.2 Powers and function of other institutions (national, Provincial, district roads) within GTM

- All the Provincial and District roads are maintained by Department of Roads and Transport.
- All the Provincial and District roads are rehabilitated and upgraded by RAL
- All the National roads are the responsibility of SANRAL

6.3 State of Roads and Storm Water drainage

The planning capacity of the Municipality is impaired due to lack of information regarding the conditions, state and exact length of our road network. At present there is no inventory / data base that can accurately profile and identify upgrading and maintenance needs as and when required. Prioritization for upgrading and maintenance of roads is a problem due to lack of proper information, more especially on the conditions of the pavement, surfacing drainage structures, signage and other road accessories. We are waiting for the development of the Roads Master Plan in order to have well informed.

The road network of Greater Tzaneen Municipality consist of an estimated 2 300 km (< 200 km surfaced tar and > 2100 km of gravel / dirt roads are in rural segment of Greater Tzaneen Municipality). The maintenance of gravel roads has since placed an enormous burden on the Greater Tzaneen Municipality maintenance budget, as almost 94% of the road infrastructure consists of gravel / dirt road. Officials are constantly pressurized by politicians and residents to provide full standard roads, but with the current funding level this dream can only become reality over the next 100 years.

6.4 Road Network

Greater Tzaneen Municipality manages ± 2984 km of municipal road network. This network comprises of district / connector and municipal / access roads in terms of road classification.

The municipality is tasked with the planning, design, maintenance, construction and usage of these roads. It is also required to prevent the deterioration of surfaced roads by conducting preventative maintenance, control of storm water and provision of drainage structures and to surface priority roads.

6.5 Maintenance of rural gravel roads

- We have four (3) graders which are operating in all clusters namely: Relela, Runnymede, Lesedi and Bulamahlo.
- Greater Tzaneen Municipality managed to purchase two graders which are grading the streets in all the clusters .One grader have been deployed to the municipality by Mopani District Municipality and 2 x TLB,2 x Bomag rollers,2 x Water tankers and 4 x Tipper trucks have been purchased to assist with re-gravelling.
- Due to large numbers of funeral roads requests on a weekly basis we sometimes start to attend to them on Mondays and Tuesdays.
- Every week Monday and Tuesday they are grading internal streets in villages as per programme and Wednesday to Friday they are assisting with funeral roads.

6.6 Classification of road network

Within our Municipality jurisdiction we only have the following roads:-

- Internal streets municipality GTM roads
- District Roads Roads and Transport
- Provincial Roads Roads and Transport
- National Roads SANRAL

6.7 Lists of roads infrastructure within Greater Tzaneen Municipality

6.7.1 Lists of major roads within Greater Tzaneen Municipality

List	List of major roads within Greater Tzaneen Municipality			
ID	Corridor	Description		
1	Tzaneen to Nkowankowa and	Along road R36 south-west of Tzaneen through Nkowankowa		
	Lenyenye	up to Lenyenye		
2	Tzaneen to Boyne	Along road R71 west of Tzaneen up to Boyne and Polokwane		
3	Tzaneen to Modjadjiskloof	Along road R36 north-west of Tzaneen to Road R529		
4	Tzaneen to N'wamitwa	Along a road east of Tzaneen to road R529		
5	Nkowankowa to Letsitele	Nkowankowa through east to Letsitele		

Table 20: list of major roads within the district

6.7.2 National Roads in Greater Tzaneen Municipality

The following are national roads under the custodianship of South African National Roads Agency Limited (SANRAL):

- R36: From outside Morebeng to junction R71 & R36 (junction Makgobaskloof & Modjadjiskloof roads)
- R71: From Haenertzburg to Gravelotte (junction R40 & R71 roads)

All roads works in these sections of the roads are the responsibility of SANRAL and so far maintenance is quality controlled.

6.7.3 Provincial and District Roads Services Levels

Municipality	Tarred roads (km)	% Tarred	Gravel roads (km)	% Gravel	Total
Greater Tzaneen	419,6	40,7	611,85	59,3	1031,45

Table 21: Provincial & District roads service levels

Source: Road Management Systems (RAL, 2007)

6.7.4 Lists of Greater Tzaneen Municipality internal streets/roads.

Order (General by Ward)	Project Number	Village	Project
1	1.1.1	Senopelwa Village	Stormwater damaged main streets to be regravelled in Senopelwa to Masopha Senior Secondary School
2	1.1.2	Senopelwa Village	Stormwater damaged main streets to be regravelled in Senopelwa
3	1.1.3	Senopelwa Village	Main connector road between the four villages to be paved (Senopelwa, Matswa, Palana, Senakwe)
4	1.2.1	Mantswa Village	Main street in Mantswa to be regravelled
5	1.2.2	Mantswa Village	Matswa Village internal streets to be regravelled
6	1.3.1	Pelana Village	Pelana Village main street to be regravelled
7	1.3.2	Pelana Village	Pelana Village internal streets to be regravelled
8	1.4.1	Senakwe Village	Senakwe Village main street to be regravelled
9	1.4.2	Senakwe Village	Senakwe Village internal streets to be regravelled
10	1.4.3	Senakwe Village	Senakwe Village require traffic calming due to high accident rate on D3195 near the Mokwakwaila Post Office (RAL)
11	1.5.1	Maunatlala Village	Maunatlala Village main street to be regravelled
12	1.5.2	Maunatlala Village	Maunatlala Village internal streets to be regravelled
13	1.6.1	Moloko Village	Moloko Village internal street to be regravelled
14	1.6.2	Moloko Village	Moloko Village main streets to be regravelled
15	1.7.1	Patamedi Village	Patamedi Village main streets to be regravelled
16	1.7.2	Patamedi Village	Patamedi Village internal streets to be regravelled
17	1.8.1	Morapalala Village	Morapalala Village main streets to be regravelled
18	1.8.2	Morapalala Village	Morapalala Village internal streets to be regravelled
19	1.R.1	Morapalala Village	Link road between Ezakaya/Patamedi and Morapalala from D3198 to D3237 has drainage issues due to relief and requires stormwater drainage
20	1.SW.1	Senakwe Village	Low Water Bridge needed to link villages (Mantswa with Palana and Senakwe) near Senakwe Primary School
21	1.SW.2	Senopelwa Village	Low Water Bridge needed to link villages (Mokope with Senopelwa)
22	1.SW.3	Senopelwa Village	Low Water Bridge needed to link villages near Masopha Senior Secondary (Senopelwa with Mantswa)
23	1.SW.4	Senopelwa Village	Low Water Bridge needed to link villages (Mokope with Senopelwa)
24	1.SW.5	Senopelwa Village	Low Water Bridge needed to link villages near Senobela Clinic (Mokope with Senopelwa)
25	1.SW.6	Senopelwa Village	Low Water Bridge needed to link villages (Mokope with Senopelwa)

26	1.SW.7	Senopelwa Village	Low Water Bridge needed to link villages (Senopelwa with Mantswa)
27	1.SW.8	Senopelwa Village	Low Water Bridge needed to link villages (Mokope with Senopelwa)
28	2.1.1	Mawa	D3200 from Mokwakwaila to Mawa Road to be paved from D3187 up to Khewethwane High School and on to Mawa Primary School (RAL)
29	2.1.2	Mawa	D3229 from D3200 at Mawa Block 8 to Mawa Block 9 to be paved up to D3227 and Masefora Primary School (RAL)
30	2.1.3	Mawa	D3187 to be paved from Mokgwati Clinic eastwards to Lekwareng via Mashooro High School
31	2.1.4	Mawa Block 9	Cemetery in Mawa Block 9 access road to be regravelled
32	2.1.5	Mawa Block 8	Road from Mawa Block 8 to Mawa Block 5 regravelling and construction of a culvert.
33	2.1.6	Mawa Block 9	Require bridge on D3189 (RAL)
34	2.R.1	Mawa Block 8	D3198 from Mokwakwaila to Mawa Road to be paved (RAL)
35	3.1.1	Ga-Wale Village	Road from Mathabeni to Ramoshinyadi to be regravelled D3198 (RAL)
36	3.1.2	Ga-Wale Village	Road from Sethabe to Mawa Block 12 to be regravelled for the graveyard
37	3.1.3	Ga-Wale Village	Road from Bosetsi Joyce to Malatji Lawrence to be regravelled.
38	3.1.4	Ga-Wale Village	Road from Malatji Matome to Lekgowa Creche to be regravelled
39	3.1.5	Ga-Wale Village	Road from Ebeneze Lounge to Masedi Steyn to be regravelled.
40	3.1.6	Ga-Wale Village	Road from Makobo to Modidima to be regravelled
41	3.1.7	Ga-Wale Village	Road from Ooghoek School to Ramathoka to be regravelled.
42	3.1.8	Ga-Wale Village	Road from ZCC Church to main paved road to be regravelled
43	3.1.9	Ga-Wale Village	Road from Mawilies to Old graveyard to the paved road to be regravelled
44	3.1.10	Ga-Wale Village	Road from Steve Kapa to Mosina to be regravelled
45	3.1.11	Ga-Wale Village	Road from Ga-Wale/Ooghoek to Morwatshehla/Wale to be regravelled
46	3.2.1	Miragoma Village	Construction of bridge/culvert to Ramotshinyadi (D3198) (RAL)
47	3.2.2	Miragoma Village	Silver Street to be regravelled and crossing over the Merekome River
48	3.2.3	Miragoma Village	Road from Papala to Malapane Peter to be regravelled
49	3.2.4	Miragoma Village	Road from Masetla to Mabobe/Ramothwala to be regravelled
50	3.3.1	Radoo Village	Road from Xihoko taxi rank to Joppe to be regravelled. RAL D3252
51	3.3.2	Radoo Village	Road to Albert Mohale to Mochabi to be regravelled.
52	3.3.3	Radoo Village	Road from Danie Ngobeni to Matsebetsebe to be regravelled
53	3.3.4	Radoo Village	Road from Mooi Kahle to Shai Tarven to be regravelled
54	3.3.5	Radoo Village	Road fro Maimele to Mthombeni to be regravelled
55	3.3.6	Radoo Village	Road from Nkuna to Chomna Chop Spaza to be regravelled
56	3.3.7	Radoo Village	Road from Nkuna Lounge to Ndzungulwana School to be regravelled
57	3.SW.1	Ramotshinyadi	Low-water bridge/stormwater culverts required in Miragoma (Ramotshinyadi)

58	4.1.1	Nwamungololo	Road D3186 from Nwamungololo to D3198 to be paved. Damaged bridge to be repaired or new bridge constructed. (RAL)
59	4.1.2	Nwamungololo	Road from Nwamungololo (D3186) to Mookgo Block 6 via Seruluru to be paved, road signs to be installed and speed control to be installed.
60	4.2.1	Mookgo Block 7	Mookgo Block 7 road from Molokwane Primary School to Mamoding High School to be regravelled
61	4.2.2	Mookgo Block 7	Mookgo Block 7 road from Mamoding High School to Xiburi graveyard to be regravelled
62	4.2.3	Mookgo Block 7	Mookgo Block 7 internal road to be regravelled
63	4.3.1	Mookgo Block 6	Road to Raolane Spaza to Nkuna to be regravelled
64	4.3.2	Mookgo Block 6	Road to sport ground to be regravelled
65	4.4.1	Nwamungololo (Rikhotso) Village	Road from Mathebula Iris to Mahlaweto be regravelled
66	4.4.2	Nwamungololo (Rikhotso) Village	Road from Malatji Werewere to Marata Street to be regravelled.
67	4.4.3	Nwamungololo (Rikhotso) Village	Road from January Mdaka to Sebashe Café to be paved, road signs to be installed and speed control.
68	4.5.1	Xihoko Village	Road from taxi rank to white house to be regravelled.
69	4.5.2	Xihoko Village	Tapi Road to Peter Cross to be regravelled.
70	4.5.3	Xihoko Village	Road from tribal office to Mayimela to be paved, road signs and speed control installed.
71	4.5.4	Xihoko Village	Matlou Road at Day by Day to be regravelled
72	4.R.1	Xihoko Village	D3198 from Mokwakwaila to Mawa Road to be paved (RAL)
73	4.SW.1	Nwamungololo	D3186 bridge north of Nwamngololo requires stormwater damage repairs (RAL)
74	4.SW.2	Nwamungololo	D3186 require a bridge over donga just north of Nwamngololo (RAL)
75	5.1.1	Mosiphane Village	Road to Munyunyu Primary School in Mosiphane Village to be regravelled
76	5.1.2	Mosiphane Village	Teeges Street via East extension in Mosiphane Village to be regravelled
77	5.1.3	Mosiphane Village	Road from Manchester Sports Ground to Munyunyu School in Mosiphane Village to be regravelled
78	5.1.4	Mosiphane Village	Main Street from Raulph Street to Sithole Street in Mosiphane Village to be regravelled
79	5.1.5	Mosiphane Village	Mugodeni Clinic acess street in Mosiphane Village to be regravelled
80	5.1.6	Mosiphane Village	Monyela Street up to Ngomana Street in Mosiphane Village to be regravelled
81	5.2.1	Mugwazeni Village	January Street in Mugwazeni Village to be regravelled
82	5.2.2	Mugwazeni Village	Moses Letseparela Street in Mugwazeni Village to be regravelled
83	5.2.3	Mugwazeni Village	Anania Street in Mugwazeni Village to be regravelled
84	5.2.4	Mugwazeni Village	Engine Street in Mugwazeni Village to be regravelled
85	5.2.5	Mugwazeni Village	Derrick Ngobeni Street in Mugwazeni Village to be regravelled
86	5.2.6	Mugwazeni Village	Zahel Street in Mugwazeni Village to be regravelled
87	5.2.7	Mugwazeni Village	Mathebula Spaza access street and new village extension road in Mugwazeni Village to be regravelled
88	5.2.8	Mugwazeni Village	Malubana Primary School to cemetery in Mugwazeni Village to be regravelled

5.3.1	Akanani Village	Road from Nkambako Primary School to Akanani School and
5.3.2	Akanani Village	new village extension. Requires culverts. Road from Bingo Spaza to Ngomana construction of new
		culvert/bridge Akanani School Street from Mojoloba Spaza to Akanani North
5.3.3	Extension	Extension regravelling
5.3.4	Akanani Village Extension	Malubana Primary School to cemetery to be regravelled
5.4.1	Maweni Village	Machete Street in Maweni Village to be regravelled
5.4.2	Maweni Village	Nkambako Supermarket to Majoloba Spaza via Maweni Cemetery to be regravelled
5.4.3	Maweni Village	Road from Maweni Clinic to Mathebula Street (Question Mark Ground) regravelling
5.4.4	Maweni Village	Road from Malubani Cemetery to Lucas Spaza via Shining Stars Sports Grounds regravelling
5.4.5	Maweni Village	Magwahwa High School to Akanani Primary School. To be regravelled
5.5.1	Malubani Village	Headman Malubani Street regravelling
5.5.2	Malubani Village	Vhulakanjani Primary School to Monyela Farm, Janeth Tavern, ZCC Church and PP Church to be regravelled in Malubani Village
5.5.3	Malubani Village	Nkasha Street (to Maheda Sports Ground, Rampedi Tavern) regravelling
5.5.4	Malubani Village	Mamitwa Street (to Alone and Jack Scrapyard) regravelling
5.5.5	Malubani Village	Road from Meshack Spaza to Gubuza Farm regravelling
5.5.6	Malubani Village	Low water bridge required. Difficult for learners during rain season
5.6.1	Mackery Village	AFM Church to Headman Mackery regravelling
5.6.2	Mackery Village	Road from Malubani School to Xipodzo bridge regravelling
5.6.3	Mackery Village	Road from Malubani Cemetery to Ten Ten Supermarket regravelling
5.6.4	Mackery Village	Buddrick Street to Suprice Driving School regravelling
6.1.1	Joppe Village	Joppe internal street via Gorshel to be regravelled
6.1.2	Joppe Village	Road from Nwamugewu to Staff Zitha to be regravelled
6.1.3	Joppe Village	Road from Mavabaza Primary School to D3252 to be regravelled.
6.1.4	Joppe Village	Road from Riswa John to Taxson Mkhavana to be regravelled
6.2.1	Mavele Village	Mavele Main Street to be regravelled
6.2.2	Mavele Village	Road from Baloyi Café to Magirigamba Street to be regravelled
6.2.3	Mavele Village	Mashere Street to the bottle store to be regravelled
6.2.4	Mavele Village	Road from Mavele Primary to the graveyard to be regravelled
6.2.5	Mavele Village	Road from the reservoir to Tlarihami Creche to be regravelled
6.3.1	Pjapjamela Village	Pjapjamela Main Street to be regravelled
6.3.2	Pjapjamela Village	Sakajan Street to Hitekani Gard to be regravelled
6.3.3	Pjapjamela Village	Former Councellor Baloyi Street to Zoo Tavern to be regravelled
6.3.4	Pjapjamela Village	Road from Windus to Nelson Ngobeni to be regravelled
6.3.5	Pjapjamela Village	Bingo Street to Frederic Mkhatshwa to be regravelled
	5.3.2 5.3.3 5.3.4 5.4.1 5.4.2 5.4.3 5.4.4 5.5.5 5.5.1 5.5.2 5.5.3 5.5.4 5.5.5 5.6.1 5.6.2 5.6.3 5.6.4 6.1.1 6.1.2 6.1.3 6.1.4 6.2.1 6.2.2 6.2.3 6.2.4 6.2.5 6.3.3 6.3.4	5.3.1 Extension 5.3.2 Akanani Village Extension 5.3.3 Akanani Village Extension 5.3.4 Akanani Village Extension 5.3.4 Akanani Village 5.4.1 Maweni Village 5.4.2 Maweni Village 5.4.3 Maweni Village 5.4.4 Maweni Village 5.5.5 Malubani Village 5.5.6 Malubani Village 5.5.6 Malubani Village 5.6.1 Mackery Village 5.6.2 Mackery Village 5.6.3 Mackery Village 5.6.4 Mackery Village 6.1.1 Joppe Village 6.1.2 Joppe Village 6.1.3 Joppe Village 6.2.1 Mavele Village 6.2.2 Mavele Village 6.2.3 Mavele Village 6.3.1 Pjapjamela Village 6.3.3 Pjapjamela Village 6.3.4 Pjapjamela Village

122	6.3.6	Pjapjamela Village	Hendry Ntimbani Street to Phides Street to be regravelled
123	6.4.1	Runnymede	Road to Runnymede Primary School to be regravelled
124	7.1.1	Seopeng	Paved road to two schools (Kheophene Primary School and Semarela Secondary School) has potholes and has to be resurfaced (steep gradient)
125	7.1.2	Seopeng	Road at Motarapana in Seopeng to be regravelled
126	7.2.1	Mathomeng	Road to Modipe Secondary School in Mathomeng to be regravelled
127	7.3.1	Morwasetla	Road D1350 from Madumane to Morwasetla to be paved. (RAL)
128	7.SW.1	Seopeng	D1350 stormwater issues through Seopeng at Botludi Primary School (RAL)
129	7.SW.2	Seopeng	Stormwater at Botludi Primary School through Seopeng at Botludi Primary School (RAL)
130	8.1.1	Semarela Village	Main road from Morutji to Semarela Village to be paved
131	8.1.2	Semarela Village	Regravel Sengange Street in Semarela Village
132	8.1.3	Semarela Village	Regravel ZCC Street in Semarela Village
133	8.1.4	Semarela Village	Schuping Street regravelling
134	8.1.5	Semarela Village	Rasetelo Street regravelling
135	8.1.6	Semarela Village	Maletere Street regravelling
136	8.2.1	Sethone Village	Road from Mmarakeng to Ramawela regravelling
137	8.2.2	Sethone Village	Road from Fruitshop to Sports Ground regravelling
138	8.2.3	Sethone Village	Road from Bus Stop to Kgorong regravelling
139	8.2.4	Sethone Village	Road from Bus Stop to Mogobi regravelling
140	8.2.5	Sethone Village	Road from Spiro to Sethone Primary School regravelling
141	8.3.1	Relela Village	Pave Main Road from Bus Stop to Relela Cemetery
142	8.3.2	Relela Village	Pave road from Mailula Reuben to Mathibela and Mabje A Kgoro Primary School
143	8.3.3	Relela Village	Road from Makete to Mapula Mawai regravelling
144	8.3.4	Relela Village	Road from Manaleng to Letsie regravelling
145	8.3.5	Relela Village	Road from Gideon to Rihlamfu regravelling and construction of a bridge/culvert.
146	8.3.6	Relela Village	Road from Bus Stop to Motrousi and Montopi regravelling
147	8.3.7	Relela Village	Road from Two for Joy to Mission Centre regravelling
148	8.3.8	Relela Village	Road from Ngobeni to Mokwena regravelling
149	8.3.9	Relela Village	Road from Sebopetsa to Shabri regravelling and realigning around electric pole within the road reserve/repositioning the electric pole
150	8.3.10	Relela Village	Road from Sebopetsa to Mmola regravelling
151	8.3.11	Relela Village	Road from Bus Stop to Ramatsoma regravelling
152	8.3.12	Relela Village	Main Road from Bus Stop to Ramatsome High School regravelling
153	8.3.13	Relela Village	Mable a Kgoro ro Manareng Day Care to be regravelled
154	8.4.1	Ramphelo/Seeteni Village	Road from Selepe to Mphatasediba regravelling

155	8.4.2	Ramphelo/Seeteni Village	Road fro Madiba to Ramatshie regravelling
156	8.R.1	Ramphelo/	Pave road to improve access to school (Mabje A Kgoro Primary School)
157	8.SW.1	Bokhuata	Adress stormwater issues in area between Relela and Sethome (Ward 8)
158	8.SW.2	Semarela Village	Adress stormwater issues in area around Mapitula
159	8.SW.3	Ramphelo	Upgrade low water bridge to improve access to school (Mabje A Kgoro Primary School)
160	8.SW.4	Relela Village	D3175 adress stormwater issues in Relela (RAL)
161	8.SW.5	Ramphelo	Upgrade low water bridge to improve access to school (Mabje A Kgoro Primary School)
162	8.SW.6	Relela Village	Adress stormwater issues in Relela to cemetery
163	8.SW.7	Relela Village	D3175 adress stormwater issues in Relela (RAL)
164	8.SW.8	Relela Village	Adress stormwater issues in Relela east of Mabje a Kgoro Primary School
165	9.1.1	Mopje Village	Pave road to Mopye High School and Tlhapedi Primary School in Mopye Village
166	9.1.2	Mopje Village	Tlapedi Primary School to Eskom via Cemetery regravelling
167	9.1.3	Mopje Village	Road from Headman Rabothata to Mopje High School regravelling
168	9.1.4	Mopje Village	Road from Rabothata to Khoza regravelling
169	9.1.5	Mopje Village	Road from Ramalepe to Mafoho regravelling
170	9.1.6	Mopje Village	Road from Tlapedi to Gezi regravelling
171	9.1.7	Mopje Village	Magigiyela Road regravelling
172	9.1.8	Mopje Village	Road from Motupa to Maake regravelling
173	9.1.9	Mopje Village	Road from Thabo Spaza to Headman regravelling
174	9.1.10	Mopje Village	Road to graveyard to be regravelled
175	9.2.1	Sebabane Village	Road from Moretli to Headman Kgatla (via cemetery) regravelling.
176	9.2.2	Sebabane Village	Road from Moretli to Sebabane (Mopje High School) regravelling
177	9.3.1	Kgwekgwe Village	Road from Sekholomela to Kelekeshe (via Makgomola) regravelling
178	9.3.2	Kgwekgwe Village	Road from Maenetja to Kelekeshe (via Motsai) regravelling
179	9.3.3	Kgwekgwe Village	Road from Khethapoye Primary School to Pastor Lekota regravelling
180	9.3.4	Kgwekgwe Village	Road from Khethapoye bus stop to Kgwekgwe (via Moyaba) low level bridge at Sefote.
181	9.3.5	Kgwekgwe Village	Bridge upgrade
182	9.4.1	Thako Village	Pave earth road to Thako Sefolwe Primary School and Malemela Primary School due to steep gradient and slippiryness when wet
183	9.4.2	Thako Village	Road from Sophe Spaza to Lebepe Church (via Tipeni) regravelling
184	9.4.3	Thako Village	Road from Mooshapoko to Kgwekgwe regravelling
185	9.4.4	Thako Village	Road from Mokhubidung to Jokong Assembles of God regravelling
186	9.4.5	Thako Village	Bridge required

187	9.5.1	Moleketla	Road from Lelope to Moshakgatepeng regravelling
188	9.5.2	Moleketla	Road from Selokela to Makola Dimpompini regravelling
189	9.5.3	Moleketla	Road from Kelekeshe to Mputlu regravelling
190	9.R.1	Motupa Village	Pave earth road to Tlhapedi Primary School due to steep gradient and slippiryness when wet
191	9.R.2	Motupa Village	Pave earth road to Tlhapedi Primary School due to steep gradient and slippiryness when wet
192	10.1.1	Marirone	Leoka to Mokgwathi Main Road to be paved
193	10.1.2	Marirone	Mamokhere village to Malatji Street stormwater damage to be repaired
194	10.1.3	Marirone	Road to Marirorone Cemetery to be regraveled
195	10.1.4	Marirone	Mamporte Street to be regravelled
196	10.1.5	Marirone	Mathipa village to Lebea Street to be regravelled
197	10.1.6	Marirone	Eketleng Street to be regravelled
198	10.1.7	Marirone	Molekane Street in Ramawela to be regravelled
199	10.1.8	Marirone	Road to Pholoahlaba Primary School to be regravelled
200	10.2.1	Kubjane Village	Road to Kubjane Cemetery to be regravelled
201	10.2.2	Kubjane Village	Mpope Street to be regravelled
202	10.2.3	Kubjane Village	Momamo Street to be regravelled
203	10.3.1	Motupa Village	Balepeng Street to be regravelled
204	10.3.2	Motupa Village	Molewa to English Street to be regravelled
205	10.3.3	Motupa Village	Hoshane Street to be regravelled
206	10.3.4	Motupa Village	Mohlaphone Street to be regravelled
207	10.3.5	Motupa Village	Motupa Kgomo Street to be regravelled
208	10.SW.1	Mapitula	Address stormwater issues in Mapitula around Mapitula Primary and D1327 (stonepitching and shaping road and side drains) (RAL and GTM)
209	10.SW.2	Mapitula	Address stormwater issues in Mapitula at Stanley Mopai Secondary School
210	10.SW.3	Mapitula	Low water bridge Required in Mapitula
211	11.1.1	Ward11	D3175 RAL regravel road
212	11.1.2	Ward11	RAL D1327 to pave
213	11.1.3	Ward11	Regravel all link roads to schools
214	11.1.4	Ward11	Fobene to Bukhuata regravel
215	11.1.5	Ward11	Fobene to Mandlakzi regravel
216	11.SW.1	Ward11	Improve stormwater drainage (Add culverts) on gravel road linking Fobene with Babanana
217	12.R.1	Nwamitwa, Mandlhazi	Regravel road to Mandlhazi cemetery from D3247
218	12.SW.1	Nwamitwa, Mandlhazi	Regravel road and address stormwater issues in Mandlhazi
219	13.1.1	Mbekwani Village	Road from Mbekwana to Mandlakazi to be regravelled
220	13.1.2	Mbekwani Village	Mother Street to be regravelled
221	13.1.3	Mbekwani Village	Banda Street to be regravelled

222	13.1.4	Mbekwani Village	Mfeyisi School Road to be regravelled
223	13.1.5	Mbekwani Village	White House Street to be regravelled
224	13.1.6	Mbekwani Village	Puyi Spaza Shop Street to be regravelled
225	13.1.7	Mbekwani Village	Willemina Street to be regravelled
226	13.1.8	Mbekwani Village	Dudu Street to be regravelled
227	13.1.9	Mbekwani Village	Gift Khosa Street to be regravelled
228	13.1.10	Mbekwani Village	Bampi street to be regravelled
229	13.1.11	Mbekwani Village	Silese Street to be regravelled
230	13.1.12	Mbekwani Village	Vhelemu Supermarket Street to be regravelled
231	13.2.1	Mandlakazi extension	Gomu Tarven Street to be regravelled
232	13.2.2	Mandlakazi extension	Devilious Street to be regravelled
233	13.2.3	Mandlakazi extension	Mholombo Street to be regravelled
234	13.2.4	Mandlakazi extension	Headman Madumelani Street to be Regravelled
235	13.2.5	Mandlakazi extension	Mnisi/Kapela Street to be regravelled
236	13.2.6	Mandlakazi extension	Ndlovu/Manyangatsani Street to be regravelled
237	13.3.1	Mandlakazi old settlement	Africa Street to be regravelled
238	13.3.2	Mandlakazi old settlement	Tsakani Primary Street to be regravelled
239	13.3.3	Mandlakazi old settlement	Risaba Street to be regravelled
240	13.3.4	Mandlakazi old settlement	Mageza Street to be regravelled
241	13.3.5	Mandlakazi old settlement	Mabata Street to be regravelled
242	13.3.6	Mandlakazi old settlement	Road from Nwanyembula to Seda Street to be regravelled
243	13.3.7	Mandlakazi old settlement	Pinaar Street to be regravelled
244	13.R.1	Nwamitwa	Regravel road and address stormwater issues on earth road linking Nwamitwa and Fofoza
245	13.SW.1	Mandlakazi	Address stormwater issues in Mandlakazi
246	13.SW.2	Mandlakazi	Add sidedrains on D3248 in Mandlakazi to relay stormwater away from 13.SW.1 between Tsakani and Fofoza (RAL)
247	14.1.1	Tzaneen	Repair potholes and overlay Deerpark Road (D978) and Tarentaal Rand Intersection (RAL)
248	14.1.2	Tzaneen	Install speedhump on Aqua Street between John Smit and Maritz Street In Tzaneen Ward 14
249	14.1.3	Tzaneen	Resolve fountains and subsoil drainage issues between Voortrekker Road and Maritz Street
250	14.1.4	Tzaneen	Reseal roads in Tzaneen Ext 6
251	15.1.1	Tzaneen	Resolve stormwater issues at Tzaneen Taxi Rank
252	15.1.2	Tzaneen	Rehabilitate R36 through Tzaneen (Sepekoe, Circle, Claude Wheatley) (SANRAL 2017)
253	15.1.3	Tzaneen	Resolve stormwater issues in Tzaneen CBD (Messer/Kew) due to fountains
254	15.1.4	Tzaneen	Resolve stormwater issues at Tzaneen in Kew Street

255	15.1.5	Tzaneen	Install speedhump on Billy Maritz Street In Tzaneen Ward 15	
256	15.1.6	Tzaneen	Van Velden Street from R36 to Tooley Street: Rehabilitate paved road and address fountain/subsoil water issues (truck use road as alternative to R36 through town)	
257	15.1.7	Tzaneen	Rehabilitate Sapekoe/Plantasie Street in Tzaneen Industrial Area	
258	15.1.8	Tzaneen	Rehabilitate Impala Street in Tzaneen Industrial Area	
259	15.1.9	Tzaneen	Reseal roads in Tzaneen	
260	15.1.10	Tzaneen	Rehabilitate Agatha Street main road into Tzaneen CBD via Tzaneen Laerskool	
261	16.1.1	Haenertsburg	Pave road to Haenertsburg cemetery	
262	16.1.2	Haenertsburg	Pave road to Haenertsburg refuse site (RAL)	
263	16.2.1	George's Valley	Repair potholes at bridge at the Hub along Georges Valley Road (D1286) (RAL)	
264	16.3.1	Topana Village	Regravel road (D3762) from Khujwana to Lenyenye (RAL)	
265	16.3.2	Topana Village	Serorobele Secondary School Road Regravelling	
266	16.3.3	Topana Village	Thabeng Primary School Road Regravelling	
267	16.3.3	Topana Village	Road to Sikhathi Primary School regravelling	
268	16.4.1	Sagabeni	Road to Joseph Mantja Junior Primary School to be regravelled	
269	16.4.2	Sagabeni	Road to Topana graveyard regravelling and a low level bridge	
270	16.5.1	Khujwana Village	Road to Khujwana graveyard paving and stormwater drainage.(RAL)	
271	16.5.2	Khujwana Village	Road to Khujwana Primary School to be regravelled	
272	16.5.3	Khujwana Village	Road to Khujwana Dam regravelling and low level bridge	
273	17.1.1	Mokgolobotho	Road through Mokgolobotho to be paved (Rain washes road away)	
274	17.1.2	Dan Village	Fix Potholes along main road through Dan (alternative to R36)	
275	17.R.1	Mokgolobotho	Regravel earth road through Mokgolobotho to give alternative route for taxis to pick up people than using R36	
276	17.R.2	Mokgolobotho	Pave road through Mokgolobotho to give alternative route for vehicles to bypass the congested R36/D673 intersection	
277	17.R.3	Mokgolobotho	Regravel road through Mokgolobotha from R36 via Sebone Primary School	
278	18.1.1	Khujwana Village	Stormwater measures needed for flooding of road in Khujwana	
279	18.2.1	Mohlaba Cross	Stormwater measures needed for flooding of roads in Mohlaba Cross	
280	18.3.1	Dan Village/Makgolobotho	Road to graveyard in Dan Village to be regravelled	
281	18.3.2	Dan Village/Makgolobotho	Regravel roads in Dan village and address stormwater issues	
282	18.3.3	Dan Village/Makgolobotho	Low level bridge required	
283	18.SW.1	Petanenge	Low level bridge required to connect Petanenge with Dan Village	
284	18.SW.2	Mbambamencisi	Mbambamencisi stormwater repairs on various streets	
285	19.1.1	Nkowankowa	Road from Kulani to Mondlane Section (via the Brickyard) repair/resurfacing	
286	19.1.2	Nkowankowa	Regravel Kaya Street in Nkowankowa	

287	19.1.3	Nkowankowa	Regravel road from Plaza to Chodesa in Nkowankowa
288	19.1.4	Nkowankowa	Regravel Nyandayeye Street from Codesa to Testing grounds
289	19.1.5	Nkowankowa	Rehabilitate road D5011 from Hoxani to Mariveni by RAL
290	19.R.1	Nkowankowa	Rehabilitate (asphalt overlay and base reconstruction) of main road (D5011) through Nkowankowa (RAL)
291	20.1.1	Dan Village	Main Road to R36/Build It/P&L hardware via Dan Village requires pothole repairs
292	20.1.2	Dan Village	Road to Dan Village cemetery regravelling and stormwater drainage
293	20.1.3	Dan Village	Road from Dan Village to Ka-Mohlaba low level bridge
294	20.1.4	Dan Village	Ka-Mohlaba internal streets stormwater drainage and regravelling
295	20.1.5	Nkowankowa	Rehabilitate (asphalt overlay and base reconstruction) of main road through Mbambamencisi and Nkowankowa
296	20.1.6	Nkowankowa	Rehabilitate (asphalt overlay and base reconstruction) of main road through Dan Village (also taxi route)
297	20.1.7	Nkowankowa	Rehabilitate (asphalt overlay and base reconstruction) shortcut from D5011 to Dan Village
298	21.1.1	Nkowankowa Block B	Gwayimana Street regravel
299	21.1.2	Nkowankowa Block B	Makgoro Street regravel
300	21.1.3	Nkowankowa Block B	Magatla Street regravel
301	21.1.4	Nkowankowa Block B	Mangatlo Street regravel
302	21.1.5	Nkowankowa Block B	Mangatlo Street regravel
303	21.1.6	Nkowankowa	Regravel internal roads and resolve stormwater issues in Nkowankowa to Bombeleni Primary School (Road 1)
304	21.1.7	Nkowankowa	Regravel internal roads and resolve stormwater issues in Nkowankowa to Bombeleni Primary School (Road 2)
305	21.2.1	Nkowankowa Block C	Regravel street to UPC Church
306	21.2.2	Nkowankowa Block C	Regravel street from Nkwashu scrapyard to Masungulo School
307	21.2.3	Nkowankowa Block C	Regravel street to Shikwambana Spaza Shop
308	21.2.4	Nkowankowa Block C	Regravel street to Nazareth Church
309	21.2.5	Nkowankowa Block C	Regravel street to Section C taxi rank
310	21.2.6	Nkowankowa Block C	Regravel street to indoor sports centre
311	21.2.7	Nkowankowa Block D	RAL D5011 Regravel street from Hoxani to Mariveni
312	21.3.1	Nkowankowa Block D	Rehabilitate (asphalt overlay and base reconstruction) of main road (Dr Mongwe Road) between Section D and Section C of Nkowankowa
313	21.3.2	Nkowankowa Block D	Regravel street to Madiba Tuckshop
314	21.3.3	Nkowankowa Block D	Regravel street to Pastor Maluleka Church.
315	22.1.1	Khoho	Complete paving of road D3767 to graveyard in Khoho (RAL) (Contract has stopped)
316	22.1.2	Khoho	Regravel Old Malaria Street in Khoho
317	22.2.1	Rita	Regravel road to Rita graveyard
318	22.2.2	Rita	Regravel connector road between RAL roads (D3767 and R36) in Rita
319	22.3.1	Mangweni	Construct low water bridge in Mangweni on road to cemetery

320	22.4.1	Lefara	Pave road to school
321	22.4.2	Mafarana	Regravel D3767 to Mafarana cemetery (RAL road to be done by GTM)
322	23.1.1	Mariveni	Pave road - Houses get a lot of dust
323	23.1.2	Mariveni	Road to clinic - fix potholes, regravel
324	23.1.3	Mariveni	Road with rail crossing,Flooding/muddy when it rains
325	23.1.4	Mariveni	Stormwater measures
326	23.1.5	Mariveni	Community unhappy with quality of road construction 2015,Soil blows onto tar Poor (RAL)
327	23.1.6	Mariveni	Bridge required learners walk to school
328	23.1.7	Mariveni	Water pipes leak and damage road
329	23.1.8	Mariveni	Road to be regravelled due to rain damage in Mariveni
330	23.1.9	Mariveni	Road to be regravelled due to rain damage in Mariveni
331	23.1.10	Mariveni	Install culverts to improve cross drainage and regravel
332	23.1.11	Mariveni	Regravel entrance road to Mariveni C
333	23.1.12	Mariveni	Road slippery when wet, improve stormwater measures and regravel
334	23.1.13	Mariveni	Road in poor condition, poor intersection. Regravel road and upgrade intersection
335	23.1.14	Mariveni	Road requires a culvert
336	23.1.15	Mariveni	Road to graveyard requires culverts and reshaping/stormwater measures as water ponds after rain
337	23.1.16	Letsitele	Pothole repairs and reseal internal roads in Letsitele
338	23.1.17	Letsitele	New road in Letsitele from garage to hill
339	23.2.1	Letsitele	Upgrade D8 through Letsitele (RAL)
340	23.2.2	Letsitele	Pothole repairs in Letsitele
341	23.SW.1	Shipungu	Address stormwater issues on D3986 near Shipungu (RAL) and regravel road
342	24.1.1	Sasekane	Road to Tinghitsi Primary School in Sasekane to be regravelled
343	24.2.1	Mohlaba Head Kraal	Road to graveyard in Mohlaba Head Kraal to be regravelled
344	24.3.1	Petanenge	Internal road in Petanenge from taxi rank to be regravelled
345	24.3.2	Petanenge	Road to Marito Combined Primary School in Petanenge to be regravelled
346	24.3.3	Petanenge	Road to graveyard in Petanenge to be regravelled
347	24.4.1	Makotlo	Internal road in Makotlo to Malwandla Primary School to be regravelled
348	24.4.2	Makotlo	Road linking Sangoma with Makotlo to be reshaped and attention to stormwater
349	24.4.3	Makotlo	Road from D3766 to Zangoma Clinic be regravelled
350	25.1.1	Tsanko	Road to Nyantshiri Primary School to be regravelled
1	1	NA 1-C	Road D3768 to Library to be regravelled (RAL)
351	25.1.2	Mulati	Trodu D3700 to Library to be regravelled (TAL)
351 352	25.1.2 25.1.3	Sedan	Internal road in Sedan to D3767 to be regravelled

354	25.1.5	Mafarana	Road to schools in Mafarana to be regravelled
355	25.1.6	Sedan	Address stormwater issues inside Sedan village
356	25.5.1	Bonn	Road to drop-in centre and Mbangwa Primary School in Bonn to be regravelled
357	25.SW.1	Sedan	Upgrade low-water bridge on D3767 through Sedan (RAL)
358	26.1.1	Hweetji	D3896 to be regravelled (RAL)
359	26.1.2	Ward 26	Road D3772 from Julesburg to old Bordeux to be regravelled (RAL)
360	26.1.3	Rhulani	Road from Julesburg to Rhulani Primary School to be regravelled
361	26.1.4	Rhulani	Regravel all internal roads within Rhulani
362	26.SW.1	Ward 26	Replace existing low water bridge with bridge
363	27.1.1	Malekeke	Road from D3893 to D3890 to be regravelled
364	27.1.2	Malekeke	Road from Bokgaga High School to Malekeke and D4132 to be regravelled
365	27.1.3	Shiluvane	Road to Shiluvana Hospital from D4132 in Shiluvane to be regravelled
366	27.1.4	Malekeke	Road from D4122 to Khataza High School in Shiluvane to be regravelled
367	27.1.5	Pharare	Road from Malatji to Mmasathwana via Nyesa in Pharare to be regravelled
368	27.1.6	Pharare	Road from Cell C to Phepeni to be regravelled
369	27.1.7	Pharare	Road to church in Pharare to be regravelled
370	27.1.8	Shiluvane	Road to Shiluvane graveyard to be regravelled
371	27.1.9	Malekeke	Road from Shiluvane to Shoromone village via Shiluvane west to be regravelled
372	27.1.10	Malekeke	Road from Sonkwa Magret to Mahhlo via Chippa in Mogapeni to be regravelled
373	27.1.11	Myakayaka	Regravel internal roads in Myakayaka
374	28.1.1	Burgersdorp	Regravel road to Carlotta HIV Clinic in Burgersdorp between D3769 and R36
375	28.1.2	Burgersdorp	Road to Timangeni School to be regravelled
376	28.1.3	Burgersdorp	Address stormwater issues on D3769 through Burgersdorp to reduce flooding in town (RAL)
377	28.2.1	Gabaza	Road to Gabaza/Moime graveyard to be regravelled and stormwater issues addressed
378	28.3.1	Phephene	Road to Phephene graveyard to be regravelled
379	28.3.2	Phephene	Road D3892 from D3770 to 2 schools (Phepene L&H Primary School and Molati Primary School) to be regravelled (RAL)
380	28.4.1	Pharare	Drift Floods - fix stormwater issues in Pharare
381	28.R.1	Gabaza	Address stormwater issues on gravel road D3769 (RAL)
382	29.1.1	Sunnyside	Rehabilitate D3770 through Sunnyside (RAL)
383	29.1.2	Burgersdorp	Grading and regravelling of all internal streets (Sunnyside/Burgersdorp)
384	29.1.3	Burgersdorp	Road to Phepheni graveyard to be regravelled
385	30.1.1	Ramalema	Road to Mabushe High School in Ramalema to be regravelled
386	30.1.2	Ramalema	Road to Malesa cemetery in Maselapata to be regravelled

387	30.1.3	Ramalema	Road to Phiriyanka cemetery to be regravelled
388	30.1.4	Ramalema	Road to Nelson Ramodike Secondary School in Ramalema to be regravelled
389	30.1.5	Ramalema	Road from Ramalema to Maselepate to be regravelled and stormwater issues addressed
390	30.1.6	Ramalema	Regravel internal roads in Ramalema
391	30.R.1	Ramalema	Road from Ramalema to Lenyenye to be paved and stormwater issues to be addressed
392	30.R.2	Ramalaema	Regravel Road D3881 (RAL)
393	31.1.1	Moime	Road to Moime/Lenyenye graveyard and Mogoboya Ramodike Primary School to be regravelled
394	31.1.2	Moime	Regravel internal road in Moime and address stormwater issues to link D4157 with D3881
395	31.1.3	Lenyenye	Regravel internal road and address stormwater issues in Lenyenye south of Matsetseu Combined School and Lenyenye Sport Stadium
396	31.1.4	Lenyenye	Regravel internal road and address stormwater issues in Lenyenye to Marumogase Primary School
397	31.1.5	Lenyenye	Regravel internal road and address stormwater issues in Lenyenye south of Matsetseu Combined School and Lenyenye Sport Stadium and R36
398	32.1.1	Moime	Road between Bridgeway and Moime to be paved
399	32.1.2	Moime	Regravelling of internal streets at Moime
400	32.1.3	Moime	Regravelling of internal streets at Muhlaba Cross
401	32.1.4	Moime	Regravelling of internal streets at Shikwambana
402	32.1.5	Moime	Regravelling of internal streets at Wisani
403	32.1.6	Moime	Road to Moime graveyard to be regravelled
404	32.1.7	Xikwambana	Upgrade gravel access road D4157 to paved road from R36 to Xikwambana (RAL)
405	32.SW.1	Ward 32	Current bridge to be checked
406	33.1.1	Ward 33	Road to Thabina Cemetery in Moime to be regravelled
407	33.1.2	Ward 33	Road from Mhlava Cross to Moime to be regravelled
408	33.1.3	Ward 33	Road from Lenyenye to Mmashile to be regravelled
409	33.1.4	Ward 33	Road D3880 from Lenyenye to Thabina to be regravelled (RAL)
410	33.1.5	Ward 33	Main Road D3880 to Thabina to be regravelled (RAL)
411	33.1.6	Ward 33	Road from Thabina to Rasebelane to be regravelled
412	33.1.7	Ward 33	Road from Leolo to Bokgaga to be regravelled
413	33.1.8	Ward 33	Road from Mmashile to graveyard to be regravelled
414	33.1.9	Ward 33	Mmaphala to graveyard to be regravelled
415	33.1.10	Ward 33	Road to Mmaphala graveyard to be regravelled
416	33.1.11	Ward 33	Road from Ramoraqa to Ramoba to be regravelled
417	33.1.12	Ward 33	Road from Mosorone to Tribal to be regravelled
418	33.1.13	Ward 33	Road from Maake to Serare to be regravelled
419	33.1.14	Ward 33	Road from Maake to Dipatsene to be regravelled.
	L	1	<u>1</u>

420	33.1.15	Ward 33	Road from tribal to graveyard to be regravelled
421	33.1.16	Ward 33	Road to private graveyard in Yosmit to be regravelled
422	33.1.17	Ward 33	Road to private graveyard in Yosmit to be regravelled
423	33.1.19	Moime	Stormwater measures required
424	34.1.1	Khopho/Longvalley	Road D3873 from Lephaphane to Dipeng regravelling (RAL)
425	34.2.1	Lephaphane/Mahlongwe	Road from Mmarakeng to Craighead regravelling
426	34.2.2	Lephaphane/Mahlongwe	Road from Matapa to Ga-Majele bottlestore regravelling
427	34.3.1	Rasebalane	Road to Mogabe Primary School and Mahlane High School in Lephepane to be regravelled
428	34.3.2	Rasebalane	Mogabe Road to Ga-Pendah - low level bridge
429	34.3.3	Mogoboya	Internal roads in Mogoboya to be regravelled
430	34.4.2	Mogoboya	Regravel road to Lehphepane Primary School
431	34.4.3	Khopo	Regravel road to Mokhapa High School
432	34.4.4	Khopo	Regravel road to Maje Primary School
433	34.SW.1	Khopo	Low water bridge in Khope
434	34.SW.2	Mogoboya	Low water bridge in Mogoboya
435	35.1.1	Tshidinko	Road from Tsidinko to Ga-Rashiveshele/Semana Cemetery regravelling and a bridge/culvert at Mogabe River.
436	35.1.2	Tshidinko	Crossing to graveyard - culvert required
437	35.3.1	Sepopo	Road from Maake Clinic to Bessie Maake High School and Majakaneng cemetery regravelling and bridge/culvert next to Ga-Titos General Dealer
438	35.3.2	Sepopo	Road from Rasemana High Sschool to Lenyenye and Nelson Ramodike High School upgrading and installation of stormwater drainage with two culverts.
439	35.3.3	Sepopo	Road from Sefatene to Maake Clinic Main Street upgrading and installation of stormwater drainage.
440	35.4.1	Ramalema	Semana primary School to Dr. CN. Phathudi hospital link road link streets upgrading, installation of stormwater drainage and two culverts.
441	35.4.2	Ramalema	Road from Tsidinko to Makhubidung upgrading, installation of storwater drainage and a bridge at Semana river.
442	35.5.1	Shiluvane	Topana Scrapyard to Semana Cemetery access road upgrading and installation of stormwater drainage and one culvert.
443	35.6.1	Masepalata	Culvert required
444	35.7.1	Sunnyside	Mokhomotji to Ba-Tlabine brick yard regravelling and a bridge /culvet next to The Real Tavern
445	35.R.1	Maselapa	Pave link road between Maselapata and Mokomotsie to link D3890 with D3881

Source: GTMRoads and Storm water Master Plan (Draft) 2016/17

6.8 Roads and Storm water Challenges

- Insufficient funding for re-gravelling and tarring of municipal roads Insufficient funding for storm water control
- Insufficient funding for maintenance of municipal gravel roads and internal streets

- There are no enough labourers to construct stone pitching, wing walls and other maintenance related tasks which need to be done by Labourers.
- One old grader needs to be maintained and R200, 000.00 is needed for its refurbishment.
- The municipality is sometimes forced to maintain roads which need to be attended to by the Department of Roads and Transport as they take too long to maintain them. This has a negative effect on our programme and budget.

6.9 Solutions for challenges

- Road management system to help with maintenance of all surfaced / paved roads estimated at R1, 5 million.
- Priority be given to areas where there's potential for cost recovery and these areas are already receiving 24 hour water service places like Dan, Khujwane, Mariveni and Muhlava villages
- These areas are strategic growth points of the municipality and have a high potential for cost recovery on services.
- Employment of general workers for roads and storm water maintenance

6.10 Roads and Storm water backlogs

- There is a backlog on roads and storm water since that a lot of roads are still gravel and some of the tarred roads need rehabilitation
- Due to non- availability of roads master Plan we don't have the actual backlog figures.

6.11 HIV/AIDS mainstreaming on Roads and Storm water

- The provision of quality and accessible roads in our communities is critical for the provision of quality health care for our people.
- The provision of workplace HIV and AIDS education interventions to construction workers on site will also increase levels of HIV knowledge and responsibility

6.12 Gender mainstreaming on Roads and Storm water

- The municipality should begin to look at a gender perspective in the design of rural roads operations to improve the quality of both roads and road maintenance, promote overall entrepreneurial capacity, and increase job opportunities for women.
- Increasing women involvement in small-scale contracting also adds to their income-generating options. However,
 there are constraints on their involvement in labour-based works. These include' negative perceptions by men,
 both within the household and the community as well as contracting procedures that may inadvertently exclude
 women. Male prejudice must be reduced and provisions that ensure that contractors comply with measures to
 ensure gender equality must be enforced.
- The municipality must stimulate the development of female-owned construction enterprises by defining more flexible criteria for selection of enterprises to be trained as small and medium rehabilitation contractors, thus removing the present bias towards firms led by technically qualified male degree holders.

6.13 Disability mainstreaming on Roads and Storm water

- The provision of basic services such as quality and accessible roads infrastructure could assist in restoring the social integration and dignity of the individual disabled person in our communities.
- The design of our roads should be in such a way that disabled persons have easy access such as pedestrian crossings, parking's, pavements etc.

7. WASTE MANAGEMENT

7.1 LEGISLATIVE FRAMEWORK

The following acts/legislations are only a few most important ones to regulate matters relating to Waste Management in our country:-

	country.				
Le	gislation	Su	mmary/Scope of Legislation		
A.	National Environmental Waste Management Act (Act 59 of 2008)	1. 2. 3. 4. 5.	To reform the law regulating waste management in order to protect health and the environment by providing reasonable measures for the prevention of pollution and ecological degradation and for securing ecologically sustainable development; To provide for institutional arrangements and planning matters; To provide for national norms and standards for regulating the management of waste by all spheres of government; to provide for specific waste management measures; To provide for the licensing and control of waste management activities; To provide for the remediation of contaminated land; to provide for the national waste information system; To provide for compliance and enforcement;		
B.	Environmental Management Act (Act 107 of 1998)	1.	To provide for co-operative, environmental governance by establishing principles for decision-making on matters affecting the environment, institutions that will promote co-operative governance and procedures for co-ordinating environmental functions exercised by organs of state;		
C.	Environmental Conservation Act (Act 73 of 1989)	1.	To provide for effective protection and controlled utilization of the environment		
D.	Greater Tzaneen Municipality Solid Waste By-Law, Notice no 12 of 1990	1.	To regulate management of storage and collection of solid waste		

7.2 POWERS AND FUNCTION ON WASTE MANAGEMENT

- The mandate of GTM is to provide all households with a basic removal service to protect the environment for the benefits of future and present generations through legislative and other measures to prevent pollution and ecological degradation promote conservation to secure sustainable development
- 2) Section 84 read with Section 85 of the Municipal Structures Act 117 of 1998; determine the division of powers and functions between and such require Landfill-site to be a district function for more than one municipality
- 3) The Department of Environmental Affairs already resolved that a process of Landfill "REGIONALIZATION" must be pursued, which is aligned with Sec. 84 (1) (e) (iii) of the above-mentioned Act
- 4) International Guidelines / Prescriptions
 - a) The Rio declaration
 - b) The Agenda 21 principles
 - c) Kyoto protocol
 - d) The recent Copenhagen agreement
 - e) 19 x other International agreements
- 5) The National Context
 - a) The Bill of Rights (Section 24) of the National Constitution provides as follows:
 - i) "Everyone has the right to an environment that is not harmful to their health or well-being"
 - b) The Environmental Management Act (Act 107 of 1998)
 - c) The Environmental Waste Management Act (Act 59 of 2008)
 - d) Environmental Conservation Act (Act 73 of 1989)
 - e) The Solid Waste By-Laws (Notice 12 of 1990)
 - f) The Waste Management Policy

7.3 DESCRIPTION OF THE REFUSE COLLECTION FUNCTIONS

- 1) Waste Minimization
 - a) Key Issues
 - i) Recycling
 - (1) Recycling at source from business & industrial premises is undertaken in all formal suburbs via:-
 - (a) Tzaneen
 - (b) Nkowankowa
 - (c) Lenyenye
 - (d) Letsitele
 - (e) Haenertsburg
 - (2) Collection and transportation of recyclable materials is being undertaken by a licensed Section 25 "Transporterof-Waste" as follows via:-
 - (a) Domestic recycling is collected at Schools partaking in the recycling programme, where residents on voluntary basis deliver the materials at such School Drop-of-Facilities
 - (b) Business- & Industrial premises are being motivated via the tariff-methodology... <u>recycle more and reduce</u> your municipal-bill
 - ii) Composting
 - (1) Organic waste (garden) is treated at a basic technology composting site, which effectively contribute towards:-
 - (a) Saving airspace in extending the life-span of the Landfill-site
 - (b) Mitigation of the formation of methane-gas (Greenhouse-gas) from the Landfill-site
 - (2) No tub-grinder is available, which place a limitation on the texture of bulky organic-waste to be composted
 - (3) Collection and transportation of organic- materials is being undertaken by a licensed Section 25 "Transporter-of-Waste" as follows via:-
 - (a) Composted materials is being transported to another "Permitted Compost-site where further processing take place suitable for the agricultural markets
 - iii) Re-use
 - (1) Re-use of firewood (tree-stumps and -logs) from the Landfill are delivered to various rural D.o.C.s for utilization
 - (2) Re-use of firewood (tree-stumps and -logs) from the Landfill contribute towards:-
 - (a) Saving airspace in extending the life-span of the Landfill-site
 - (b) Mitigation of the formation of methane-gas (Greenhouse-gas) from the Landfill-site
 - (c) Mitigation of deforestation-practices
 - iv) Rural Waste Management
 - (1) 33,600 (31%) H/h's in rural-areas receive a basic removal service or level 2- service via:-
 - (a) Community transfer to central collection point (medium density settlements) {10 40 x dwellings /ha}
 - (2) 66,550 (61%) H/h's using communal dump + own refuse dump and do not receive EVEN a level 3-service being defined as follows via:-
 - (a) On-site appropriate and regularly supervised disposal in areas designated by the municipality (mainly to remote rural areas with low density settlements and farms supervised by a Waste Management Officer) { ≤ 10 x dwellings /ha}
 - (3) The procurement of a minimum of 16 x W.D.W.'s (Waste-Development-Workers) to do awareness activities are URGENTLY required as follows via:-
 - (a) Awareness- & clean-up campaigns at various W.S.A.'s (Waste Service Areas)
 - (b) Activate the operationalization of 98 x rural D.o.C.s which were erected but at present became dysfunctional
 - (c) It is anticipated that it will become "White Elephants "if dedicated intervention are not implemented i.t.o. the National B.R.R.-Policy
 - (4) The skips have been provided for in central collection points in the following rural areas: Xihoko, Nkambako, Runnymede, Relela,
 - b) Intervention
 - i) Recycling
 - (1) The registration of 2 x Section 25 T.o.W.'s (Transporters-of-Waste) was finalized to collect & transport recyclable-materials via;-
 - (a) MGK Box @ Tzaneen
 - (b) Protonka @ Modiadiiskloof
 - ii) Composting
 - The registration of a Section 25 T.o.W.'s (Transporters-of-Waste) was finalized to collect & transport organicmaterials
 - (2) The procurement of a M.S.P. with appropriate equipment to operate compost-making, as part of Landfill management was finalized

- iii) Rural Waste Management
 - (1) <u>Declaration of demarcated localities for BRR Services</u>
 - (a) That Council (Town planning) ensures the demarcation of W.S.A.s (Waste Service-Areas) indicating settlement densities to enable the Waste Division to determine a collection, transportation & disposalmethodology
 - (2) Financing basic refuse removal services
 - (a) Council via the C.F.O. ensure to:-
 - (i) Investigate an appropriate tariff- & billing-system for non-indigent households in rural areas
 - (ii) Investigate the allocation of sufficient E.S.G. (Equitable Share Grant) to ensure BRR-services to all indigent households in the area of jurisdiction
 - (iii) Investigate other funding mechanisms as proposed in the National Policy via:-
 - 1. Other taxes and/or Cross-subsidies
 - 2. Additional fixed waste-rates
 - 3. E.P.W.P.-grant allocations
 - 4. M.I.G.-grant allocations
 - (iv) Establish an updated and reconciled Indigent-register, inclusive of the Rural-Area
 - (3) Institutionalization of BRR service
 - (a) Council via Corp. Services (H.R.) ensure to:-
 - (i) Develop the necessary staff-establishment on the organizational layout of the Community Services Department (Waste Management Division) to enable the Waste Division to render BRR-services via:-
 - 1. Storage
 - 2. Collections & transportation
 - 3. Treatment
 - 4. Disposal
 - 5. Education & Awareness raising
 - (b) That Council re-confirm the appointment of W.D.W.'s (Waste Development Workers)
 - (4) I.D.P. projects registration
 - (a) Council via C.S.D. & I.D.P.-Office ensure to:-
 - (i) To register 66 x projects as I.D.P.-projects & subsequent prioritization
 - (ii) That appropriate project-prioritization be conducted to ensure dedicated implementation of the programme in all un-serviced areas
 - (5) Appointment of Service-Providers from Communities
 - (a) Council via S.C.M.U. ensure to:-
 - (i) Develop appointment-procedures to ensure "Community Empowerment" in the different W.S.A.'s for the collections & transportation
 - 1. 1 x T.o.W. each in all 66 x W.S.A.`s
 - 2. M.S.P./-s for "bulk-removals" to the Landfill-site
 - (6) Implementation
 - (a) Council via C.S.D. ensure to:-
 - (i) To implement the Rural Waste Minimization Programme as soon as possible after final approved I.D.P. // Budgets
- 2) Collection & Transportation
 - a) Key Issues
 - i) Kerbside collections is rendered at the following suburbs (represents only 8% of all households) via:-
 - (1) Nkowankowa
 - (2) Lenyenye
 - (3) Letsitele
 - (4) Haenertsburg
 - (5) Tzaneen
 - ii) 92% of all households representing ± rural households do not receive a FULL kerbside collection
 - (1) The cost to address the service in full (urban & rural) with immediate effect, will be approximately ± R138, 000,000-00 p.a.(Source: Stats SA Census 2011)
 - iii) Litter Picking
 - (1) Urban streets, main roads & urban taxi / bus ranks are cleaned on a regular and period schedule from all debris and solid waste
 - (a) 48,192 m³ are collected monthly-show a SHARP increase since 2014/15 (29,021 m³) mainly because of a higher influx of daily commuters to Tzaneen suburbs
 - (2) Roads and streets @ rural areas are not yet FORMALLY being attended to due to budget-constraints

- iv) Vehicle replacements
 - (1) Replacement on a 5 x year schedule s had to be implemented by the Mechanical Workshop
 - (2) BIG backlogs in service-standards exist due to the SLOW rate of repair-& maintenance programme
- v) H.C.R.W. removals
 - (1) The service is at present being rendered by a M.S.P. satisfactorily
- b) Intervention
 - i) See paragraph 7.3 (iv) above at Rural Waste Management
 - ii) Cost recovery for rural removals had to be debited against the relevant accounts
 - iii) Appointment of staff for Rural Waste Management
 - iv) Replacement programme of vehicles which had to commenced in 2014/15 must be strictly adhered to
 - v) Repair- & maintenance programme of vehicles must be strictly adhered to
- 3) Treatment & Disposal
 - a) Key Issues
 - i) One 11 x ha permitted landfill classified as a G.M.B- site, are managed in compliance with specifications ,with an expected life-span of the site is ± 15 x years
 - ii) Lack of weather-proof entrance & internal roads @ Landfill & D.o.C.s
 - iii) Drop-of Centers (D.o.C.s) each situated at via:-
 - (1) Nkowankowa
 - (2) Lenyenye
 - (3) Letsitele
 - (4) Haenertsburg
 - (5) 6m³ skips utilized for this purpose and are cleaned on a daily basis at the Tzaneen Landfill.
 - (6) All D.o.C.s are managed by a Service Provider
 - b) Intervention
 - i) Engagement by Top-Management with the M.D.M. to initialize the establishment of a District Landfill in accordance with the National Waste Sector Plan
 - (1) Section 84 read with Section 85 of the Municipal Structures Act 117 of 1998; determine the division of powers and functions between and as such require Landfill-site to be a district function for more than one municipality
 - (2) Landfill "REGIONALIZATION" must be pursued as part of the national Waste Management Strategy (aligned with Sec. 84 of the above-mentioned Act)
 - ii) Civil Engineering to address Roads & Storm water maintenance at the Landfill & D.o.C.s
- 4) Pollution Control
 - a) Key Issues
 - 9 x public toilet blocks managed as follows via:-
 - (1) 6 x blocks at Tzaneen
 - (2) 1 x block at Nkowankowa
 - (3) 1 x block at Letsitele
 - (4) 1 x block at Haenertsburg
 - (5) 1 x block at Lenyenye (partly operational)
 - (6) Occupation of toilet-block
 - (a) There is a shortage of toilets as follows due to occupation-ration via:-
 - (i) 6 x blocks at Tzaneen= ± 117 x toilets
 - (ii) 1 x block at Nkowankowa = \pm 10 x toilets
 - (iii) 1 x block at Letsitele = \pm 5 x toilets
 - (iv) 1 x block at Haenertsburg = 0 x toilets
 - (v) 1 x block at Lenyenye = \pm 5 x toilets
 - ii) Law Enforcement
 - (1) Appointment of 2 x Environmental Law Enforcement Officers delayed due to lack of Workload-assessment & organizational layout
 - iii) Awareness
 - (1) Lack sufficient number of W.D.W.'s in Rural Waste Programme
 - (2) Law Enforcement Division to address the issue of appointments
 - b) Intervention
 - i) E.S.D. to ensure structural operationalization & extension of blocks as per above shortages
 - ii) Appointment of 2 x dedicated E.M.I.s (Environmental Management Inspectors) at Waste Division
 - iii) Deployment of W.D.W.s for Rural-Awareness-Projects
- 5) Management, Administration, Communication & Logistics
 - a) Key Issues

- i) Administrative support due to a lack of "Workload" assessment
- ii) Insufficient budget-provision
- iii) M.I.S.- Lack of integrated applications software
- iv) Networking-Lack of network at "outside" offices
- v) Lack of electronic "Data-capturing"
- vi) Lack of O&D interventions by H.R.
- b) Intervention
 - i) Annual requests to relevant Depts. & Divisions during budget cycle

7.4 THE MUNICIPAL MANDATE

- 1) The Mandate
 - a) The mandate of GTM is to provide all households with a basic removal service to protect the environment for the benefits of future and present generations through legislative and other measures to prevent pollution and ecological degradation promote conservation to secure sustainable development to achieve the International & National goals
- 2) Integrated Waste Management Plan
 - a) The I.W.M.P. 's objectives is to:
 - i) To provide all households with a basic removal service
 - ii) To protect the environment for the benefits of future and present generations
 - iii) To prevent pollution and ecological degradation
 - iv) To promote conservation to secure sustainable development

3) Analyses

1.	Personnel associated with refuse removal	<u>Actual</u>	<u>Target</u>
	1.1. Divisional Waste Management Officer	1	1
	1.2. Regional Waste Management Officer	2	4
	1.3. Waste Management Officers (W.D.W.s)	0	16
	1.4. Admin Officer	0	1
	1.5. Administration Clerk	1	1
	1.6. Secretary/Typist	0	1
	1.7. Snr. Team leaders	12	66
	1.8. Snr. Labourers	121	1745
2.	Households receiving removal services	Number	
	2.1. Residential premises serviced	8,537	
	2.2. Business & Industrial premises serviced	795	
	2.3. Own removals at Rural Areas	100,150	
3.	m³ of refuse received at the Landfill-site	<u>Total</u>	<u>Projected</u>
	3.1. Domestic & Commercial	71,929 m³	+ 10%
	3.2. Garden	18,179 m³	+ 10%
4.	Details of Landfill-site/s	Capacity	<u>Lifespan</u>
	4.1. 1 x G.M.B site for (G) waste	711,000m³	15 x years
5.	Total operating cost	<u>Value</u>	
	5.1. Operating cost of collections & disposal	R 35.1 milj	
	5.2. Operating cost of litter picking	R 23,1 milj	
	5.3. Operating cost of public toilet	R 9.8 milj	
	5.4. Total	R 68,0 milj	

7.5 KEY PERFORMANCE AREAS

1.	Waste Minimization	Actual	Target
	1.1. Recycling project @ Landfill	1	1
	1.2. Recycling projects @ source	2	5
	1.3. High tech-compost plant	0	1
	1.4. Firewood re-use	1	1
2.	Collection & Transportation	<u>Actual</u>	<u>Target</u>
	2.1. Rural Waste Service Areas serviced (EPWP)	28	66
	2.2. Kerbside collections	100%	100%
	2.3. Bulk removals	100%	100%
	2.4. H.C.W. removals	100%	100%

	2.5. Litter picking-routes-schedules	100%	100%
	2.6. Replacement/stand-by vehicles	100%	100%
3.	Treatment and Disposal.	<u>Actual</u>	<u>Target</u>
	3.1. % disposal @ permitted landfill	100%	100%
	3.2. % disposal H.C.R.W. @ permitted facility	100%	100%
	3.3. % disposal of fluorescent tubes	100%	100%
	3.4. Operation of urban D.o.C.s	5	5
4.	Pollution control	<u>Actual</u>	<u>Target</u>
	4.1. Operations public toilet-blocks	100%	100%
	4.2. Effective law-enforcement	0%	100%
5.	Management & I.C.T Systems	<u>Actual</u>	<u>Target</u>
	5.1. Electronic capturing	0	1
	5.2. R-c value of un-funded projects	R 0.00	R130 milj
	5.3. M.I.S. info-systems.	0	1
	5.4. I.C.T. Networking to all sub-offices	80 %	100 %
	5.5. Solid waste information distribution.	100 %	100 %
	5.6. Sufficient monetary provision	35 %	100%
	5.7. Total operating costs	R 68.0 milj	R198.0 milj

7.6 MANAGEMENT, ADMINISTRATION, COMMUNICATION & LOGISTICS

- 1) Key Issues
 - a) Administrative support due to a lack of "Workload" assessment
 - b) Insufficient budget-provision
 - c) M.I.S.- Lack of integrated applications software
 - d) Networking-Lack of network at "outside" offices
 - e) Lack of electronic "Data-capturing"
 - f) Lack of O&D interventions by H.R.
- 2) Intervention
 - a) Annual project approvals during IDP/Budget cycle

7.7 GEOGRAPHIC DISTRIBUTION

- 1) The jurisdiction area is divided by the main roads from Politsi via Tzaneen, Tarentaalrand, Letsitele and Trichardtsdal, in a Northern and Southern service region
- 2) Waste Management Services @ 108,687 (100%) households are executed as follows via:
 - a) 8,537 (8%) urban H/h`s receive a full kerbside service or Level 1-service via:
 - i) Organized transfer to central collection points and/or kerbside collection (high density settlements) { ≥ 40 x dwellings /ha}
 - b) 33,600 (31%) H/h's in rural-areas receive a basic removal service or level 2- service via:
 - i) Community transfer to central collection point (medium density settlements) {10 40 x dwellings /ha}
 - c) 66,550 (H/h`s using communal dump + own refuse dump and do not receive EVEN a level 3-service being defined as follows via:
 - i) On-site appropriate and regularly supervised disposal in areas designated by the municipality (mainly to remote rural areas with low density settlements and farms supervised by a Waste Management Officer) $\underline{\{ \leq 10 \text{ x dwellings /ha} \}}$

7.8 LITTER PICKING

- 1) Urban streets, main roads & urban taxi / bus ranks are cleaned on a regular and period schedule from all debris and solid waste
- 2) 48,192 m³ are collected monthly-show a SHARP increase since 2014/15 (29,021 m³) mainly because of a higher influx of daily commuters to Tzaneen suburbs
- 3) Roads and streets @ rural areas are not yet FORMALLY being attended to due to budget-constraints

7.9 TREATMENT AND DISPOSAL (LANDFILL SITE)

1) Key Issues

- a) One 11 x ha permitted landfill classified as a G.M.B- site, are managed in compliance with specifications, with an expected life-span of the site is \pm 15 x years
- b) Lack of weather-proof entrance & internal roads @ Landfill & D.o.C.s
- c) Composting
 - ± 11,264 m3 organic waste (garden) is treated at a basic technology (no tub-grinder is available) composting site
 - ii) Bulky organic waste cannot be composted
- 2) Intervention
 - a) Engagement by Top-Management with the M.D.M. to initialize the establishment of a District Landfill in accordance with the National Waste Sector Plan
 - i) Section 84 read with Section 85 of the Municipal Structures Act 117 of 1998; determine the division of powers and functions between and as such require Landfill-site to be a district function for more than one municipality
 - ii) Landfill "REGIONALIZATION" must be pursued as part of the national Waste Management Strategy (aligned with Sec. 84 of the above-mentioned Act)
 - b) Civil Engineering to address Roads & Storm water maintenance at the Landfill & D.o.C.s
 - c) Composting Intervention
 - i) Procurement of a M.S.P. with appropriate equipment to operate appropriate-technology compost plant, as part of Landfill management

7.10 DROP-OF CENTRES (D.O.C.S)

- 1) Drop-of Centers (D.o.C.s) each situated at via:
 - a) Nkowankowa
 - b) Lenyenye
 - c) Letsitele
 - d) Haenertsburg
- 6m³ skips utilized for this purpose and are cleaned on a daily basis at the Tzaneen Landfill.
- 3) All D.o.C.s are managed by a Service Provider

7.11 POLLUTION CONTROL (PUBLIC TOILETS)

- 1) Key Issues
 - a) 9 x public toilet blocks managed as follows via:
 - i) 6 x blocks at Tzaneen
 - ii) 1 x block at Nkowankowa
 - iii) 1 x block at Letsitele
 - iv) 1 x block at Haenertsburg
 - v) 1 x block at Lenyenye (partly operational)
 - vi) Blocks are open for 12 hours daily, cleaning and disinfecting of blocks done every 2.5 hours and provision of toilet paper to public free
 - vii) Occupation of toilet-block
 - (1) There is a shortage of toilets as follows due to occupation-ration via:-
 - (a) 6 x blocks at Tzaneen= \pm 117 x toilets
 - (b) 1 x block at Nkowankowa = \pm 10 x toilets
 - (c) 1 x block at Letsitele = \pm 5 x toilets
 - (d) 1 x block at Haenertsburg = 0 x toilets
 - (e) 1 x block at Lenyenye = \pm 5 x toilets
 - b) Law Enforcement
 - i) Appointment of 2 x Environmental Law Enforcement Officers delayed due to lack of Workload-assessment & organizational layout
 - c) Awareness
 - i) Lack sufficient number of W.D.W.'s in Rural Waste Programme
 - ii) Law Enforcement Division to address the issue of appointments
- 2) Intervention
 - a) E.S.D. to ensure structural operationalization & extension of blocks as per above shortages
 - b) Appointment of 2 x dedicated E.M.I.s (Environmental Management Inspectors) at Waste Division
 - c) Deployment of W.D.W.s for Rural-Awareness-Projects

7.12 WASTE QUANTITIES AND CHARACTERISTICS

1) Waste Quantities and Characteristics

- a) (G) General Waste received at the Landfill-site
 - i) Per annum = $53,363 \text{ m}^3 \text{ or } 10,673 \text{ tons}$
 - ii) Per day = $205 \text{ m}^3 \text{ or } 41 \text{ tons}$
 - iii) Airspace utilized for $2014/15 = \pm 13,341 \text{m}^3$
- b) Health Care Waste collected at source
 - i) Per annum = 160 m^3
 - ii) Per day = 0.5 m^3
- c) Garden Waste received @ the Landfill
 - i) Per annum = $7,269 \text{ m}^3 (1,454 \text{ t})$
 - (1) The decrease to landfill-site (from 18,179 m³ at 2014/15) was due to a composting-site that was opened at Manorvlei smallholdings which received the bulk of garden refuse
 - ii) Per day = 28 m^3 or 5,6 tons
- d) Recycling
 - i) @ Source = $11,901 \text{ m}^3$
 - ii @ Landfill = 1,812 m^3

7.13 BACKLOG LEVEL OF WASTE MANAGEMENT, PLAN AND COST FOR THREE YEARS

Waste Management	Backlog	Plan	Cost
Waste Minimization	No collection at source at	Formal recycling system to	No cost involved as the
(Recycling)	present due to withdrawal	be FULLY implemented via	Section 25 T.o.W. must
	of the Recycling-company	Section 25 T.o.W. system	do it for his own financial
	as a result of their own		benefit
Marta Minimization	financial constraints	Famour land and the second and the	No and involved as the
Waste Minimization	Low technology	Formal recycling system to	No cost involved as the
(Composition)	composting plant exists adjacent @ the Landfill	be FULLY implemented via Section 25 T.o.W. system	Section 25 T.o.W. must do it for his own financial
	without tub-grinding	Gection 25 1.0.vv. system	benefit
	undertaken as result of		
	tender-price (Contractor		
	must do it as part Landfill		
	Management)		
Waste Minimization	On-going WISE-UP-ON-	Tender specifications to be	1st year= R 7,1 milj
(Rural waste)	WASTE AWARENES	advertised for:- WISE-UP-	2nd year=R13,3 milj
	training to be	ON-WASTE Awareness	3rd year=R 27,5 milj
\\\ t - \\ \\ \\ \\ \\ \\ \\ \\ \\ \\ \\ \\ \	implemented at schools	Bulk-removals	4-4 D 40.0 mill
Waste Minimization (Rural waste collections)	Collections at Waste Service Areas	Budget allocations for W.S.A. collections and	1st year= R 40.0 milj 2nd year=R 80.0 milj
(Kurai wasie collections)	Service Areas	transportations	3rd year = R128,5 milj
		Bulk-removals	314 year = 1(120,0 1111)
Collection and	No backlogs yet but	Needs analyses submitted	1st year = R 5.0 milj
Transportation	replacements to start @	to C.E.M. annually during	2nd year= R 6,7 milj
(Vehicle replacements)	2014//15	budget cycle	3 rd year= R 9,2 milj
Treatment and Disposal	No site selections being	Involve M.D.M. in	1st year= R 7,0 milj
(New Landfill	done yet	development of future	2nd year= R10,0 milj
development)	N	Regional Site	3 rd year= R 16,0 milj
Treatment and Disposal	No closure investigations	Finalization of design &	1st year= R 0,9 milj
(Closure of Landfill)	done [permit issued 1/12/2004] until the	construction plan to determine the remaining	2nd year= R 3,0 milj 3 rd year= R 4,0 milj
	construction & design	life-span	o la year - IX 4,0 milij
	plan will be finalized		
Treatment and Disposal	Insufficient budget for	Awarding of new tender &	1st year= R 12,0 milj
(Landfill operations)	new tender allocations	costing on landfill budget	2nd year=R 12,6 milj
			3rd year= R 14,9 milj
Treatment and Disposal	Insufficient budget for	Annual needs analyses to	By C.E.M.
(Roads and storm water	roads and storm water	C.E.M. during budget cycle	
maintenance at access	maintenance		
roads) Pollution Control	Shortage of toilet blocks	Needs analyses to C.E.M.	Cost for construction
(Toilet block	at urban taxi-& bus stops	annually during budget	t.b.d by C.E.M.
management)	as per annual stats report	cycle	Cost for operations:-
······································	The state of the s		1st year= R 8,0 milj
			2nd year= R 10,6 milj
			3rd year= R 12,9 milj
Pollution Control	2 x vacancies for "Green	Filling of vacancies	By Traffic Division
(Enforcement actions)	Scorpions" at Traffic Division		
Pollution Control	No institutional capacity	Filling of vacancies	1st year= R 7,1 milj
(Awareness Actions @	to implement the Rural		2nd year= R 13,3 milj
Schools)	Waste Programme	Designation 11	3 rd year= R 27,5 milj
Management & I.C.T	M.I.S.	Budget provision	Budget support
System	Lack of operational software		
	SUILWAIC		

7.13 BACKLOG LEVEL OF WASTE MANAGEMENT, PLAN AND COST FOR THREE YEARS

Waste Management	Backlog	Plan	Cost
	Telephones at sub-offices		
	I.T. @ remote-offices		

Table 22: Backlog level of Waste Management, Plans and Cost or 3 Years

7.14 EXISTING WASTE MANAGEMENT PRACTICES

- 1) Waste Minimization
 - a) Recycling project @ Landfill
 - b) Recycling projects @ source
 - c) High tech-compost plant
 - d) Firewood re-use
- 2) Collection & Transportation
 - a) Rural Waste Service Areas serviced (EPWP)
 - b) Kerbside collections
 - c) Bulk removals
 - d) H.C.W. removals
 - e) Litter picking-routes-schedules
 - f) Replacement/stand-by vehicles
- 3) Treatment and Disposal.
 - a) % disposal @ permitted landfill
 - b) % disposal H.C.R.W. @ permitted facility
 - c) % disposal of fluorescent tubes
 - d) Operation of urban D.o.C.s
- 4) Pollution control
 - a) Operations public toilet-blocks
 - b) Effective law-enforcement
- 5) Management & I.C.T. Systems
 - a) Electronic capturing
 - b) R-c value of un-funded projects
 - c) M.I.S. info-systems.
 - d) I.C.T. Networking to all sub-offices
 - e) Solid waste information distribution.
 - f) Sufficient monetary provision

7.15 WASTE MANAGEMENT CHALLENGES

- 1) Development of a new Landfill site
- 2) Rural waste Programme
- 3) Waste Minimization
- 4) Collection and Transportation
- 5) Disposal and Treatment
- 6) Pollution Control
- 7) Management and ITC Information

7.16 HIV/AIDS MAINSTREAMING AT WASTE MANAGEMENT

- 1) The provision of reliable waste management services in our communities is critical for the provision of quality health care and the management of HIV/AIDS.
- 2) Improper disposal of medical waste is a also a health hazard in RURAL Waste Service Areas

7.17 Integrated Waste Management Plan

The Municiplaity has reviewd the Integrated Waste Management Plan in the year 2015/16. The IWMP provides details for the processes regarding Waste Management within the Muncipality.

7.8 GENDER MAINSTREAMING ON WASTE MANAGEMENT

- 1) Ineffective solid waste management might create highly unsanitary conditions in areas with environmental threats to all residents via:
 - a) Can cause spread of cross infection to the community.
 - b) Can cause Communicable diseases egg. HIV
- 2) To mitigate possible epidemics a RURAL programme is at present operational to register Sec. 25 " T.o.W. (Transporters of Waste) in rural areas to operationalize Rural Waste Management (egg. Collections; to do recycling at source & to use organic waste for compost) is at present being implemented as follows via:
 - a) 33,600 (31%) H/h's in rural-areas receive a basic removal service or level 2- service via:
 - i) Community transfer to central collection point (medium density settlements) {10 40 x dwellings /ha}
- 3) The procurement of a minimum of 16 x W.D.W.`s (Waste-Development-Workers) to do awareness activities are URGENTLY required as follows via:
 - a) Awareness- & clean-up campaigns at various W.S.A.'s (Waste Service Areas)
 - b) Activate the operationalization of 98 x rural D.o.C.s which were erected but at present became dysfunctional
 - c) Train un-employed residents-females (who spend more time inside homes/settlements- either in home based occupations or as home makers) on these health risk from unsanitary environments
- 4) Rural Waste Management is monitored via Ward Committees and Traditional Authorities to sustain the programme
- 5) Backlogs in Rural programmes
 - a) 66,550 (61%) H/h`s using communal dump + own refuse dump and do not receive EVEN a level 3-service being defined as follows via:
 - i) On-site appropriate and regularly supervised disposal in areas designated by the municipality (mainly to remote rural areas with low density settlements and farms supervised by a Waste Management Officer) { ≤ 10 x dwellings /ha}

8. PUBLIC TRANSPORT

8.1 Legislative Framework

The following acts/legislations regulate all matters relating to Transport and Public Transport in our country:

Legislation	Summary/Scope of Legislation
National land Transport Transitional Act	To provide for the transformation and restructuring of the national
no 22 of 2000	land transport system of the Republic
National Land Transport Act no 5 of	To provide further the process of transformation and restructuring
2009	the national land transport system initiated by the National Land
	Transport Transition Act. 2000 (Act No. 22 of 2000)

The Integrated Transport is being reviewed by Aurecon who have been appointed by Deaprtment of Transport. The Intergrated Tarnsport Plan is expected to be completed during the year 2016/17. The following are issues as raised in the current Transport Plan.

8.2 Powers and Function on Public Transport

• The District municipality has powers (Constitution of the Republic of South Africa Act no 106 of 1996), schedule 5, Part B) to manage Public Transport within its area of jurisdiction.

8.3 Mode of public transport

- Buses
- Taxi's
- Maxi Taxi's

8.4 Public Transport Scheduled Services

a) Bus operations

- All bus operations run on schedules be it for private hire purposes, or for ferrying passengers on subsidized coupons like workers, or ordinary coupons so used, not excluding taxis who also schedule their operation on either fixed routes they operate, or on private trips.
- Unscheduled services will include taxi services running between two destinations in order to retain their position after returning from a trip, and they both are operated in our Municipality.

Other operations to and from other neighbouring Municipalities are:-

- Bus and taxi operations to and from Tzaneen/Greater Letaba Municipality.
- Taxi operations from/to GTM Grater Giyani Municipality.
- Taxi operations to/from Maruleng Local Municipality (Acornhoek)
- Taxi operations to/from Capricorn District Municipality and
- Taxi operations to/from Ba-Phalaborwa

8.5 Public Transport Scheduled Services

- a) Facilities and Infrastructure in place will include:-
- Tzaneen Mall taxi facility which houses taxis to Giyani, Bolobedu, Ga-Kgapane, JHB/PTA, Polokwane, Acornhoek, Phalaborwa, Mamitwa.
- The Tzaneen Crossing facility that caters for taxis to The Oaks, Metz, Mogoboya, Masoma, Lephepane, Nkowankowa, Burgersdorp, Julesburg
- The Letsitele ranking facility that caters for Tzaneen, Mafarana, Rita, Sedan etc.

8.6 Minibus taxi facilities

In the Greater Tzaneen area there are 24 taxi facilities, of which only two that are in Tzaneen Town are formal and the rest are informal.

Taxi Facility	Description	
1. Burgersdorp Minibus taxi rank	✓ Situated in Burgersdorp on road reserve along the R36 Tzaneen	
	Lydenburg Road.	
	✓ Informal with no facilities	
 2. Gabaza Minibus taxi rank 	✓ Situated in Gavaza opposite Burgersdorp on road reserve along	
	the R36 Tzaneen Lydenburg Road.	
	✓ Informal with no facilities	
3. Lenyenye Minibus taxi rank	✓ Situated in Lenyenye entrance	
•	✓ Informal with no facilities	
4. Leolo Minibus taxi rank	✓ Situated in Leolo Settlement	
•	✓ Informal with no facilities	
5. Lephephane Minibus taxi rank	✓ Lephepane near the market place on the road reserve	
•	✓ Informal with no facilities	
6. Letsitele Minibus taxi rank	Situated in Letsitele CBD area	
	✓ It is a formal minibus taxi rank occupying an area of about	
	475m ² . There are 7 platforms without shelters for loading	
	purposes.	
	There is an office and toilets that are provided and maintained	
	by	
	the Tzaneen Local Municipality	
7. Letaba Cross Minibus taxi rank	✓ Situated near the intersection between the roads D673 and R36	
•	on the Lydenburg/Tzaneen road.	
	✓ Informal with no facilities	
8. Letaba Hospital (E) Minibus taxi	✓ Situated opposite Letaba Special School on road reserve D673.	
rank	✓ Informal with no facilities	
9. Letaba Hospital (W) Minibus	✓ Situated on the entrance of Letaba Hospital utilizing the public	
taxi rank	parking area meant for visitors to the hospital. The area is	
•	paved and has 30 demarcated parking bays.	

Taxi Facility		Description	
_	✓	Informal with no facilities	
10. Mafarana Minibus taxi rank	✓	Situated on the entrance of Mafarana on road reserve at an	
		intersection of roads D8	
	✓	Informal with no facilities	
11. N'wamitwa Minibus taxi rank	✓	Situated in N'wamitwa near the N'wamitwa Head Kraal	
	✓	It is a formal minibus taxi rank	
 12. Madumane Minibus taxi rank 	✓	Situated in Madumane	
	✓	Informal with no facilities	
13. Moime Minibus taxi rank	✓	Situated on the South entrance of Moime Village	
	✓	Informal with no facilities	
14. Mokgwathi Minibus taxi rank	✓	Situated on the Mokgwathi at the T-Junction of the road from	
		Merekome and D31	
	√	Informal with no facilities	
15. Motupa/Relela Minibus taxi	V	Situated at Motupa village	
rank	√	Informal with no facilities	
16. Nkambako Minibus taxi rank	V	Situated at Nkambako Risaba junction on the road reserve	
4= 111 1 111 1	√	Informal with no facilities	
• 17. Nkowankowa Minibus taxi	√	Situated at the Nkowankowa business area	
rank	✓	It is an on street informal type of minibus taxi rank with no facilities	
18. Nwamahori Minibus taxi rank	✓	Situated in Khujwana	
18. Nwamahori Minibus taxi rank	✓	Informal with no facilities	
19. Petanenge Minibus taxi rank	▼	Situated on the entrance of Petanenge	
• 19. Petanenge willibus taxi rank	✓	Informal with no facilities	
20. Maake Plaza taxi rank	·	Situated at Maake Plaza	
20. Maake i laza taxi falik	1	Formal with facilities	
21 Khopo taxi rank	✓	Situated on the turn off to Letsitele via Lefaro/Zangoma from the	
		R36 road	
	✓	Informal with no facilities	
22. Thapane Minibus taxi rank	✓	Situated at Thapane	
	✓	Informal with no facilities	
• 23 Tzaneen Sanlam Centre	✓	Situated next to Sanlam Centre shopping area occupying an	
Minibus taxi rank		area of about 3934 m ² .	
	✓	There are 11 loading platforms with shelters	
• 24. Tzaneen Pick 'n Pay Minibus	✓	Situated next to Pick 'n Pay shopping mall occupying an area of	
taxi rank		about 4763 m ²	
	✓	There are two separate loading areas in the minibus taxi rank	

8.7 Busses

- All bus operations are centralized at the Tzaneen Mall bus ranks, destination-wise spreading to places including Bonn, Julesburg, Lenyenye, Mamitwa, Bolobedu, Lephapane, Masoma, Dan/Nkowankowa.
- Infrastructure-wise, we have the Tzaneen-Lydenburg Road, Letsitele, Modjadjiskloof, Mamitwa, Giyani, Phalaborwa, Lephepane

8.8 Public Transport challenges

- Public Transport disputes
- The municipality is unable to collect revenue from the taxi operators and their use of transport facilities within our area of jurisdiction
- Challenges with regard to public transport is that not all public transport is properly catered for in terms of ranking facilities, shelters and platforms that Council provides for these taxis/busses do not cover all users.
- The road condition at these ranking facilities are not conducive to healthy transport system, with damages in pot holes, little availability of parking spaces especially during peak times of month ends and festive seasons.
- Continued congestion due to the design of GTM infrastructure manpower to cater for all needy areas at any given time and place in town.
- The Public Transport by-law has not yet been Gazetted.

8.9 Public transport backlogs

- Shelter at Taxi ranks (Lenyenye, Mogoboya, Burgersdorp, Bolobedu South & Risava)
- · Ablution facilities at all Taxi Ranks within GTM area

8.10 HIV/AIDS and Public Transport

- Transport has a crucial role to play as we come in to contact with millions of people every day and some of the people working in our sector are in the highest risk groups for exposure to infection by HIV/AIDS.
- With almost half of the country's population using public transport, commuters have become a large mobile audience for interactive HIV/AIDS prevention campaigns.
- Every truck driver, taxi driver, bus operator, commuter and passenger should be an active role player in spreading the HIV/AIDS prevention messages

8.11 Truck Drivers:

- It is generally accepted and well-documented that long distance truck drivers have been and remain one of the key forces in the spread of HIV/AIDS pandemic across the African continent. The role of truck drivers in the transmission of HIV/AIDS and other sexually transmitted diseases is rooted in the lifestyle that comes with the profession, as well as the broader social and economic societal factors.
- Truck drivers are highly mobile and spend long hours on the road away from their families. Their
 need for entertainment and female companionship, coupled with relative solvency compared to
 the rest of the population, makes them very likely to use the services of commercial sex workers
 in stop-over towns near major transportation routes.

8.12 Gender mainstreaming and Public Transport

- Transport plays such a vital role in most women's daily routines. Major differences in the basic mobility needs of women and men are grounded in the gender-based division of labour within the family and community.
- Men's stereotypical role in almost all societies is the one of the income-earning breadwinner, who leaves the house for work in the morning and comes back in the evening.
- Women, however, usually perform triple roles as income earners, home-makers, and community-managers. Women's complex household and caretaking responsibilities usually force women to make multiple stops. Women also frequently carry shopping bulky loads and are accompanied by children or elderly relatives
- Gender analysis needs to be incorporated into all transport planning, so that gender impacts are studied and considered before project implementation

8.13 Disability mainstreaming and Public Transport-Gaveni

- There is lack of accessible public transport for the physically challenged, the visually impaired and hearing impaired people, which makes it extremely difficult for them to travel to places of employment and health facilities.
- Our Public Transport planning should take cognizance of the needs of disabled persons.

7 SOCIAL ANALYSIS

9.1 HUMAN SETTLEMENTS/ HOUSING

9.1.1 Legislative Framework

The following acts/legislations regulate all matters relating to Housing in our country:

	Legislation	Summary/Scope of Legislation	
--	-------------	------------------------------	--

Constitution of the Republic of South Africa, Act 106 of 1996, Chapter 2, section 26 (1)	Everyone has the right to have access to adequate housing.
	To provide a framework for future provision of sustainable housing in the country
Housing Act no 107 of 1997	 To provide for the facilitation of a sustainable housing development process; For this purpose to lay down general principles applicable to housing development in all spheres of government, To define the function of national, provincial and local governments in respect of housing development; To provide for the establishment of a South African Housing Development Board, the continued existence of provincial boards under the name of provincial housing development boards and the financing of national housing programme.

9.1.2 Powers and Function

- The provision of houses remains the function of the Provincial Department of Cooperative Governance, Human Settlement and Traditional Affairs (COGHSTA).
- The role of the municipality is mainly to coordinate the identification of sites, beneficiaries and monitoring the construction process

9.1.3 State of housing in the municipality

- 12 960 units build to date and the backlog still stand at 12 590 according to municipal housing database.
- 333 units were allocated in 2012/13 financial years.
- No allocation for 2013/14 financial years due to challenges experienced by Provincial Department of Cooperative Governance, Human Settlement and Traditional Affairs (COGHSTA) the province in general.
- 600 units were verified and captured on the Housing Subsidy System (HSS) for 2013/14 financial year but no allocation yet.
- 100 units allocated for 2014/15.
- We are told that all projects will be rolled over to 2015/16 financial years.

9.1.4 Current National Housing Programmes

- Integrated Residential Development Programme.
- Upgrading of Informal Settlements
- Provision of Social and Economic Facilities
- Housing Assistance in Emergency Circumstances
- Social Housing Programme
- Institutional Subsidies
- Community Residential Units Programme
- Individual Subsidy Programme
- Rural Subsidy : Communal Land Rights
- Consolidation Subsidy Programme
- Enhanced Extended Discount Benefit Scheme
- Rectification of Certain Residential Properties Created Under the Pre-1994 Housing Dispensation

9.1.5 Housing Consumer Educations

Housing Consumer Education was conducted to all wards which benefitted for 2012/13 financial
year and those to benefit for 2013/14 financial year though no allocation was made. The total
number of beneficiaries targeted was 933.

- Two officials from National Department of Human Settlement visited the province and municipal officials conducted the workshop.
- The first workshop was conducted at Xihoko Tribal Authority on the 30th October 2012 for 50 beneficiaries. On the 31st October 2012 it was held at Bulamahlo Cluster Hall for beneficiaries from ward 27 and 42 beneficiaries were trained. On the 1st of November 2012 and 14 August 2013 was conducted at Relela community hall 124 beneficiaries trained. second round of workshop was held at Mamitwa Tribal hall and the target number of beneficiaries was 100, at Khujwana Nduna Magwaza for 100 beneficiaries and the last one was held at ward 26 from the 19th to 22nd of August 2014 and 306 beneficiaries were trained.
- 333 beneficiaries were trained in Housing Consumer Education for 2012/13 financial year.
- In 2013/14 financial year **591** beneficiaries were trained though there was no allocation.

9.1.6 New Developmental Areas

Extension 60, 70, 78, Dan Ext 1.Portion 14 and 34 of farm Dwarsfontein in Politsi, Talana, Pusela 6 and Erf 1628 Nkowankowa. Mix development of National Housing Programmes. eg. Community Residential Units. Social Housing and Middle Income Housing.

Housing challenges

- Allocation of houses from the department versus the demand of the Municipality does not meet the Municipality demands.
- No delegated powers for the Municipality on the provision of housing
- Pioneers Old Age home, there are sixty five **(87)** people on the waiting lists and only 37 units which are occupied.
- Insufficient land for development
- Land grab on tribal land/unauthorised demarcation of land.

9.1.7 Housing Backlogs

- Municipality housing backlog is standing at twelve thousands, five hundred and ninety (12 590) pending the review of beneficiaries for 2012 to 2015.
- Middle Income backlog is standing at one thousand five hundred and sixty three (1 613)

9.1.8 Backlog in the provision of housing in the municipality

- The back log still stand on **12 590** due to the challenge experienced by COGHSTA and no allocation was made for 2013/14 financial year.
- The untouched blocked project standing at 70 units.
- Touched blocked project are standing at 196 units.

9.1.9 HIV/AIDS mainstreaming in the Housing sector

- Poor housing and infrastructure affects persons with HIV/AIDS and those with HIV/AIDS in turn
 affect the production of housing, the ownership status of the houses, repayments and the
 sustainability of the concerned institutions;
- The links between inadequate living conditions and HIV and AIDS are multiple and complex.
 Actors in the
 - Human settlements sector are increasingly recognizing the impact of HIV and AIDS on their efforts to provide
 - safe and sustainable housing in communities. Likewise, an important determinant of health for those affected
 - by HIV and AIDS is housing conditions.
- Some of the connections between housing and HIV and AIDS:
 - **Evictions and homelessness**: How do you provide home-based care when there is no home?

- Overcrowding: Increases risk of opportunistic infection and exposes children to sexual activity very early
- **Stretched household budgets**: Funds to pay rent, housing charges and micro-loans for land or housing are diverted to ARVs and medical care.

9.1.10 Gender mainstreaming in the Housing sector-Philly

- Housing is important in that it provides a place to live and a shelter for human beings.
 Traditionally, it is a place of work for women and more recently a place for home-working for women and men in the labour market.
- Factors such as men and women employment patterns can and do affect access to housing for women. Low incomes, part time employment and lower pensions mean that many women may have limited access to housing. Evidence also shows that homelessness is experienced in a different way by men and women with different causes and outcomes
- The cost of housing, whether owner occupied or rented, relative to people's income, is a significant issue for women. A number of factors may mean that they experience greater difficulties in accessing finance
- A range of issues around home ownership, provision of social infrastructure such as transport, shopping and leisure facilities need to be viewed through a gender lens in order to mobilise policies around the strategy to mainstream gender equality in the housing sector.
- The issue of discriminatory inheritance practices also puts women and children in the streets

9.1.11 Disability mainstreaming on the Housing sector-Gaveni

- Disabled people are twice as likely to be social housing tenants, less likely to own their own homes and more likely to live in 'non-decent' homes.
- There is a need to ensure that the housing requirements, aspirations and experiences of disabled people are reflected in during the housing provisioning processes;.
- Lobby for the need to introduce the supply and efficient use of accessible housing in our municipality
- A need to prioritize disabled persons in the provision of housing in our municipality.

9.2 PROPERTY

9.2.1 Legislative Framework

The following acts/legislations regulate all matters relating to Property in our country:

Legislation	Summary/Scope of Legislation	
Constitution of the Republic of South Africa, Act 106 of 1996, Chapter 2, section 25	To provide for the management of property in the country	
Municipal property rates act 6 of 2004 and Act 12 of 2007	 To regulate the power of a municipality to impose rates on property. 	

9.2.2 Powers and Function

- The role of the municipality is the management of Council property through lease and sale.
- Power to levy rates i.t.o chapter 2 of the MPRA 6 of 2004

9.3 LAND

9.3.1 Legislative Framework

The following acts/legislations regulate all matters relating to Land in our country:

	0
Legislation	Summary/Scope of Legislation
=0g.0.a0	Canima y Coope of Logiciation

Restitution of Land Rights Act no 20 of 1994.	•	To provide for the restitution of rights in land in respect of which persons or communities were dispossessed under or for the purpose of furthering the objects of any racially based discriminatory law;
	•	To establish a Commission on Restitution of Land Rights and a Land Claims Court

9.3.2 Transfer of Land

9.5.2 Hallster Of Lariu	
Land transferred to Greater Tzaneen Municipality by Public Works	Pusela 292 and 293Pusela 6
Land transferred to Greater Tzaneen Municipality by Dept. of Rural Development and Land Reform	Portion 37 Farm Hamawasha 567LT
Land transferred to Greater Tzaneen Municipality by COGHSTA	 Portion 9 and 39 of the Farm Hamawasha 542LT
Possible Land to be transferred to Greater Tzaneen Municipality	 Haenersburg Town and Town land Portion 149 of the Farm Tzaneen Portion 23 Farm Gelukauf 497LT
HDA in a process of appointing a service provider for town planning service.	 Portion 37, 9, 38, 292, 293 and part of portion 6

Table ?:

19.3.3 Land Analysis

Greater Tzaneen Municipality comprises of land area of approximately 3240 km² and extends from Maribethema in the West, to Rubbervale in the East, and from South of Modjadjiskloof in the North to Trichardsdal /Julesburg in the South.

The municipality is predominantly rural in nature, with vast areas of land is the state land on the Trust of Traditional Authorities thus: Modjadji Traditional Authority, Baloyi Traditional Authority, Nyavana Traditional Authority, Bakgaga Traditional Authority, Mokgoboya Traditional Authority, Bankuna Traditional Authority and part of Mmamabolo Traditional Authority.

The space- economy land of the Greater Tzaneen Municipality is dominated by the five proclaimed towns which include Tzaneen Town, Nkowankowa, Letsitele, Lenyenye and Haenertsburg. In addition to the aforementioned towns, approximately 125 settlements of varying size are scattered system. These are mainly concentrated within the North-Eastern and South- Eastern extends of the Municipality.

a) Lenyenye

- Lenyenye is land locked.
- Extension 3, 4, 5 and 6 are not yet transferred to Greater Tzaneen Municipality.
- The Municipality only owns Parks, Municipal Offices, Taxi rank and Stadium.
- HAD has been requested to intervene due to delay by Public works and DRDL, meeting held on 4
 August 2016

b) Nkowankowa

- The Town is landlocked which prevent future development however the remainder portion of 567LT Muhlaba's location on the Northern part can be used for extension of the boundary of the township.
- The Municipality owns few pieces of land with the majority being zoned parks and schools, which some of them can be rezoned for development of residential and commercial/business.
- Thirty (30) sites in Nkowankowa A1 Industrial are available for development and Erf 1628 Nkowankowa A earmarked for Community Residential Units.

c) Letsitele

Letsitele is also landlocked by privately owned land and Berlin Farm which is under land claim.

- Council has budgeted R3m to purchase Novengilla farm. The shortfall may be provided by COGHSTA or HAD failing which Council will have to accommodate it during adjustment budget process.
- The owner of Novengilla farm is negotiating to contribute a million toward the extension of units for his employees.

d) Haenertsburg

- The town is not yet transferred to Council is still a property of the National and provincial Department of Public Works.
- There are consensus to transfer portion of the land to GTM Council however there is a delay.
 We have sought intervention of HDA

e) Tzaneen town

- Tzaneen Town is a Provincial Growth Point.
- Industrial and Business Development is concentrated in Tzaneen Town. According to SDF, residential, formed business, industrial, infrastructural, social and economic development should be encouraged in Tzaneen Town.
- Bulk infrastructure, insufficient water and electricity supply presents a serious threat to the new development.

f) Politsi

Portion 14 and 34 of the farm Dwarsfontein 541LT was purchased by Council for the purpose of farm worker housing. We have requested HDA to assist with the planning process.

8 EDUCATION

8.17 Categories of schools

There are two categories of schools around the Greater Tzaneen Municipal area:-

- Public Schools
- Independent / private schools

There are 10 Circuit offices under Mopani Circuit

Circuit Offices	Public schools	Private/ Independent school
Tzaneen	20	4
Thabina	23	1
Mafarana	24	No independent/ Private
Xihoko	19	No independent/ Private
Shiluvane	23	1
Khujwana	19	1
Nwanedzi	24	No independent/ Private
Nkowankowa	26	2
Motupa	31	1
Mawa		

9 HEALTH AND SOCIAL DEVELOPMENT

Population Estimates for 2014

Total Population	Uninsured Population	% Uninsured	
402 152	369980	92%	

The majority of population is between the ages 20-24 years, there are more females than males, followed by under 5 years and 10-14 years. We need to strengthen women's health, maternal, child health and youth and adolescent health programmes.

Unemployment rate ranges from 36.9 to 47.1% which may contribute to increased risk of malnutrition, therefore nutrition security projects and health promotion will be prioritized. Access to sanitation ranges from 5.8% to 93.8% and leads to increased risk of diarrheal disease. Municipalities will be engaged and health promotion strengthened.

11.1 Health facilities

- 1 Regional Hospital
- 2 District Hopsitals
- 4 health centres
- 30 Clinics
- 10 Mobile Clinic

11.2 Shortage/ backlogs

There are no backlogs with regard to health facilities

11.3 Top 10 Causes of Death in Mopani

troenteritis erculosis umonia etes gestive cardiac failure	Tuberculosis Pneumonia Gastroenteritis Congestive cardiac failure Cardiac Vascular Accident
umonia vetes	Gastroenteritis Congestive cardiac failure
etes	Congestive cardiac failure
gestive cardiac failure	Cardiac Vascular Accident
g	Caralac Vascalai / lociaciit
diac Vascular Accident	Renal failure
al failure	Diabetes
oviral Diseases	Cancer
cer	Anaemia
emia	Liver failure
	diac Vascular Accident al failure oviral Diseases cer emia

Narratives:

HIV/AIDS related diseases (TB, Pneumonia, Gastro enteritis) are the main causes of deaths; and the high prevalence of HIV and opportunistic infections strengthening of HAST programme. Chronic diseases of lifestyle (diabetes, congestive cardiac failure cardiovascular accident and cancer) are the second major causes of death; hence there is a need to strengthen health promotion and community mobilization.

11.4 State of prevalence of range of diseases including, HIV/AIDS and TB

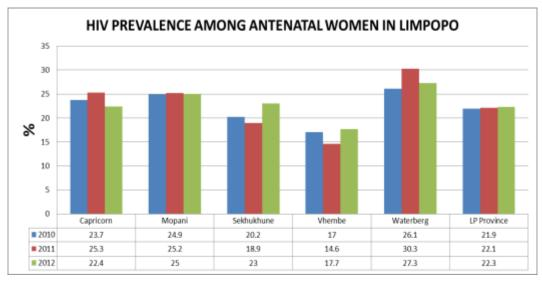
11.4.1 TB PROFILE IN MOPANI DISTRICT

<u>Year</u>	Sub-district	New cases	Cure rate	Defaulter rate	Death rate
2014/15	Ba-Phalaborwa	<u>379</u>	69.1% 150/217	2.8% 6/217	6.5% 14/217 -

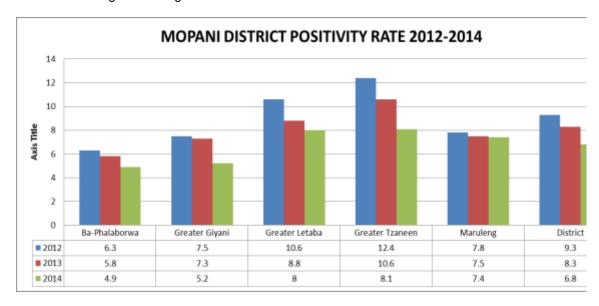
Greater Giyani	<u>747</u>	78.3% 271/346	6.4% 22/346	<u>5.8%</u> <u>20/346</u>
Greater Letaba	<u>522</u>	69.5% 228/328	<u>5.2%</u> <u>17/328</u>	6.7% 22/328 -
Greater Tzaneen	<u>1369</u>	76.9% 415/540	<u>5.6%</u> <u>30/540</u>	<u>7%</u> <u>38/540</u>
<u>Maruleng</u>	<u>358</u>	85.2% 161/189	1.1% 2/189	9.5% 18/189
<u>Mopani</u>	<u>3375</u>	<u>75.6%</u>	4.8%	<u>6.9%</u>

- The number of new cases has increased from 3090 in 2013/2014 to 3375 in 2014/15, this still indicates at high incidence rate of 302/100 000 population in the district. The TB incidence rate is high in Greater Tzaneen. Facilities affected are as follows: Carlota clinic, Mugodeni Grace CHC, Lenyenye clinic, Dan and N'wamitwa clinic under Greater Tzaneen. TB Screening needs to be strengthened in high risk areas like farms in order to identify people with signs of TB and promote early presentation to health facilities
- Informal settlements and farms remain the major driving causes of the spread of TB in the district.
- Health promotion to be strengthened on prevention of the spread of TB focusing on informal settlements and farms. Partners like AgriAid will be involved to assist on prevention of the spread of TB on farms. Community stakeholders like traditional leaders and practitioners, faith based organizations and families of TB patients will be involved.
- Mopani District TB Cure rate for 2013\14 was 79.9% and 75.6% in 2014/15, indicating a
 decrease of 4.3
- Our facilities has high defaulter rate e.g Mogapeng, Khujwana, Dan and Motupa clinics.
- Migration, cross boarder issues and lack of resources contributes to high defaulter rate.
- The district TB Mortality rate has decreased from 7% by 0.1% to 6.9% in 2014/15

11.4.2 HIV/AIDS PREVALENCE



• The figure above shows that Mopani district is recording a stable prevalence in the province ranging from 24.9% in 2010, 25.2% in 2011 to 25% in 2012. It is recorded the second highest following Waterberg District.



• The fugure above indicates that Greater Tzaneen recorded a high positivity rate, even though reduced significantly by 2.5 in 2013 to 8.1 in 2014. Affected facilities with positivity that is above 10%, are Motupa, Lenyenye, and Carlota in Greater Tzaneen. The high positivity rate is associated with Migration, farms, taverns shebeens and other social determinants. HCT and condom distributions services will be strengthened with partners. HTA will be identified and advocacy communication and social done.

12 SAFETY AND SECURITY

12.1 Legislation

- The Constitution, 1996 (act 108 of 1996)
- South African Police Services Act, 1995 (Act 68 of 1995)
- Private Security Industry Regulatory Act, 2001 (Act 56 of 2001)
- Criminal Procedure Act, 1977 (Act 51 of 1977)
- Control of Access to Public Premises and Vehicles Act, 1985 (Act 53 of 1985)
- Liquor Act, 2003 (Act 59 of 2003)

12.2 Safety and security facilities

South African Police Services Stations

- 1. Tzaneen SAPS
- 2. Haenertsburg SAPS
- 3. Ritavi SAPS
- 4. Letsitele SAPS
- 5. Maake SAPS
- 6. Bolobedu SAPS

12.3 Shortage/ Backlogs of Safety and Security

- Training of ward safety and security officers
- Training of Community Safety Forum by stakeholders
- Conducting safety and security Audit of the municipality
- Conducting Crime Prevention Programmes with the SAPS

12.4 Crime categories

- Contact Crime Murder, attempted Murder, Sexual Offenses, Assault GBHB, Common Assault, Robbery Aggravating and Common robbery (with sub – categories such as what is deemed TRIO crime which is Robbery Residential and Other Premises / Business and Carjacking
- Contact Related Crime Arson, Malicious Damage to Property
- Property Related Crime Housebreaking Residential, Housebreaking Other Premises, Theft of Motor Vehicle / Cycle, Theft out of and from Motor Vehicle and Stock Theft.
- Crimes Dependent on Police Action for Detection Illegal Possession of Firearms and Ammunition, Possession of Drugs and Driving under the influence of Drugs and Alcohol
- Other Serious Crime Ordinary Theft)other theft), Fraud related (Commercial Crime) and Shoplifting

12.5 Statistics

Precinct: Tzaneen Province: Limpopo

Type of crime	2004	2005	2006	2007	2008	2009	2010	2011	2012	2013
Contact crimes (Crimes										
against a person)										
Murder	12	9	13	12	10	12	10	18	7	12
Total sexual crimes	131	121	120	96	84	72	92	79	85	555
Attempted murder	32	17	23	11	7	3	8	7	8	7
Assault with the intent to inflict	444	349	361	378	263	269	197	176	225	266
grievous bodily harm										
Common assault	724	657	557	518	370	249	193	148	244	226
Common robbery	131	134	93	109	51	45	47	42	53	50
Robbery with aggravating	157	173	191	170	60	46	52	73	77	83
circumstances										

Type of crime	2004	2005	2006	2007	2008	2009	2010	2011	2012	2013
	•	Conta	ct – Rel	ated cr	mes			•		
Arson	8	16	18	20	16	7	4	10	4	19
Malicious damage to property	264	211	182	212	145	107	130	100	101	129
Burglary at non - residential premises	154	151	209	121	87	86	104	119	114	114
Burglary at residential premises	459	327	395	344	215	269	250	299	236	254
Theft of motor vehicle and motorcycle	71	78	42	45	22	16	13	7	31	31
Theft out of or from motor vehicle	506	394	454	438	190	185	223	192	188	203
Stock – Theft	10	11	1	5	6	3	8	11	9	15
Crimes	heavily	depen	dent on	police	action	for dete	ection			
Illegal possession of firearms and ammunition	11	5	20	6	10	9	43	14	6	3
Drug – related crime	51	65	128	96	162	129	105	71	48	8
Driving under the influence of alcohol or drugs	31	37	27	36	82	70	101	78	104	124
alconor or drugo	<u> </u>	Othe	er serio	us crim	es			<u> </u>	<u> </u>	l
All theft not mentioned elsewhere	1288	1199	1251	1157	809	524	589	659	723	675
Commercial crime	109	107	97	107	134	215	259	198	248	402
Shoplifting	594	544	497	527	342	460	457	347	363	353
Hijacking	3	6	5	3	0	4	3	2	3	6
Truck Hijacking	0	0	0	0	0	0	1	0	1	0
Robbery at residential premises	10	52	73	38	15	11	20	26	11	17
Robbery at non - residential premises	4	4	10	6	7	9	6	11	20	8
Other crimes categories										
Culpable homicide	26	20	23	17	26	27	28	18	14	19
Public violence	0	0	0	0	2	1	0	0	0	1
Crime injuria	136	128	124	95	43	36	35	47	45	36
Neglect and ill – treatment of children	2	3	1	3	0	1	2	5	1	0
Kidnapping	2	5	2	2	2	0	2	0	3	2

12.6 Safety and Security challenges internally and external

- Shortage of personnel only one official for the division. This makes it difficult to provide adequate service delivery.
- Non filling of vacant positions affect provision of services at Thusong Services.
- Lack of resources for Community Safety Forum (CSF) which include transport costs, communication tools, training amongst others.
- Lack of funds for the division which hamper Crime Prevention Programmes.

12.8 Disability mainstreaming on Safety and Security

- Disabled people are at greater risk of experiencing violence or hostility than the wider population.

 This includes violence or hostility which might be perceived as a 'hate crime'.
- Violence, in particular rape can be a daily experience in the street, at work, at home in hospitals and places of care for disabled women.
- The municipality has a responsibility together with relevant stakeholders, to initiate programmes that would respond to such challenges as mentioned.

- Safety and security policies and legislations should be in place to advocate for the safety of disabled people in communities
- Primary caregivers for disabled people should at all times ensure the safety of disabled people by always securing their homes, and facilities caring for disabled people should also strengthen their security systems

13 DISASTER AND RISK MANAGEMENT & FIRE AND RESCUE SERVICES

13.1Status on fire and rescue

- Fire and Rescue is the competency of the Mopani District Municipality.
- Mopani District Municipality assist the municipality in case of any incident relating to fires both veld and structural fires.
- Assist our municipality in case of any incident relating to rescue e.g. drowning, spillage and rescuing.
- Alerting the municipality in case of veld and forest fires.
- Extinguishing unwanted fires in the municipal area of jurisdiction.
- The Municipality is a full member of Letaba Fire Protection Association.

13.2 Challenges on fire and rescue

- Fire and Rescue is stationed in (Tzaneen) town of which it is impossible to reach in communities in time when there are fires
- Under-staffed, i.e. during fire season is difficult for them to extinguish 3 or more fires at different places.

13.3 Status on Disaster Management

- The division do among other things:
- Do risk identification, analyses, response with relief
- Do disaster awareness campaigns to various places in the municipality e.g. schools, communities and to different groups (CWP) of the community.
- · Training of ward committees and councillors.
- Responding to any incidents relating to disaster.

13.4 Disaster Management Challenges

- Late reporting of incidences during emergency.
- Late responding to incidents during emergency and during rainy season

13.5 GTM Major Disaster risks:

Туре	Risk
Floods	Communities building within flood lines.
Fires	Plantation, forests, grass, house and shack fires and electrical breakdowns in communities.
Severe Storms(Wind and Hail)	Flooding, uprooting of trees, house roofs blown away collapsing of mud houses in and electrical

	power breakdowns in communities a
Transportation	Accidents, Heavy Duty Transport, Volume of traffic,(Lydenburg road, Georges Valley road, Magoebaskloof road are accident prone areas)
	Hazardous material spillage(Road and Rail)

14 POST OFFICE AND TELECOMMUNICATION

14.1 Network infrastructure

There are a total of 25 outlets in the Greater Tzaneen municipal jurisdiction.

14.2 Network challenges

- No funding
- Shareholder subsidy stopped to expand the networks
- Delayed approval processes within the organization.

14.3 Number of Post Offices

- 11 Fully operational Post Office's
- 14 Retail Post Office Agencies
- 1 Approved Mobile Post Office service to be introduced and in full service within the current financial year (Tzaneen Area),
- 1 proposed new Post Office in the Relela area to be established (still to be approved).

14.4 Post office challenges

- Poor status of Rural businesses prevent South African Post Office from embracing leasing process with Land Lord in areas where services are non-existent
- Infrastructure in not so good condition or not available
- dirt roads make accessibility difficult for Post Office vehicles
- No Telkom line facility
- Water supply is poor
- Sewer reticulation
- Eskom take long time to supply/ connect electricity to the office
- Some Post offices are situated at high risk areas creating security concerns.

14.5 Post office backlogs

 For the current financial year due to the budgetary constraints, the Infrastructure Rollout programme has been put on hold until further indication from the Shareholder and the Department of Communications.

15.1 Legislative Framework

The following acts/legislations regulate all matters relating to Sport, Arts and Culture in our country:

Legislation	Summary/Scope of Legislation
National Sport and Recreation Act no 110 of 1998	To provide for the promotion and development of sport and recreation and the co-ordination of the relationships between the Sports Commission, national and recreation federations and other agencies;
	To provide for measures aimed at correcting imbalances in sport and recreation;
	To promote equity and democracy in sport and recreation;
	To provide for dispute resolution mechanisms in sport and
	recreation;
	To empower the Minister to make regulations
	To provide for the role of municipalities on sport and recreation
National Arts Council Act no. 56 of 1997	To establish a juristic person to be known as the National Arts Council; To determine its objects, functions and method of work;
	To prescribe the manner in which it is to be managed and governed;
	To regulate its staff matters and financial affairs
South African Geographical Names Council Act no 118 of 1998	To establish a permanent advisory body known as the South African Geographical Names Council to advise the Minister responsible for arts and culture on the transformation and standardisation of geographical names in South Africa for official purposes; To determine its objects, functions and methods of work;
Cultural Promotion Amendment Act no 59 of 1998	To amend the Culture Promotion Act, 1983, so as to further regulate the powers of the Minister of Arts, Culture, Science and Technology
National Heritage Council Act no 11 of 1999	To establish a juristic person to be known as the National Heritage Council;
	To determine its objects. functions and method of work;
	To prescribe the manner in which it is to be managed and governed;
	To regulate its staff matters and financial affairs
National Heritage Resources Act No.25 of 1999	To introduce an integrated and interactive system for the management of the national heritage resources; to promote good government at all levels, and empower civil society to nurture and conserve their heritage resources so that they may be bequeathed to future generations;
	To enable the provinces to establish heritage authorities which must adopt powers to protect and manage certain categories of heritage

	resources;
	To provide for the protection and management of conservation-worthy places and areas by local authorities;
Cultural Institutions Act No 119 of 1998	To provide for the payment of subsidies to certain cultural institutions; To provide for the establishment of certain institutions as declared cultural institutions under the control of councils; To establish a National Museums Division

15.2 Powers and Function on Parks, Sports, Arts, Culture and Cemeteries

- The municipality has powers (Constitution of the Republic of South Africa Act no 106 of 1996), schedule 5, Part B) to establish, develop and maintains parks within its area of jurisdiction;
- In terms of the National Sport and Recreation Act no 110 of 1998, section 3 (a), a municipality may carry out sporting or recreational activities or activities relating to physical education, sport and recreation, including training programmes and development of leadership qualities.
- The municipality has got the powers (Constitution of the Republic of South Africa Act no 106 of 1996), schedule 5, Part B) to establish, develop and maintains cemeteries within its area of jurisdiction.

15.3 Current status

- Parks Division have developed and undeveloped parks, allocated sites.
- Greater Tzaneen has 2 soccer Teams which are on Vodacom League and 1 ladies soccer which
 is on SASOL Leagues, this indicates that Tzaneen needs to have playable fields and must
 support these teams as their needs are growing as they get promoted. Musiphane Barcelona
 was promoted to SAFA SAB League after winning Greater Tzaneen Local Football Association
 play offs.
- GTM has 22 Coaches that were placed at 9X schools at Nkowankowa to assist with Sport Development by NDGP and schools responded very well. Currently they not employed and 4 of them are voluntary assisting community with aerobics at the indoor sport centre from Monday to Friday for an hour a day.
- The Sport, Arts and Culture Parks division supports the activities that are initiated by the
 Department of Sport Arts and Culture for district and national as per MOU signed by the GTM and
 the Department of Sport Arts and Culture. The division also organizes the activities such as
 Indigenous games, Club development, Visual and Performing Arts and SAFA activities that are
 done from clusters level of GTM and the Mayors Cup annually.
- The Greater Tzaneen Municipality participates in the SAIMSA games annually.
- The GTM has a Museum but is privatized to Curator Witt. The new Museum is needed.
- The division has need for a Senior Team Leader for Area 1 to supervise Lenyenye, Julesburg, Burgersdorp sport facilities and rural areas as indicated in the organogram, currently one person is overloaded due to lack of budget for the post and is compromising service delivery.
- The sport office needs a senior sport officer as it is also indicated in the revised organogram.
- GTM is an affiliate of the Institute of Environment and Recreation Management

15.4 Sport and recreation facilities

- Nkowankowa Stadium which will be upgraded in 2017/2018 financial year
- Nkowankowa Club House
- Lenyenye Stadium is under renovation through MIG
- Julesburg stadium

- Burgersdorp artificial stadium
- Runnymede Sport Centre is under construction
- Relela Community Hall is also under construction
- ERF 345: Indoor sport Centre is at C Section at Nkowankowa is complete
- Olympic swimming pool is complete
- Golf course is privatised
- Bowling green is also privatised
- Tennis courts at Tzaneen -part is privatised
- Community sport grounds in all Wards are graded once a year

Sport infrastructure projects submitted to department of sport arts and culture, to be considered and be provided with budget for development by sport and recreation, national office:

1. Work to be done in the project: Construction of change rooms with ablution facilities, Construction of artificial soccer field, drilling of bore hole, volley ball, net ball, basketball, tennis court, sitting pavilion, Apollo light.

Area/Ward: Relela Cluster, Lerejeni stadium ward 11

2. Work to be done in the project: Construction of synthetic track and indoor sport center

Area/Ward: Lesedi Cluster, Lenyenye stadium Ward 31

3. Work to be done in the project: Upgrade of tennis courts to basket-ball and volley ball /development of sport center at Politsi (MIG not for town)

Area/Ward: Lesedi, Tzaneen, Ward 15

4. Work to be done in the project: Indoor Sport Centre to be developed

Area/Ward: Bulamahlo, Shiluvane, Ward 27

15.5 Sports, Arts and culture Challenges

- Julesburg needs upgrading
- Burgersdorp needs upgrading
- Community grounds in all wards needs more soil and to be compacted than just grading, budget.
- Part of netball courts in Tzaneen needs upgrading.
- Nkowankowa synthetic track needs upgrade
- Machines such as specialised grass cutting machines, field Markers are needed
- Sport Officers offices have no land line and it is hard to get info to the sport Council and Ward Committee members.
- Lack of swimming pools at rural
- Lack of personnel or PPP to operate the Sport center or swimming pool

15.6 HIV/AIDS and Sport and Culture

- Within sport there exists a risk of injury and subsequent bleeding. Accordingly, there is a
 possibility, albeit small, of risk of HIV infection during participation in certain physical activities.
 This is particularly true in the case of high-risk combat sports, such as boxing, wrestling, and the
 martial arts, where open bleeding wounds tend to occur quite often, especially during competition.
- Accordingly, all participating sportspersons, coaches, and administrators should be appropriately informed about the inherent risk that sport presents
- Sport role models have a big influence on their fans. Sport and Recreation Council should use this influence for good by letting these role models speak about HIV/AIDS at major events.

15.7 Gender mainstreaming and Sport and Recreation

- Women's participation in sport has a long history. It is a history marked by division and discrimination but also one filled with major accomplishments by female athletes and important advances for gender equality and the empowerment of women and girls
- Women were often perceived as being too weak for sport, particularly endurance sports, such as marathons, weightlifting and cycling, and it was often argued in the past that sport was harmful to women's health, particularly their reproductive health
- The participation of women and girls in sport challenges gender stereotypes and discrimination, and can therefore be a vehicle to promote gender equality and the empowerment of women and girls. In particular, women in sport leadership can shape attitudes towards women's capabilities as leaders and decision-makers, especially in traditional male domains. Women's involvement in sport can make a significant contribution to public life and community development.
- Currently GTM has ladies soccer Team which was in ABSA Woman's League and recently promoted to SASOL Woman's League from Ward 6.

15.8 Disability mainstreaming and Sport and Recreation

- People with disabilities experience the same need for sport, including competitive sport and recreation as their non-disabled peers Sport is generally regarded as one of the vital components in the integration of people with disabilities into society. It is also often a vital component in the successful rehabilitation of people with disabilities.
- Sports can also be used as a tool for development of personalities while at the same time
 integrating and encouraging social contact between people diverse abilities. Sport, leisure and
 other recreational activities are as important for people with disabilities as they are is the ablebodied persons.
- Again, the benefits of sport to people with disabilities are immense. It can be used as means of treatment, leisure, hobby, therapy and rehabilitation.
- Therefore, there is need for policy objective to develop and extend sporting activities for people with disabilities in both mainstream and special facilities so that they can participate in sport for both recreational and competitive purposes.
- GTM available sport facilities and facilities to be constructed need to be made disability friendly.

9. PARKS

16.1 Parks Status

a) Nkowankowa Parks

 Nkowankowa has two upgraded parks by NDGP i.e. 944 will be Indigenous Games Park, Park 2065 is children friendly but still accommodates parents because of barbecue facilities constructed there. River Park is also upgraded.

b) Tzaneen

- MiniTzanie was upgraded during Mandela Week 2013 through partnership with Business Chamber, GTEDA and others.
- Park at Maritz Street is dilapidated; wooden structure is removed because it could not be fixed the park currently looks empty.
- Flora Park (extension 13), park needs upgrading

c) Lenyenye

- Lenyenye has one children's play park that needs upgrading too
- Site No 2061 is potential site for community park development
- Open space on the side of the Municipal offices is also potential space.

d) Letsitele

• Letsitele has one children's play park that needs upgrading too

e) Haenertzburg

Haenertsburg has a small park that needs upgrading

f) Rural Areas

- There is absolute lack of community parks at all 135 villages
- One (1) park in each of the four Clusters is planned if funds becomes available

16.2 Challenges facing parks

- River Park is vandalised.
- Water availability is a challenge, not able to water
- The 2065 is used by thugs who brakes the gates if they locked in the evenings- reported to Police for patrol.
- Not all parks are in the maintenance contract because when the contract was appointed, other parks were under upgrade and maintenance through NDGP
- Personnel who worked during NDGP complained that they were not paid all what was due to them, GTM paid according to what was submitted by the Consultant.

16.3 Developed parks and gardens which are maintained daily by contractors

1. Jetty 3 and Marits Street	park	11. Four way stop, Danie Joubert

2. Pioneer Flats	12. Sapekoe Drive
3. Minitzani	13. Skirving
4. Waterfall Park and First Ave	14. Central Cemetery and in front of
5. King Edward Drive and Adams circle	15. Boxer
6. Nkowankowa Hall and Town managers offices	16. Agatha Street Entrance of town
7. Letsitele Gardens	17. Information Centre
8. Cnr. Sapekoe and Plantation Street.	18 Adams farm
9. Library and Civic Centre areas	19. Ext 13 Park
10. Kudu Street plant boxes	

16.4 Challenges facing gardens

Gardens need to be redone, no nurseries on data base to purchase plants

16.5 Grass cutting at parks demarcated sites and side walks

Is done in all proclaimed towns by municipality officials and contractors at separate routes.

Challenges

- Insufficient machinery and equipment. Brush and Bush cutters were procured and the appointed services providers failed to deliver the service due to underquoting in 2013. The funds were lost and the machines were never procured till today.
- Lack of grass cutting Mechanic to repair machines since he went on pension and the other got promotion more than a year ago.

Open Spaces

- Open spaces used to be hand-slashed by contractors and other route by Municipality personnel with bush cutters.
- Insufficient machinery and equipment. Brush and Bush cutters were procured and the appointed services providers failed to deliver the service due to underquoting in 2013. The funds were lost and the machines were never procured till today.

Challenges

- No contractor to do bush clearing, since it was refused re-advertisement by former MM.
- GTM personnel have no bush cutters, they all broken, needs to be replaced to work on their route

- O pen spaces are infested with Invader weeds which is contrary to NEMA and they poses community to danger.
- Fire hazard to neighbourhood.

16.6 Trees donations:

- Trees were received from DAFF and indigenous trees were donated to schools for arbour week 2016 and fruit trees at RDP Houses at Ward 17,21,23
- Beneficiaries were work-shopped on how to plant and look after trees

Challenges

- Lack of water to water trees
- Animals are eating trees. It is encouraged that during community meetings it be a standing item to remind the community members to look after their trees and use grey water for watering.
- Dangerous trees needs to be cut and removed
- Community members cutting indigenous trees for fire wood
- Community fear that thugs will hide

CEMETERIES

17.1 Development of new Cemeteries

- Greater Tzaneen Municipality have 137 cemeteries
- Currently there is need for extension of full cemeteries, fencing and construction of ablution facilities.
- Nkowankowa cemetery has just received final Community resolution for extension.
- Tzaneen Agatha cemetery is currently under-going various studies to allow extension.
- Lenyenye cemetery land for extension, negotiations have started.
- There is need for Regional cemetery

17.2 Challenges

- Lack of budget for cemetery extensions, fencing, construction of ablution facilities and development of new cemeteries as the community requests.
- Construction of graves inside consumes future burial space
- Construction of huge tomb stones consumes space too, enforcement of implementation of cemetery by laws is needed.
- There are volunteers which are cleaning some of the cemeteries. The plan is to have 10 volunteers in each Ward to keep CLEAN and GREEN all cemeteries in Wards. There is need implementation of EPWP start-up budget for stipend of grave diggers and volunteers so reports can be submitted for funding.

18. LIBRARIES

18.1 Legislative Framework

The following acts/legislations regulate matters relating to Library Services in South Africa.

Legislation	Summary/Scope of Legislation
The National Library of South Africa Act no 92 of 1998	To provide for the National Library of South Africa; for collecting, preserving, making available and promoting awareness of the national documentary heritage
South African Community Library and Information Services Bill, 2010	To provide for the promotion and development of community libraries and the provision of library and information services; To promote co-operative governance and co-ordination of responsibilities and mandates for the provision of library and information services; To provide measures aimed at correcting uneven and unequal provision of resources for library and information services; To provide for essential minimum uniform norms and standards required for the rendering of library and information services; To empower the Minister to make policy and regulations for community libraries and library and information services.
National Council for Library and Information Services Act, no 06 of 2001	To establish the National Council for Library and Information Services; To provide for its objects, functions, composition, meetings, committees and annual report

18.2 Powers and Functions of Library Services

- Library Services is the joint responsibility of Municipal authorities and the Dept. of Sport, Arts and Culture.
- South African libraries are not mentioned in the Municipal Structures Act. Nevertheless, municipalities countrywide have entered into Service Level Agreements with their respective Provincial Library Services.
- The Greater Tzaneen Municipality has entered into a Service Level Agreement with the Limpopo Provincial Library Services, Dept. Sports, Arts and Culture. In terms of the Service Level Agreement the municipality is responsible for all operational costs re library services. The Provincial Library Services is responsible for building new libraries and supplying furniture, equipment and reading material.
- A manual from the Limpopo Provincial Library Services is used as a policy guideline for all Community libraries in the Limpopo Province. The manual guides matters such as cataloguing, shelving, the lending function and mending of books. A copy of the manual is available in the Tzaneen Library.
- In addition, the GTM Library By-Laws detail rules and regulations specific to the GTM libraries.

18.3 Status of libraries

The Greater Tzaneen Municipality runs library services in the following areas:

- Tzaneen (Main library)
- Haenertsburg (Branch library)
- Letsitele (Branch library)
- Shiluvane Library (Branch library)
- Mulati (Branch library)

The Department of Sport, Arts and Culture have committed to building a new library for the GTM in Runnymede.

- Communities from all over the Greater Tzaneen Municipality area and beyond use the Greater Tzaneen Municipal libraries. The Tzaneen and Shiluvane libraries are two of only three municipal libraries in the Limpopo Province that are open on Saturdays.
- The Greater Tzaneen Municipality libraries all offer full library services, including the following:
 - Access to balanced book collections
 - Lending services
 - Information services, with the emphasis on school project help
 - User education
 - Holiday programmes and book-related arts and craft events, including an annual reading competition.
 - Room to study.
 - Free public access to the Internet and free Wi-Fi
 - Assistance to schools

The high level of service should be maintained and extended, as the demand for quality library services is high.

18.4 Library challenges

- The ever increasing demand for learning material, the lack of school libraries in the area, the poor service delivery at libraries outside of the GTM area, the slow delivery of books via the Provincial Library Services and the high cost of establishing and operating new municipal libraries are the main challenges facing the GTM Library Services.
- Delays in personnel provisioning at the GTM has caused a serious lack of cleaning personnel at the Letsitele, Shiluvane and Mulati libraries.
- Infrastructure of new libraries built through the Department of Sport, Arts and Culture is faulty resulting from poor workmanship. This results in huge costs to the municipality and difficulties in service delivery. An example is the Shiluvane Library where water provision is sporadic. Another example is the faulty air conditioners at both the Shiluvane and Mulati libraries.
- Payment for electricity at the new libraries is done by the Department of Sport, Arts and Culture.
 At times payment is slow resulting in the electricity being cut off and serious interruption in service delivery.
- The Department of Sport, Arts and Culture communicates very little regarding the National Library Grant to municipalities. Planning is made difficult when municipalities are not informed about what may be expected from its list of requirements.

18.5 Library backlogs

- Library services are needed within reach of all towns, villages and communities. Establishing a library in Nkowankowa and in each of the municipal clusters would be a practical way of ensuring accessible library services to all. The Runnymede and Lesedi cluster areas do not yet have libraries. The Runnymede Library site has been approved at the Runnymede Training Centre. The next project will be done in Lesedi.
- The estimated cost of building and furnishing a proper library with sufficient books and study space is 8 million Rands. In order to function optimally, and to open for extended library hours, including Saturdays, each library would need a staff complement of 6, including 2 librarians and 4 library assistants. Operational costs would be an estimated two million Rands per new library per year.

18.6 Recommendations:

- That the Tzaneen, Letsitele, Haenertsburg, Shiluvane and Mulati libraries be maintained and improved.
- That operational costs for the Shiluvane and Mulati libraries is budgeted for.
- That the establishment of school libraries be encouraged.
- That the establishment of new libraries at Nkowankowa and in all the municipal clusters be supported.

18.7 Disability mainstreaming of Library Services

- Libraries play an important role in the lives of people with disabilities as books and information empower all people equally.
- The Tzaneen, Letsitele and Haenertsburg libraries are wheelchair accessible in terms of accessing library materials and information services. The new libraries at Shiluvane and Mulati are accessible to wheel chairs and include toilets which are wheelchair accessible.
- People with disabilities are welcome to engage with the GTM Library Services as their opinion of, and suggestions for library infrastructure, collection development, programmes and facilities are highly valued and seriously considered.
- Braille publications should be made available and accessible in all municipal libraries for the visually impaired people. The SA Library for the Blind will be extending its services to the GTM libraries from 2016/17

18.8 Gender mainstreaming of Library Services

• All genders are treated with equal respect and information is free to all.

18.9 HIV/AIDS mainstreaming of Library Services

Authoritative books on HIV/AIDS are available in the GTM libraries

KPA 3: LOCAL ECONOMIC DEVELOPMENT

19. ECONOMIC ANALYSIS

"The purpose of LED is to create an enabling environment in which local people and institutions can make realistic and practical contribution to strengthen the local economy, create more jobs, promote new enterprises, including self employment, and to improve the quality and prospects of life for all"

19.1 Legislative and Policy Framework

The following acts/legislations regulate all matters relating to Economic Development in our country:

Legislation	Summary/Scope of Legislation
The Constitution of South Africa	"A Municipality must structure and manage its administration, budgeting and
1996, Sec 153	planning process to give priority to the basic needs of the community, and to
	promote the social and economic development of the community."
National Development Plan –	The policy proposes for the rise in specific targets in terms of unemployment
Vision 2030	rate, labour force, the Growth Domestic Products.
New Growth Path	The new growth path is intended to address unemployment, inequality and
	poverty in a strategy that is principally reliant on creating a significant increase
	in the number of new jobs in the economy, mainly in the private sector.
	Is a broad framework that sets out a vision and identifies key areas where jobs
_	can be created
Limpopo Employment, Growth	Provides a framework for the provincial government, municipalities, the private
and Development Plan (2009 -	sector and all organs of civil society to contribute toward pursuing the strategic
2014)	priorities as encapsulated in the Medium Term Strategic Framework.
A Co-operative Development	This policy statement deals with an important variant of economic enterprise,
Policy	namely co-operatives and outlines the government's approach to defining the
for South Africa, 2004	cooperative enterprises as well as the policy instruments that will be utilized to
Daniel Dinel Commis	achieve our objectives.
Broad-based Black Economic	To establish a legislative framework for the promotion of black economic
Empowerment Act no.53 of 2003	empowerment; to empower the Minister to issue codes of good practice and to
	publish transformation charters; to establish the Black Economic Empowerment Advisory Council
National Framework for Local	To shift towards a more strategic approach to the development of local
Economic Development (LED),	economies and overcome challenges and failures in respect of instances
2006 – 2011	where municipalities themselves try to manage litany of non-viable projects or
2000 2011	start ups.
	To support local economies in realising their optimal potentials and making
	local communities active participants in the economy of the country.
	To elevate the importance and centrality of effectively functioning local
	economies in growing the national economy.
	To improve community access to economic initiatives, support programmes
	and information.
	To improve the coordination of economic development planning and
	implementation across government and between government and non-
	governmental actors.
Mopani District LED Strategy	The Strategy has developed seven (7) strategic thrusts for economic
	development in the District. Priority projects were identified based on job
	creation, skills development, community involvement, SMME development and
	overall economic impact in the district.

19.2 Powers and Functions

Whilst the Vision of the Municipality is retained as follows: 'To become the most prosperous economy in the Country where communities are integrated and have access to sustainable basic service', the 2012 – 2016 LED Strategy thus proposes five anchor projects as a basis to proceed with the relevant interventions. The five anchor projects have been selected to achieve a target of 12,500 new jobs during this five year planning period.

The National Development Plan and the New Growth Path set specific targets for the economy for 2020 such as halving unemployment rate and increasing labour force participation. The Greater Tzaneen Municipality will thus make its required contribution to the achievement of these targets.

LOCAL ECONOMIC PROFILE

19.3 Economic Employment

The latest labour force survey by Statistics South Africa (first quarter 2012) indicates that unemployment in Limpopo has deteriorated from 19.3% in March 2011 to 21.9% in March 2012. During this period the number of discouraged work seekers increased from 415,000 (March 2011) to 424,000 in March 2012. This is the strict definition of unemployment, which excludes discouraged work seekers. The unemployment rate will be worse if discouraged work seekers are included. Unfortunately these official statistics are not available at the district or the municipal level.

The only estimates at the municipal level that are available are from commercial statistical service providers, such as Quantec.

The table below reflects the Quantec labour force estimates for Greater Tzaneen Municipality from 2011 to 2013 in comparison to those of Mopani District

2012

2013

Quantec Regional Economic Database: 2014

	2011	2012	2013		
Mopani District					
PT00:Total population	1141054	1141054	1141054		
Employed Formal and Informal	243516	263051	284762		
Employed Formal	156080	166376	174447		
Employed Informal	87436	96675	110315		
Unemployment rate	19,4%	19,0%	18,8%		
Labour force participation rate	41,8%	43,4%	45,6%		
Greater Tzaneen Municipality					
Greater Tzaneen Municipality					
Greater Tzaneen Municipality	2011	2012	2013		
Greater Tzaneen Municipality Total population		2012 390095	2013 390095		
	2011				
Total population Employed –Formal and	2011 390095	390095	390095		
Total population Employed –Formal and Informal	2011 390095 81222	390095 87241	390095 94962		
Total population Employed —Formal and Informal Employed Formal	2011 390095 81222 49892	390095 87241 52718	390095 94962 55570		
Total population Employed —Formal and Informal Employed Formal Employed Informal	2011 390095 81222 49892 31330 21.2 42.3	390095 87241 52718 34523 21.0 43.7	390095 94962 55570 39392		

Table 32: Labour: Mopani District and Greater Tzaneen Local Municipality

Quantec Regional Economic Database: 2014

Economic Sector	2011	2012	2013
	1302	1400	1400
Agriculture, forestry & fishing			
	8044	7750	7857
Mining and quarrying			
	1194	1204	1216
Manufacturing			
	1405	1645	1811
Electricity, gas & water			
	723	767	813
Construction			
	4826	5351	5856
Wholesale & retail trade; catering & accommodation			
	2974	3103	3238
Transport, storage & communication			
	5395	5861	6333
Finance, insurance, real estate & business services			
	1682	1817	1929
Community, social and other personal services			
	6800	7290	8058
General Government			
	34344	36188	38512
Total			

Table 33: Gross Value added at basic prices, Rm Mopani District Municipality

Sources: Quantec Regional Economic Database: 2014

Economic Sector	2011	2012	2013
	520	557	555
Agriculture, forestry & fishing			
	218	215	202
Mining and quarrying			
	461	492	478
Manufacturing			
	523	604	664
Electricity, gas & water			
	318	340	363
Construction	1110	4550	400=
	1443	1553	1667
Wholesale & retail trade; catering & accommodation	0.4.4	077	4044
Towns and store as 0 communication	944	977	1011
Transport, storage & communication	0007	0050	0.405
Finance incurrence week extens 9 husiness comises	2097	2258	2425
Finance, insurance, real estate & business services	F70	620	CEO.
Community, against and other personal persiess	578	620	653
Community, social and other personal services	1778	1896	2087
General Government	1770	1090	2007
General Government	8880	9512	10105
Total	0000	9512	10105
Table 34: Grees Value added at basic prices. Pm Greater Tzane	an Land Municipa	lia.	

 Table 34: Gross Value added at basic prices, Rm Greater Tzaneen Local Municipality

19.4 Economic Production: to be updated no latest info available

Greater Tzaneen Municipality has a large economy by Limpopo standards, with a total value of production of R7 billion in 2010 at constant 2005 prices. Finance, insurance, real estates and business services is the dominant sector, significantly influenced by the high imputed rent value of land.

19.5 Employment and Unemployment statistics in proportion to Gender (2015/2016)

The graph below is a representation of employment and unemployment statistics within Greater

Tzaneen Municipality in proportion to gender:

	Male	Female	Grand Total
Employed	39855	33627	73482
Unemployed	17572	24965	42537
Discouraged work-seeker	5147	8274	13421
Other not economically active	49253	64903	114156
Grand Total	111827	131769	243596

Source: Quantec Regional Economic Database: 2014

19.6 Employment and Unemployment statistics in proportion to Age (2013/2014)

The graph below is a representation of employment and unemployment statistics within Greater

Tzaneen Municipality in proportion to gender:

	Male	Female	Grand Total
Employed	39855	33627	73482
Unemployed	17572	24965	42537
Discouraged work-seeker	5147	8274	13421
Other not economically active	49253	64903	114156
Grand Total	111827	131769	243596

Source: Quantec Regional Economic Database: 2014

19.6 Levels of current economic activities – dominant sectors and potential sectors

The latest labour force survey by statistics SA (first quarter 2012) indicates that unemployment in Limpopo has deteriorated from 19,3% in March 2011 to 21,9% in March 2012. During this period the number of discouraged work seekers increased from 415,000 to 424,000. Unfortunately these official statistics are not available at the District or the Municipal level.

19.7 Job creation initiatives by the municipality (e.g. local procurement, Extended Public Works programme – EPWP) 2015/2016

The Community Works Programme (CWP) was established in 2011 in communities which have low income or no household income at all. The programme has to create 2000 jobs with a view to expand to the entire Municipal area.

19.8 Local skills base and Job market

- Skills training within GTM should be concentrated on the three priority sectors, namely agriculture, tourism and processing.
- The intention of this intervention is to improve the employability of the economically active
 persons within the GTM area so that these persons will qualify for the new jobs that are expected
 to be created through the project proposals that are contained. SETAs that are particularly
 relevant to GTM are Tourism and Hospitality (THETA), Primary Agriculture (PAETA), Local
 Government and Water (LGWSETA) and the Wholesale and Retail Education and Training
 Authority (WRSETA).
- A Skills Development Project Team was established comprising the relevant municipal officials with representatives from the Tzaneen Labour Centre and the Limpopo Office of the Department

of Labour. This team will obtain project application forms from the SETAs that are mentioned above as a starting point to facilitate the flow of levies back to employers. Applications for taxidriver training will also be included under the auspices of the Transport Education and Training Authority. The Skills Development Forum needs to be formalized and regular meetings need to be ensured.

19.9 Numbers of jobs created in your municipality through LED initiatives in the past year (2015/2016)

LED has no direct projects funded, however projects that of local economic nature emanate from MIG and other Municipal outsourced services like in consultation.

19.10 Comparative and competitive advantage of the Municipality:

- In terms of Agriculture, Greater Tzaneen Municipality generate the majority of the districts GDP which accounts for 43% followed by Letaba Municipality which contributes 23%. This is evident by the high employment sector in Greater Tzaneen as Agriculture by 40% followed by Letaba with 25%. Thus the Municipality has a competitive advantage in Agriculture within the district followed by Manufacturing which contributes 38%, 3% of the local Municipality to the district.
- The highest GDP contribution per sector in the Greater Tzaneen Municipality is Community services by 31, 7 % followed by Finance and Trade by 23, 8% and 10, and 2% respectively. Agriculture contributes only 7, 6% in the local Municipality with the least in Construction and Manufacturing by 1.7% and 3, 7 respectively. Community services, has therefore a competitive advantage in the local Municipality as compared to agriculture. The figures shows that manufacturing and Construction have a comparative advantage as sectors for economic growth within the Municipality.

19.11 Sectors with local economic potential

The following are sectors which have an economic potential within our municipality:

- a) Agriculture
- b) Tourism, and
- c) Agro-Processing

19.12 Opportunities for LED:

The 2012 LED strategy identified five sets of anchor projects to proceed with relevant initiatives that were previously identified and to incorporate new development imperatives. These five anchor projects are thus summarised as follows:

- Improved Municipal Service Delivery
- Community Development
- Nodal Development
- Unlocking Resource Potential
- Informal Sector Development Support

The five sets of anchor projects have been selected to achieve a target of 12,500 new jobs in the Municipality over the five year period, which translates to an average of 2,500 per year. This is also informed by the local natural resource potential and by the local development conditions. Agriculture, Tourism and Industrialization still remains the main source of economic development in Tzaneen Local Municipality.

19.3 Social and Environmental Challenges

Social	Environmental
Poverty	Climate change
HIV and AIDS	Pollution
Cultural Diversity	Illegal occupation of land
Political Climate	Veld fires
Xenophobia	Exploitation of Natural Resources

19.4 Challenges and Constraints for LED

- Lack of coordinated marketing strategy for the entire Municipal area
- Delayed restitution processes
- Lack of coordination of the value chain
- Business and trade needs to be diversified for retention and sustainability purposes
- Large concentrations of population settlement and purchasing power still present opportunities for more retail/shopping centres.
- Lack of incentives for private sector driven development
- Informal sector shows substantial growth which needs to be part of the organized/Formal business

20. TOURISM

20.1 Legislative Framework

The following acts/legislations regulate all matters relating to Tourism in our country:

Legislation	Summary/Scope of Legislation
Tourism Act no 72 of 1993.	To make provision for the promotion of tourism to and in the Republic; Regulation and rationalization of the tourism industry; Measures aimed at the maintenance and enhancement of the standards of facilities and services hired out or made available to tourists; The co-ordination and rationalization, as far as practicable, of the activities of persons who are active in the tourism industry; with a view to the said matters to establish a board with legal personality which shall be competent and obliged to exercise, perform and carry out certain powers, functions and duties; To authorize the Minister to establish a grading and classification scheme in respect of accommodation establishments, the membership of which shall be voluntary; To make provision for the registration of tourist guides; To prohibit any person to act for gain as a tourist guide unless he has been registered as a tourist guide in terms of the Act; to authorize the Minister to make regulations
Tourism Second Amendment Act no 70 of 2000	To amend the Tourism Act 1993, so as to insert certain definitions; to further provide for the training and registration of tourist guides; To make provision for a code of conduct and ethics for tourist guides;
Tourism BEE Charter	To provide for the empowerment and transformation of the tourism sector and its commitment to working collectively to ensure that the opportunities and benefits of the Tourism Sector are extended to black South Africans as well

20.2 Powers and Functions

 The municipality has powers (Constitution of the Republic of South Africa Act no 106 of 1996), schedule 5, Part B) to manage local tourism within its area of jurisdiction.

20.3 Local Tourism sector

- As outlined in the Provincial Economic Strategy analysis, tourism has been identified as a sector having competitive advantage. This sector reflects strengths, unique characteristics and a potential for growth and development
- Whilst the municipal area has tremendous natural and heritage potential for development, the
 performance of the trade sector (wholesale, retail, catering and accommodation) has tended to
 show slow growth rates. There appears to be general consensus that tourism demand is well
 below what would be expected from an area with such outstanding natural potential.

20.4 Tourism Development Opportunities

The following opportunities have been identified in the revised tourism strategy:

•	Revive interest in agri-tourism and farm visits	•	Spearhead an official approach to the Department of Water Affairs and Forestry to create tourism zoning plans around each dam and to permit appropriate water-based activities on the dams.
•	Runnymede community garden tours	•	Tourism facilities at Ebenezer, Magoebaskloof and Tours Dams
•	Backpacker chalets in Haenertsburg	•	Debengeni Waterfall tourism plan
•	Adventure tourism camp at Tours dam	•	Special interest pamphlets
•	Training Centre for Culture, Nature and Adventure guides	•	Determine value of Tzaneen Museum
•	Tourism facilities at Tzaneen Dam	•	Determine state of Old Public Works building and tourism value
•	Expanded day-visitor facilities at Tzaneen Nature Reserve	•	Maintenance and interpretation at all monuments
•	Haenertsburg Grasslands declared a site of Natural Importance	•	Formal relationship between GTM and the Village Tourism Trust
•	Active involvement of tourism operators in the Tourism Development Agencies	•	Create 'route forums'
•	Acceptable tourism branding for the GTM destination	•	More effective liaison with neighbouring destinations
•	A Marketing Plan and a strategic marketing alliance at a regional or district level	•	The Introduction of Tourism Awareness programmes at local schools

The revised tourism strategy is based on the following broad opportunities:

- Agri-tourism opportunities
- Adventure and sports tourism opportunities
- Nature-based tourism opportunities
- Cultural heritage tourism opportunities
- Events and Routes opportunities
- General organizational and marketing requirements

21. AGRICULTURE

21.1 Status Agriculture

- Agriculture constitutes the main source of employment of the majority of our poor people in our municipality
- The area has a dual agricultural economy, with both well-developed commercial farming and more subsistence-based production in the deep rural areas.
- It has fertile land, access to labour, local farming expertise and a sub-tropical climate, which favours the primary production of various agricultural products.
- Currently a lot of fresh produce from our area is still being sent to Johannesburg only to be sold back in processed form back to large chain stores in and around Tzaneen.

21.2 Agricultural Programmes

The following programmes forms the basis of agricultural development in the municipality:

• Livestock improvement, processing and support

- Forestry development and processing

Agriculture diversification 21.3 SWOT Analysis of Local Agriculture

STDENCTUS WEARNESSES	
STRENGTHS WEAKNESSES ● Transport is accessible ● Uncoordinated agricultural production	
Plenty of retail outlets (fresh produce) High costs of commercial transport	
There is plenty of agricultural water Inconsistent markets make farmers to swit	ch to
Availability of farm inputs within reasonable other enterprises that may seem convenient	511 10
distance • Poor irrigation infrastructure e.g. service	oads.
Abundance of unskilled labour fences	ouuo,
Availability of farm service e.g. ploughing, Not sufficient CASP funding only a few benefiti	na
harvesting, pruning • Poor/lack of technical or management skills	J
There is fertile land and favourable climate LRAD – long processes of acquiring land	
Emerging farmers are getting well institutionalized Expensive skilled labour (few experienced)	l but
Vibrant hawkers market serves as good local expensive to keep)	
distributor • Poor access of information (farmers don't known)	v how
to tap into governments opportunities	
High costs of farms service/lack of acce	ss to
services (related to lack of finance)	
Tenure – PTO only conducive for cash cro	ps or
other short term production	oro :-
High competition with commercial farmers (the awrong perception on quality of products).	
commercial farmers' product is always good)	ınaı
Agents at the fresh produce market don't rep	esent
the emerging farmers needs	000110
No access to export market (Global Gap & H.	ACCP
are not easy to meet)	
Lack of fresh produce market (wholesale)	
Lack of insurance brokers that look into black figures.	armer
needs (all insurance packages are not affordate	le)
Lack of skilled labour	
Poor technical advice (no specialists) extends	
officers lack knowledge that is specific to	some
commodities	
Finance –lack of collaterals and black listing the main problems.	being
the main problems Lack of capital for irrigation pipes to draw wate	from
source to farms	110111
Poor access to water rights	
Pack house prerequisites and standards	verv
difficult for black farmers	. 01 y
Processors only buy from contracted productions and the state of	ers if
supply is too high	
OPPORTUNITIES THREATS	
There's still room for processors (during, canning, Production likely to decline due to land claims	
etc.) as existing firm sometimes to absorb Barriers to entry into export market e.g. certifications and the second seco	cation
everything available (Global GAP)	
Establishment for a fresh Produce Market Certification need to have a national police Certification need to have a national police Certification need to have a national police	and
Black empowerment agents governing body – Organic Product Grime — theft of electric public transformers	ond.
 Export market growing with lots of opportunities but needs government intervention Crime – theft of electric cables, transformer crop vandalization of farm houses 	anu
Establishment of specialized transport service Natural disasters	
specific for emerging farmer needs	
Start Agri-BEE focused farm service companies	
PPP opportunities for retailers and wholesalers	

21.4 Formal and Informal Business

- The municipality must stimulate economic activity through business support and retention, mobilising support of organised business structures, promotion of local buying and improvement of business services, new business development and promotion, skills development, retail trade promotion and informal sector development to assist emerging businesspersons to engage meaningfully in the mainstream economy of GTM.
- The following programmes form the basis for support and development of the formal and informal business in the area:
 - Business retention and attraction, Skills development, Retail trade promotion and informal sector development and Land claims and infrastructure development and support

21.5 Gender mainstreaming in Local Economic Development

- Successful gender mainstreaming in local economic development processes brings about fundamental changes in power relations between women and men.
- From the very start of the LED process, when consensus is being built around an LED strategy and the first activities are being planned, special care must be taken to ensure that women and men are given equal opportunities to be directly involved in the LED strategy formulation process, and have opportunities to express their needs and opinions concerning the development of their locality.
- Desired outcomes of LED interventions on gender-sensitive enterprise development initiatives are
 - Improved productivity of women-owned or operated enterprises;
 - Greater opportunities for women to venture into high-return business fields;
 - Higher self-confidence among women entrepreneurs as they, respectively, become knowledgeable about their options and their rights as workers and entrepreneurs;
 - Greater access of women micro entrepreneurs to higher credit levels and technical support, allowing them to move to less crowded business fields

21.6 Disability mainstreaming in Local Economic Development

- Local government sphere bears responsibility for facilitating and ensuring that the progressive achievements
 - of government on disability issues are incorporated into all municipal and local economic development initiatives.
- The LED Strategy should be able to clearly articulate the participation and support of disabled persons in the local economy

22. EXPANDED PUBLIC WORKS PROGRAMME

a) Background

The expanded Public works programme (EPWP) is South African Government initiated programme aimed at creating 4.5 million work opportunities by 2014. The programme is implemented by all spheres of Government, across four (4) defined sectors, namely the infrastructure, social, Non-state and Environmental and culture sector.

The National EPWP framework provides that local government develop an EPWP policy that is embedded within the integrated development plan, the policy is expected to promote EPWP principles and the restructuring of local government activities to facilitate and create greater employment opportunities per unit of expenditure .it further provides that EPWP projects and programmes must be identified within each department ,which can be implemented using labour – intensive or community based services delivery method.

b) Objectives of the Expanded Public Works Programme

The expanded public works programme is about the reorientation of the line function budgets so that expenditure by government results in increased employment opportunities and training particularly for unemployed and unskilled labour. The following main objectives of the programme, inter alia, to create an enable environment to:

Create employment opportunities for unemployed within local communities through the implementation plan which collectively cuts across the different sectors.

Develop SMME's to execute EPWP work by facilitating the transfer of technical managerial and financial skills through relevant SETA & DOL courses, in properly structured learnerships programmes. Out of total annual budget spent, maximise the percentage retained within local communities in form of wages, promote the procurement of goods and services from local manufacturers, suppliers and service providers.

Develop skills within communities through EPWP training by accredited training providers aimed at the developing sustainable skills and capacity within communities. Using clearly defined key performance indicators –monitor, evaluate and report all EPWP initiatives, including those implemented using provincial and National government budgets.

c) EPWP Phase II Targets for Greater Tzaneen Municipality

As per the Municipal Protocol agreement entered between the National Minister of Public works, the Mayor and also the annual contract signed by the Municipal Manger. The set targets for 2013/2014 financial year is 1291 work opportunities (WO) and 445 full time equivalents (FTE's).

The targets are distributed within the services delivery department and the targets read thus;

Department	Annual target	First quarter	Second quarter	Third quarter	Fourth quarter
Electrical Engineering Services	206	52	102	154	206
Engineering Services	917	229	58	687	916
Community Services	168	42	84	126	168

D) Source of funding

The Department of Public has introduced an integrated EPWP conditional grant and the 2013/2014 financial year allocation is R 1 712 000

- Municipal infrastructure grant (MIG)
- Neighbourhood development Grant (NDPG)
- Operational and capital budget
- Equitable share

23. GREATER TZANEEN ECONOMIC DEVELOPMENT AGENCY

Status on GTEDA

23.1 Introduction

GTEDA is a municipal entity of the Greater Tzaneen Municipality (GTM). The existence of GTEDA is as a result of an initiative between GTM and the Industrial Development Corporation (IDC). A Memorandum of Understanding between GTM and GTEDA was entered into in November 2006. The GTEDA is now 100% owned by the municipality.

This is a mechanism used by municipality to assist in driving economic development and ensure job creation through investment attraction. As such, it is an organ of state and has to comply with legislature framework to ensure accountability, transparency and consultative processes, similar to requirements that apply to a municipality. Though this is a municipal entity, it has been registered as a company per Company's Act.

23.2 Legislative Mandate

Being a Municipal Entity of the Greater Tzaneen Municipality (GTM) established with the main aim of implementing economic development within the GTM area, the Greater Tzaneen Economic Development Agency (GTEDA) therefore derives its legislative mandate first and foremost from Chapter 10 of the *Municipal Finance Management Act*, 2006 (Act No. 53 of 2006) and its Regulations read with Chapter 8A of the *Municipal Systems Act*, 2000 (Act No 32 of 2000) and its Regulations. GTEDA also ensures compliance, to an extent applicable, to all other relevant legislation governing local government.

23.3 SWOT Analysis

Organisational Analysis (External)

Various stakeholders' were engaged to participate in the analysis of GTEDA's internal strengths, weaknesses and external opportunities and threats by way of a SWOT Analysis Tool and identified the following:

Strengths	Weaknesses
 Internal A fully fledged and active Board Internal policies are in place Keen personnel Prudent financial management (Unqualified audit opinion) 	 Internal An organisational structure inconsistent with the core business and some support services Poor human resources capacity to deliver on the core business - vacancies in key positions Limited financial resources Inadequate office space/accommodation Poor asset base Poor ITC systems and inadequate support
Opportunities	Threats
 External Grow the GTEDA brand Grow asset base Potential partnerships with IDC, SEDA, NDA Go Green- alternative energy (Solar) A huge natural and cultural resource base that can be exploited in Tourism, Agriculture, Heritage etc. Council support Potential partnerships with private venture capitalists and donors 	 External Identification /assignment of unsustainable projects. Poor communication from key stakeholders Insufficient funding/ lack of funding (resources). Misunderstanding of the character and role of the Agency Unwillingness of some relevant stakeholders to buy in on development initiatives. Delays in land restitution processes. Informal relationships with key stakeholders Inflation Competition from other agencies and municipalities. Unstable environmental, Social, political and economic conditions.

•

KPA 4: GOOD GOVERNANCE AND PUBLIC PARTICIPATION

25. PUBLIC PARTICIPATION

24.1 Legislative Framework for Traditional Leaders

The following acts/legislations regulate all matters relating to Traditional Authorities in our country:

Legislation	Summary/Scope of Legislation
National House of Traditional Leaders Act	To provide for the establishment of the National House of Traditional
no 22 of 2009	Leaders;
	To determine the powers, duties and responsibilities of the House;
	To provide for support to the House by government;
	To provide for the relationship between the House and the provincial
	houses;
	To provide for the accountability of the House
Traditional Leadership and Governance	To provide for the recognition of traditional communities;
Framework Amendment Act No. 41 of	To provide for the establishment and recognition of traditional
2003	councils;
	To provide a statutory framework for leadership positions within the
	institution for traditional leadership, the recognition of traditional
	leaders and the removal from office of traditional leaders;
	To provide for houses of traditional leaders;
	To provide for the functions and roles of traditional leaders;
	To provide for dispute resolution and the establishment of the
	Commission on Traditional Leadership Disputes and Claims;
	To provide for a code of conduct;
	To provide for amendments to the Remuneration of Public Office
	Bearers Act, 1998;

24.2 Relationship with Traditional Authorities

The Municipality has a good relationship with the Traditional Authorities. They participate in all programmes of the Municipality starting from council to the ward committee. In ward committee Traditional Authorities participate by delegating once to represent the house of Traditional Authorities.

The following are Traditional Authorities within our area of jurisdiction:

- 1. Modjadji Traditional Authority
- 2. Bahlabine Traditional Authority
- 3. Bakgakga Traditional Authority
- 4. Valoyi Traditional Authority
- 5. Nkuna Traditional Authority
- 6. Nyavana Traditional Authority
- 7. Mmamabolo Traditional Authority

24.3 Community Development Workers

There are CDW's who assist the municipality working on the ground. Currently there are 26 CDW's with a vacancy of 9.

24.4 Ward Committees

 The ward committee as components of local government in deepening democracy in our communities, work closely with CDF and CDW. There are no challenges with ward committee. There are 33 out of 35 Ward Committees composed of 10 members per ward including the Ward Councillor who chairs the committee. Ward 15 did not conclude its Ward committee establishment.

24.5 Non governmental and Community based Organisations,

The municipality involves Community Bases Organizations (CBO's), Non-Governmental Organizations and Business sector within our IDP and Budget processes. We have a database of all these stakeholders which is updated every financial year. They are invited and participate in our IDP Representative Forums.

24.6 Availability and Functionality of MPAC

The Municipal Public Accounts Committee was established by Council on the 29th of August 2016. The committee is guided by the Annual work plan that is approved by Council annually. The committee hold its meetings according to the approved annual plan and as and when necessary the committee hold special meeting in order to meet its mandate. The following members were appointed as members serving only in MPAC.

- 1. Cllr Derrick Giyani Mkhabela (Chairperson)
- 2. Cllr Josephine Mokgolobotho
- 3. Cllr Irene Rapatsa
- 4. Cllr Dumisani Malemela
- 5. Cllr Thomas Mushwana
- 6. Cllr Malesela Mafokwane
- 7. Cllr Edward Ngobeni
- 8. Cllr Solomone Mohonone
- 9. Cllr Given Maunatlala

The Chairperson of the Committee was appointed on a full-time basis. The committee report to Council quarterly or as and when the terms of their duties dictates. Also the committee hold strategic session once yearly and the District wide session which is convened by the district once every year. The committee hold Public hearing on the oversight report during the month of March each year which must be held across the municipal clusters rotationally. The Committee is allocated its own budget of R100 000, 00. The position of MPAC Researcher has been filled.

Challenges

- 1. Non adherence of time frames by management in responding to MPAC questions
- 2. Slow implementation of Council resolutions
- 3. Lack of sufficient funds to execute the oversight duties by the committee. (the budget allocated to MPAC does not cover the 4 public hearings that are supposed to be held every

financial year as each quarter the committee is supposed to hold a public hearing which the public must be invited and catered for, the strategic session, District wide session and other district engagement that the committee is a part of e.g. District MPAC Forum, Provincial Forum)

24.8 Communication challenges within the municipality

- Poor Internal communication
- Ineffective Customer Care Management System
- Poor inter-governmental relations
- Inadequate outreach programmes to marginalized sectors of our community and lack of Civic education, insufficient information provision to the community, Low public participation in municipal programmes and projects
- Negative Media coverage
- Ineffective Website Content Management and social media
- Inadequate Marketing of GTM
- Financial Resources
- Poor reach to the marginalized sectors of our community

26. YOUTH AND CHILDREN ANALYSIS

Youth and children (aged 0-35 years) constitute the highest population in the municipality 74% (Statics SA 2001). In terms of GTM SDF population projection, in 2008 youth comprised of 397 227 of the total population of 536 793. According to Stats SA 2011, youth (14-35 years) comprises of 40% (or 156 900) of the total population of 390 095. It also represents the most vulnerable sector of society. There is also a worrying trend of orphan headed families (280: SSA 2011). These people are at their early stage of development and have lot of needs.

25.1 Needs and Challenges of the Youth and Children:

Needs	Challenges
Bursaries	Crime
Learnerships	Unemployment
Indoor Sports complex	High mortality rate
Job creation projects	HIV/Aids
Regular grading of existing sports field	High School drop-outs
Youth Information centre	Tertiary education funding
Rehabilitation centre	Teenage Pregnancy
Orphaned and Vulnerable children facility (Drop- In-Centres)	Alcohol & substance abuse
Community libraries	Child abuse
Swimming pools	child-headed households
Recreational parks	
Victim empowerment programmes and centres	
Juvenile delinquents centres	

25.3 The needs and challenges of disabled persons

	Needs		Challenges
•	Automated wheel chairs.	1.	Accessibility public infrastructure & transport
•	Manual wheel chairs.	2.	Inaccessible municipal buildings
•	Disability friendly RDP houses (e.g. with toilets inside).	3.	Access to social grants.
•	Disability sports & sports facilities.	•	Accessibility & Availability of Assistive devices.
•	Water.	•	Abuse & Neglect
•	Learnership for blind people.	•	Inequity
•	Disability Awareness Campaigns		
•	Braille & sign language interpretation in public	•	Stigmatization

	events.	•	Shortage of special schools for particular special needs
•	Assistive devices Job opportunities in a conducive environment for disabled people		
•	Conducive primary health care centres		

27. WOMEN AND THE AGED ANALYSIS

Women constitute 53% according to SSA 2011 (54% SSA 2001) of the total population in GTM. There are 52 052 female headed families. The sizable number of elder people is women as their lifespan is longer than that of males. Women are directly affected by patriarchy. They suffer because of their gender, their skin colour as well as their social standing.

The recent introduction of the Women Ministry and policies criminalizing abuse of older persons is assisting a great deal in South Africa.

The municipality has established and launched the Men's Forum and the Gender Forum. The older person's forum is also supported in their programmes. There is apparently 634 families headed by older persons above 90 years (SSA 2011) NGO's & CBO's in the database which focuses on gender and older person's sector stands at 26.

26.1 Needs and challenges of women and the aged

Needs	Challenges	
Community poverty alleviation projects	Neglect & Abuse	
• Jobs	Vulnerability to Chronic disease	
Women sports development	Inequality & patriarchy	
Family support programmes	Sexism	
Old age facilities	Lack of capacity building initiatives	
Community poverty alleviation projects	Safety & Protection	
• Jobs	Illiteracy	

26.2 Gender Equity

Greater Tzaneen Municipality has an established Gender unit whose responsibility is to coordinate and advice Council on gender related matters. Generally we are doing well in redressing the issues of gender equity in the municipality. However, the municipality is still to develop a Gender Equity Plan that will ensure that we are able to monitor and measure our work towards redressing the gender imbalances in the workplace.

26.3 Gender equality promoted for access to economic opportunities

The Greater Tzaneen Municipality in response to MDG 3 is participating in various economic opportunities, which seek to emancipate women. The municipality promotes the gender equity through various economic opportunities for women by putting recourses into poor women's hands while promoting gender equality in the households. This is also attained through partnership with civil societies.

26.4 HIV/ Aids mainstreaming

All focus groups are either affected or infected by the pandemic of HIV/AIDS. The youth, children, disabled and women are more vulnerable to HIV/AIDS. Many families are headed by children orphaned due to HIV/AIDS. The elderly are bound to fend for the orphans left by their parents due to HIV/AIDS. High rapes targeting women and disabled women is a serious concern.

To assist in curbing perpetuation of the situation requires much effort from society, government and private sector. Public health education targeting these vulnerable groups must be continued. The security justice cluster must be able to prosecute and correct perpetrators of crime. The social security programmes must be systematic and must be channelled to alleviate the situation. Economic programmes must be targeted to these focus groups.

28. DISABILITY

- This sector of the society is even more vulnerable. The challenge is that this problem is genetic which means a disabled person may bear offspring who are also disabled. This limits the chances of the families in terms of socio-economic growth. Given the disability prevalence of 5% of the total population of 390 092 in GTM, the intervention in terms of mainstreaming becomes more than important.
- Currently there is Yingisani and Letaba special schools situated next to Letaba hospital and Shilubane hospital user group who caters for the disability.
- The municipality has launched the Local Disability Council to advocate & lobby issues of disability. This population has been neglected in the planning processes in the past. The Council assist in raising issues in all forums within the municipality.

27.1 Status on Disability

In terms of the StatsSA Community Survey, 2007, (Table 10, Disability Prevalence) there are 349 085 people in Greater Tzaneen Municipality. Out of this population 14 879 people are living with disabilities. This means there is 4.26% of people living with disabilities.

There are various types of disabilities and the summary below gives indication per type.

Disability type	Population of Persons living with disabilities
Sight	3128
Hearing	1349
Communication	781
Physical	5304
Intellectual	1447
Emotional	2254
Multiple	616
TOTAL	14 879

27.2 Disability challenges

- Inaccessibility to public infrastructure & transport
- Inaccessible municipal buildings
- Access to social grants.
- Accessibility & Availability of Assistive devices.
- Abuse & Neglect by families, relatives and strangers
- Inequity in the society
- · Lower or inacess to general education facilities
- Stigmatisation & segregation by people
- Inaccessible labour markets
- Access to sign language interpreters at public facilities
- Non existence of Braille laboratory and materials

28. INTERNAL AUDIT

28.1 Legislative Framework for Audit

The following acts/legislations regulate all matters relating to Audit in our country:

The fellening deterlegiciations regulate all matters relating to read in ear country.		
Legislation	Summary/Scope of Legislation	
Public Audit no 25 of 2004	To give effect to the provisions of the Constitution establishing and	
	assigning functions to an Auditor-General;	
	To provide for the auditing of institutions in the public sector	
	To provide for accountability arrangements of the Auditor-General;	
Local Government : Municipal Finance	Section 165 provides for the establishment of an Internal Audit unit	
Management Act no 56 of 2003	and its functions	

28.2 Main functions

- The main responsibility of the division is to give assurance to management in relation to the effectiveness of internal controls as well as compliance to legislation requirements.
- Annually we source information from the risk register to develop our annual plan and on quarterly
 we submit our reports to the Audit committee which must report to Council as it is required in
 terms of section 166 of the Municipal Finance Management Act.

28.3 Internal Audit Challenges

- Staff shortage the jurisdiction of the municipality has increased as well as its personnel, the activities of the municipality have also increased and with the present staff it is impossible to cover all the municipal high risk areas.
- Office space is a challenge to our division.
- · Lack of cooperation by management

28.4 Intervention needed

- Provision of additional offices
- Intervention by the Audit Committee and the Accounting Officer

28.5 Internal Audit findings

- Lack of internal control system to monitor overtime
- Noncompliance to leave policy
- Asset register not regularly updated
- Creditors not paid within 30 days
- Lack of internal control system to monitor contracts
- Irregular, fruitless wasteful and unauthorised expenditure
- Non-compliance to supply chain policy.
- Non adherence to procurement plan
- Non adherence to SLA by the security company
- Lack of internal control system to monitor fuel usage
- Land availability agreements not adequately implemented
- Lack of internal control system to monitor telephone usage
- Inadequate controls on fleet management
- Inadequate controls on waste management

28.6 Corruption

No tangible evidence of corruption.

16 RISK MANAGEMENT

29.1 Status on Risk Management

RISK MANAGEMENT STRATEGIES

In terms of Section 62 of MFMA, Accounting Officer must maintain an effective, efficient and transparent systems of financial, risk management and internal control. The municipality is continuously conducting risk assessments in terms of Public Sector Risk Management Framework ensuring that all objectives as set out in the IDP are achieved. Risk Management Unit has been established within the office of the Municipal Manager. Risk management strategy, policies plan are in place and implemented. The risk management committee has been established, chaired by independent person, to monitor the implementation of risk mitigation strategies employed by the municipal departments on a quarterly basis. Risk Management and Anti-Corruption Committee has been established, chaired by independent person, to monitor and investigate fraud and corruption cases of the municipality. Both Risk and Anti-corruption committees meet once a quarter.

29.2 GTM major risks identified

- Excessive amounts of overtime paid monthly
- Non-compliance to legal prescripts, procedures and processes led to high legal fees
- Fraud and corruption
- Failure to recover systems data due to lack of DRP facilities and Business Continuity Plan (BCP)
- Inadequate revenue base
- Unauthorised, Irregular, Fruitless and Wasteful expenditure
- Lack of electrical and roads master plans
- Inadequate maintenance of ageing electrical infrastructure
- Inadequate maintenance of Roads and Storm Water infrastructure
- Inadequate monitoring of traffic fines
- Non-vetting of service providers
- Lack of consequence management

29.3 Risk Management Challenges

- Identified not prioritised
- The unit is not capacitated
- Non-implementation of Internal controls
- No tools of trade

- Lack of office space
- Insufficient budget

29.4 Anti-Corruption

1. INTRODUCTION

This Anti – Corruption Strategy and Whistle Blowing Policies are instituted for the Greater Tzaneen Municipality in order to give effect to the expressed commitment of Council to address issues of fraud and corruption in an integrated manner and to promote good governance and accountability.

17 Anti-Corruption Strategy

The strategy is intended to set down the stance for GTM to fraud and corruption and to reinforce existing systems of controls, policies and procedures aimed at deterring, preventing, detecting and reducing the impact of fraud and corruption.

The anti-corruption strategy of GTM is zero tolerance to fraud and corruption. Fraud and corruption will be investigated and followed up by the application of all remedies available within the full extent of law and implementation of appropriate prevention and detection controls.

ANTI-CORRUPTION STRATEGY:

1. Responsibility in terms of anti-corruption strategy

The Accounting Officer is responsible for developing and implementing the strategy. It is the responsibility of all employees and councillors of the Municipality to report all incidents of fraud or corruption, or any other dishonest activities of a similar nature. Any fraudulent or corrupt behaviour must be reported immediately. All reports received will be acted upon, will be treated with the requisite confidentiality and will not be disclosed or discussed with parties other than those charged with investigation into such reports. All Directors and managers are responsible for the detection, prevention and investigation of fraud and corruption or any dishonest activities of a similar nature, within their areas of responsibility.

2. Investigation

In the case where there are fraudulent and corrupt activities; investigations must be initiated. Anonymous reports may warrant a preliminary investigations before any decision to implement an independent investigation is taken. Investigations will be undertaken by appropriate experienced officials. All investigations performed and

evidence obtained will be in accordance with acceptable practices and legal requirements. Any investigations initiated must be concluded by issuing a report by the person appointed to conduct such investigations. Reports will be disseminated to Accounting Officer so as to have access in order to implement whatever action is deemed appropriate as a result of investigation.

29.5 Whistle Blowing

In order to comply with Protected Disclosure (PDA) Act No 26 of 2000 GTM has prepared Whistle Blowing Policy in 2015, which is not yet approved by Council, to encourage and enable the employees to raise their concerns to the municipality rather than blowing the whistle through inappropriate channels and advise the employees on how to take the matter further if they are dissatisfied and also reassure employees that they will be protected from victimisation for blowing the whistle in good faith.

1. Who can raise a concern

- a) Any person who has a reasonable belief that there is corruption or misconduct relating to any of the protected matters, specified in 5.3, may raise a concern;
 - (i) Concerns must be raised in good faith without malice and not for personal gain and the reporter must reasonably believe that the information disclosed, and any allegations contained in it, deserves to be investigated.
 - (ii) The issues raised may relate to a manager, another staff member, a group of staff, individual's own section or a different section/division of the municipality or its agency. The perpetrator could be an outsider, an employee, a manager, a customer or an ex-employee of the municipality. An employee may even be aware of the system or a procedure in use, which may cause transgression of legal obligations. For minor issues (e.g. personal use of stationery, tissue paper etc.) employees should report to the immediate manager or supervisor.
- b) Councillors;
- c) Members of the public.

KPA 5: FINANCIAL VIABILITY

18 FINANCE STATUS

30.1. Legislative Framework

The following acts/legislations regulate all matters relating to Finances in our country:

Legislation	Summary/Scope of Legislation
Local Government: Municipal Finance Management Act no 56 of 2003	To secure sound and sustainable management of the financial affairs of municipalities and other institutions in the local sphere of government; to establish treasury norms and standards for the local sphere of government;
Local Government: Municipal Property Rates Act no 6 of 2004	To regulate the power of a municipality to impose rates on property; To exclude certain properties from rating in the national interest; To make provision for municipalities to implement a transparent and fair system of exemptions, reductions and rebates through their rating policies To make provision for fair and equitable valuation methods of properties; To make provision for an objections and appeals process;
Division of Revenue Act	To amend the Local Government: Municipal Systems Act, 2000, so as to make further provision for the serving of documents by municipalities To provide for the equitable division of revenue raised nationally among the national, provincial and local spheres of government for each financial year and the responsibilities of all three spheres pursuant to
Treasury Regulations	such division To regulate the management of finances and other related matters

30.2 Overview of Budget funding

30.2.1 Fiscal Overview

- To comply with relevant legislation, the MTREF is drafted annually.
- Greater Tzaneen Municipality continues to display a relative sound financial profile which is mainly attributes to:
 - Balanced budget based on realistically anticipated revenue.
 - Expenditure kept within the limits of the approved budget.

- Cash flow problems are experienced from time to time due to the seasonal electricity tariff of ESKOM.
- Non-payment of accounts by parastatals such as LIMDEV and Mopani District Municipality;
- The implementation of the MFMA required a reform in financial planning within Municipality's. The focus has therefore shifted from the Municipal Manager and Chief Financial Officer to all senior managers who are responsible for managing the respective votes or departments of the Municipality, and to whom powers and duties for this purpose have been delegated. Top Management must also assist the Accounting Officer in managing and co-ordinating the financial administration of the Municipality.
- During the performance management process Greater Tzaneen Municipality identified the following objectives to comply with the requirements of the Constitution:
 - Apply innovative systems to retain existing customers;
 - Promote community based problem solving;
 - Improve service delivery in a sustainable manner;
 - Enhance economic development through funding and partnerships;
 - Optimally leverage capital investment and utilization; and
 - Increase financial viability
- The 5 year financial plan therefore focuses on the improvement of service delivery and the addressing of the physical infrastructure backlog's facing Greater Tzaneen Municipality.

30.3 Evidence of billing system

Greater Tzaneen Municipality does monthly charges for rates, electricity, water, sewer, refuse and other charges based on approved tariffs and actual usage to owner and consumer accounts through the Promis debtors and financial system. We distribute monthly more or less 21 000 account statements. Stand data, meter data, valuation of property, and property zoning are some of the information available on the debtors system.

- Promise billing system supported by Fujitsu is used
- Billing is done monthly using the actual consumption readings for water and electricity to determine the charges as per approved rates
- Property rates are charged monthly based on the value of the property.

30.4 Revenue Management and credit control

- Credit control and debt collection policy apply
- Service provider (Utility Management services) assists with credit control

30.5 Indication of National and Provincial allocations

The grant allocations as published in the 2017/2018 Division of Revenue Bill are summarized as follows:

<u>Allocation</u>	2017/2018		2018/2019		<u>201</u>	<u>9/2020</u>
Equitable Share	R292 259 0	00	not yet avai	lable not	t yet avai	lbale
Municipal Infrastructure Grant	R 95 942 0	00	R 101 580	000	R107	529 000
Financial Man Grant	R 21450	00	not yet avai	lable not	t yet avai	lbale
INEP (ElectRICITY)	R 32 572 90	00	not yet avai	lable not	t yet avai	lbale
Mun. Syst Imp. Grant	R	0	R	0	R	0
Neighbourh Dev Grant	R	0	R	0	R	0
Expanded Public works Prog.	R	0	R	0	R	0
EE & D	R	0	R	0	R	0

Take note of the following indirect Grants which have been allocated to Greater Tzaneen Municipality.

GRANT	<u>2017/2018</u>			<u>2018/2019</u>		2019/2020	
INEP	R 32 572	900	R	0	R	0	
NDPG	R	0	R	0	R	0	

These are indirect Grants which mean that the money will not be transferred to Council, but projects to the Value of the mentioned amounts will be executed in our area of jurisdiction.

30.6 Auditor - Generals findings

Greater Tzaneen Municipality received an Unqualified Audit opinion for the 2015/2016 financial year. This is a positive achievement after a long time. The challenge to the current Council is that the status of the audit opinion must be kept in the next five years.

30.7 Expenditure Management

The application of sound Financial Management principles for the municipality's financial plan is essential to ensure that the municipality remains financially viable and that services are provided sustainably, economically and equitably to all communities with emphasis on long term sustainability.

Expenditure management is one of the management tools used to ensure long-term sustainability, apart from the normal day to day expenditure activities which include.

- Compliance with supply chain management policy and principles
- Compliance with requirements of the following policies
 - Budget implementation and management policy
 - Cash management policy
 - Virement policy
 - Borrowing policy
 - Funding and reserve policy
 - Policy dealing with infrastructure, Investment and capital projects

The following cost containment measures as approved on 23 October 2013 by cabinet have been discussed and following focus areas receive special attention

- Consultancy fees
- No credit cards
- Travel and related cost
- Advertising
- Catering and events cost
- Cost for accommodations

30.8 Rates Policy

- Approved rates policy apply
- Municipal Property Rate Act apply
- The above policies are reviewed annually with the Budget.

29.9 Banking and investment Policy

Adequate provision has been made by way of external investments to ensure that cash is available on the maturity date of external sinking fund loans. Short-term Investment income on the other hand is utilized to fund the operational budget. Details of the investments of Greater Tzaneen Municipality are disclosed as follows.

30.10 Supply Chain Management

30.10.1 Legislative framework

The supply chain management unit is a regulated and supporting division that ensure that all procurements in their variety are within the same regulations/legislations that govern it. Amongst other many legislations that are available to Supply Chain Management Unit below are some:

- The constitution of RSA
- The Public Finance Management Act
- Municipal Finance Management Act
- Broad-Based Black Economic Empowerment Act
- Preferential Procurement Policy Framework Act
- Procurement Regulations
- And others

30.10.2 Supply Chain policies

The Supply Chain Management Unit is further regulated by the Supply chain management policy that is derived from the Treasury SCM policy model and customized to the needs of Greater Tzaneen Municipality. This policy after being customized it is tabled at Council to be approved and be implemented as a working tool for the Unit. There are Treasury practice notes and circulars that strengthen the implementation of the supply chain policy.

30.10.3 Supply Chain Committees

The approved policy by Council determines the committees and their quorums. According to our

policy there are three bid committee structures that are legitimate. And those committees are:

- The Bid Specification Committee
- The Bid Evaluation Committee
- The Bid Adjudication Committee

It should further be noted that all these committee are well functioning as it is required by the law.

30.11 Tariffs and Charges book

Council is permitted to levy rates, fees and charges in accordance with the Local Government Municipal Property Rates Act, the Local Government: Municipal Systems Act, Act 32 of 2000, Section 75A and the Municipal Finance Management Act, no. 56 of 2003, 17 (a)(ii).

30.12 Inventory

- 1. Purchase of inventory done according to Supply Chain management policy and procedures.
- 2. Issue of inventory only receipt of issue document signed by the manager
- 3. Supplier and early settlement discount negotiated to secure lower prices.
- 4. Spot checks or inventory done on a daily basis
- 5. Verification of inventory done on a daily basis
- 6. To improve the inventory turnaround rate
- 7. Identification of absolute inventory to be sold on the annual auction.

30.13 Assets management

The assets management has formed a greater scope of the overall audit of the municipality in 2012/13 Financial year.

Although the audit opinion has improved from disclaimer to qualified, there is still much space for improvement particularly on assets.

The findings on land and properties, depreciation as well as impairment of infrastructure were very key to the audit opinion.

The new service provider who is willing to spend enough time at GTM particularly during the year end was appointed to ensure that prior year issues are addressed.

The improvements done include:

- The impairment was done by firstly addressing the prior year issues
- Depreciation well calculated
- Assets take on date corrected
- Fair value cost on properties adjusted in line with recent valuation roll
- Adjusting the transfers in and out on properties
- Classification of properties accordingly
- Duplicated assets taken out of asset register
- The general ledger balanced to the asset register

The results of assets verification are reported to council with suggestions such as recommendations for disposal of scraps, duplications and further investigations for the missing assets.

All the required assets notes are placed on the Annual Financial Statements as asset register is balancing the general ledger

30.14 Financial Challenges

The challenges facing Greater Tzaneen Municipality are, inter alia, the following:

- Debt collection and Credit control
- The levying of property rates with emphasis on sub-divisions and consolidations
- Recovering of all Greater Tzaneen Municipality income with emphasis on land sales
- Manage procurement of GTM
- Management of Expenditure

KPA 6: MUNICIPAL TRANSFORMATION AND ORGANISATIONAL DEVELOPMENT

29. Introduction

 The aim of the institutional analysis is to ensure that municipal development strategies take existing institutional capacities into consideration and that institutional weaknesses are addressed.

31.1 Legislative and Policy Framework

- The MEC for Local Government in the Limpopo Province has by notice in the Provincial Gazette established the Greater Tzaneen Municipality. (Provincial Gazette No 28 of 1 October 2000). This area consists of the former Tzaneen Transitional Local Council, Letsitele / Gravelotte and Haenertsburg Rural Local Councils and a vast area under control of the former Northern District Council. Staff, equipment, assets and liabilities of the latter administrative units were transferred to the newly established Municipality. A new institutional framework was created and arrangements made accordingly based on the obligation of cooperative governance in terms of the Local Government Municipal Systems Act, 2000.
- Cognizance is continuously taken of the array of statutes that have an impact on human resources, administration, financial and related issues as well as various collective agreements, policies and practices.
- Council committed itself to providing the following free basic services to indigent people:
 - Water;
 - Sanitation;
 - Electricity; and
 - Waste Removal

31.2 Type of Municipality

The Greater Tzaneen Municipality is a Category B Municipality which operates on the Executive Committee System contemplated in section 2 (a) of the Northern Province: Determination of Types of Municipality Act, 2000 (Act no 4 of 2000).

31.3 Powers and Function

The Greater Tzaneen Municipality has the following powers and functions assigned to it in terms of section 84 (2) of the Local Government Municipal Structures Act, 1998 (Act No 117 of 1998):

	POWERS AND FUNCTIONS						
a)	The provision and maintenance of child care	p)	Control of public nuisances.				
	facilities.	q)	Control of undertakings that sell liquor				
b)	Development of local tourism.		to the public.				
c)	Municipal planning.	r)	Ensure the provision of facilities for the				
d)	Municipal public transport.		accommodation, care and burial of				
e)	Municipal public works relating to the		animals.				
	municipality's functions.	s)	Fencing and fences.				
f)	Administer trading regulations.	t)	Licensing of dogs.				
g)	Administer billboards and display of	u)	Licensing and control of undertakings				
	advertisements in public areas.		that sell food to the public.				
h)	Administer cemeteries, funeral parlours and	v)	Administer and maintenance of local				
	crematoria.		amenities.				
i)	Cleansing	w)	Development and maintenance of local				
j)	Administer pounds		sport facilities.				
k)	Development and maintenance of public	x)	Develop and administer markets.				
	places	y)	Development and maintenance of				
l)	Refuse removal, refuse dumps disposal.		municipal parks and recreation.				
m)	Administer street trading	z)	Regulate noise pollution				
n)	The imposition and collection of taxes and	aa)	Receipt and allocation of grants made				

surcharges on fees as related to the municipality's functions. o) Imposition and collection of other taxes, levies and duties as related to municipality's functions	to the municipality. bb)
---	-----------------------------

Table?: Powers and Functions

A municipality as provided for in section 11 of the Local Government Municipal Systems Act, 2000, exercises its legislative or executive authority by:

- Developing and adopting policies, plans strategies and programmes, including setting targets for delivery.
- Promoting and undertaking development.
- Establishing and maintaining an administration.
- Administering and regulating its internal affairs and the Local Government affairs of the community.
- Implementing applicable national and provincial legislation and its by-laws.
- Providing municipal services to the community, or appointing appropriate service providers in accordance with the criteria and processes set out in section 78 of the Systems Act.
- Monitoring and, where appropriate, regulating municipal services where those services are provided by service providers other than the municipality.
- Preparing, approving and implementing its budgets.
- Imposing and recovering rates, taxes, levies, duties, services fees and surcharges on fees, including setting and implementing tariffs, rates and taxes and debt collection policies.
- Monitoring the impact and effectiveness of any services, policies, programmes or plans.
- Establishing and implementing performance management systems.
- Promoting a safe and healthy environment.
- Passing by-laws and taking decisions on any of the above-mentioned matters.
- Doing anything else within its legislative and executive competence.

31.4 Approved organisational structure

Comprehensive Organisational Design investigation was last undertaken by external Service Provider in 2011 to ensure an Organisational Structure that is aligned to the powers and functions to be executed by the Greater Tzaneen Municipality.

Therefore, the overall approval of the Council Organisational Structure was approved by Council in 2011. But an ad hoc approval of Organisational Structure redesigns also took place from time to make provision for new organizational needs and to annually align the Organisational Structure to the revised IDP.

Whereas, during September 2013, the current Organizational Structure was send to all Departments for inputs on the review of Organisational Structure for 2014/15. The Department of Cooperative Governance, Human Settlement and Traditional Affairs (COGHSTA) were also invited to provide support and advice on the process and procedure to review the Organizational Structure within the Local Government sphere.

Subsequently, during the month of January 2014, consultation meetings were held with Management per Department to gather and discuss the inputs. The inputs gathered during consultation meetings were captured on the proposed Organisational Structure and further discussed during the combined Management meeting in February 2014, in order to finalize the Organisational Structure prior adoption by the Council.

In June Management has taken a decision to suspend the adoption of the Organizational Structure for 2014/15 and subsequence 2015/2016 financial year, pending solution to the current salaries disparities as submitted by labour unions. The aim is to first finalize evaluating outstanding jobs and

re-evaluate previously evaluated jobs in order to adopt the Organizational Structure using TASK Job Evaluation System as currently the Organizational Structure is on van der Merwe Job Evaluation System.

The organogram of the Municipality is currently under review and will be adopted by Council together with the IDP.

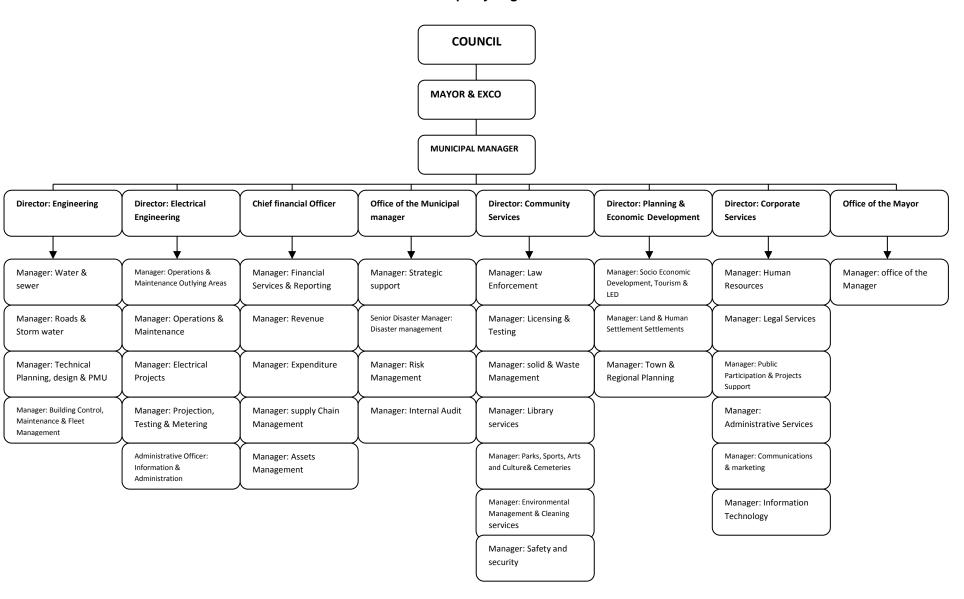
31.5 Organogram alignment to the Powers and Function

A department for the Office of the Mayor is now in place to enhance co-ordination of the political components.

The bulk expansion has been affected in the service delivery departments to correlate with the strategic priorities of the Municipality. Adequate provision was made for new service delivery entities, for example, for additional road maintenance teams for rural areas, expansion of water services and added electricity maintenance teams.

Service delivery at the four Thusong Centres has also been beefed-up as well as provision was made for a complete new Library at Nkowankowa, new Testing station at Lenyenye, a newly established Crime and Safety unit, new Law Enforcement unit, new Risk unit, etc. Attention is also directed to the many problems reported during the review process that can be directly attributed to the anomalies resulting from the TASK Job Evaluation grades published on 6 December 2007.

Greater Tzaneen Municipality Organisational structure



31.6 Employment Equity

The revised Employment Equity Plan (2014 – 2018) for Greater Tzaneen Municipality awaits approval by Council. The Plan was implemented with effect from the 01st April 2015 and, inter alia, deals with identified employment barriers as well as targets to achieve demographic representation.

During June 2006, the Employment Equity Plan and targets was revised and new targets were set for demographic, gender as well as disability representation for the period 2006 to 2011. The EE Plan has already been circulated for consultation, presented to Management. The outstanding phase is the presentation of this Plan to the Councillors for their consideration and approval for the period 2014 - 2018.

An Employment Equity Consultative Forum (EECF) was established and trained with the purpose of consulting on employment barriers and making recommendations on solutions to Council and to oversee the execution of the project. This Forum was reconstituted several times since inception due to the lapse of office of the democratic elected occupational level representatives for the designated and non designated groups. Newly appointed members of this forum have been trained based on their roles and responsibilities to the EECF by the Provincial Department of Labour

As on 15 March 2017, the Employment Equity representation was as follows:

	Ma	ale	Fe	Female		Γotals
	Race	Total	Race	Total	Total	%
Domographics	African	380	African	225	605	92.3
Demographics	Coloured	0	Coloured	1	1	0.2
	Indian	1	Indian	2	3	0.5
	White	21	White	25	46	7.0
Gender		402	249		651	100
Disability		15 (2	2.3%)			

Table: Employment Equity representation

31.7 Employment Equity Representation

- Attraction and appointment of designated groups has to be prioritized during the recruitment stage for equal representation in all occupational levels or categories.
- Employment Equity targets (2%) for disability as set by Cabinet was achieved by the council. The current status is 2.3% which constitute of 15 disabled employees.
- The Council is working on achieving the set target by cabinet of 50% for women on Senior Management Services.
- The Council current workforce comprises of 147 youthful officials which constitute 23% of the overall workforce.
- The Employment Equity Consultative Forum developed its own constitution for effective implementation of Employment Equity matters within the Council.

31.8 Employment equity challenges

- · Accessibility of offices for disabled personnel or citizens should be addressed
- Lack of management support with regard to addressing the barriers raised by the Employment Equity Consultative Forum on EE matters.
- Lack of allocated funds or budget for Employment Equity Programmes. For example, Casual day and International disability day celebration.
- Compliance to the Act has to be strengthened in order to avoid fines sanctioned by the Department of Labour.

31.9 Skills needs of the Municipality

The skills audit project is currently being captured with the assistance of COGHSTA Limpopo. The accurate result will be populated in the next quarter. The results will not change until the final report is summited with skills gaps and personal development plan to assist with skill development.

31.10 Skills needs within Municipality

The Report on the Skills Audit for Greater Tzaneen Municipality shows the following:

- 18% of the staff has no schooling (illiterate).
- 46% has below Gr 9 school level.
- 52% of all employees hold a NQF 4 (Gr 12 or equivalent) or higher qualifications.

The training needs ranges from the most basic training, such as:

- Functional literacy;
- Basic maintenance skills;
- Specialized functional training;
- Post graduate level training; and
- Details of the training needs for each individual are covered in the Annual Training Plan.

The following 15 high priority training needs as per the skills audit results were identified:

- Advanced computer MS Word, Power Point, Excel
- Interpersonal Skills
- Electrical
- In-service staff supervision
- Promis
- Management Skills
- Supervisory Management Skills
- Project Management
- Communication Skills
- Artisan
- Water Quality Management Supervisory and Management
- Garden maintenance
- Welding
- Trade Test
- Driver

31.11 Comprehensive Skills Audit

No Skills Audit conducted since 2011 to date ,the tender to appoint a Service Provider was advertised and closed, the budgeted amount for Skills Audit was R200 000.00, however all the bidders quoted above threshold. The deadline to have concluded the Skills Audit Project was 31 December 2013. A deviation to deviate the normal Supply Chain Procurement Processes was disapproved.

31.12 Institutional Capacity (Vacancy rate)

DEPARTMENT	POSITIONS APPROVED	POSITIONS FILLED	POSITIONS VACANT	VACANCY RATE
Office of the Mayor	11	4	7	63.6%
Office of Municipal Manager	26	12	14	53.8%
Planning and Economic Development	33	20	13	39.3%
Office of Chief Financial Officer	77	46	31	40.2%
Corporate Services	72	52	20	27.7%
Engineering Services	601	153	448	74.5%
Community Services	436	259	177	40.5%
Electrical Engineering	186	102	84	45.1%
TOTAL	1442	648	794	55%

Table: Institutional Capacity

32. Administration and Record Management Service

32.1.1Function

 To render committee services to the Council and its committees by providing meeting support services, compilation of agendas and minute-taking, also to render office auxiliary services such as safe-keeping of information, archiving-, messenger-, typing-, and switchboard services.

32.1.2 Committee Management

a) Challenges

- Lack of buy-in of Management on the use of the Electronic Committee/Records Management System (Collaborator).
- Management unable to track progress on the workflow of Council Items and daily incoming correspondence due to lack of knowledge on the use of the system.
- Printing of bulk agendas of Council and other committees results in wastage of paper and time consuming, official claims on overtime and complaints from Councillors on the late delivery of agendas.

b) Strategies

- Management to develop an interest on the use of the electronic system and all receive training/retraining on the use of the system.
- Provision be made for the purchase of laptops for all councillors to receive notices, agendas and
 minutes of Council and committees on line that will result in a saving on printing and overtime in
 the long run.

• Arrangement of basic computer training for all councillors to use the laptops.

32.1.3 Switchboard Services

a) Challenges

* The telecommunication system is outdated and no longer user friendly to clients.

b) Strategies

- Revamp the whole telecommunication system and extend to the Call Centre system.
- All frontline officers to be trained on the telephone etiquette to improve on the handling of telephone customers.
- Extend the switchboard office to accommodate better the physically impaired switchboard operator.

32.1.4 Records Management

a) Challenges

- The inevitable land developments in the area of Tzaneen results in the increase of stand files to be opened and more information to be safely kept at records.
- Records not effectively managed due to the lack of sufficient office space.

b) Strategies

Develop a plan for the establishment of a new Records office that will accommodate extra filing cabinets, archive room and extra space for personnel

10. INFORMATION TECHNOLOGY

10.1 Background

- **10.1.1** In the 2010/2011 Financial year Council acquired a Unix server that hosts the following systems:
 - **10.1.1.1 ProMIS** Financial system used by the Finance department for revenue, budget, expenditure, and etc.
 - **10.1.1.2 Payday** Payroll system used by HR and Salaries Units.
- 10.1.2 In the 2011/12 financial year the Council acquired IT Infrastructure through a tender process from EOH. The following equipment were supplied during the implementation of IT Infrastructure:
 - 10.1.2.1 1x Rack, 3x Servers and 1x Storage;
 - 10.1.2.2 1x Firewall, 1x Proxy, 7x Switches, and 2x Routers;
 - 10.1.2.3 150x Desktop computers;
- **10.1.3** The Rural Broadband project which is currently covering all the satellite offices including Thusong Centres was also implemented parallel with the IT infrastructure.
- **10.1.4** In the 2013/14 financial year Council approved the Paperless Council Meeting Initiative which was implemented in the 4th quarter of the 2014/15 financial.

- 10.1.5 The Mimecast unified email management system was acquired due to challenges with receiving and sending emails to external stockholders following power outages between February and May 2015 and insufficient server storage.
- **10.1.6** The IT infrastructure, Unix Server and the Broadband equipment were covered by warranties which have now lapsed or expired.

10.2 Challenges

- 10.2.1 Adherence and Conformance to Council approved ICT Policies;
- 10.2.2 Adopting of the Municipal Corporate Governance of Information and Communication Technology Policy (MCGICTP);
- 10.2.3 Support of the IT Steering Committee;
- 10.2.4 Implementation of the Disaster Recovery Plan;
- **10.2.5** Support of the Information Technology Division within the Municipality resulting in ICT services outages which affect service delivery;
- **10.2.6** Obsolete ICT Infrastructure including and not limited to servers and storage facilities;
- 10.2.7 Licensing of Council used software affected by budget allocation.
- 10.2.8 First Line Support and maintenance conducted by external service providers on critical systems without involvement of IT Division.
- 10.2.9 Monitoring of activities performed by the service providers on systems that are not managed by IT Division.
- 10.2.10 Training of IT Staff to manage and administer technologies used in the Municipality.

10.3 Risks

Risks that can affect the smooth running of IT Services in the Municipality are and not limited to:

- 10.3.1 Adoption, Approval, Adherence and Conformance to: ICT policies, prescribed guidelines, best practices and other related legislations governing ICT operations in the Municipality;
- 10.3.2 **Old IT Hardware (Obsolete)**: Delays in hardware upgrades will leave the Municipality with hardware infrastructure that is more likely to fail, resulting in data loss or downtime which is the current state.
- 10.3.3 Unlicensed Software and Cybersecurity Threats: There is a close and consistent correlation between the use of unlicensed software and malware as well as security threats, which may expose the entire IT Infrastructure Network to exploitation.
- 10.3.4 **Untrained IT Officials:** Make mistakes, resulting in high costs and loss of revenue. More time (and therefore money) and effort is spent when employees aren't fully or properly trained to perform their tasks or to fulfil their responsibilities and therefore takes them longer to do the work.
- 10.3.5 **Third-party Service Providers:** The third-parties service providers typically use remote access tools to connect to the Municipality's network, but don't always follow security best practices and policies approved by the Council. They usually use the same default password to remotely connect to all of their clients. If a hacker guesses that password, he immediately has a foothold into all the systems connected to the IT Infrastructure Network.
- 10.3.6 **Careless or Uninformed Employees**: employees who are not trained in security best practices and have weak passwords, visit unauthorized websites and/or click

on links in suspicious emails or open email attachments pose an enormous security threat to the Municipality's systems and data.

10.4 Proposed Solutions

- 10.4.1 The Municipality should Adopt, Approve, Adhere and Conform to ICT policies, prescribed guidelines, best practices and other related legislations governing ICT operations in the Municipality;
- 10.4.2 That the annual capital budget allocation be made available to cover replacement of ICT equipment, maintenance and support warranties where necessary;
- 10.4.3 Annual Capital budget allocation to be used to procure desktop, laptops, servers and other related needs to avoid the current situation where the municipality can't make provision of trade tools to its employees;
- 10.4.4 That laptops, desktops, tablets and printers be leased to avoid insurance costs, maintenance and support costs and timeous delivery or replacement of damaged or equipment to be repaired or maintained;
- 10.4.5 That maintenance and management of ICT infrastructure requires expertise and skills, hence investment on capacitating IT Officials is eminent taking into cognizance the rapid changes in technology that is used by the Municipality to avoid using Third-party IT Service providers.
- 10.4.6 Furthermore, that IT equipment refresh be considered every five years to ensure that the IT operations and services do not affect service delivery

SWOT ANALYSIS

STRENGTHS

- 1. Effective Employee Assistance Program.
- 2. Functional Audit committee.
- 3. Ability to manage Institutional Risks.
- 4. Increased electrical capacity.
- 5. Rural libraries.
- 6. Competent Staff.
- 7. Effective organizational performance management systems to improve monitoring and evaluation.
- 8. Waste management.
- 9. Library partnership with UNISA.
- 10. Spatial development framework.
- 11. Housing chapter.
- 12. LED strategy.
- 13. Electricity capacity.
- 14. Established development agency (GTEDA).
- 15. Available industrial sites-GTM owned
- 16. Investment Incentive Strategy.
- 17. co-operating relationship with organised agriculture like Agri Letaba

WEAKNESSES

- Lack of Business Continuity
 Plan/Continuous maintenance of IT
 Infrastructure & Poor ICT infrastructure
- 2. Lack of consequence management.
- 3. Non-review of the Organisational structure.
- 4. Non-adherence/implementation of Batho Pele principles.
- 5. Non adherence to IDP/PMS/Budget processes and frameworks.
- 6. Non-compliance to Training requirements.
- 7. Non-implementation of Succession Plan.
- 8. Inadequate Public participation processes/Community Feedback.
- 9. Ineffective use of communication channels and systems available.
- 10. Low Collection to fund key programmes.
- 11. Poor monitoring of overtime.
- 12. Lack of implementation of some policies and procedures, e.g. Supply Chain Management procedures which leads to Unauthorised, Irregular and Fruitless expenditure.
- 13. Poor Fleet management systems.
- 14. Poor Contract Management.
- 15. Poor Information management
- 16. Electricity loss
- 17. Ageing infrastructure.
- 18. Lack of integrated infrastructure master plan.
- 19. Poor securing and mending of infrastructure against vandalism.
- 20. Waste management in rural areas
- 21. Cemeteries management at rural areas.
- 22. Environmental health at rural areas.
- 23. Traffic policing at urban and rural areas.
- 24. Unreliable internet and network.
- 25. Absence of communication network for field teams and satellite offices.
- 26. No return on investments for Mayoral bursary.
- 27. Declining record management system
- 28. Inability of GTEDA to facilitate sustainable economic activities with industrial sectors
- 29. Non-integrated ICT systems

OPPORTUNITIES

- 1. Support of sector departments.
- 2. Sound and effective partnership with Traditional Authorities.
- Capacitating employees and Councillors on issues of governance through relevant stakeholders.
- 4. Availability of skilled labour market.
- Availability of funders for infrastructure .e.g. DBSA.
- 6. Public Private Partnerships.
- 7. Existing infrastructure at Tivumbeni.
- 8. Available industrial sites/parks-LEDA
- 9. Agriculture.
- 10. Raising of Tzaneen dam wall.
- 11. Construction of N'wamitwa dam.
- 12. Agripark.
- 13. Availability of skilled labour market.
- 14. Attractive tourism environment.

THREATS

- Possible exposure to cybercrime due to inadequate security measures on ICT infrastructure.
- 2. Non-compliance to Health & Safety regulations (exposure to penalties & fines).
- 3. Service Delivery protests.
- 4. Non-implementation of projects by Sector departments.
- 5. Drought.
- 6. Theft of Infrastructure.
- 7. Pollution of underground water sources.
- 8. Settlement in flood line.
- 9. Non availability of portable water supply.
- 10. Global warming.
- 11. Lack of sanitation in rural areas.
- 12. HIV/ AIDS.
- 13. Electricity loss.
- 14. Inadequate supply of bulk water.
- 15. State land under control of Traditional leadership.

32. Institutional SWOT Analysis

COMMUNITY NEEDS ANALYSIS AND PRIORITIES FOR 2017/2018 REVIEW

KEY PERFORMANCE AREA 1: SPATIAL RATIONALE

1.1 DERMACATION OS SITES

Responsible Dept./Organ of state/State owned Enterprise

Provincial Department of Cooperative Governance, Human Settlements and Traditional Affairs/MDM and GTM

Ward no	Location	Needs
01	Ga-Patamedi and Senopelwa	Finalize sites demarcation process
02	Mawa Block 8, 9 & 12	Demarcation of sites
04	Rikhotso, Xihoko, Mookgo block 6 and 7	Demarcation of new sites
05	Nkambako, Malubane and Mugwazeni	Demarcation of sites
06	Runnymede and residential and business sites	Demarcation of sites
09	Sebabane	Demarcation of sites
13	Mbekwani	Demarcation of sites
16	Khujwana	Demarcation of sites
22	Mshenguville	Demarcation of sites
23	Mariveni C	Demarcation of sites
24	Zangoma, Sasekani Mohlaba and Petanenge	Formalization of sites
25	Mafarana, sites for residential and cattle camps	Demarcation of sites

	Letsitele/Mafarana/Harmony junction	
26	Rhulani	Demarcation of sites
27	Khayalami extension, Sonkwane ext, Shiluvane West, Ghana, Matshelaphata	Demarcation of sites
28	Gavaza and Burgersdorp new settlement	Demarcation of sites
31		Demarcation of sites
34	Topanama	Demarcation of sites

KEY PERFORMANCE AREA 2: BASIC SERVICES AND INFRASTRUCTURE DEVELOPMENT

2.1 WATER

2.1.1 AREAS WITH NO WATER

Ward	Location
01	Moloko village, Patamedi village, Senakwe (Mokwakwaila side), Maunatlala, Senopelwa zone 2 and extension, Mantswa and Pelana extensions
02	Mawa Block 8, Mawa 12 and Mokhwati, Legwareng
03	Ga-Wally and Radoo
04	Xihoko, Rikhotso (Ga-Maake new ext), Mookgo 6, Mookgo 7
05	Musiphane, Mackery and Akanani and Mugwazeni
06	Joppie and Mavele
07	Mohlakong and Botludi,Mothomeng, Madumane,Matarapane, Seopeng and Morutji
08	Relela, Sethone, Semarela, Mphatasediba, Ramphelo and Setheeng
09	Sebabane, Thako, Mopye, Kgwekgwe, Masebutse, Moleketla and Khekhwenya
10	Marirone, Kubjana and Motupa

4.4	Thapane, Bokhuta, Fobeni, Leokwe, Lerejeni and Mapitlula
11	mapane, boknota, robeni, Leokwe, Lerejeni and Mapitidia
12	Khubu, Nwajaheni, Rwanda, Lwandlamuni, Malovisi, Shongani and Mchengeye
13	Mandlakazi, Mbhekwani, Tarentaal farm and Mieliekloof farm
14	Politsi Citrus and Maribethema
16	Lephepane and Khujwana
17	Mokgoloboto
18	Khujwana
19	Section A & B
22	Mafarana, Mshenguville and Khopo
23	Tshamahansi
24	Mohlaba, Petanenge and Sasekani
25	Sedan, Bonn, Ntsako, Mafarana, Mulati/ Berlin
26	Nsolani, Nyanyukani, Rhulani, Hovheni and Bordeaux, Julesburg, Hweetse, Masoma
27	Serututung, Malekeke, Part of Shiluvana/Ezekhaya, Mineview, Khayalami and Shoromone
28	Burgersdorp and Gabaza, New Phepene, Pharare, Sethabaneng
29	Burgersdorp, Pulaneng, Mothadarreng, Sunnyside and Myakayaka and Matshelapata
30	Tickyline (Ramalema), Tickyline (New Rita), Marumofase and Nabane
31	Extension 3, 4, 5, Kuwait 1 and 2 (Household meter connection)
32	Mhlava Cross, Moime, Wisani and Shikwambana, Mokomotsi
33	Serare, Dipatjeng, Ga – Matlala, Mamogola, Mogabe, Tsidinko, Mmasetlate, Ga-Ramoraga, Mmaphala, Rakoma and Mothopong
34	Rasebalane, Lephepane, Khopo, Topanama and Thabine

NB: The rest of the villages in wards have access to water but there is still a need to address challenges such as the following:

Boreholes

- ✓ Repair of boreholes
- ✓ Electrification of boreholes
- ✓ Change of diesel pumps to electricity
- ✓ Appointment of boreholes machines operators
- ✓ Provision of extra boreholes
- ✓ Need for transformers
- ✓ Provision of jojo tanks
- √ Water tankers
- ✓ Pressure pump & submersible punps

Reservoirs

✓ Upgrade reservoirs

Water reticulation

- ✓ Senopelwa, Mantswa, Pelana and Senakwe extension along the main line
- ✓ Moleketla , Kgwekgwe and Thako

Water purification Plant in Mariveni (furrows) Household taps (Ward 13)

Stand pipes (Ward 33)

Water authority status

Package Plant

- Between Mopye & Setoni
- Between Kgwekgwe & Thako

Water pipeline

- ✓ Extension of pipelines to new settlements
- Provision of bulk water supply
- ✓ Provision of household connections
- ✓ Provision of street pipes/taps
- ✓ Deal with illegal connections

Water schemes

- ✓ All water schemes to be upgraded
- √ Thapane water scheme
- ✓ Pyapyamela and Runnymede
- ✓ Tours & Thabina

Cattle dam

- ✓ Mookgo Block 6 & 7,
- ✓ Block 9 & 12
- ✓ Nyagelani
- ✓ Ward 25

Dams

- ✓ Miragoma river
- ✓ Madibogong
- ✓ Nyagelani

SANITATION

- ❖ Sewege connection Kuwait 1 & 2 and Lenyenye Ext 3 & 4.
- Sewege connections Nkowakowa A (Old 4 roomed houses)
- Sewerage or drainage in ward 34
- Maintenance of sewerage and drainage for sceptic tanks in Haenertzburg
- ❖ Toilets in graveyards Senopelwa, Pelana, Sonkwane
- VIP toilets for the disabled in Ward 5
- ❖ Toilets for ward 27, Moime, Mohlaba Cross
- Sewerage and drainage of sceptic tank at Haenertzburg

2.2 ROADS

2.2.1 DISTRICT AND LOCAL ROADS

2.2.1.1 PRIORITIZED LINK ROADS

No	Cluster	Road number	Description	Length Km
1	Runnymede	D 3249	Risaba – Musiphana	8
2	Lesedi	D3873	Lephephane – Vumeni	7
3	Bulamahlo	D3876	Tickyline - Lenyenye via Marumofase	6.3
4	Runnymede		Xihoko - Block 5 - Block 6 - Block 7 - Thapane	
5	Runnymede	D3247/D3246	Mamitwa-Babanana-Joppie-Xihoko	16.1
6	Relela		Motupa - Marirone - Mapitlula - Thapane	
7	Lesedi	D3762	Lenyenye - Moime - Khujwana	6.1

2.2.1.2 LIST OF ROADS

No	Cluster	Road number	Description	Length Km
1	Bulamahlo	D 3779/3890	Tickyline-Dr CN Phatudi -Via new Phephepne-Nsolani – Mogapeng	13.2
2	Relela	D 3237	Madumane - Morapalala	6.33
3	Runnymede	D3248	Mamitwa – Mandlakazi road	10,8
4	Relela	D3198	Pelana-Lapaside via Mabjepelong and Mookgo bock 6 villages (Miragoma road)	40.12
5	Runnymede	D3256/D3186	Rikhotso via Xihoko to Mookgo Block 6 and 7 road	
6	Lesedi		Ramalema - Bahlabine Brickyard	
7	Bulamahlo	D3775	Mhangweni – Mafarana	4.4
8	Relela		Relela Bus stop - Setheeng - Semarela road	
9	Runnymede	D3187	Lekwareng-Mawa	6

10	Bulamahlo	D3766/3767	Sedan	6.3
11	Relela	D3215	Morapalala-Moogo 6	7
12	Lesedi		Risiva Bus stop - Dr Nhlangwana road	
13	Bulamahlo	D3876	Tickyline to Lenyenye via Marumofase - Nabane	6.3
14	Relela	D3199	Block 6 - Matshwi/Senakwe	12.7
15	Runnymede	D3253	Xihoko-Xirulurulu	3
16	Lesedi		Mariveni chicken farm - Shipungu - Uhuru - Zanghoma	
17	Bulamahlo		R36 Pulaneng - Mutatareng - Myakayaka- Serututung via Makhubidung - Shoromong	9
18	Relela	D1350	Thapane	10.6
19	Runnymede	D3191/D3150	Runnymede - Pjapjamela - Madumane	
20	Lesedi		Letaba Cross - Chakaza bar launch	1
21	Bulamahlo	D3772	Rhulani (Julesburg) -Bordeaux	5.8
22	Runnymede		Khesethwane - Mokwakwaila	40
23	Runnymede		Rikhotso - Mookgo - Mawa block 8 (old Kamela road)	
24	Lesedi		Nkomanini road	
25	Bulamahlo		Makhubidung -Shiluvana Library - Shiluvana Hospital	
26	Relela		Relela bus stop -Lerejene main road-Ramoshaba - Mailula - Bus stop- Mabje a Kgoro state of arts- Flying birds - Shubrey shop-Ngobeni - Mampeule	
27	Runnymede	D3252	Goshele - Nyagelane	8.7
28	Lesedi		Mogabe / Tsidinko road	
29	Bulamahlo	D3894	Mokgapeng-Solani	4.4
30	Relela		Mopye to Sethone road	
31	Runnymede	D3202	Ramachinyadi-Mokgwathi	12.5
32	Lesedi		Lephephane bridge - Mangena cattle dipping (Sand seal road)	
33	Bulamahlo		Serare road	
34	Relela		Mokhwathi to Lekgwareng road	
35	Runnymede	D3201	Wale - Ramotshinyadi	4
36	Lesedi	D3984	D3766-Mariveni	2
37	Bulamahlo	D3897	Julesberg-Agric (Mashiloane via Hweetse to Rhulani	6.3

38	Relela		Mawa Block 9 -Taulong -Mokgwathi	
39	Runnymede	D3200	Hlohlokwe-Mawa 8	9.8
40	Lesedi	D4139	Ramodike dam-Maake	6
41	Bulamahlo	D3891	New-Phepeng-D3770	2
42	Relela		Ramalepe Resturant -Bennett Malatji-Semarela High School-Makhudu tuck shop -Play ground-Joho tanks -ZCC church-Mongone wa Paane -Morontololo Mahash- Matikase- Mapiti Malatjie- Moyophokene-Mashala- Ramalepe resturant- Seepe tarven -Malapane -Setheene	
43	Runnymede		Khubu to Rwanda	
44	Relela		Mawa bock 8 to Ga - Patamedi	
45	Runnymede		Rikhotso -Xihoko -Mookgo Block 6 and 7 road	
47	Relela	D1402	Politsi road	2
48	Runnymede		Mawa Block 9 to Buqa	
49	Relela		Mopye-Sethone road	
50	Runnymede		Makhefora road	
51	Relela		Thako -Sefolwe road	
52	Runnymede		Mawa Bock 12 –Mookgo	
53	Relela		Mabake -Sebabane road	
54	Relela		Sefoto-Kelekeshe road	
55	Relela		Bophesese road	
56	Relela		Sebeka road	
57	Relela		Jokong road-Khekhwenya to Masebutse	
58	Relela		Plant -Mpathasediba -Molelene-Madiba-Selepe- Crech – Letsie	
59	Relela		Morapalala-Buqa	
60	Relela		Matipane main street	
61	Lesedi		Mokgoloboto main raod	
62	Bulamahlo		Zwane junction to Hweetse	
63	Bulamahlo		Julesburg Health Centre, Kom Kyk to R36	
64	Lesedi		Shikwambana to Wisani	
65	Lesedi		Lenyenye to Moime	

66	Bulamahlo	Internal streets at Extension 3/4/5 and Kuwait 1 and 2	
67	Relela	Pilusa to Mopye cemetery	
68	Relela	Makapane to Makhubje crech	
69	Relela	Rabothatha-Khoza-Kgwekgwe	
70	Relela	Fourways-Mokgomola-Kgwekgwe	
71	Relela	Thabo Spaza-Mokgomola-Kgwekgwe	
72	Lesedi	Lenyenye Etx 3 & 4 and Kuwait 1 & 2	
73	Relela	Morapalala- Mabjepeleong,-Mapitlula-Moloko-Patamedi to Block 6	
74	Lesedi	Pheying in Lephepane to Letsitle Valley	
75	Lesedi	Mmatap Café to Leseka Primary school	
76	Bulamahlo	Tickyline glass work	
77	Runnymede	Mokgwathi to Dzumeri	
78	Relela	Mabapa-Rametse-Maseding	
79	Relela	Makhubidu-Jokong	
80	Relela	Lelope-Moshakgathengpeng	
81	Relela	Selokela-Tipeng-Modise-Mmileng	
82	Relela	Khethapoye Primary school-Selowa	
83	Relela	Khethapoye Bus stop-Mphirilele-Ramatapa-Lekota- Mosa	
84	Relela	Masenamela-Sefolwe	
85	Relela	Makete-Headman Kgatle	
86	Relela	Maphosho-Makole	
87	Relela	Sehlwana-Raolane-Maluleke	
88	Relela	Netshikudini-Ramahlo-Bababalela-Rametse	
89	Relela	Motsai-Mohale sefoto	

2.2.2 LOCAL ROADS TO SCHOOLS

No	Ward No	Name of School	No	Ward No	Name of School
1	17	Sebone Primary School	60	33	Modupi school
2	11	Maloti High School	61	22	Malabusane school
3	34	Thabeni Primary School	62	22	Shibodze shool
4	20	Banana School	63	24	Mohlaba school
5	20	Magoza School	64	24	Tingetsi school
6	20	Mavumbha School	65	24	Mapulane school
7	34	Serurubele High School	66	24	Nwahungani school
8	34	Lephephane Primary School	67	27	Khataza school
9	34	Maje primary School	68	27	Mokwane school
10	34	Mogape Primary school	69	27	Shiluvane school
11	29	Mabushe High School	70	30	Marumofase school
12	29	Semana High School	71	30	Nabane school
13	01	Mothabane School	72	26	Allegraine School
14	01	Malilopa School	73	26	Bordeaux School
15	01	Morwasehla School	74	09	Kgwekgwe H School
16	07	Majeke School	75	13	Favasi School
17	07	Modipe School	76	26	Mamosala School
18	07	Bothudi Primary School	77	26	Phyuphyani School
19	08	Sethone Primary School	78	26	Bordeaux School
20	08	Semarela High School	79	25	Jacob Magamana High School
21	08	Mabjeakgoro school	80	25	Professor High School
22	09	Mopje High School	81	25	Mbangwa Primary School
23	03	Mmakobo School	82	25	Nyantshiri Primary School
24	03	Mbogotwane School	83	25	Jack Mashaba High School
25	03	Maphoto School	84	25	Mlunghisi High School
26	03	Mdingazi Secondary School	85	25	Scotch Mabhoko SS School
27	03	Mhlavazi School	86	28	Phephene School
28	04	Ngwamgololo School	87	28	Mulati School

29	04	Mmamuding School		88	28	Timangeni Primary School
30	04	Mpapalati school	_	89	10	Pholoahlaba School
31	04	Gwambeni school	-	90	23	Tito Mboweni School
32	09	Tlhapedi Primary School	-	91	23	Mariveni School
33	05	Malubane Primary School	1	92	33	Bessie Maake H School
34	05	Akanani School	-	93	33	Thabina School
			_			
35	05	Nkambako School		94	30	Mabushe High School
36	06	Runnymede School		96	30	Mmapai Primary School
37	06	Mavele School		97	30	Marumofase Full Service School
38	06	Masekwana School		98	30	Nelson Ramodike High School
39	10	Pholoahlaba	1	99	30	Montsheng Primary School
40	11	Ngwana Masedi School	-	100	08	Mmatokane Secondary School
41	11	Mahoti School	-	101	08	Mabjeakgoro school of Arts
42	11	Boke School	-	102	05	Mugwazeni Secondary School
43	23	Shipungu School	-	103	16	Shikathi Primary School
	00	1		104	11	Thapane Primary School
44	03	Makobo School			l ''	mapane Filmary School
45	13	Makobo School Mpenyisi Primary School	_	105	29	Tinghwazi Primary School
45	13	Mpenyisi Primary School		105	29	Tinghwazi Primary School
45 46	13	Mpenyisi Primary School Khesethwane School	-	105	29 19	Tinghwazi Primary School St George school
45 46 47	13 02 09	Mpenyisi Primary School Khesethwane School Sefolwe P school		105 106 107	29 19	Tinghwazi Primary School St George school Paving to all schools
45 46 47 48	13 02 09 09	Mpenyisi Primary School Khesethwane School Sefolwe P school Kelekeshe School		105 106 107 108	29 19 1	Tinghwazi Primary School St George school Paving to all schools Mohale Primary school
45 46 47 48 49	13 02 09 09	Mpenyisi Primary School Khesethwane School Sefolwe P school Kelekeshe School Thako school		105 106 107 108	29 19 1 2	Tinghwazi Primary School St George school Paving to all schools Mohale Primary school Masefora Primary School
45 46 47 48 49 50	13 02 09 09 09	Mpenyisi Primary School Khesethwane School Sefolwe P school Kelekeshe School Thako school Mokudupi school		105 106 107 108 109	29 19 1 2 2	Tinghwazi Primary School St George school Paving to all schools Mohale Primary school Masefora Primary School Mokgwathi Primary School
45 46 47 48 49 50 51	13 02 09 09 09 10	Mpenyisi Primary School Khesethwane School Sefolwe P school Kelekeshe School Thako school Mokudupi school Sara school		105 106 107 108 109 110	29 19 1 2 2 2	Tinghwazi Primary School St George school Paving to all schools Mohale Primary school Masefora Primary School Mokgwathi Primary School Mawa Primary School
45 46 47 48 49 50 51 52	13 02 09 09 09 10 11	Mpenyisi Primary School Khesethwane School Sefolwe P school Kelekeshe School Thako school Mokudupi school Sara school Railela school		105 106 107 108 109 110 111	29 19 1 2 2 2 2	Tinghwazi Primary School St George school Paving to all schools Mohale Primary school Masefora Primary School Mokgwathi Primary School Mawa Primary School Vallmbrosa Primary School
45 46 47 48 49 50 51 52 53	13 02 09 09 09 10 11 11	Mpenyisi Primary School Khesethwane School Sefolwe P school Kelekeshe School Thako school Mokudupi school Sara school Railela school Lwandlamuni school		105 106 107 108 109 110 111 112	29 19 1 2 2 2 2 2	Tinghwazi Primary School St George school Paving to all schools Mohale Primary school Masefora Primary School Mokgwathi Primary School Mawa Primary School Vallmbrosa Primary School Lekgwareng Primary School
45 46 47 48 49 50 51 52 53 54	13 02 09 09 09 10 11 11 12	Mpenyisi Primary School Khesethwane School Sefolwe P school Kelekeshe School Thako school Mokudupi school Sara school Railela school Lwandlamuni school Shongani school		105 106 107 108 109 110 111 112 113	29 19 1 2 2 2 2 2 2	Tinghwazi Primary School St George school Paving to all schools Mohale Primary school Masefora Primary School Mokgwathi Primary School Mawa Primary School Vallmbrosa Primary School Lekgwareng Primary School Mayarapane High School
45 46 47 48 49 50 51 52 53 54	13 02 09 09 09 10 11 11 12 12	Mpenyisi Primary School Khesethwane School Sefolwe P school Kelekeshe School Thako school Mokudupi school Sara school Railela school Lwandlamuni school Shongani school Hlengeti school		105 106 107 108 109 110 111 112 113 114	29 19 1 2 2 2 2 2 2 2	Tinghwazi Primary School St George school Paving to all schools Mohale Primary school Masefora Primary School Mokgwathi Primary School Mawa Primary School Vallmbrosa Primary School Lekgwareng Primary School Mayarapane High School Hesethwane High School
45 46 47 48 49 50 51 52 53 54 55 56	13 02 09 09 09 10 11 11 12 12 12	Mpenyisi Primary School Khesethwane School Sefolwe P school Kelekeshe School Thako school Mokudupi school Sara school Railela school Lwandlamuni school Shongani school Hlengeti school Matimu school		105 106 107 108 109 110 111 112 113 114 115	29 19 1 2 2 2 2 2 2 2	Tinghwazi Primary School St George school Paving to all schools Mohale Primary school Masefora Primary School Mokgwathi Primary School Mawa Primary School Vallmbrosa Primary School Lekgwareng Primary School Mayarapane High School Hesethwane High School

59	16	Leseka Primary school		119	
			-		

2.2.3 LOCAL ROADS TO CLINICS

No	Ward	Name of Clinic/Health	No	Ward	Name of Clinic/Health Centre
	No	Centre		No	
1	20	Dan village Clinic	9	13	Mbhekwane Clinic
2	32	Maake Clinic	10	34	Lesedi Clinic
3	28	Burgersdorp Clinic	11	34	Mogoboya Clinic
4	01	Morapalala Clinic	12	23	Mariveni Clinic
5	03	Mmadumane Clinic	13	32	Moime
6	03	Relela Clinic	14	28	Charlote clinic (Burgersdorp)
7	10	Motupa Clinic	15	22	Jamela clinic (Mafarana)
8	13	Mphenyisi Clinic	16	28	Carlota Clinic

2.2.4 LOCAL ROADS TO GRAVEYARDS

No	Ward No	Name of Graveyard/Village	No	Ward No	Name of Graveyard/Village
1	27	Matengteng graveyard	27	06	Runnymede
2	34	Khujwana	28	06	Mavele
3	32	Moime graveyard	29	06	Pjapjamela
4	02	Mookgo Block 12	30	12	Rwanda
5	02	Mokgwathi graveyard	31	12	Mamitwa
6	01	Senopelwa	32	27	Makhubedung
7	01	Matipane	33	27	Mpotle graveyard
8	01	Senakwe	34	27	Mogapene
9	07	Morotjie	35	27	Hezekhaya graveyard
10	07	Mothomeng	36	26	Rhulani
11	07	Bothudi	37	26	Hovheni

12	11	Foveni	38	09	Jokong
12	' '	Foverii	30	09	Jokong
13	11	Mapitula	39	09	Setoni
14	11	Bokhuta	40	26	Masoma bus stop to graveyard
15	10	Kobjana	41	26	Masoma graveyard
16	10	Marirone	42	26	Nsolani
17	08	Semarela	43	26	Hweetse
18	08	Relela	44	25	Sedan, Ntsako, Mafarana, Mulati and Berlyn,Bonn
19	09	Mopje	45	28	Gavaza
20	09	Thako	46	28	New Phepene
21	09	Sefolwe	47	33	Ga-Matlala
22	03	Wally	48	30	Ramalema
23	03	Radoo	49	30	New Rita
24	04	Xihoko	50	30	Nabane
25	05	Mackery	51	09	Kgwekgwe
26	05	Maweni	52	11	Thapane
27	05	Nkambako	53	11	Babanana
28	06	Runnymede	54	11	Lwandlamuni
			55	19	Exit road from Nkowakowa graveyard

2.2.5 MAIN ROADS USED BY TAXIS AND BUSES

No	Ward No	Road	No	0	Ward No	Road
1	10	Motupa Mareroni	9		24	Petanenge
2	04	Merekoma	10	0	07	Mothomeng
3	05	Mackery to Malubane	11	1	05	Relela bus stop to Leretjeni
4	27	Mogapeng	12	2	12	Khubu to Iwandlamuni
5	06	Mavele	13	3	12	Babanana to Musiphani

	6	06	Jopie	14	12	Mamitwa to Deerpark
•	7	06	Runnymede	15	12	Mamitwa to Nyakelani
	8	26	Shilubane	16	1	Pelana and Mantswa

2.2.6 LOW LEVEL BRIDGES

No	Ward no	Location		No	Ward no	Location
1	01	Between Senopelwa and Mponeng, between Senopelwa and Mantswa, between Pelana and Senakwe and between Patamedi and Mawa Khehlakone river (Morapalala)		14	18	Dan, Lusaka, Nkomanini and Khujwana
2	02	Mawa block 12 , Legwareng and Mokhwati Block 11 and 9 cemetery roads	15 20 Dan (near Paypoint)		Dan (near Paypoint)	
3	03	Ga-Wally Radoo visiting point	16 22 Khopo 17 23 Mariyeni B (Manocha street		Khopo	
4	04	Rikhotso, Mookgo block 7 and Xihoko		17	23	Mariveni B (Manocha street)
5	05	Maweni to Akanani, Akanani to Mugwazeni and Musiphane East to Hetiseka		18	24	Majomela section, Thokwe, Risenga section, Sasekani, Zanghoma and Muhlava
6	08	Relela, Semarela, Sethong, Mphata Sediba and Ramphelo		19	25	Sedan, Bonn, Ntsako and Mulati/Berlin
7	09	Moleketla, Thako, and Jokong, Khetoni, Sebabane and Mopye		20	26	Masoma cemetery road
8	10	Marirone, Khubyana and Motupa	16 22 Khopo 17 23 Mariveni B (Manocha streeth 18 24 Majomela section, Thokwe section, Sasekani, Zangho Muhlava 19 25 Sedan, Bonn, Ntsako and Mulati/Berlin 20 26 Masoma cemetery road 21 27 Next to Bokgakga High Sc Sonkwane 22 28 New Phepheni/Madawa ar Pharare Sethabaneng Mokgapeng clinic		Next to Bokgakga High School and Sonkwane	
9	11	Leokwe to Babanana, Thapane to Fobeni, Fobeni to Lerejeni, Bokhuta to Lerejeni and Mapitlula to Reilela School		22	28	Pharare via Sethabaneng to
10	12	Khubu and Lwandlamuni Khalanga Cultural village		23	31	Ithuseng street and Kuwait
11	13	Mandlakazi, Mbhekwana, Tarentaal farm and Mieliekloof farm		24	33	Matlala cemetery

	16	Lephephane	25	34	Topanama, Khopo, Lephepane, Rasebalana and Thabine
12		Shikhati P School, ZCC Curch road,			Trascodiana and Triabine
		Near Makamu, Near Sephusephu (masethane)	26	31	Ithuseng street and Kuwait
		Matapa Café Lephepane, Magoro	27	6	Road to graveyard at Joppie
		Hilda, Leseka P School	28	19	Between busaf and nkowakowa
					(upgrade)
13	17	Mokgoloboto (near Seboni School)			

2.2.7 HIGH LEVEL BRIDGES

Location
Katapi River (main street)
Rikhotso Leratlou river (old Kamela road)
Between Semarela and Setheeng,
Between Semarela and Ga-Machubeni
Kgwekgwe
Tarentaal farm
Lephephane
Mokgolobotho Cemetery site near Neave Tavern,
Sebone Primary School
Dan Extention
Thabina river between Zangoma and Petanenge villages
Pulaneng
Mogabe
Nabane to Tickyline
Maribethema next to school

2.2.8 OVERHEAD BRIDGE

Ward no	Location
04	Xihoko

14	Maribethema
17	Mokgolobotho on R36
19	Nkowankowa , Bankuna street
24	Sasekani to Mhlaba Cross
25	Mafarana Bus stop
26	Ofcalaco road
27	Makhubidung – Bokgaga High school
28	Burgersdorp(Chukumetani) R36
30	Nivana
27	Bokgaga High school acess

2.2.9 ROAD TRAFFIC LIGHTS

No	Location
1	Nkowankowa 4 way stop
2	R36 Maake plaza turn off Rita/Tickyline
3	R71 turn off Bolobedu/Deerpark
4	Linyenye T-Junction
5	Tarentaalrand
6	Bridgeway
7	Mokhwati four way
8	Risaba four way

ROAD TRAFFIC CYCLE

No	Location
1	Haenertzburg food zone

2.2.11 SPEEDHUMPS

No	Ward	Location	How	No	Ward	Location	How
	No		many		No		many

1	1	Senakwe Primary School	1	68	16	Tzaneen - Magnolia street	1
2	2	Mokgwathi David Chisa Nyama	2	69	31	Lenyenye - Main street	4
3	4	Rikhotso - on the main internal street	1	70	31	Lenyenye - Lenyenye str	3
4	4	Rikhotso- next to Rikhotso graveyard	3	71	31	Lenyenye -Kgahara street	1
5	4	Xihoko - next to Muweru Gwambeni taxi rank	2	72	31	Lenyenye - Lesedi street	3
6	4	Xihoko - next to M.W Mathebula creche	2	73	31	Lenyenye - Ithuseng street	4
7	4	Mookgo - next to Makgope Primary school	2	74	31	Lenyenye - Phuseng street	1
8	4	Xihoko - next to nhlayiseko early childhood creche	2	75	31	Lenyenye - Roman street	1
9	4	Moogo block 6 from Mayimele to Nyavana Tribal	2	76	31	Lenyenye - Mankweng street	1
10	6	New Road		77	31	Lenyenye - Tshukudu street	1
11	6	Runnymede- Next to Berffay Bus stop	2	78	32	Moime - next to Mommy	
12	6	Runnymede - Next to	2	79	32	Moime - next to Makwela shop	
13		Mackery store		80	32	Moime - next to Matlala	
14	6	Runnymede next to Xibukulani h. School	2	81	32	Mhlava cross - at the curve	
15	6	Runnymede next to Nghazana P. School	2	82	32	Mhlava cross - Malatjie before corner	4
16	7	Morutji next to Bus stop	2	83	32	Mhlava cross- After corner (Mnisi)	2
17	8	Relela next to bus stop	2	84	32	Mhlava cross - Hlomani	2
18	8	Sethong next to Bus stop	2	85	32	Mhlava cross - AFM	2
19	9	Moleketla next to Moleketla Primary School	2	86	32	Mhlava cross - Joseph Maenetja Primary school	1
20	9	Mopye next to Mabake quarters	2	87	32	Wisani - Corner to Mathlari	1
21	9	Mopje - next to Mishack Pilusa	1	88	32	Wisani - corner curve to moime	1
22	9	Mpoje - next to Ndhuna	2	89	32	Wisani - stop sign four way to	1

		Rabothata				moime	
23	9	Moleketla - next to Mokgomola never	1	90	32	Wisani - Khumalo	1
24	9	Moleketla - next to Masilo Maloko	2	91	32	Wisani - curve near graveyard	1
25	9	Moleketla Motsheneng next to mokhithi	2	92	32	Moime - clinic	1
26	10	Motupa- Moyafalo- Kubjana & Motupa- Marirone	4	93	32	Moime next to Sekgaba high school	1
27	10	Motupa next to Denise shop	4	94	32	Moime next to Ramodike Bottlestore	1
28	10	motupa next to Mohlahleo Machava	2	95	34	Rakoma next to Mafutsane H.school and Thabine primary school	1
29	12	Mamitwa Headkrall- Mspiphana	3	96	34	Rasebalane	1
30	14	Tzaneen - Douglas street	2	97	34	Thabine	1
31	14	Tzaneen - Agatha street next to Moslim Church	1	98	34	Khopo	2
32	14	Tzaneen - Douglas street	1	99	34	Topanama	5
33	14	Tzaneen - Aqualaan street	1	100	17	Nkowankowa Section A (Malwandla, Cheyeza, Tirhani & Langutelani)	2
34	14	Tzaneen - Voortrekker street	1	101	26	Nyanyukani next to Mashele cafe	9
35	14	Tzaneen- Sees Street	1	102	26	Julesburg Health Centre	7
36	15	Tzaneen Circle drive	2	103	26	Julesburg Sport Facility	7
37	15	Tzaneen Aqua park next to Valencia	2	104	28	Burgersdorp	
38	16	Tzaneen - Alwyn street	2	105	33	Mmaphala Bus stop	
39	16	Tzaneen - Cycad street	1	106	33	Mothopong Bus stop and Modupi Primary School	
40	16	Tzaneen - Heide street	1	107	33	Ga Ramoraga Bus stop	
41	16	Tzaneen - Lobelid street	1	108	33	Itsosheng Day Care Centre	
42	16	Tzaneen - Clivia Street	3	109	33	Ga-Mawasha Bus stop	
43	16	Tzaneen - Magnolia street	1	110	33	Collen's Market	
44	16	Tzaneen - Lupine street	1	111	33	Ga -Boki	

45	16	Tzaneen - Krisant street	1	112	33	Headkraal ZCC	
46	16	Tzaneen - Jasmyn street	1	113	33	Ga Maake Kgoshing	
47	16	Tzaneen - Salie street		114 33 Mothodumela P		Mothodumela P School	
47	16	Izaneen - Salle street	1	114	33	Mothodumeia P School	
48	16	Tzaneen - Vygie street	1	115	33	Leolo Creche	
49	16	Tzaneen - Loreta farm school	2	116	33	Ga Makgoba's Spaza	
50	16	Tzaneen - Road to railway	2	117	33	Lebaleng Creche	
51	19	Nkowankowa - Rhandzanani	3	118	33	Ga Judas Rakgoale	
52	19	Nkowankowa – Hitsakile	3	119	33	Thipene (next to Ga Matlala)	
53	19	Nkowankowa - Ritavi street	2	120	33	Sepeke and Serare Schools	
54	19	Nkowankowa - Hoxani street	2	121	30	Glasswork Shop	
55	19	Nkowankowa - Ntwanano street	2	122	30	St Engenas ZCC Church	
56	19	Nkowankowa - Nkateko street	2	123	08	Semarela villlage	
57	19	Nkowankowa - Hitekani street	1	124	34	Khujwana	
58	19	Nkowankowa - Sasavona street	3	125	34	Lephepane	
59	19	Nkowankowa next to Letaba hospital	4	126	1	Mantshwe village	
60	19	Nkowankowa next to Meridian College	2	127	16	Khujwane and Lephepane	
61	20	New Dan Tar Road	2	128	30	Glasswork and Ga-Manyama	
62	20	Sunnyside Dr CN Phatudi Hospital	6	129	15	Claude Wheatly street-van Velden Hospital	
63	31	Lenyenye - Sedikodiko street	4	130	15	Circle drive opposite Rotary House	1
64	31	Lenyenye Khutso street	1	131	19	Banana	
65	31	Lenyenye - Boiketso street	1	132	19	Hlekani	
66	31	Lenyenye - Budutung street	1	133	19	Chivirikani	
67	31	Lenyenye - Dirapeng street	2	134	26	Hoveni	
				135	29	Turnoff to Semana	
				136	29	Myakayaka to Carlote clinic	

Ī			137	27	Ward 27	
			137	21	Near Joe N'wa-Madleke	

2.3 ELECTRICITY

2.3.1 PART 1 - CONSOLIDATED TOTAL BACKLOG ELECTRIFICATION PRIORITY LIST 2013

IN PROGRESS 2016/17

No	Ward	Name of Village	No. of Units	Implementing Agent & Financial year
1	1	Mabyepilong	19	
2	34 & 33	Thabina Valley (Thabina-74, Mothopong/Garakoma-169, Ramoraga-83, GaMmaphala-113)	439	
3	4 & 3	Xihoko (Rhobeni site-370, Nduna Bvuma-70, Radoo-67)	507	
4	25& 26	Private Farm-2, Julesburg/Rhulani-57, Nsolani-5, Hovheni-28, Bordeaux-59	151	
5	16 & 34	Mahlogwe-166, Lephepane-(17), Rasebalane-30	213	
6	24	Petanenge-71, Mohlaba Headkraal-30, Sasekani-101	202	
7	28 & 29	Burgersdorp - 457, Burgersdorp - 56	513	
8	12	Shongani -75, Shirilele- 105, and Mchengeye- 150	330	
9	25	Sedan - 50, Ntsako - 90, Mulati – 80, Berlyn-60	72	
10	23	Shipungu - 50, Mariveni (Babana Section) – 200	250	
11	1	Senopelwa, Mantswa, Pelana (and new stands) and Senakwe	228	
12	22 & 25	Lefara - 25, Khopo - 55, Mshenguville - 77, Mafarana (New Canada) - 52	207	
13	3	Ramotshinyadi	200	
14	27	KhayalamC - 120, Legobareng – 15, Shiluvane Ext-15	150	
15	33	Leolo/Lebaleng - 24, Serare/Mogabe/Tshidinko - 79	103	
16	26	Nyanyukani - 20, Masoma - 20, Hweetsi -50	90	
17	20	Rhulani (Magoza), Lusaka and Dan	78	

		TOTAL A		
		PRIORITY LIST 2017/18		
1	28	Gabaza	48	
2	14	Canners Settlement - 13, Citrus Settlement - 24	37	
3	29	Pulaneng	20	
4	9	Jokong	12	
5	32	Wisani/Shikwambana	15	
6	24	Muhlava extension, Petanenge extension and Sasekani extension	516	
7	16	Matlowe	160	
8	32	Motseteng	150	
9	17	Mokgolobotho	25	
		TOTAL B		

2.3.2 PART 2 - CONSOLIDATED TOTAL BACKLOG ELECTRIFICATION PRIORITY LIST 2013

No	Ward	Name of Village	No. of Units
		TOTAL	
		NEW REQUESTS	
1	23	Mariveni Extension C	200

2.3.3 STRATEGIC LIGHTS

No Ward no		Cluster	Location	Project	
1	18	Lesedi	Dan main entrance	Strategic Lights	
2	2 08 Relela		Relela taxi rank	Strategic Lights	

3	22	Bulamahlo	Maake Plaza R26 Road	Strategic Lights
4	05	Runnymede	Mackery Bus Stop	Strategic Lights
5	20	Lesedi	Chakaza Bar Launch	Strategic Lights
6	07	, , ,		Strategic Lights
7	26	Bulamahlo	Julesburg Health Centre	Strategic Lights
8	6	Runnymede	Badfack	Strategic Light
9	20	Lesedi	Dan (Nkanyini)	Strategic Lights
10	09	Relela	Moleketla	Strategic Lights
11	26	Bulamahlo	Solani Bus Stop	Strategic Lights
12	06	Runnymede	Nkuna Cafe	Strategic Lights
13		Lesedi	Next to Maakane Crech	Strategic Lights
14	03	Relela	Makoti Shopping Centre	Strategic Lights
15	15 29 Bulamahlo Sunnyside Y Junction		Strategic Lights	
16	16 13 Runnymede Mandlakazi Bus Stop		Strategic Lights	
17	17 18 Lesedi R36 Khujwana junction		R36 Khujwana junction	Strategic Lights
18	28	Bulamahlo	Pharare Bus Stop	Strategic Lights
19	06	Runnymede	Joppie Bus Stop	Strategic Lights
20	26	Bulamahlo	Tours Clinic	Strategic Lights
21	01	Relela	Mini market	Strategic Lights
22			Phalaborweni Shopping Centre	Strategic Lights
23			Senopelwa Clinic	Strategic Lights
24			Mohalenyana cross	Strategic Lights
25			Senakwe Mambazo site	Strategic Lights
26			Manunatlala	Strategic Lights
27			Moloko	Strategic Lights
28			Patamedi	Strategic Lights
29			Morapalala	Strategic Lights
30	28	Bulamahlo	New Phepene	Strategic Lights
31	28	Bulamahlo	Burgersdorp to Julesburg Busstop	Strategic Lights
32	33	Bulamahlo	Ga -Mawasha	Strategic Lights

33	33	Bulamahlo	Collen's Market	Strategic Lights
34			Maake Headkraal	Strategic Lights
35	35 33 Bulamahlo M		Mogabe Tsidinko	Strategic Lights
36	36 09 Relela		Моруе	Strategic Lights
37	37 09 Relela T		Thako	Strategic Lights
38	38 09 Relela		Sethone	Strategic Lights
39	09	Relela	Kgwekgwe	Strategic Lights
40	09	Relela	Sebabane	Strategic Lights
41	09	Relela	Jokong	Strategic Lights
42	09	Relela	Sefolwe	Strategic Lights
43	09	Relela	Masebutse	Strategic Lights
44	04	Runnymede	Chisanyama 4 way Shihoko	Strategic Lights
45	04	Runnymede	Dynamic sports ground-Rikhotso	Strategic Lights
46	04	Runnymede	Block 6 Mashatole café	Strategic Lights
47	04	Runnymede	Block 7 Mathipa Busstop	Strategic Lights
48	05	Runnymede	Mugwazeni busstop	Strategic Lights
49	05	Runnymede	Maluvane graveyard	Strategic Lights
50	05	Runnymede	Musiphane next to satellite Hetiseka	Strategic Lights
51		Lesedi	Khujwane and Lephepane	Strategic Lights
52	26	Bulamahlo	Nsolani, Nyanyukani and Hovheni	Strategic Lights
53	28	Bulamahlo	Madawa and Phepeni	Strategic Lights
54	25	Bulamahlo	Sedan, Bonn, Ntsako, Mafarana and Mulati cross/Berlyn, Headman Machana	Strategic Lights
55	24	Lesedi	Petanenge- bridge	Strategic Lights
56	27	Bulamahlo	Mogapeng clinic, Shilubane Health centre, Shilubane library, Pheretla to Kings 2	Strategic lights
57	57 3 Runnym		Radoo crossing (Mashabela), ga- Wally(Seshabela) and Madabeni Brick yard	Apollo lights
58	7	Relela	Madumane & Mothomeng	Apollo Lights

89	26	Bulamahlo	Main Busstop	Apollo Lights	
90	31	Bulamahlo	Main streets	Apollo lights	
91	32 Bulamahlo		Matlhari High, Sefateng cross, Shikwambana next to R36, Mokonyane	Apollo lights	
92	02	Runnymede	Mawa Block next to graveyard and Mangena Brick yard	Strategic lights	
93			Haenertzburg intersection and other areas	Strategic lights Apollo lights	
			Medipark Extension		

2.4 HOUSING PRIORITIZATION

2014/15 FINANCIAL YEAR							
Runnymede	Lesedi	Relela	Bulamahlo				
Ward 06	Ward 34	Ward 7	Ward 33				
Runnymede, Pyapyamela and Joppie	Ward 20	Ward 10	Ward 28				
Ward 05 Musiphana, Mugwazeni and Mackery	Ward 16		Ward 30				
	2015/16 FINANCIAL \	/EAR	I				
Runnymede	Lesedi	Relela	Bulamahlo				
Ward 04	Ward 32	Ward 08	Ward 27				
Rikhotso, Xihoko, Block 6 & 7	Ward 19	Ward 09	Ward 29				
	Ward 17	Ward 11	Ward 24				
Ward 03	Ward 31		Ward 25				
Ramotshinyadi, Wally and Radoo	Ward 21						
	Ward 18						
	Ward 23						
	2016/17 FINANCIAL Y						
Runnymede	Lesedi	Relela	Bulamahlo				
Ward 13	Ward 34	Ward 07	Ward 22				
Mbhekwana, Mandlakazi and Rwanda	Ward 20	Ward 08	Ward 24				
	Ward 16	Ward 09	Ward 25				
1.00	Ward 32	Ward 10	Ward 25				
Ward 02			1				
Ward 02 Mawa, Legwareng and Mokgwathi	Ward 19	Ward 11	Ward 26				

Ward 12	Ward 31	Ward 28
N'wajaheni and Lwandlamuni	Ward 21	Ward 29
	Ward 18	Ward 30
		Ward 33

2.5 EDUCATION

2.5.1 NEEDS FOR NEW SCHOOLS

Ward no	Location	Name of School	Needs
01	Mantswa	No Primary school	New Primary School
	Senakwe	No school	New School at Mokwakwaila
02	Mawa	Mawa primary school	Re – building of school
	Mawa Block 9	No High School	New High School
	Mashooro	No High School	New High School
	Mokgwathi Block 10	Vallambrosa Primary	New Primary School
	Legwareng Block G	Matarapane High School	New High School
	Mawa Block 9	Mawa Block 9	New Library
03	Ramotshinyadi	No Lower Primary School	New Lower Primary School
	Ga-Wally	No Lower Primary	New Lower Primary
04	Rikhotso	Mbhomani High School	New High School
05	Mugwazeni	No Primary School	New Primary School
07	Moruji		New Admin Block
	Madumane		New Admin Block
08	Semarela	No Pre-School and creche	New Pre-School and creche
	Relela	Relela disabled school	Relela disabled school
	Setheng, Ramphelo and Mphata Sediba	No Primary School and creche	New Primary School and creche
09	Khebabane	No Primary/High School	New Primary and High School

14 Maribethema No Educational Institution New High School 15		New Creche	No crèche	Thako	
Kgwekgwe		New Creche	No crèche	Moleketla	
Sefolwe No crèche New Creche Jokong No Primary/High School New Primary & High School No Pre-School New Pre-School No Pre-School New High School Khubyana No Pre-School New Pre-School Motupa No Pre-School New Pre-School Motupa No Primary School New Primary School Babanana No High School New Primary School Lwandlamuni No Primary School New Lower Primary School New Lower Primary School Mieliekloof No Educational Institution New High School Maribethema No Educational Institution New High School Talana No Educational Institution New High School Lephepane New High School Flora Park No High School New Primary and High School Dan Extension 1 and 2 No Primary/High School New Primary and High School New Primary and High School		New Disability School	No Disability School	Mobye	
Jokong		New Creche	No crèche	Kgwekgwe	
No Pre-School New Pre-School		New Creche	No crèche	Sefolwe	
Marirone		New Primary & High School	No Primary/High School	Jokong	
Khubyana		New Pre-School	No Pre-School		
Motupa No Pre-School New Pre-School 11 Bokhuta No Primary School New Primary School Babanana No High School New High School 12 Lwandlamuni No Primary School New Primary School Nwajaheni Crèche Cheche Mchengeye No Lower Primary School New Lower Primary School 13 Mieliekloof No Educational Institution New Creche, Primary and Hig School 14 Maribethema No Educational Institution New High School 15 Talana No Educational Institution New Creche, Primary and Hig School 16 Lephepane New High School 17 Dan Extension 1 and 2 No Primary/High School New Primary and High School No Primary/High School New Primary and High School		New High School	No High School	Marirone	10
Bokhuta		New Pre-School	No Pre-School	Khubyana	
Babanana No High School New High School Lwandlamuni No Primary School New Primary School Nwajaheni Crèche Cheche Mchengeye No Lower Primary School New Lower Primary School Mieliekloof No Educational Institution New Creche, Primary and Hig School Maribethema No Educational Institution New High School Talana No Educational Institution New Creche, Primary and Hig School Lephepane New High School Lephepane New High School Dan Extension 1 and 2 No Primary/High School New Primary and High School Mokgoloboto No Primary/High School New Primary and High School		New Pre-School	No Pre-School	Motupa	
Lwandlamuni		New Primary School	No Primary School	Bokhuta	11
Nwajaheni Crèche Cheche Mchengeye No Lower Primary School New Lower Primary School 13 Mieliekloof No Educational Institution New Creche, Primary and Hig School 14 Maribethema No Educational Institution New High School 15 Talana No Educational Institution New Creche, Primary and Hig School 16 Lephepane New High School Flora Park No High School New High School 17 Dan Extension 1 and 2 No Primary/High School New Primary and High School Mokgoloboto No Primary/High School New Primary and High School		New High School	No High School	Babanana	
Mchengeye No Lower Primary School New Lower Primary School 13 Mieliekloof No Educational Institution New Creche, Primary and Hig School 14 Maribethema No Educational Institution New High School 15 Talana No Educational Institution New Creche, Primary and Hig School 16 Lephepane New High School 17 Dan Extension 1 and 2 No Primary/High School New Primary and High School Mokgoloboto No Primary/High School New Primary and High School		New Primary School	No Primary School	Lwandlamuni	12
13 Mieliekloof No Educational Institution New Creche, Primary and Hig School 14 Maribethema No Educational Institution New High School 15 Talana No Educational Institution New Creche, Primary and Hig School 16 Lephepane New High School Flora Park No High School New High School 17 Dan Extension 1 and 2 No Primary/High School New Primary and High School Mokgoloboto No Primary/High School New Primary and High School New Primary and High School New Primary and High School New Primary and High School New Primary and High School New Primary and High School New Primary and High School New Primary and High School New Primary and High School New Primary and High School New Primary and High School New Primary and High School New Primary and High School New Primary and High School New Primary and High School New Primary and High School New Primary and High School New Primary and High School New Primary and High School New Primary and High School New Primary and High School New Primary and High School New Primary and High School New Primary and High School New Primary and High School New Primary and High School New Primary and High School New Primary and High School New Primary and High School New Primary and High School New Primary and High School New Primary and High School New Primary and High School New Primary and High School New Primary and High School New Primary and High School New Primary and High School New Primary and High School New Primary and High School		Cheche	Crèche	Nwajaheni	
14 Maribethema No Educational Institution New High School 15		New Lower Primary School	No Lower Primary School	Mchengeye	
15 Talana No Educational Institution New Creche, Primary and Hig School 16 Lephepane New High School Flora Park No High School New High School 17 Dan Extension 1 and 2 No Primary/High School New Primary and High School Mokgoloboto No Primary/High School New Primary and High School	ıh	New Creche, Primary and High School	No Educational Institution	Mieliekloof	13
School School New High School New Primary and		New High School	No Educational Institution	Maribethema	14
Flora Park No High School New High School 17 Dan Extension 1 and 2 No Primary/High School New Primary and High School Mokgoloboto No Primary/High School New Primary and High School	ıh	New Creche, Primary and High School	No Educational Institution	Talana	15
17 Dan Extension 1 and 2 No Primary/High School New Primary and High School Mokgoloboto No Primary/High School New Primary and High School		New High School		Lephepane	16
Mokgoloboto No Primary/High School New Primary and High School		New High School	No High School	Flora Park	
	1	New Primary and High School	No Primary/High School	Dan Extension 1 and 2	17
18 Nkomanini No Primary School New Primary School	1	New Primary and High School	No Primary/High School	Mokgoloboto	
New Timary School		New Primary School	No Primary School	Nkomanini	18
Khujwana No Primary School (Between Mew Primary School Matimu Primary and Chicken Farm)		New Primary School	Matimu Primary and Chicken	Khujwana	
Mohlaba Cross JB No High School New High School		New High School	No High School	Mohlaba Cross JB	
19 Nkowankowa B Primary school New Primary school		New Primary school	Primary school	Nkowankowa B	19
21 Nkowankowa C No High school New High School		New High School	No High school	Nkowankowa C	21
Nkowankowa D No Primary School New Primary School		New Primary School	No Primary School	Nkowankowa D	

22	Mshenguville	No Primary/High School	New Primary and High School
24	Sasekani	Mpumulana High School	New Admin Block
	Zangoma Village	No High school	High School
25	Bonn		Need for a Comprehensive School
	Sedan	Mbetana Primary School	New Admin Block
		No school	New Comprehensive High School
26	Nsolani	No Primary School	New Primary School
	Hweetse	No Primary School	New Primary School
		Dumela High School	Demolishing and building
27	Shoromong	No Educational Institution	New Creche
	Mineview/Hospital view	No Primary School	New Primary School
	Sonkoane	No Primary School and crèche	New Primary School and creche
28	New Phephene/Madawa	Lebitso High and Phepheni Primary School	New Ablution blocks
	Pharare Sethabaneni	No Junior Secondary School	New Junior Secondary School
		No Senior Primary	New Senior Primary School
		No Creche	New Creche
		Maponya Primary School	Construction of a new School
		Phepene Primary School and Madawa	Ablution block
	Burgersdorp	Timangeni	Ablution block
29	Pulaneng	No Primary/High School	New Primary and High School
	Myakayaka	No High School	New High School
32	Mokomotji	No High School	New High School
34	Longvalley (Khopo)	No Primary School	New Primary School
	Topanama, Thabine, Lephepane, Rasebalane, Khopo and Longvalley	No Drop in Centre	New Drop in Centre
	Rasebalane and Topanama	No crèche	New crèche

2.5.2 NEEDS FOR EXTRA CLASSROOM BLOCKS/RENOVATIONS

Ward no	Location	Name of School	Needs
01	Senopelwa	Motlobong Combined School	Toilets
	Pelana	Mabyepilong School	Extra classrooms
	Senakwe	Morwasethla Secondary School	Admin Block
02	Lekgwareng	Matarapane High School	Renovations and extra classes
	Mokgwathi Block 10	Vallambrosa Primary School	Renovations
	Mawa Block 8	Mawa Primary School	Renovations
	Legwareng	Legwareng Primary	Extra classrooms
	Mawa	Khesethwane	Admin, hall and extra classes
03	Radoo	Ndzungulwane School	Extra classrooms
		Mapheto Secondary School	Extra classrooms
	Ga-Wally	Makobo High School	Extra classrooms
		Ooghoek Primary School	Extra classrooms
	Ramotshinyadi	Ramotshinyadi Secondary School	Exra classrooms
04	Xihoko	Mhlavasi Primary School	Extra classrooms and Admin Block
		Gwambeni High School	Extra classrooms and Admin Block
		Mdingazi Secondary School	Admin block and renovation
		Mpapalati Primary School	Admin Block
	Mookgo Block 7	Molokwane Primary School	Extra classrooms and Admin Block
		Mamoding High School	Extra classrooms and Admin Block
	Mookgo Block 6	Makgope Primary School	New Classrooms and Admin Block
		Mookgo High School	Extra classrooms and Admin Block
	Rikhotso	Nwamungololo Primary School	Admin Block
05	Mugwazeni	No primary school	New Primary School
06	Runnymede	Runnymede Primary School	New School
	Runnymede, Joppie, Mavele	All schools	Renovations
07	Modipe	Modipe School	Renovations
09		Primary schools: Khethapoye, Malemela, Thlapedi, sefolwe.	Extra clessrooms
		Mopje Secondary School and	

	Keleleshe High school			
		Moleketla Primary	Admin block	
10	Marirone	Mokutupe Primary School	Renovations	
11	Lerejeni	Mapula Primary School	Extra Classrooms	
	Fobeni	Sarah Primary School	Renovation	
	Thapane	Thapane Primary School	Renovation and admin	
	Leretjeni	No disability school	New Special school	
	Mapitlula	Mapitlula school	Mobile classrooms	
12	Nhlengeleti	Nhlengeleti School	3 Blocks of classrooms, 1 Admin Block and 1 Computer Lab	
	Nwajaheni	Nwajaheni	4 Blocks of classrooms, 1 Admin Block, Toilets for foundation phase learners	
	Shongani		Extra classrooms	
13	Mandlakazi	Favazi and Tsakani Primary School	New School	
	Tarentaal	Tarentaal	Pre school, Higher Primary and Secondary school	
15	Tzaneen	Manorvlei Primary School	8 Extra Classroom	
16	Lephepane	Graighead Primary School	Extra classrooms	
	Khujwana	Khujwana Combined School	Extra classrooms	
	Khujwana	Shikhati Primary School	Extra Classrooms	
17	Dan	Charles Mathonsi	Renovation	
18	JB	Magreth Shiluvana Primary School	Extra classrooms	
	Khujwana	Matimu High School	Extra classrooms and renovations	
19	Nkowankowa	Progress High School	Renovations	
		DZJ Mthebule	Extra classrooms	
20	Dan	Magoza Secondary School	Extra classrooms and Admin block	
21	Nkowankowa	Bombeleni Primary	Need for renovation and Science Laboratory	
		Masungulo Primary School	Extra Classrooms and Science Laboratory	
			Need for renovation	

23	Mariveni	Shipungu High School	Extra classrooms and admin block
		Zivuko High School	Extra classrooms and admin block
		Tito Mboweni Primary School	Admin block
24	Petanenge	Petanenge High School	Extra classrooms
	Zangoma	Totwana Primary school	Extra Class rooms
	Sasekane	Mpumulana High School	Admin Block
	Sasekani	Tinghitsi Primary	Extra classrooms and admin block
25	Bonn	Professor High School	Toilets
		Mbangwa Primary	Extra classrooms and renovation
		Jacob Magamana	Extra classrooms and renovation
	Ntsako	Nyatshiri Primary	Extra classrooms and renovation
	Mulati/ Berlin	Jack Mashaba	Extra class rooms
		Mulungisi P school	Extra Class rooms and renovations
		Scotch Mabhoko Sec School	Extra classrooms and renovation
26	Rhulani	Dumela High School	Renovation
	Nyanyukani	Bordeaux Primary School	Renovations
	Bordeaux	Allegraine	Extra classrooms
27	Mogapene	Mmalahla Primary School	Extra Classrooms
28	New Phephene	Lebitso High School	Renovations and classrooms
	Pharare	Phepheni Primary School	Extra classrooms
29	Mohlatlareng	Semana Primary School	Renovations
	Tinghwazi	Tinghwazi school	Renovations
30	Tickyline – Ramalema	Mabushe High School	Extra classrooms
	Tickyline – New Rita	Montsheng Primary School	Extra classrooms
	Nabane	Nelson Ramodike Primary	Extra classrooms
	Marumofase	Marumofase Primary School	Extra classrooms
31	Lenyenye	Ramalema school	Renovations
	Lenyenye	Pusela High School	Learners furniture
33	Mosiye	Serare Junior Secondary School	Renovation of classroom block
34	Mogoboya	Mogoboya Primary School	Extra classrooms

2.6 HEALTH

Ward no	Village	Health Facility Needs
01	Ga-Patamedi, Moloko and Patamedi	New Clinic
	Senakwe	New Hospital and EMS
	Senopelwa	Upgrading of the clinic
	Maunatlala	New Clinic
02	Lekgwareng	New Clinic
	Mokgwathi clinic	New buildings and consulting rooms
	Mawa Block 12	New Clinic
03	Ramotshinyadi	Upgrading of the Health Centre
	Radoo	New Clinic
04	Rikhotso	New Clinic
	Mookgo Block 7 (between Xihoko and Block 7)	New Clinic
05	Nkambako	New Clinic
06	Joppie, Runnymede and Pyapyamela	Mobile Clinics
07	Mohlakong	New Clinic
	Seopeng	New Clinic
	Matarapane	New Clinic
	Botludi	Mobile Clinic
	Mothomeng	Mobile Clinic
	Morwatshelha	New Clinic
08	Semarela	New clinic
09	Khebabane	Mobile Clinic
	Khetoni	New Clinic
	Mobye	Mobile Clinic
	Kgwekgwe	Mobile Clinic
	Thako	Mobile Clinic
	Moleketla	New Hospital

	Sefolwe	Mobile Clinic
	Jokong	Mobile Clinic
10	Marirone	New Clinic (Must operate 24 hrs) and Mobile clinic
	Khubyana	Mobile clinic
	Motupa	New Health Centre
11	Thapane	New Clinic
	Fobeni	New Clinic
	Lerejeni	New Clinic
	Bokhuta	New Clinic
	Mapitlula	New Clinic
	Leokwe	New Clinic
	Babanana	New Clinic
13	Mandlakazi	New Health Centre
	Mbhekwana	New Clinic
	Tarentaal farm	New Clinic
	Mieliekloof farm	New Clinic
14	Maribethema, Politsi Citrus, and Noordewenke	Mobile Clinic and new clinic
15	Talana	New Clinic
16	Lephephane	New Clinic
17	Dan	New Health Centre
	Dan extension 1 and 2	New Clinic
	Mokgoloboto	New Health Centre
	Nkowankowa A	New Clinic
18	Nkomanini	New Clinic
	Mohlaba cross JB	New Clinic
19	Nkowankowa	Health Centre to be upgraded
20	Dan	Health Centre to be upgraded
21	Nkowankowa B	New Clinic
	Nkowankowa C	New Clinic

	Nkowankowa D	New Clinic
24	Petanenge	New Clinic
	Sasekani	New Clinic
	Muhlaba	Health centre and should operate 24hrs
25	Sedan	Visiting Point
	Bonn	Visiting Point
	Ntsako	Visiting Point
	Mulati	Visiting Point
	Mafarana	Health center
26	Hovheni	Visiting Point rescucitation
	Nsolani	Visiting Point rescucitation
	Hweetsi	New Clinic
	Julesburg	New Health Centre
28	Gabaza	New Clinic
	New Phepheni/Madawa	New Clinic
	Pharare Sethabaneni	New Clinic
29	Tickyline	New Clinic
30	Tickyline –Ramalema	New Clinic
31	Lenyenye	New Health Centre
32	Mokomotsi	New Clinic
	Mohlaba cross	New Clinc
34	Topanama	New clinic
	Khopo	Extension of Lesedi clinic into a Health Centre
	Khopo	Rehabilitation centre/ Traumer centre

2.7 SAFETY AND SECURITY

Ward no	Village	Safety and Security Needs
01	Senopelwa	New Police Station
	Ga-Patamedi	New Satelite Police Station

	Morapalala	New Satelite Police Station
02	Mokhwati	New Police Station/Satelite
03	Ga-Wally	New Satelite Police Station
04	Rikhotso	New Satelite Police Station
	Mookgo block 6 and 7	New Satelite Police Station
07	Botludi	New Satelite Police Station
	Mothomeng	New Satelite Police Station
	Madumane	New Satelite Police Station
	Morwatshehla	New Satelite Police Station
08	Relela	Upgrading of existing Satelite Police Station
09	Sefolwe	New Police Station/Satelite
	Mokaba	New Police Station/Satelite
11	The whole ward	New Police Station/Satelite
13	Mandlakazi	New Satelite Police Station
	Mbhekwana	New Satelite Police Station
	Tarentaal farm	New Satelite Police Station
	Mieliekloof	New Satelite Police Station
14	Maribethema	Mobile Police Station
16	Lephephane	New Satelite Police Station
	Khujwana	New Satelite Police Station
17	Dan extension 1 and 2	New Satelite Police Station
	Mokgoloboto	New Satelite Police Station and Visible policing
18	Lusaka, Nkomanini, Mohlaba cross and Khujwana	New Satelite Police Station
21	Nkowankowa B	New Satelite Police Station
	Nkowankowa D	New Satelite Police Station
23	Mariveni	Satelite Police Station
		Patrol at all Tarven
24	Mohlaba	New Satelite Police Station at Muhlaba Head kraal
	Petanenge	New Satelite Police Station at Muhlaba Head kraal

	Sasekani	New Satelite Police Station at Muhlaba Head kraal
	Zanghoma	New Satelite Police Station at Muhlaba Head kraal
25	Sedan	New Satelite Police Station
26	Julesburg	Satelite Police Station (24 hours)
27	Shiluvana	New Satelite Police Station
28	Pharare Sethabaneni, Gavaza, Julesburg and burgersdorp	New Satelite Police Station
29	Sunnyside	New Satelite Police Station
32	Moime/Mohlava Cross and Mokomotsi	New Satelite Police Station
34	Khopo	New Police Station

2.8 SPORT AND RECREATION

Ward no Location		Needs	
01	Senakwe	New Sport and Recreational Facility	
	All villages	Recreational facilities	
	Morapalala	Community Hall	
02	All villages	Grading of sport grounds	
	Mawa Block 8	Community Hall	
	Mokhwati	Library	
03	Ramotshinyadi, Radoo and Ga-Wally	Community Hall	
04	Rikhotso, Xihoko, Block 6 and 7	New Sport and Recreational Facilities	
	Xihoko	Renovation of the old Xihoko Show Ground	
05	Musiphana, Mugwazeni, Maweni, Malubana and Mackery	Grading of sport grounds	
	Mackery	New community sports ground	
06	Runnymede New Library		
07	Moruji, Matarapane , Seopeng, Madumane and Morwatsehla	New Sport and Recreational Facilities	
	Botludi and Mothomeng	New Libraries	
08	Relela, Semarela	New Library	

09	Khebabane, Khetoni, Mobye, Kgwekgwe, Thako, Moleketla, Sefolwe and Jokoni	New Sport and Recreational Facilities
10	All villages	Grading of Sports ground
11	Leokwe	New Sport and Recreational Facility
	Lerejeng	Upgrading of Leretjene sports field
12	Khubu, Rwanda, Malovisi, Nwajaheni, Mchengele, Shongani and Lwandlamuni	One New Library
13	Mandlakazi	Need for fencing and grassing
	Mbhekwana	Grading of sport ground
	Tarentaal farm	Grading of sport ground
	Mieliekloof	Grading of sport ground
15	Tzaneen	Renovation of the Swimming Pool
	Talana	New Sport and Recreational Facility
	Tzaneen	Construction of a Modern Museum
16	Flora Park	Upgrading of the Park
		New Community Hall
	Lephephane	New Community Hall
	Khujwana	New Community Hall
17	Dan, Dan ext 2, Mokgoloboto and Nkowankowa section A	New Sport and Recreational Facilities
18	Dan, Lusaka, Nkomanini, Mohlaba cross and Khujwana	Upgrading of sports grounds
	Khujwana and JB	New Community Hall
19	Nkowankowa	Upgrading of the Community Hall
	Nkowankowa	Library
20	Dan	Upgrading of the sport ground
		New Community Hall
21	Nkowankowa B	Upgrade Sport Field next to Sewer Plant
	Nkowankowa C	Upgrade of Sport Field next to Park
	Nkowankowa D	New Sport and Recreational Facility
	Letaba Landgoed	Upgrade Sport Facility
	Nkowankowa Park near Mabhodlela and Mangatlo store	Sports facilities

23	Mariveni	Upgrading of sports ground
		Tennis court and Netball grounds
24	Mohlaba	New Stadium and Library
	Sasekani	Community Hall
	Zanghoma	Community Hall, Library, New Sport and recreation facilities
	Petanenge	
25	Sedan, Bonn, Ntsako, Mafarana and Mulati/Berlin	New Sport and Recreational Facilities
		Grading of sport grounds
26	Hovheni, Nsolani, Nyanyukani, Hweetsi, Bordeaux and Masoma/Mashiloane	New Sport and Recreational Facilities
	Rhulani,	Upgrading of the sport facility and chairs, library and computer centre
	Rhulani	Upgrade of existing Sport and Recreational Facility
27	Makhubidung	Sport and Recreational Facility
	Mokgapeng	Community Hall and support for marathon
28	Gavaza	Rehabilitation of Gavaza Show Ground
		Upgrading of soccer grounds
	Burgersdorp, Pharare and New Phephene	New Community Hall
	Pharare- Sethabaneng	New Sport and Recreational Facilities
		Upgrading of soccer grounds
29	Myakayaka, Burgersdorp, Pulaneng, Tickyline, Sharpville and Mohlatlareng	Upgrading of sports grounds
30	Ramalema Cosmos, New Rita Pld Birds and Nabane Kazoro	Upgrading of sports grounds
31	Lenyenye	Upgrading of Lenyenye stadium
		Rehabilitation of the old sewer into a sport facility
32	Moime/Mohlava Cross/Mokomotsi	Upgrading of sport grounds and Recreational Facilities
	Mokomotsi	Community Hall
33	All villages	Grading of sports field
34	Khopo and Thabine.	Sports center (Upgrading of existing sports

	grounds) and stadium	
Topanama, Khopo, Lephepane, Rasebalane, Thabine	Grading of sport grounds	

2.9 PARKS AND CEMETERIES

Ward no	Location	Needs
01	Senakwe Cemetery	Extension
	Senakwe, Maunatlala, Moloko, Patamedi and Morapalala	Cemetery sanitation and water
02	Mawa Block 12	Cemetery extension and grading of all cemmetry parking
03	Ga-Wally	New cemetery and Fencing of old graveyard
	Ramotshinyadi, Ga-Wally and Radoo	New Parks
04	Rikhotso, Xihoko, Mookgo block 6 and 7	New Parks
05	Maweni and Malubana	Extension and Fencing of cemeteries
06	New Canada	New Cemetery
	Mavele	Extension of cemetery
07	Mothomeng	Extension of cemetery
	Madumane	Extension of cemetery
09	Mopje, Moleketla, Jokong, Setoni, Sefolwe	Fencing graveyard
	Moleketla and Mopye	Cemetery extension
10	Marirone, Motupa and Kubjana Fencing of cemeteries	
11	Thapane	Fencing of cemetery
	Babanana	Extension of cemetery
	Bokhutla	New graveyard
12	N'wamitwa	Extension of Mchengeye
13	Mandlakazi	New Park and cemetery extension
	Tarentaal	New cemetery
14	Maribethema	Need for a Tlb
16	Khujwana and Lephephane	Fencing for graveyards
17	Dan extension	New cemetery
18	Dan, Lusaka, Nkomanini, Mohlaba cross and Khujwana	New Parks

19	Nkowankowa	New Cemetery
20	Dan	New park
21	Nkowankowa B, C and D	New parks
22	Rita	New cemetery
23	Mariveni	Cleaning of graveyard
	Letsitele	Park
24	Mohlaba/Sasekani and Zanghoma	Cemetery bush clearing and water
25	Mafarana	Extension of graveyard
	Ntsako, Mulati/ Berlin and Sedan	Toilets at graveyard
26	Masoma	Fencing of the cemetery
	All villages	Clearing for parking in all cemeteries
27	Mogapene	Gate and toilets
	Makhubedung	Gate and toilets
28	Gavaza and New Phephene	New Parks
29	Harmony, Malesa, Phokongwane and Semana	Cemetries
31	Lenyenye	- Cemetery toilets and fencing of new and old
		- Lenyenye Main Entrance
		-Maintenance of parks and facilities
33	Mothopong	Fencing for new cemetery
34	Thabina and khopo	Maintenance of Parks
	Phoshoko and Maphoofolo	New Cemetery
16	Florah Park	Conversion of park to Sports Complex

2.10 POST OFFICE

Ward no	Location	Needs
01	Ga-Patamedi	Construction of a Post Office
02	Mawa Block 12	Construction of a Post Office
03	Ramotshinyadi	Construction of a Post Office
06	Runnymede	Construction of a Post Office
13	Mandlakazi	Construction of a Post Office

16	Khujwana	Construction of a Post Office
25	Mafarana	Construction of a Post Office
26	Julesburg, Rhulani	Construction of a Post Office
28	Burgersdorp	Construction of a Post Office
33	Maake Headkrall	Construction of a Post Office

2.11 THUSONG CENTRE

Ward no	Location	Needs
02	Mawa Block 8	New Thusong Centre
19	Nkowakowa Satelite offices	Thusong services
26	Julesburg	Thusong centre

KEY PERFORMANCE AREA 3: LOCAL ECONOMIC DEVELOPMENT

3.1 NEW SHOPPING COMPLEX

Cluster	Need
Relela	Site to be identified
Runnymede	Nwamitwa Shopping Centre
Runnymede	Mokhwati, Block 8 and Legwareng
Lesedi	Bindzulani Shopping Centre, Ntsako showground

3.2 SUPPORT FOR LOCAL ECONOMIC DEVELOPMENT

Ward no	Location	Needs
01	Molototsi	Agriculture along Molototsi river, Chicken farming, Brick making, sewing.
	Pelana	New LED projets (Sewing and brickmaking)

09	Moleketla and Mopye	Market stalls
05	Nkambako	EPWP for persons living with disabilities
07	Mothomeng Poultry project	Poultry project
11	Thapane	New Poultry Farm
	Fobeni	New Chicken Farm
	Lerejeni	Stock Farming
25	Tshamahansi	Open Land for LED
26	Nsolani	Agricultural schemes
	Hweetse	Agricultural schemes
	Julesburg	Irrigation scheme and fencing
28	Gavaza	Catlle Dam
27	All villages	EPWP
34		Saw mill

OFFICES FOR TRADITIONAL LEADERS

Ward No	Location	Needs
01	Moloko, Patamedi, Senakwe (Mokwakwaila side), Mauantlala, Mantswa and Pelane	Offices
02	Mawa Block 8, Mokgwathi and Legwareng	Offices

COMMUNITY HALLS

Ward No	Location	Needs
05	Nkambako	New community hall
23	Mariveni	New community hall/pension point
26	Julesburg	Build satellite offices
16	Flora Park	New Community hall
14	Maribethema	New community hall

IDP 2016/17 COMMUNITY ISSUES RAISED DURING THE IDP/BUDGET/ PMS PUBLIC PARTICIPATION

WARD	ISSUES	
1	•	Grading of sports field
	•	Grading of internal streets
	•	Water reticulation at Moloko
	•	Maintenance of Miragoma bridge on road from Matipane
	•	Additional Borehole installation at Block 5 (Matsheduni) and Morapalala
	•	Apollo lights at Mantswa new village and Morapalala
	•	Calverts in Pelana and Mantswa and Morapalala (Khehlakoni river)
	•	RDP houses in Pelana and Mantswa
	•	Pavements in streets in Pelana and Mantswa
	•	Boreholes in news stands
	•	Electrification in new stands in Pelana and Mantswa
	•	New primary school
	•	Strategic lights in Pelana and Mantswa
	•	Speed humps
	•	Water in new stands in Pelana and Mantswa
	•	Bridge at Katapi river
	•	Toilets at Pelana
	•	Speed humps at Senakwe school
	•	Cemetry toilets at Moloko
	•	Ublocked houses at Moloko
	•	State of the Art school in Block 5
	•	Pipe to Morapalala ZCC
	•	Sports and recreational facilities
2	•	Brigdes Mawa Block 9 (Mmakefora road) and Block 12
	•	Speed humps internal streets
	•	Mawa block 12 boreholes
	•	Resevoir at Mokgwathi village
	•	Refurbishment of Miragoma bridges
		Animal dams In all villages
	•	Water reticulation
	•	Bulk water supply at Mokhwathi
	•	Extension of electrification needed at Mokgwathi Block 10
	•	Graving of internal streets to Traditional Authorities
	•	EPWP projects for designated groups
	•	Apollo lights At Khesethwane village
3	•	Upgrading of Wally to Ramotshinyadi and Xihoko via Joppie, Babanana-N'wamitwa connector road.
	•	Water at Ramotshinyadi, Wally and Radoo
		Apollo light at Mokgwathi and Ramotshinyadi
	•	Paving of internal streets
4	•	Addition of DOC at Molokwane, Xirhulurhulu and Gwambeni schools
_	•	Regravelling of Rikhotso via Xihoko to Mookgo Block 6 to Morapalala road
	•	Emergency RDP house for orphans
5	•	None, confirmed previous inputs
6	•	Operationalisation of dysfunctional boreholes
	•	Water supply at N'waHorwhani new extension, Halahala, Goxela, New Canada and Mukhosani
	•	Installation of 4 boreholes
	•	Morutsi-Mavele unfinished road
	•	Interanal streets maintenance and opening at new extensions
	•	Low level bridges at New Canada next Vasasele, Daniel Mathebula and Mkhawani area

	Apollo lights at New Canada, N'waKhada and N'waHorwhani Apollo lights at New Canada, N'waKhada and N'waHorwhani
	Vegetation under power lines
	RDP housesVIP Toilets
9	Water pipelines from Ebenezar to Ward 9 villages
	Reservior at Makaba, Kgwekgwe and Sefolwe
	High rate of crime at Moleketla, Mopye, Kgwekgwe, Thako & Jokong
	Kwanda project
	New grounds at Kgwekgwe, Thako, Jokong and Moleketla
	Renovations at Kelekeshe High School
	Extra class rooms at Malemela and Sefolwe
	New class rooms oin Khetapoye primary schools
	Mobile classes at Mopye high school
	Maintenance of roads
	Unfinished roads from Mopye-Sebabane-Setoni
	Apollo lights
	RDP houses
	EPWP projects
10	Illegal connections of water pipes
	Youth unemployment
	Apollo lights installation at Kubjana hot spots
	Construction of Shopping complex at Mokete
	Ward information centre
	Shelters for bus stop
	Youth Talent support
	Installation of pipeline from Tzaneen dam to Thapane dam
13	Upgrading of road D3248 road
	Construction Mandlakazi Clinic
	 Extension of graveyard at Mandlakazi and Mbhekwani new extensions
	Electricity at Mandlakazi new extensions
	Regravelling of Main internal road at Mandlakazi
	Renovation of Favasi primary school
	Construction of sports and recreation centre and community hall
	Boreholes for areas without access to water
16	Repairs of roads
	Regraveling of roads to the cemetery
	Visible policing in Haenertzburg area
	Maintenance equipment for parks
	Computers at Haenertzburg libraries
	Municipal account Internet link
	Renovations and repairs at the community centre
	•
17	Low level bridge at Nceve street in Mokgolobotho
	Upgrading of visiting point in Mokgolobotho
	Construction of the Reservoir in Mokgolobotho
	RDP Houses in Mokgolobotho and Nkowakowa section A
	VIP toilets in Mokgolobotho
	Apollo lights
	Tarring of Dan ext 2 main road
	Primary and secondary school
	Clinic at Dan extension 2
	Community Hall
	Business sites
	Apollo and Street lights
	Apolio and street lights

	Renovation of Nkowakowa primary school
	Maintenance of parks
19	Conversion of Nkowakowa offices into library
	Maintenance and security at parks in Nkowakowa
	Maintenance of street lights and community hall
	Equipment for Nkowakowa indoor sports centre
	Traffic lights at DCO four way stop
	Land for RDP houses
	Nkowakowa DOC entrance road
	Repairing of internal streets at Hani, Rhandzanani and Kulani streets (Nkowakowa)
	Upgrading to tar or paving at Khodesa street
	Potholes at Teba street
21	Addition of Cricket pitch and in the Nkowakowa Indoor sports centre
	Completeion of first busstop at Nkowakowa-Mariveni road
	Completion of Nkowakowa sewer
	Speed humps in section C
22	Mhangweni to Mafarana road
	Renovation of Mhangweni Training Centre
	RDP Houses
	Refurbishment of boreholes
	Food parcels
	Disability programmes
	Maintenance of the Alternative Roads
	Appointment of pump operators on permanent basis
	Upgrading of B. Mkhabela secondary school
	Road signs
	Post electrification at new settlements
	Borehole drilling at Mhangweni Primary school
	Street lights
25	Water, Boreholes & Diesel Pumps
	Construction of VIP toilets
	Electricity Vending machine
	Apollo lights
	Water and Roads in new extensions
	RDP Houses
	Waste management Drop off centres
	Construction of Bonn Comprehensive school & renovations in Professor High School
	Shortage of staff in the clinic to operate 24 hours
	Old age centre
	Mafarana –Mulati road to support the library
	Uneven entrance in homes and churches
26	Roads
20	
	Construction of road on Rhulani village
	• Internal streets
	Education
	Renovation of Dumela High
27	Road from Pulaneng, Myakayaka via Kings to Shoromone
-'	Maintenace of boreholes and reseviors, Burgersdorp old mine and pipeline valves and reticulation at
	Shiluvane reserviors
	Installation of borehole at Mmalekeke and water tankers
	Fixing cables for pumps next to Switcher Rakgoale to the resevior.
	 Overhead bridge at Masehlane to Bokgaga high school
	Overnead bridge at iviascillatic to bongaga riigii school

Satellite office next to the library Street lights at strategic areas, Mogapeng, Sonkwane, Shoromone, Shilubane, Mmalekeke, Makhubidung, CN Hospital, Matselapa and Mineview. RDP houses and sanitation Lower primary school at Mineview and Sonkwane Ward 27/Bulamahlo marathon to be budgeted Formalisation of sites at Sonkwane, Kayalami, Ghana farm, Matshelapata and Burgersdorp extentsions Conversion of Bokgaga high school old ladies hostel to TSC Fencing at Sonkwane cemetery and toilets EPWP and youth project support Road from ZCC hospital view via Pharare, Mogapeng to Solane Speed humps and pedestrian crossing at Khayalami, Mmale HP school, Matsehelapata Judas tuckshop and Kings 2 Street naming and sign boards Patching of Tours and R36 roads to Tours dam Revitalising of Tours Co-op & Reamogeleng project and Burgersdorp mine Maintenance and beautification of Bokgaga High School Marobane Primary school and ablution blocks Ablution blocks Marobane primary school Community hall at Mogapene and recreation centre at Makhubidung Maintenance of internal streets Regravelling of street from shiluvane health centre via Shiluvabe west farm to Mpotle cemetery, From Bokgaga High school corner to Shiluvane primary via library and form tar road Butterfly ground to Legobareng cemetery. 28 Upgrading of CN Phatudi road via New Phephene to Mokgapeng clinic to tar Closing of Dongas at New Phepene Regravelling of main streets at Pharare, Sethabaneng and new Phepene and Gabaza Regravelling of internal streets leading to Timangeni school at Burgersdorp **Culverts at Burgersdorp** Speed humps at Burgersdorp Boreholes installation at Gabaza and water tanks at Burgersdorp and Gabaza VIP toiltes Electricity at extensions Strategic lights at New Phepene and Pharare 400 houses Fencing of cemeteries at Gabaza and Madawa and new Phepene Allocation of dumping site at Phepene, Pharare, Burgersdorp and Gabaza 29 Draft accepted and endorsed the community needs as raised previously 32 Job opportunities Local economic development **RDP** houses Toilets Renovations of Sekaba High school Borehole at Ramodike bar lounge Internal streets Library Community Hall Clinic at Mohlaba cross and Special school Maintenance of roads at Moime Sports and recreation facilities Drop off centres

	Upgrading from gravel to tar: Lydenburg road to graveyard
34	Speed humps
	Regravelling of internal streets, crèches, clinics, churches, cemeteries, and Thusong service centre
	Low level bridge at Mokhapa, Mogabe, Matapa, Leseka, Ramoshaba, Mahlogwe, Serurubele and Topanama
	Upgrading of Marakeng to Lephepane to Craighead and ga Makhokho from gravel to tar
	 Renovations on rebuilding of Mogobya school, Mokhapa and Thabeng primary school Financial assistance for OVC
	Construction Lephepane admin block
	Ablution facilities at Mahlane and Ramoba schools
	Drop off centres
	Shopping centre
	Saw mills
	Co-operative, CWP and agricultural support
	Water
	Police station
	Library
	Community hall and Sports and recreation facilities
	• Clinic