# GREATER TZANEEN MUNICIPALITY



#### VISION

"A Green, Prosperous and United Municipality that Provides Quality Services to All"



# DRAFT IDP 2018/19

MAYOR'S FOREWORD	8
EXECUTIVE SUMMARY	9
PLANNING FRAME WORK	
POWERS AND FUNCTIONS	22
STRATEGIC INTENT OF THE GREATER TZANEEN MUNICIPALITY	7
ANALYSIS PHASE	7-203
KPA 1: SPATIAL RATIONALE	32-51
Spatial Rationale	
Environmental Health Management	47-52
KPA 2: BASIC SERVICES AND INFRASTRUCTURE DEVELOPMENT	52-120
Water and Sanitation	52-57
Energy and Electricity	57-67
Roads and Stormwater Drainage	
Waste Management	
Public Transport	95-99
SOCIAL ANALYSIS/ SERVICES	
Human Settlements/ housing	
Education	103-104
Health and Social Development	104-106
Safety and Security	106-109
Fire and Rescue services, Disaster and Risk Management	
Post Office and Telecommunication	
Sports Parks, Arts and Culture	
Library Services	118-120
KPA 3: LOCAL ECONOMIC DEVELOPMENT	120-131
Local Economic Profile	120-126
Tourism	126-127
Agriculture	127-129
GTEDA	129-131
<b>KPA 4: GOOD GOVERNANCE AND PUBLIC PARTICIPATION</b>	132-139
Public Participation	132-134
Special Programmes	134-136
Internal Audit	
Risk Management	

KPA 5: FINANCIAL VIABILITY AND MANAGEMENT	140-148
Overview of Budget Funding	141-142
Grants Allocation	142
Operating and Expenditure Budget for	143
Property Valuation rates tarrifs and other charges	146
Financial Challenges	148
KPA 6: MUNICIPAL TRANSFORMATION AND ORGANIZATIONAL DEVELOPMI	ENT 149-158
Legislative and Policy Requirement	149
Type of Municipality	. 149
Powers and Functions	149-150
Organizational Structure	150-152
Human Resource Management	149-158
Administration and Record Management	155
Municipal SWOT Analysis	159-160
COMMUNITY NEEDS	162-203
STRATEGIES PHASE	204-227
Developing of the Strategic Blueprint	
Vision, Mission and Values	204
Key Strategic Thrusts	. 205
IDP Strategic Objective Map	
Alignment of National, Provincial and Local Government Strategic Objectives	206
The Strategic Map and the Balance Scorecard	208
Balance Scorecard Perspective	
Alignment of Perspective and Strategic Objectives	
Results, Indicators and Projects	
Strategic Balanced Scorecard	
Operational Strategies	222-227
PROJECT PHASE	228-287
INTEGRATION PHASE	288-341
APPROVAL PHASE	342

#### ACRONYM AND ABREVIATION

ABET	Adult Basic Education and Training
AG	Auditor General
CASP	Comprehensive Agricultural Support Programme
CBD	Central Business District
CDF	Community Development Facilitator
CDW	Community Development Workers
CFO	Chief Financial Officer
CS	Community Services
COGHSTA	Cooperative Governance, Human Settlement and Traditional Affairs
COGTA	ooperative Governance and Traditional Affairs
DBSA	Development Bank of Southern Africa
DGP	District Growth Point
DORA	Division of Revenue Act
DoRT	Department of Roads and Transport
DSAC	Department of Sport, Arts and Culture
DWA	Department of Water Affairs
EAP	Employee Assistance Programme
EE	Electrical Engineering
EECF	Employment Equity Consultative Forum
ELMDP	Executive Leadership Municipal Development Programme
EPWP	Extended Public Works Programmes
ES	Engineering Services
EXCO	Executive Committee
FIFA	Federation of Internationale de Footbal Association
GIS	Geographic Information System
GDP	Gross Domestic Product
GTEDA	Greater Tzaneen Economic Development Agency
GTTA	Greater Tzaneen Tourism Association
GTM	Greater Tzaneen Municipality
HCRW	Health Care Risk Waste
HIV	Human Immunodeficiency Virus
HR	Human Resource
HRD	Human Resource Development
IDC	Industrial Development Cooperation
IDP	Integrated Development Plan
IGR	Intergovernmental Relation
INEP	Integrated National Electrification Programme
IPMEF VV	Integrated Performance Management and Evaluation Framework
KV LED	Kilovolts
	Local Economic Development
LEDET LEGDP	Economic Development, Environment and Tourism Limpopo Employment, Growth and Development Plan
LRAD	Land Redistribution for Agricultural Development
LUMS	Land Use Management Scheme
MDM	Mopani District Municipality
MFMA	Municipal Finance Management Act
MFMP	Municipal Finance Management Programme
MGP	Municipal Growth Point
MIG	Municipal Infrastructure Grant
MIS	Management Information System
MM	Municipal Manager
MPAC	Municipal Public Accounts Committee
MOU	Memorandum of Understanding
MTAS	Municipal Turnaround Strategy
MTEF	Medium Term Expenditure Framework
MVA	Mega Volt Ampere
NDP	National Development Plan
	*

NDPG NERSA	Neighbourhood Development Partnership Grant National Energy Regulator of South Africa
NT	National Treasury
OHS	Occupational Health and Safety
PED	Planning and Economic Development
PGP	Provincial Growth Point
PFMA	Public Finance Management Act
РТ	Provincial Treasury
РТО	Permission to occupy
RDP	Reconstruction and Development Programme
RHIG	Rural Household Infrastructure Grant
SANS	South African National Standard
SALGA	South African Local Government Association
SALGBC	South African Local Government Bargaining Council
SAPS	South African Police Service
SAQA	South African Quality Assurance
SCADA	Supervisory Control and Data Acquisition
SEDA	Small Enterprise Development Agency
SETA	Sector Education and Training Authority
SDBIP	Service Delivery and Budget Implementation Plan
SDF	Spatial Development Framework
SMME	Small medium and micro-sized enterprises
VCT	Voluntary Counselling and Testing
VEP	Victims Empowerment Programme
WSP	Workplace Skills Plan
MSCOA	Municipal Standard Chart of Accounts

#### LIST OF TABLES

- 1. Powers and functions
- 2. Institutional arrangements
- 3. Phases of the IDP
- 4. Mopani District IDP Framework
- 5. IDP/ BUDGET Process Plan 2017/2018
- 6. Performance Management 2017/2018
- 7. Population and households per ward
- 8. Statistics per Language GTM
- 9. GTM income levels
- 10. Annual household income
- **11. Highest education level**
- 12. Proposed settlement cluster for the GTM area
- 13. Dominating Industry activities within Mopani
- 14. Energy usage for heating by municipalities
- 15. Water sources, quality and water services infrastructure
- 16. Water sources
- 17. Financial summary
- 18. List of major roads within the district
- 19. Provincial and District roads services levels
- 20. Backlog level of waste management, plans and cost for 3years
- 21. Minibus and Taxi facilities
- 22. List of Mopani circuit offices
- 23. Statistics information on crime
- 24. GTM Major Disaster risks
- 25. Labour force estimates for Mopani District and Greater Tzaneen Municipality
- 26. Gross value added at basic prices per sector in MDM
- 27. Gross value added at basic prices per sector in GTM
- 28. Employment status by gender in GTM 2013/2014
- 29. Summary of 2007 GTM thrusts and programmes
- 30. Social and environmental challenges
- 31. Tourism development challenges
- 32. SWOT analysis for Local Agriculture
- **33. Members of MPAC**
- 34. Needs and challenges of the Youth & Children
- 35. Needs and challenges of Disabled persons
- 36. Needs and challenges of women and aged
- 37. Types of disability and Stats info
- 38. Employment Equity Representation
- 39. GTM Vacancy rate

#### LIST OF GRAPHS

- GTM Population
   GMT gender heads of households
   GTM age of households heads
   GTM employment status
   Disability prevalence
   Marital Status info
   Self care info
   GTM Sattlement pattern

- 8. GTM Settlement pattern
   9. The scope of practice for Environmental Health
   10. Average % of food handling premises per inspection area
- 11. Blue drop certification
- 12. Households access to Energy or fuel lighting
- 13. Organogram

# Vision

# "A Green, Prosperous and United Municipality that Provides Quality Services to All"

## Mission

The Greater Tzaneen Municipality is committed to provide quality

services to its economy by:

"Promoting social and economic development; Providing and maintaining sustainable services; Ensuring efficient and effective utilization of all available resources; Ensuring Promotion of Environmental sustainability; Promoting effective stakeholder and community participation."

Values:

Commitment Integrity Accountibility Innovation Professionalism Transparency Consultation



CLLR MG MANGENA: MAYOR

FOREWORD BY THE MAYOR

Cllr Maripe Godfrey Mangena Mayor

#### EXECUTIVE SUMMARY BY THE MUNICIPAL MANAGER

#### 1. PLANNING FRAMEWORK

#### 1.1. Introduction

The Integrated Development Plan (IDP) process is a process through which the municipalities prepare strategic development plans for a five-year period. An IDP is one of the key instruments for local government to cope with its new developmental role and seeks to arrive at decisions on issues such as municipal budgets, land management, promotion of local economic development and institutional transformation in a consultative, systematic and strategic manner. In order to ensure certain minimum quality standards of the IDP Review process and proper coordination between and within spheres of government, municipalities need to prepare IDPreview process plan and formulate budget to implement the IDP.

#### 1.2. Legislative Background

The preparation of the IDP and Budget processes are regulated by the Municipal Systems Act, No 32 of 2000 and the Municipal Finance Management Act, No 56 of 2003. This is to ensure certain minimum quality standards of the integrated development planning and budget process and proper coordination between and within the spheres of government.

As the IDP is a legislative requirement it has a legal status and it supersedes all other plans that guide development at local level. The Municipal Systems Act, No 32 of 2000 (as amended) and the Municipal Finance Management Act, No 56 of 2003 confer the responsibility on the Executive Mayor to provide political guidance over the budget process and the priorities that must guide the preparation of the annual budgets.

In terms of section 53 of the Municipal Finance Management Act the Mayor must also coordinate the annual revision of the integrated development plan in terms of section 34 of the Municipal Systems Act and the preparation of the annual budget, and determine how the integrated development plan is to be taken into account or revised for the purpose of the budget. The Municipal Systems Act further requires the following regarding the IDP process:

Chapter 5 and Section 25 (1) of the Municipal Systems Act (2000) indicate that:

Each municipal council must, within a prescribed period after the start of its elected term, adopt a single, all inclusive and strategic plan for the development of the municipality which:

- a. Links integrates and coordinates plans and takes into account proposals for the development of the municipality;
- b. Aligns the resources and capacity of the municipality with the implementation of the plan;
- c. Complies with the provisions of this Chapter; and
- d. Is compatible with national and provincial development plans and planning requirements binding on the municipality in terms of legislation.

In terms of the core components of the integrated development plan, Chapter 5 and Section 26 of the Municipal Systems Act (2000) indicate that:

An integrated development plan must reflect a:

- a. The municipal council's vision for the long term development of the municipality with special emphasis on the municipality's most critical development and internal transformation needs;
- b. An assessment of the existing level of development in the municipality, which must include an identification of communities which do not have access to basic municipal services;
- c. The council's development priorities and objectives for its elected term, including its local economic development aims and its internal transformation needs;
- d. The council's development strategies which must be aligned with any national and provincial sectoral plans and planning requirements binding on the municipality in terms of legislation;
- e. A spatial development framework which must include the provision of basic guidelines for land use management system for the municipality;
- f. The council's operational strategies;
- g. Applicable disaster management plans;

- h. A financial plan, which must include a budget projection for at least the next three years; and
- i. The key performance indicators and performance targets determined in terms of section 41.

Section 27 stipulates that:

- 1. Each district municipality, within a prescribed period after the start of its elected terms and after following a consultative process with the local municipalities within its area, must adopt a framework for integrated development planning in the area as a whole;
- 2. A framework referred to in subsection (1) binds both the district municipality and the local municipalities in the area of the district municipalities;
- 3. The framework must ensure proper consultation, co-ordination and alignment of the IDP Process of the district municipality and the various local municipalities.

#### 1.3. Alignment between IDP, Budget and PMS

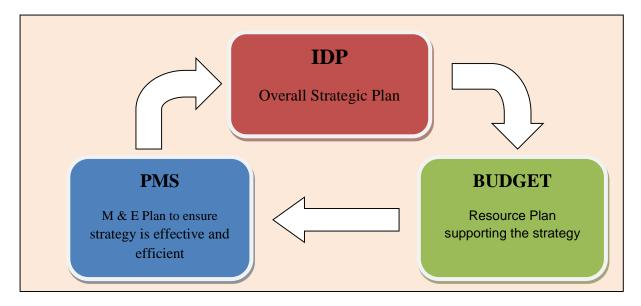
In terms of the Municipal Systems Act, municipalities are required to prepare organisational performance management system that must be linked to the IDP. Tremendous progress has been made with the process of aligning the IDP, Budget and Performance Management System (PMS). Every endeavour is made in the 2010-11 financial year to link and integrated these three processes to an even greater extent through the Process Plan. It should however, be noted that the PMS on its own requires an in-depth process comparable to that of the IDP.

Such PMS is tightly linked and guided by the IDP and Budget processes. The PMS process will address the following issues:

- Alignment of the PMS, Budget and IDP processes;
- Implementation of individual performance management system at managerial level.

The IDP, performance management systems (PMS) and budget are all components of one overall development planning and management system. The IDP sets out what the municipality aims to accomplish, how it will do this. The PMS enables the municipality to check to what extent it is achieving its aims. The budget provides the resources that the municipality will use to achieve its aims. As indicated earlier, every attempt has been made in this process plan to align the IDP and PMS formulation and/or review, and the budget preparation process.

The linkages of the three processes are summarized in the following diagram:



#### **1.4 Powers and Functions**

The Greater Tzaneen Municipality has the following powers and functions assigned to it in terms of section 84 (2) of the Local Government Municipal Structures Act, 1998 (Act No 117 of 1998):

facilities.• C• Development of local tourism.• E• Municipal planning.• E• Municipal public transport.(District)• Fe• Municipal public works relating to the municipality's functions.• E• Administer trading regulations.• Li• Administer billboards and display of advertisements in public areas.• D• Administer cemeteries, funeral parlours and crematoria.• D• Cleansing• D	ntrol of public nuisances. ntrol of undertakings that sell liquor to the public. ure the provision of facilities for the commodation, care and burial of animals. cing and fences. ensing of dogs. ensing and control of undertakings that sell food the public. minister and maintenance of local amenities. velopment and maintenance of local sport ilities.
<ul> <li>Refuse removal, refuse dumps disposal.</li> <li>Administer street trading</li> <li>R</li> </ul>	velop and administer markets. velopment and maintenance of municipal parks d recreation. gulate noise pollution reipt and allocation of grants made to the nicipality. vision of Electricity

#### 1.5. Basis for the IDP Review Process

#### **1.5.1 National Planning Context**

Greater Tzaneen Municipality take cognizance of the fundamental challenges facing the country as a whole and the electoral mandate for the next four years. The ruling party identified the following five priority areas:

- Creation of decent work and sustainable livelihoods;
- Education
- Health
- Rural development, food security and Land reform, and
- The fight against crime and corruption

Alignment of our national programmes and plans with our IDP becomes very important. Closer interact and cooperation between the three spheres of government is critical during the planning process.

#### **1.5.2 Provincial Planning Context**

After the April 2014 General Elections, Limpopo Provincial Government embarked on a process to align our growth and development direction to conform with the objectives and priorities of the manifesto of the ruling party.

TheLimpopo Development Plan was the developed to guide the provincial planning for the next five years The LDP contextualized ten priority areas as contained in the Medium Term Strategic Framework (MTSF) as follows:

- Ensuring more inclusive economic growth, decent work and sustainable livelihoods;
- Economic and social infrastructure;
- Rural Development, food security and land reform;
- Access to quality education;
- Improved health care;
- Fighting crime and corruption;
- Cohesive and sustainable communities;
- Creation of a better world and better Africa
- Sustainable resource management and use, and
- A developmental state, including improvement of public services

Consideration will have to be given to the above provincial LDP priorities throughout our IDP process.

#### **1.5.3 Local Planning Context**

At local level, a number of fundamental issues impact on the planning processes of the Greater Tzaneen Municipality. the municipality is informed by National Priorities. Provincial and District programmes such as NDP,New Growth Path, NSDP, LEGDPand District Growth and Development Plans are key plans to be considered by our municipality in the process of planning.

#### 1.5.4 IDP Structures, Roles and Responsibilities

Structure/ Stakeholder	Composition	Roles & Responsibilities
Executive Committee	Mayor, Portfolio Chairpersons and Directors	<ul> <li>Manage the drafting of the IDP, Budget and PMS Process Plan</li> <li>Co-ordinate the annual revision of the IDP, Budget and PMS in terms of section 34 of the Municipal Systems Act</li> <li>Monitoring of the IDP, Budget and PMS process.</li> <li>Assign responsibilities in this regard to the Municipal Manager</li> <li>Make recommendations to Council for the adoption and approval of the Draft and Final IDP and Budget.</li> </ul>
Council	All Councillors	<ul> <li>Final decision making structure on the IDP, Budget and PMS</li> <li>Consider and approve the IDP, Budget and PMS Process Plan</li> <li>Approval of the Reviewed IDP, Budget and SDBIP</li> <li>Monitors the conclusion of management performance agreements</li> </ul>
Municipal Manager	Municipal Manager	<ul> <li>Accounting Officer on the management of the IDP, Budget and PMS process</li> <li>Identify and appoint officials in charge of different roles.</li> <li>Ensure that the contents of the IDP, Budget and PMS satisfy the legal requirements and the requirements as stipulated by various legal statutes.</li> <li>Ensure that all relevant stakeholders are appropriately involved in the drafting of the IDP, Budget and PMS.</li> </ul>

Composition	Roles & Responsibilities
	<ul> <li>Submission of draft SDBIP to the Mayor within 14 days after approval</li> <li>The submission of the Annual Financial Statements to the AG within two months after the end of the Financial Year.</li> <li>Submission of the Draft and Final IDP to COGHSTA and Treasury within 10 days after approval</li> </ul>
IDP/ PMS officers	<ul> <li>Day to day management of the IDP and PMS process</li> <li>Ensure that the contents of the IDP and PMS satisfy the legal requirements and the requirements of the District Framework</li> <li>Consolidate inputs from various stakeholders to the IDP and PMS</li> <li>Provide secretariat and administrative support to all relevant meetings</li> </ul>
Municipal Manager Directors Managers IDP & PM Officers National and Provincial Departments	<ul> <li>Serve as a working committee of the IDP, Budget and PMS</li> <li>Ensure integration between the IDP, PMS and Budget by adhering to process plan</li> <li>Ensure alignment with Provincial Departments and District Municipality plans</li> </ul>
Mayor Executive Committee Members Councillors Management Traditional Authorities Ward Committees Representatives of organised Groups Sector Departments & Parastatals Mopani Distric Municipality	<ul> <li>Provide an organizational mechanism for discussion, negotiation and decision-making between the stakeholders inclusive of all spheres of governance;</li> <li>Ensure communication between all the stakeholder representatives inclusive of all spheres of governance and</li> <li>Monitor the performance of the planning and implementation process.</li> </ul>
Members of MPAC       All Ward Councillors	<ul> <li>To monitor the implementation of the IDP and Budget;</li> <li>To ensure accountability on non compliance</li> <li>Link the planning process to thir wards and assist the organisation of public consultation</li> </ul>
	IDP/ PMS officers         IDP/ PMS officers         IDP/ PMS officers         IDP/ PMS officers         Municipal Manager         Directors         Managers         IDP & PM Officers         National and Provincial         Departments         Mayor         Executive Committee         Members         Councillors         Management         Traditional Authorities         Ward Committees         Representatives of organised         Groups         Sector Departments &         Mopani Distric Municipality         Members of MPAC

#### **1.6. Process Overview**

#### 1.6.1 Phases of the IDP

Phase 0: Planning During Phase 0 of the IDP the municipality have to develop an IDP Process Plan that is in line with the District IDP Framework. All organizational arrangements for the development of the IDP should be put in place during this phase. **Phase 1: Analysis** The Analysis phase is aimed at establishing the current developmental status of the municipal area. This will be done by comparing community needs with statistical information that is available to be able to identify priority areas, jointly with the community. **Phase 2: Strategies** During the Strategies phase the developmental priorities identified during the analysis are used as the basis for developing a vision and a mission for the municipality. Thereafter strategic objectives and strategies are developed to ensure that the vision is achieved. **Phase 3: Projects** During the Projects phase projects are identified in line with the strategies developed during phase 2. These projects have to be prioritized. Phase 4: Integration

During the integration phase all sector plans and programmes are developed e.g. Spatial Development Framework. Only summaries of these sector plans are included in the IDP document.

#### Phase 5: Approval.

During the Approval phase of the IDP the IDP document has to be advertised for 21 days to enable all stakeholders and members of the public to give inputs. Thereafter the IDP has to be adopted by council before the start of the new fiscal year

Table 2: Phases of the IDP

#### 1.7. Mopani District Municipality IDP Framework for July 2017 – June 2018

IDP PHASES	TIME FRAMES
Preparatory phase	By the 31 <sup>st</sup> August 2017
Analysis Phase	By the 30 <sup>th</sup> September 2017
Strategies Phase	By the 31 <sup>st</sup> October 2017
Project Phase	By the 30 <sup>th</sup> November 2017
Integration Phase	By the 31 <sup>st</sup> January 2018
Approval Phase (Draft IDP/BUDGET)	By the 31 <sup>st</sup> Mach 2018
Approval Phase (Final IDP/ BUDGET)	By the 30 <sup>th</sup> May 2018

**Table 3**: Mopani District Municipality IDP Framework

#### 1.8. IDP, BUDGET PROCESS PLAN.

#### 1.8.1. IDP and Budget Time Table for July 2017 – June 2018

TARGET DATES	ACTIVITIES	CONVENER	STAKEHOLDERS
Planning Phase			
July - August	Development of the IDP, Budget and PMS Process Plan	IDP Office	IDP, Budget and PMS Offices
08 Aug 2017	IDP Steering Committee (Process Plan and Vision 2030)	MM	MM, Directors and Managers, Sector Departments
15 Aug 2017	Executive Committee (Process Plan and Vision 2030)	Mayor and EXCO	Mayor, EXCO, Speaker, Chief Whip, MM, Directors and Managers

TARGET DATES	ACTIVITIES	CONVENER	STAKEHOLDERS
17 Aug 2017	Briefing Councillors (Process Plan and Vision 2030)	Mayor and EXCO	Mayor, EXCO, Speaker, Chief Whip, MM, Directors and Managers, All Councillors.
24 Aug 2017	Rep Forum meeting (Process Plan)	Mayor and EXCO	Mayor, EXCO, Speaker, Chief Whip, All Councillors MM, Directors, Managers and external stakeholders, Sector Departments, Ward Committee Reps
28 Aug 2017	Finance Cluster meeting (Process Plan)	Cluster Chairperson and CORP	Finance Cluster Committee
31 Aug 2017	Table the Process Plan to Council	Mayor	Members of Council
	Analysis I		
July- August 2017	Ward needs analysis	Ward Cllrs	Community stakeholders
August 2017	Cluster meetings – Priority needs	Cluster Chairpersons	Cluster chairperson, Ward Cllrs and ward committee members)
04 Sep 2017	IDP Steering Committee (Analysis Phase)	MM	MM, Directors and Managers
12 Sep 2017	(Analysis Phase)	Mayor and EXCO	Mayor, EXCO, MM, Directors and Managers
20 Sep 2017	(Analysis Phase)	Mayor and EXCO	Mayor, EXCO, MM, Directors and Managers
22 Sep 2017	Rep Forum meeting (Analysis Phase presentation)	Mayor and EXCO	Mayor, EXCO, Speaker, Chief Whip, All Councillors MM, Directors, Managers and external stakeholders, Sector Departments, Ward Committee Reps
01.0 2017	Strategies		MM & Directors
01 Sep 2017 15 Sep 2017	Review Financial position Draft initial allocations to	CFO CFO	MM & Director MM & Director
14 Sep 2017	functions: Budget         IDP Steering Committee         (Preparation for the Strategic	MM	MM, Directors and Managers, Sector Departments
11-13 Oct 2017	Session) IDP/Budget/PMS Strategic Planning Session	Mayor and MM	Mayor, Speaker, EXCO, All Cllrs, MM, Directors, Managers and external stakeholders
16 Oct 2017	Start preparing draft budget and plans for the next 3 years	All Directors	MM, Directors and Managers
23 Oct 2017	IDP Steering Committee (Strategies Phase presentation)	MM	MM, Directors and Managers and Sector Departments
24 Oct 2017	Executive Committee (Strategies Phase presentation)	Mayor and EXCO	Mayor, EXCO, MM and Directors
24 Oct 2017	Briefing Councillors Strategies Phase presentation)	Mayor and EXCO	Mayor, EXCO, All Cllrs, MM, Directors and Managers
27 Oct 2017	Rep Forum meeting (Strategies Phase)	Mayor and EXCO	Mayor, EXCO, Speaker, Chief Whip, All Councillors MM, Directors, Managers and external stakeholders, Sector Departments.
	Project P		
TARGET DATES	ACTIVITIES	CONVENER All Directors	STAKEHOLDERS Directors, Managers and all
October 2017	Preparations and submission of 3		

TARGET DATES	ACTIVITIES	CONVENER	STAKEHOLDERS
13 Nov 2017	IDP Steering Committee (Project Phase – Internal projects)	MM	MM, Directors and Managers and Sector Departments.
21 Nov 2017	Executive Committee	Mayor and EXCO	Mayor, EXCO, MM and Directors
	(Project Phase – Internal projects)	1.4	
22 Nov 2017	Briefing Councillors (Project Phase-Internal Projects)	Mayor and EXCO	Mayor, EXCO and Councillors
12 Jan 2018	Submit 6 months actual figures to Directors	CFO	MM & Directors
19 Jan 2018	IDP Steering Committee (Project Phase- External Projects)	MM	MM, Directors and Managers and Sectors Departments
09Feb 2018	Budget Steering Committee meeting to Discuss 2017/18 Draft Budget and 2016/17 Adjustment Budget.	Chairperson of Budget Steering Committee	Budget Steering Committee
14 Feb 2018	Executive Committee (Project Phase – External projects)	Mayor and EXCO	Mayor, EXCO, MM and Directors
14 Feb 2018	Briefing Councillors (Project Phase-External Project)	Mayor and EXCO	Mayor, EXCO and Councillors
24-26 Jan 2018	*Adjustment Budget meetings with Directors and Managers *Draft Budget meetings with	CFO	Directors & Managers
1 E 1 2010	Directors and Managers		
1 Feb 2018	Submit Adjustment Budget Requests to CFO and MM for consideration	CFO (Manager Financial Services)	CFO & MM
05 Feb 2018	Finalise Adjustments, Discussed on Directors meeting	CFO	MM,CFO & Directors
06 February 2018	Present adjustments to be included in Adjustment Budget (Budget Steering Committee)	CFO	Mayor, Speaker, Finance Chairperson, MM & CFO
February 2018	Draft Adjustment Budget	CFO	Mayor, EXCO, MM and Directors
25-27 Jan 2018	Budget request submitted to Chief Financial Officer and MM	Directors	CFO
19 Feb 2018	Finalize detailed IDP projects, PMS and Sector plans for next 3 years.	CFO, Managers, Financial Services	MM, Directors & Managers
18 Feb 2018	Rep Forum meeting (Project Phase)	Mayor and EXCO	Mayor, EXCO, All Councillors, Senior officials, Sector Dept. NGO's, Ward Committees etc.
16 Feb 2018	Approval of adjustments by Budget Steering Committee	Budget Steering Committee	Budget Steering Committee
23 Feb 2018	*Finalise adjustment Budget Report and present to Budget steering committee	CFO (Manager Financial services & Rep	CFO
	*Submit Budget Requests to Budget Steering Committee. Finalise projects to be included in the Draft Budget		

TARGET DATES	ACTIVITIES	CONVENER	STAKEHOLDERS
22 Feb 2018	EXCO to Discuss Adjustment Budget	Cluster Chairperson	Finance Cluster Committee
28 Feb 2018	Finance cluster and Council to adopt Adjustment Budget	Mayor & EXCO	EXCO and All Councillors
	Integration		
TARGET DATES	ACTIVITIES	CONVENER	STAKEHOLDERS
07 March 2018	IDP Steering Committee (Integration Phase and Draft IDP)	MM	MM, Directors and Managers and Sector Departments
09 March 2018	Executive Committee meeting (Integration Phase and Draft IDP)	Mayor and EXCO	Mayor, EXCO, MM and Directors
09 March 2018	Briefing Councillors (Integration Phase and Draft IDP)	Mayor and EXCO	Mayor, EXCO, MM and Directors
15 March 2018	Present Draft Budget to Budget Steering Committee	CFO	Budget Steering Committee
20 March 2018	Finalise Draft Budget Report and Schedules	CFO, Manager Financial Services	CFO
17 March 2018	Rep Forum meeting (Integration and Draft IDP)	Mayor	Mayor, EXCO, Speaker, Chief Whip, All Councillors MM, Directors, Managers and external stakeholders, Sector Departments, Ward Committee Reps
21 Mar 2018	EXCO meeting (Integration and Draft IDP and Budget)	Cluster Chairperson and CORP	Finance Cluster Committe
	Approval I	Phase	
29 Mar 2018	Finance cluster & Council Adopts	Mayor and EXCO	EXCO and All Councillors
29 Wiai 2018	the Draft IDP & Budget	Mayor and EACO	EACO and An Councilions
April 2018	Public Participation	PPP, IDP & Budget	Community and Stakeholders
	On Draft IDP and Budget		
06 April 2018	Publish Preliminary Budget and Draft IDP in newspapers and make it available on Councils website	CFO	Communication
06 April 2018	Submit Draft IDP and Budget to National Treasury, Provincial Treasury, COGHSTA and Mopani District Municipality	CFO	National Treasury, Provincial Treasury, COGHSTA and Mopani District Municipality
10 May 2018	IDP Steering Committee (Final IDP and Budget)	MM	MM, Directors and Managers and Sector Departments
12 May 2018	Briefing EXCO and Councillors (Final IDP and Budget)	Mayor and EXCO	Mayor, EXCO, MM, Directors and Managers
16 May 2018	Representative Forum Meeting (Final IDP and Budget)	Mayor and EXCO	Mayor, EXCO, Speaker, Chief Whip, All Councillors MM, Directors, Managers and external stakeholders, Sector Departments, Ward Committee Reps
17 May 2018	Present final Budget to Budget Steering Committee	CFO	Budget Steering Committee
22 May 2018	EXCO (Submit Final IDP/Budget changes to finance Study Group for consideration	Cluster Chairperson and CORP	Finance Cluster Committee
31 May 2018	Finance cluster and Council to approve Final Budget and IDP	Mayor and EXCO	EXCO and All Councillors
05 June 2018	Publish final Budget and IDP in newspaper and Website	IDP, Communication	Communities

TARGET DATES	ACTIVITIES	CONVENER	STAKEHOLDERS
05 June 2018	Submit IDP and Budget to National Treasury, Provincial Treasury, DPLG and Mopani District Municipality	MM & CFO	IDP Officer and Budget Manager
T-11-4 IDD/D 1 -4			

 Table 4: IDP/Budget process plan 2018/ 2019 Review

#### 1.8.2 Performance Management Calendar for 2017/18

QTR	Activity	Due Date
1	Place current year SDBIP on the website	01-Jul
	Current year SDBIP Delivered to NT, PT & CoGHSTA	04-Jul
	B2B statistical report for June submitted to CoGTA	08-Jul
	Current Year SDBIP uploaded onto Electronic Reporting System	20-Jul
	4th Qtr Back to Basics Action Plan Report finalised	16-Jul
	4th Qtr SDBIP Reports due from Departments	28-Jul
	Individual Performance Reporting System Closure	28-Jul
	Annual Performance Agreements for MM & Directors signed	30-Jul
	4th Qtr Treasury KPI report submitted	30-Jul
	Annual Performance Agreements for MM & Directors on website	01-Aug
	Individual KPIs for Directors uploaded on Electronic Reporting System	04-Aug
	B2B statistical report for July submitted to CoGTA	10-Aug
	Back to Basics Action Plan revised and submitted to CoGHSTA	11-Aug
	Draft 4th Quarter SDBIP Report circulated to Directors	13-Aug
	SDBIP reporting for July closing	17-Aug
	Draft Annual Performance Report presented to Audit Committee	25-Aug
	4th Qtr SDBIP Report presented to Council	30-Aug
	Annual Performance Agreements for MM & Directors submitted to Council	30-Aug
	Annual Performance Report submitted to AG & COGHSTA	31-Aug
	B2B statistical report for Aug submitted to CoGTA	08-Sep
	Annual Performance Assessments (MM & Directors)	12-15 Sept
	SDBIP reporting for Aug closing	18-Sep
	Performance Management Framework Presented to LLF	22-Sep
	Annual Performance Report presented to Representative Forum	22-Sep
	Annual Employee Assessment report to Council	30-Sep
2	B2B statistical report for Sept submitted to CoGTA	10-Oct
	1st Qtr SDBIP Electronic reporting System closure	17-Oct
	1st Qtr Back to Basics Action Plan Report finalised	16-Oct
	SDBIP reporting for Sept closing	17-Oct
	Circulate Annual Report template to Directors	18-Oct
	1st Qtr Individual Performance Reporting System Closure	20-Oct
	1st Qtr Treasury KPI report submitted	30-Oct

	SDBIP reporting for Oct closing	16-Nov
	1st Quarter Informal assessments: MM assessing Directors	17-Nov
	B2B statistical report for Oct submitted to CoGTA	10-Nov
	Departmental Annual Report inputs submitted to PMO	15-Nov
	1st Quarter SDBIP Report to Council	30-Nov
	1st Quarter SDBIP Report to Rep Forum	04-Dec
	Draft Annual Report circulated to Directors for final inputs	10-Dec
	B2B statistical report for Nov submitted to CoGTA	08-Dec
	SDBIP reporting for Nov closing	18-Dec
3	B2B statistical report for Dec submitted to CoGTA	10-Jan
	Draft Annual Report ready for Audit Committee	12-Jan
	SDBIP reporting for Dec closing	17-Jan
	2nd Qtr SDBIP Electronic Reporting System Closure	18-Jan
	2nd Qtr Back to Basics Action Plan Report finalised	18-Jan
	2nd Qtr Individual Performance Reporting System Closure	22-Jan
	Mid-year Performance Report (SDBIP) to Council & COGHSTA, AG, PT &	25 X
	OP Deeft Annual Banant to Council	25-Jan
	Draft Annual Report to Council	31-Jan
	IDP, Budget and SDBIP adjustments finalised in IDP/Budget/PMS Steering	21 1
	Committee	31-Jan
	2nd Qtr Treasury KPI report submitted	31-Jan
	Annual Report on Website & circulated to public	05-Feb
	Annual Report submitted to COGHSTA, AG, PT & MDM	07-Feb
	Advertise Draft Annual Report for public comments	07-Feb
	B2B statistical report for Jan submitted to CoGTA	09-Feb
	Adjustments to SDBIP completed	12-Feb
	Mid-year Performance Assessments (MM & Directors)	14-16 Feb
	SDBIP reporting for Jan closing	16-Feb
	Mid-year Performance Report to REP Forum	18-Feb
	Mid-year Employee Assessment report to Council	28-Feb
	Mid-year 2nd Qtr SDBIP Report to Council	28-Feb
	Mid-year Performance Report on website (Sect 72)	28-Feb
	Adjusted SDBIP to Council along with budget	28-Feb
	Adjusted SDBIP advertised & circulated to Clusters for the public to note	07-Mar
	B2B statistical report for Feb submitted to CoGTA	09-Mar
	Performance Management Framework Revised & submitted to IDP	16-Mar
	SDBIP reporting for Feb closing	19-Mar
	Oversight Report on Final Annual Report to Council	31-Mar
4	Annual Report & Oversight report to COGHSTA, AG & PT	07-Apr
	Annual Report & Oversight report placed on website	07-Apr
	B2B statistical report for Mar submitted to CoGTA	10-Apr

3rd Qtr Individual Performance Reporting System Closure	17-Apr
SDBIP reporting for Mar closing	18-Apr
3rd Qtr Back to Basics Action Plan Report finalised	18-Apr
3rd Qtr SDBIP Electronic Reporting System Closure	20-Apr
3rd Qtr Treasury KPI report submitted	2017/04/31
3rd Quarter Informal Employee Assessment: MM to assess Directors	10-May
B2B statistical report for April submitted to CoGTA	10-May
SDBIP reporting for Apr closing	16-May
3rd Quarter SDBIP to Council	31-May
Draft SDBIP ready (submitted to Council with final budget)	31-May
3rd Quarter Performance Report to REP Forum	05-Jun
B2B statistical report for May submitted to CoGTA	08-Jun
Draft Performance Agreements to Mayor	15-Jun
Final Draft SDBIP submitted to Mayor for approval	15-Jun
SDBIP reporting for May closing	18-Jun
SDBIP (next financial year) approved by Mayor	29-Jun

 Table 5: Performance Management process Plan 2017/2018

#### 1.9. Implimentation of the IDP, Budget and PMS Process Plan for 2016/17

The Process Plan did not unfold as initially adopted by Council in August 2016. The main challenges remained the postponement of meetings due to inavailbilty of key stakeholders. The other important issue to note was the election of new Council on 3 August 2016. This process further delayed the implementation of the Strategies phase particularly the Strategic Planning session that only took place in December as opposed to October. The Budget processes were also delayed due to the late conclusion of the subsequent project phase. The PMS was however implemented as planned except to the issues raised above. However we have been able to table the draft IDP before end of March 2016 as required by legislation.

The summary of implementation key timeframe is as follows:

IDP Phases	Planned Date	Implimented Date
Preparatory phase	By the 30 <sup>st</sup> August 2016	30 <sup>th</sup> August 2016
Analysis Phase	By the 22 <sup>nd</sup> September 2016	06 <sup>th</sup> October 2016
Strategies Phase	By the 29 <sup>th</sup> October 2016	06 <sup>th</sup> February 2017
Project Phase	By the 28 <sup>th</sup> February 2017	24 <sup>th</sup> March 2017
Integration Phase	By the 09 <sup>st</sup> March 2017	24 <sup>th</sup> March 2017
Approval Phase (Draft IDP/BUDGET)	By the 22 <sup>nd</sup> Mach 2017	31 <sup>st</sup> March 2017
Approval Phase (Final IDP/ BUDGET)	By the 25 <sup>th</sup> May 2017	25 <sup>th</sup> May 2017

#### **1.9.1 Public Participation Outcome**

The 2016/17 Public Participation unfolded as follows: After the adoption of the Draft IDP and Budget on the 31<sup>st</sup> of March 2016, the draft was placed on our website for public comments. The Public participation programme was advertised in the media which invited communities to come to the community engagement meetings. Our municipality has done Public participation in all the 35 wards. Interested groups also commented by writing letters to the Office of the Speaker through the IDP Office. The public participations highlighted the following top needs:

- Water
- Grading of Internal streets and streets to graveyards
- Borehole installations and refurbishments
- Grading and maintenance of sports and recreation facilities
- Renovations of schools
- Street lights and strategic lights
- Apollo lights
- Electricity post connections and new extensions.
- Repairs and maintenance of roads and electricity.

The community inputs were taken into account when finalising the IDP and Budget. Most of the comments were raised as new needs and have been captured into the IDP section of community needs. The budget was revised into includes major inputs such Apollo lights, Repairs and Maintenance, Disaster Recovery equipment, EPWP etc. Our services Departments have resume with catering for requests which are operational.

#### **1.10. External Institutional Arrangements for the IDP Process**

#### 1.10.1 District IDP Representative Forum and Planning Forum

Greater Tzaneen Municipality will attend the District IDP Representative Forum meetings in order to ensure the alignment of its processes, Spatial Development Framework and Strategies with that of Mopani District Municipality.

#### 1.10.2 Provincial Planning Forum

Greater Tzaneen Municipality will attend the Provincial Planning Forum meetings in order to ensure the alignment of its processes, Spatial Development Framework and Strategies with that of the Province.

#### 1.12. MEC COMMENTS FOR FINAL IDP 2016/2017

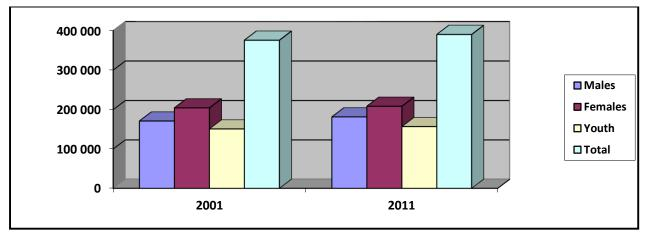
The Integrated Development Plans for all Municipalities in Limpopo was assessed by the MEC of Cooperative Governance Human Settlements and Traditional Affairs. The assessment report indicated a High rating on Assessmentas well as Alignment with SDBIP. The Overall rating is therefore High. This means that our IDP is prepared accoding to the relevant format and processes as outlined by various legislations. However the challenge remains aligning the Budget to the IDP, more especially on the Operational Budget. This is the issue that must be resolved 100% as Municipal Standard Charts of Acccounts will deman this.

#### 2. MUNICIPAL PROFILE

#### SITUATIONAL ANALYSIS

#### 2.1 Population of the Greater Tzaneen Municipality

According to the South African Statistics Census 2011, the Greater Tzaneen Municipality has increased its population from 375 588 to 390, 095 (an increase of 14 504) comprising of 181 558 males (Census 2001, 171 119) and 208 536 females (Census 2001, 204 469). Females still outnumber males as they comprise 53% of the population (54% during Census 2001). Young people between the ages of 14 - 35 constitute 40% (156 900) of the total population of the municipality. It must also be noted that the Community Survey 2016 concluded that the population stands at 416 488. The slow growth maybe attributed to various factors such as migration, birth and death rates, etc. the tables below indicates the population statistics in terms of Census 2011



Graph 1: GTM Population

(Source: Stats SA 2011 Census)

Households

# Voting District and Ward no **Population**

#### 2.2 Population and households per ward

voting District and ward no	ropulation	nousenorus
93303001: Ward 1	11 459	3 271
93303002: Ward 2	10 455	2 830
93303003: Ward 3	11 335	3 119
93303004: Ward 4	11 364	3 111
93303005: Ward 5	13 526	3 429
93303006: Ward 6	10 253	2 743
93303007: Ward 7	10 781	2 792
93303008: Ward 8	9 062	2 187
93303009: Ward 9	17 930	4 175
93303010: Ward 10	6 246	1 476
93303011: Ward 11	7 719	2 096
93303012: Ward 12	11 228	2 721
93303013: Ward 13	13 239	4 551
93303014: Ward 14	13 831	5 925
93303015: Ward 15	6 053	1 979
93303016: Ward 16	17 609	6 385
93303017: Ward 17	12 936	3 679
93303018: Ward 18	12 765	3 384
93303019: Ward 19	8 319	2 229
93303020: Ward 20	12 050	3 248
93303021: Ward 21	14 356	4 077

Voting District and Ward no	Population	Households
93303022: Ward 22	9 123	2 487
93303023: Ward 23	9 174	2 716
93303024: Ward 24	10 368	2 849
93303025: Ward 25	11 573	3 381
93303026: Ward 26	9 441	2 613
93303027: Ward 27	11 563	3 047
93303028: Ward 28	11 253	2 944
93303029: Ward 29	15 588	4 268
93303030: Ward 30	7 124	1 695
93303031: Ward 31	12 080	3 169
93303032: Ward 32	12 163	3 125
93303033: Ward 33	16 046	4 097
93303034: Ward 34	12 079	3 129
93303035: Ward 35	Not yet aggregated	Not yet aggregated
TOTAL 35	TOTAL 390 095	TOTAL 108 926

 Table 7:Population and Households per ward GTM
 Source: Stats SA (Census 2011)

It is evident from the table that population statiscs for Ward 35 is not shown. This is because Ward 35 has just been re-demarcated in 2016. The Community Survey could aggregate to Ward level.

#### 2.3 Statistics per Languages GTM

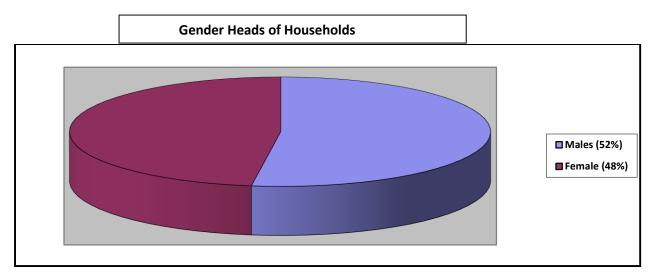
The following are the languages found in the Greater Tzaneen Municipality according to the 2011 Census:

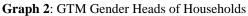
Language	Total no. of people
Afrikaans	10,063
English	6, 129
IsiNdebele	946
IsiXhosa	384
IsiZulu	1,713
Sepedi	179, 572
Sesotho	16, 815
Setswana	972
Sign Language	600
SiSwati	658
TshiVenda	1, 675
Xitsonga	159, 074
Other	9,964
Not applicable	1, 529
Grand Total	390, 092

**Table 8**:Statistics per Languages GTM**Source**: Stats SA (Census 2011)

#### 2.4 Heads of Households

The graph below represents the gender heads of households within the municipality. According to the Statistics South Africa Census 2011, the municipality comprises of 108 926 households (Stats Census 2001, 89,831) this represents an increase of 19 092. Males constitute 56,884 of heads of households whereas female constitute 52 052. The above information shows a shift of gender heads of households to males from females.

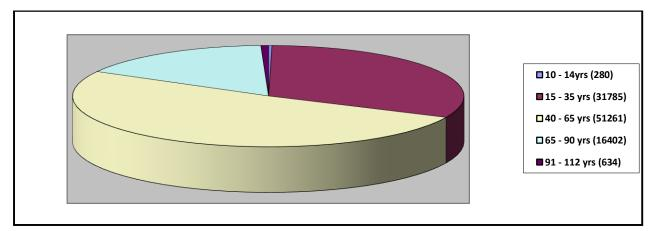


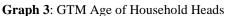


Source: Stats SA Census 2011

#### 2.5 Age of Households Heads

Greater Tzaneen Municipality has a worrying trend of households headed by orphans (10 - 14 years) and older people (90 - 112 years). The graph below represents statistical information of heads of households according to different age's brackets:

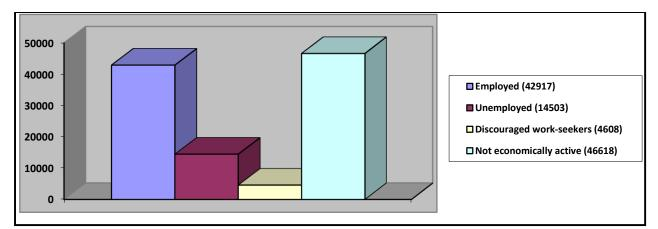


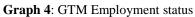




#### 2.6 Employment Status

The employment status within Greater Tzaneen Municipality according to the Stats SA Census 2011 shows a not impressive situation. We still have the majority of our people in our households comprising of the unemployed, discouraged work-seekers and those who are not economically active. Our LED strategy and other related programmes should begin to be geared towards decreasing these figures through the creation of decent work for our people.





(Source: Stats SA Census 2011)

#### 2.7 Individual Monthly Income levels

The figure below show that 160 254 individuals, who makes 41% of the total population in the municipality do not have any source of income. While the rest of the individuals do have sources of income, 45% of them earn an income below the minimum living levels, that is R 9,600 per annum or lower than R 1,600.00 as defined by Statistics South Africa. This then requires concerted and integrated efforts by the municipality to create decent work and sustainable livelihoods for the people. It is also worth noting that only 0.2% of individuals earn above R50, 000 per annum within our municipality.

Individual monthly income level	Total	
No Income	160 254	
R 1 - R 400	105 823	
R 401 - R 800	15 004	
R 801 – R 1, 600	56 634	
R 1 601 – R 3 200	15 148	
R 3 201 – R 6 400	8 057	
R 6 401 – R 12 800	7 793	
R 12 801 – R 25 600	5 779	
R 25 601 - R 51 200	1 507	
R 51 201 – R 102 400	367	
R 102 401 – R 204 800	226	
R 204 401 or more	190	
Unspecified	11 785	
Not applicable	1 529	
Total	390 095	

Table 9: GTM Income Levels

(Source: Stats SA 2011 Census)

#### 2.8 Annual Household Income

Household Annual income level	Total Households	
No Income	14 573	
R 1 - R 4800	7 647	
R 4801 - R 9 600	12 995	
R 9 601 – R 19 600	27 206	
R 19 601 – R 38 200	23 922	
R 38 201 – R 76 400	9 614	
R 76 401 – R 153 800	5 474	
R 153 801 – R 307 600	4 227	
R 307 601 - R 614 400	2 285	
R 614 001 – R 1 228 800	594	
R 1 228 801 – R 2 457 600	200	
R 2 457 601 or more	188	
Unspecified	1	
Not applicable	1 529	
Total	108 926	

#### Table 10: GTM Household Annual Income

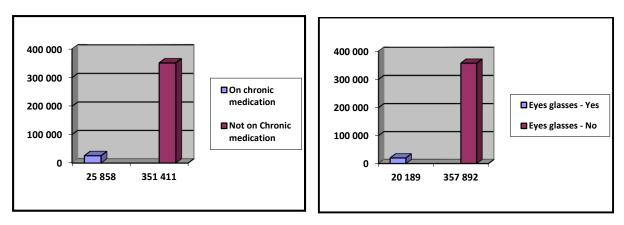
(Source: Stats SA 2011 Census)

The Table 10 above show that 14 573 households, who makes 4% of the total households in the municipality do not have any source of income. The majority of employed households (about 10%) earn between R 9 601 - R 19 600. This then requires that our planning and programmes should respond to the 4% of our households who do not have any source of income. It is also worth noting that only 0.5% of households earn above R1, 000, 000 per annum within our municipality.

#### 2.9 Disability Prevalence

#### (a) Persons: Chronic medication

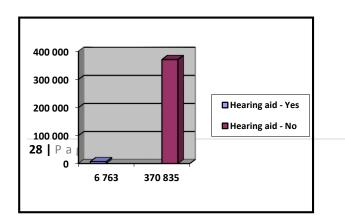


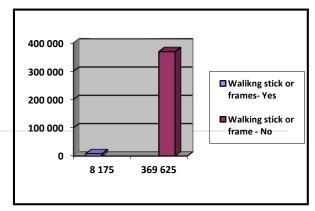


(c) Persons: Hearing aid

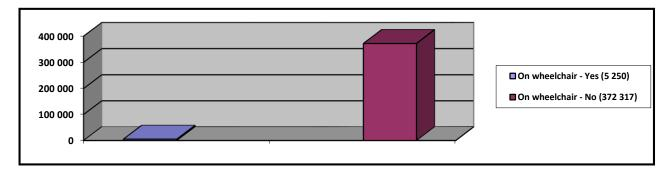
(d) Persons: Walking stick or

frame

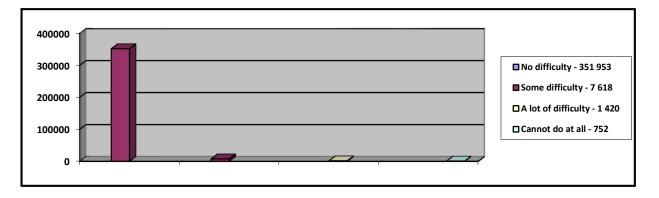




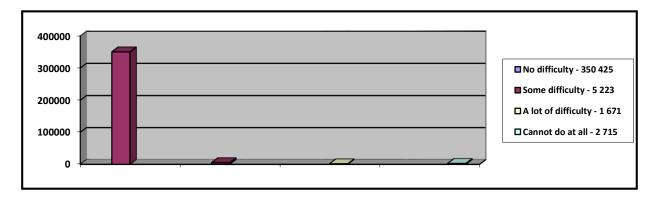
#### (e) Persons: On wheelchair



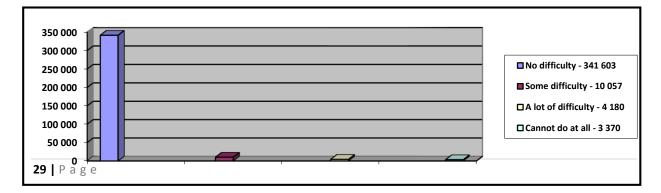
#### (f) Persons: Hearing



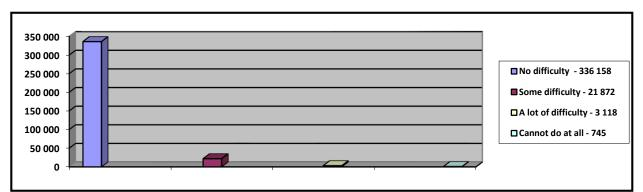
#### (g) Persons: Communication



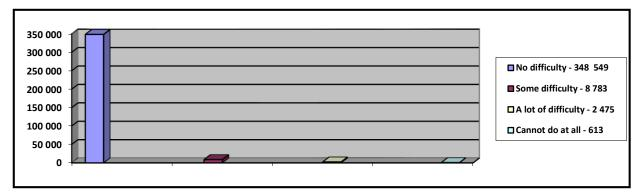
#### (h) Persons: Concentrating

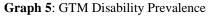


#### (i) Persons: Seeing



(j) Persons: Walking or climbing stairs





(Source: Stats SA 2011 Census)

The above graph illustrates the local disability prevalence within the municipality. People with disabilities have often been overlooked during planning processes of government at all levels. These graphs clearly demonstrate the fact that we have people with various disabilities with the municipality. This then requires the municipality to put a special focus to mainstream this section of the community in all planning and budgeting processes.

#### 2.10 Highest Educational Level

This results below illustrates a decline of education after Grade 12/Std 10 within the municipality. Access to higher education remains a challenge not only locally, but nationally as well. The large number of people with no schooling must be a course for concern within the municipality.

Therefore our planning must seek to address and respond to these realities through interaction with the local Further Education and Training institutions within and without the municipality and the department of education.

Highest Educational Level	Figure
Grade 0	13 038
Grade 1/Sub A	11 383
Grade 2/Sub B	11 374
Grade 3/Std 1/ABET 1 Khari Gude	12 685
Grade 4/Std 2	13 949
Grade 5/Std 3/ABET 2	14 628
Grade 6/Std 4	14 705
Grade 7/Std 5/ABET 3	18 885
Grade 8/Std 6/Form 1	24 818
Grade 9/Std 7/Form 2/ABET 4	24 518
Grade 10/Std 8/Form 3	31 688
Grade 11/Std 9/Form 4	31 847
Grade 12/Std 10/Form 5	51 433
NTC I /N1 /NIC /V Level 2	540
NTCII /N2 /NIC /V Level 3	472
NTC III /N3 /NIC /V Level 4	450
N4 /NTC 4	325
N5 /NTC5	231
N6 /NTC 6	544
Certificate with less than Grade 12/Std 10	367
Diploma with less than Grade 12 /Std 10	380
Certificate with Grade 12/ Std 10	3 450
Diploma with Grade 12/Std 10	4 322
Higher Diploma	3 841
Post Higher Diploma Masters/Doctoral Diploma	628
Bachelors Degree	2 638
Bachelors Degree and Post graduate Diploma	948
Honours Degree	1 375
Higher Degree Masters/Phd	673
No schooling	44 075
No schooling Table 11: GTM Highest Educational Level	(Source: Stats SA Census 2011

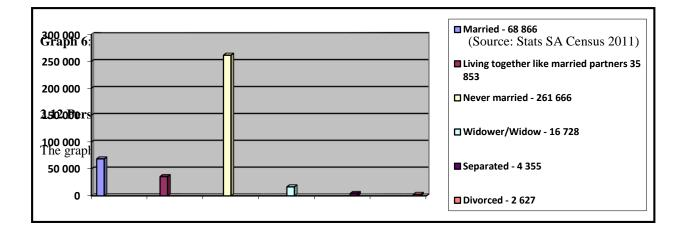
 Table 11: GTM Highest Educational Level

(Source: Stats SA Census 2011

#### 2.11 Marital Status

The graph below shows a worrying trend of people living together like married partners and those who never

Married





Graph 7: GTM Self Care info

(Source: Stats SA Census 2011)

#### 1. MUNICIPAL PRIORITIES

The IDP and Prioritization Committee through Council provide the development paradigm that promotes economic development, environmental sustainability and poverty eradication. It is also the foundation for Capital expenditure allocation in the Municipality. The Greater Tzaneen Municipality has the following priorities in order to make service delivery to the communities:

- 1. LED Support
- 2. Land Acquistion
- **3.** Township Establishment
- 4. Roads & Stormwater
- **5.** Electricity Capacity
- **6.** Low Level bridges
- 7. IT Equipment
- **8.** Furniture and Equipment
- 9. Renewal Repairs and Maintenance
- 10. Sport and Recreation Facilities
- **11.** Apollo and Streetlights
- **12.** Buildings, Ablution Facilities

#### **KPA 1: SPATIAL RATIONALE**

#### 2. SPATIAL ANALYSIS

#### LEGISLATIVE FRAMEWORK

The Spatial Planning and Land Use Management Act, 2013 (Act 16 of 2013) came into operation on 1 July 2015 as well as the regulations, Land use Management and General Matters. From hereafter abbreviated as "SPLUMA". The Act replaces the plethora of planning legislations viz.

- Physical Planning Act,
- Development Foundation Act, 1985,
- Less Formal Township Development Act, etc.

The objective of SPLUMA is:

"To provide a framework for spatial planning and land use management in the Republic; to specify the relationship between the spatial planning and the land use management system and other kinds of planning; to provide for the inclusive, developmental, equitable and efficient spatial planning at the different spheres of government; to provide a framework for the monitoring, coordination and review of the spatial planning and land use management system; to provide a framework for policies, principles, norms and standards for spatial development planning and land use management; to address past spatial and regulatory imbalances; to promote greater consistency and uniformity in the application procedures and decision-making by authorities responsible for land use decisions and development applications; to provide for the establishment, functions and operations of Municipal Planning Tribunals; to provide for the facilitation and enforcement of land use and development measures; and to provide for matters connected therewith".

To date the Municipality has made significant stride in streamlining the process leading towards full implementation of via." SPLUMA":

- The Bylaw has now been gazetted on the 25<sup>th</sup> August 2017.
- Delegation resolution was adopted by Council October, 2015 to deal with category 2 applications as alluded I SPLUMA.
- Resolution to establish a Municipal Planning Tribunal has also been passed by council, Council Resolution B98.
- The Municipality has undergone the process of preparing its Spatial Development Framework, which was adopted by council on the 1<sup>st</sup> September 2017.

Clearly from the objectives elaborated in the preceding paragraph, it is evident that the legislation seeks to address the historical imbalances in areas *of racial inequality, segregation and unsustainable settlement patterns.* 

The Guidelines also provide for establishment of a "Spatial Development Forum", which primary objective is to ensure comprehensive participation of all stakeholders in Land Development matters.

#### 2.1. Purpose of Spatial Analysis

The purpose of the spatial analysis is to ensure that the municipality's spatial strategies and land-use management decisions are based on a general awareness of:

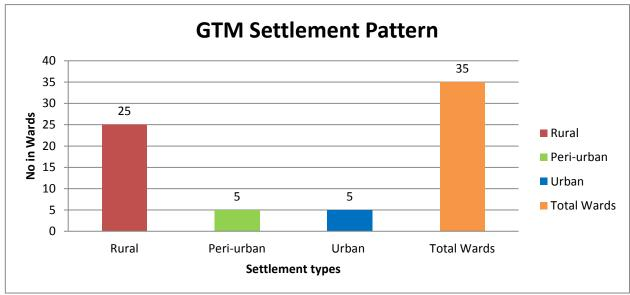
- Spatial constraints, problems, opportunities, trends and patterns;
- The necessity for spatial restructuring;
- The need for land reform; and
- The spatial dimension of development issues.
- To review the targets and access progress made pertaining to backlogs.

• Align the policy prescript to those of Province and National

#### Spatial challenges with regard to Land Use Management Tools

The municipality is facing various challenges with regard to the LUMS tools. Our SDF has been adopted by Council; which gives a spatial guidelines, policies and principles which guide decision making and actions indicating where physical development should or not occur as well as the desired spatial form of GTM. The spatial guidelines will be able to assist in dealing with challenges with regard to the Land Use Management systems which includes the following:

• The land use management tool or land use scheme will be done in the 2017/18 financial year.



2.2. Settlement Patterns and Development

GTM Settlement Pattern (Source: GTM Spatial Development Framework)

#### **Challenges for Settlement and Development**

- The settlement patterns are highly rural
- Unequal distribution of services
- Poor levels of infrastructure in rural areas.
- Land and environmental degradation due to soil erosion caused by over grazing and deforestation
- Unemployment
- High crime rate
- Emigration
- Underdevelopment
- Lack of Poverty alleviation projects
- Lack of economic development
- Poor levels of infrastructure
- Land invasions
- Occupation of grazing land
- Inadequate provision for distribution centres and storage facilities.

#### 2.3. Informal Settlements and Land Invasions

Nine (9) areas were identified as informal settlements in the jurisdiction of the Greater Tzaneen Municipality, according to the pre-feasibility study conducted by the Housing Development Agency (HDA) survey in 2013. The respective areas are the following;

- Mokgolobotho
- Mapolankeng
- Burgersdorp Extension
- Pulaneng
- Gavaza Extension
- Mbambamencisi
- Mohlaba Cross
- Kuwait
- Nkambako

Nkambako general plan has been approved by the Minister of Department of Rural Development & Land Reform.

The Housing Development Agency recommended that GTM Council approves the future upgrading of 8 of the 9 informal settlements (Mogkolobotho, Mapolankeng, Burgersdorp Extension, Nkambako, Pulaneng, Kuwait, Gavaza Extension and Mbambamencisi).

#### Challenges

- Deeply rural
- Lack of access roads
- There are no internal streets
- Sporadic building of shacks
- No space to build amenities like schools, clinics, community hall, sports facilities

#### 2.4. Land invasions on state land under Traditional Council.

There is a mushroom of land invasions. People invade land which is not occupied. Most of the land fall within the jurisdiction of the state under the trust of Traditional leaders. Some of these areas are wet land, some earmarked for business development.

Other illegal occupations identified by the Greater Tzaneen Municipality took place at the following areas;

- Morokolotsi, near the atchar processing firm
- Dan Extension 2
- Runnymede and
- Lenyenye, adjacent to the Lydenburg road
- Tzaneen Ext 11 (Talana)
- Mafarana-Lydenburg road
- Burgersdorp
- Lefare Extension
- Khopo Extension

• N'wamintwa's Location

#### Challenges

- Wetlands
- Flood lines
- Lack of electricity and water
- Criminal activities
- Difficulty and high cost of formalisation

#### 2.5. Opportunities (i.e. Land availability of the Municipality)

The following are spatial opportunities existing within the municipality:

#### 2.5.1 Capital Investment Framework

The compilation of a capital investment framework for the implementation of the Spatial Development Framework is comprised of the following cost components:

- Purchase of Land
- Geotechnical and Land Survey
- Environmental Impact Assessment
- Township Establishment
- Legal Work
- Rehabilitation, revitalisation and improvements of infrastructure
- Development of community libraries
- Upgrading of electricity stations

The capital investment framework has been extended to include the provision of infrastructural services. The costs to this component are extremely variable as proximity and capacity of bulk services and the level of services impact on the end cost per unit. Refer to GTM SDF 2017 - 2022.

#### 2.5.2 Land vacancy

- The municipality has a lot of vacant land on state land under Traditional Council custodianship which could be used for development
- The municipality must work together with the Traditional leaders to utilise the land
- High vacancy rate of land attracts illegal occupation and breeds opportunity of crimes

#### 2.5.3 Migration

• The municipality has been experiencing migration pattern which is a good sign in terms of availability of labour

### 2.5.4 Planned Bulk Infrastructure

The Mopani District Municipality National Council of provinces Report of 10 September 2014 identified a number of planned bulk infrastructure projects that are on tender and those that have already started and reached a certain level in terms of progress. These bulk infrastructure projects are the following;

- Joppie Mawa bulk water supply
- Lephephane bulk water supply
- Mopani Rural Household sanitation phase 5 (Greater Tzaneen and Giyani Municipalities)
- Upgrading of Nkowankowa sewage works
- Lenyenye sewage plant
- Municipal building (Tzaneen)

# 2.5.5 Private sector investments

• The private sector has been responding well by investing within our area through the development of shopping malls in town and rural areas

# 2.5.6 Provision of planned integrated human settlements

Greater Tzaneen municipality is spearheading the provision of planned integrated human settlements such as;

- Tzaneen extension 78 (Proclaimed)
- Tzaneen extension 69
- Tzaneen extension 88
- Tzaneen extension 100
- Tzaneen extension 98
- Tzaneen extension 103 (Proclaimed)
- Township Establishment On Portions 6, 292, 293 and 398 of The Farm Pusela 555-Lt And Portions 9, 37 And 38 Of The Farm Hamawasha 552-Lt: Proposed Tzaneen Extension 105

# 2.5.7 Basic planning of arterial and provincial roads

- Both the national and provincial departments of roads and transport are busy with improvement of strategic roads within our municipality. The Mopani district Municipality's National council of Provinces report of 10 September 2014 listed a number of arterial roads that have been identified for future upgrades as follows;
- Agatha Street (Only investigations concluded)
- Claude Wheatly (Completed)
- Mafarana to Sedan Tar (6km) (Completed)
- Thapane to Moruji Tar (Completed)
- Sapekoe drive (Only investigations concluded)
- Bankuna street (Only investigations concluded)

### 2.6 Land use management tools

Regulations and policies are primary tools for land-use and development management.

- Spatial Development Frameworks
- IDP
- Tzaneen Town Planning Scheme 2000
- Spatial Planning and Land Use Management By-law of Greater Tzaneen Municipality, 2017
- Spatial Planning and Land Use Management Act, 2013

### Land Claims

The following communities has lodged various land claims.

- Kgatle community
- Berlyn Community
- Bathlabine BaMogoboya Land claim (Phase 1)
- Bathlabine BaMogoboya Land claim (Phase 2)
- Bathlabine BaMogoboya Land claim (Phase 3)
- Bathlabine BaMogoboya Land claim (Phase 4)
- Maitjene Community
- Maitjene Community (Phase 2)
- Bakgaga Ba Maake Tribe (Phase1)
- Valoyi Traditional Authority (Phase 1)
- Mapaana Community
- Letsoalo SM

### 2.7 Degradation of the Natural resources.

The Greater Tzaneen Municipalities has a variety of natural resources in the form of fauna and flora. Water remains the source of life and is obtained from various catchment areas. There are plenty of fish which are found in both the dams and rivers. Haenertsburg boast a large number of species which attract tourists. The Mopani trees are also found in some areas within our jurisdictions. If these natural resources are not cared for the following challenges will be prevalent.

#### Challenges

- Fish in danger due to the recent drought.
- Water is being depleted.
- Environmental impact of underground water
- Lack of precious metals.
- Endangered species around Haenertsburg area.

#### 2.8 Growth points

According to the Mopani Spatial Development perspective (2007) a Growth Point is a town/village where some form of economic, social and institutional activities and substantial number of people is usually found. These growth points seem to have a natural growth potential, but do not develop to their full potential due to the fact that capital investments are made on an ad hoc basis without any long term strategy for the area as a whole.

The GTM Spatial Development Framework (2017 - 2022) identified the following growth points of G.T.M

Traditional Authorities land-Southern area:

- Mohlaba Cross/Sasekani
- Mulati Village
- Galedikela Village
- Kgampakga and Mangweni Village
- Petanenge
- Mokotlo Village
- Burgersdorp/Ramalema/Sunnyside/Myakayaka area
- Mogoboya/Longvalley/Craighead Villages
- Dan Extension/Nkowankowa
- Letsitele

Traditional Authorities' land-Northern area:

- Jokong village
- Semarela/Seopeng Villages
- Botludi Village
- Runnymede and Serolorolo
- Lwandlamuni/Fofoza/Nwamitwa/Mandhlakazi villages

The Demacon Market studies of 2010 identified nodal growth points on the eastern part of G.T.M with economic potential as follows;

- Tzaneen
- Nkowankowa
- Dan and
- Lenyenye

2.9 Hierarchy of settlements (i.e. PGP, DGP, LSC or 1<sup>st</sup> to 5<sup>th</sup> order settlements within municipal area)

The proposed settlement hierarchy is as follows:

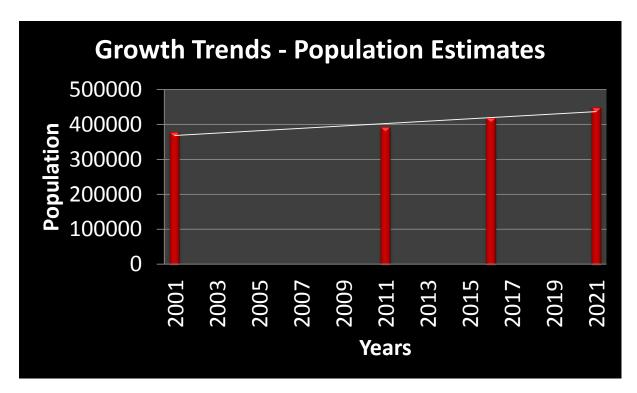
First order Settlements (Growth Points) - which are further divided into three categories, viz.:

- Provincial growth point (PGP);
- District growth point (DGP); and
- Municipal growth point (MGP).
- Second Order Settlements (Population Concentration Points)
- Third Order Settlements (Local Service Points)
- Fourth Order Settlements (Village Service Areas)
- Fifth order Settlements (Remaining Service Areas)

	Development Area	Designation	Affected Towns & Villages	Function	Development Focus
1.	1st Order Growth Points: High Potential for development. Have sizeable economic Sector providing jobs. Has regional function and large number of social and institutional facilities. High population	Tzaneen (Provincial Growth Point	Tzaneen	Residential, business, industries, institutional	To sustain the area as primary development area through receiving first priority for provision and encouragement of residential, formal business, industrial, infrastructural, social and economic development. Acquisition of land and township establishment to timeously provide for serviced sites. Transfer of Portion 292 and 293, Pusela 555-LT from Dept. of Public Works priority to provide for social housing and to prevent the illegal occupation of vacant land, especially river beds. Adams farm (Tzaneen Ext 78) as integrated human settlement development. First priority for tourism development (Tzaneen Dam, Tourist Information Centre. Construction of Provincial by-pass road to receive priority.
2.		Nkowankowa Lenyenye (District Growth Point)	Nkowankowa, Dan, Mokgolobotho, Mohlaba Headkraal, Petanenge, Lenyenye, Sasekani, Mohlaba, Moime	Residential, business, industries, institutional	TobecometheprimaryTobecometheprimarydevelopment areawhich attractspeople from the region or beyond,throughthecreationof aconduciveenvironmentforbusiness,industrialandinstitutional development.Unlockingthedevelopmentpotential of the towns to attractinvestors and retain spending.Acquisition of land and townshipestablishmentestablishmenttotimeouslyprovide for serviced sites.Prevention of illegal settlement.Firstpriority toprovide andencourageresidential,formalbusiness,industrial,infrastructural,socialandeconomic development.Revival of Bindzulani centre andthe Nkowankowa industrial area.Formalizationofinformalsettlementsandpreventionof

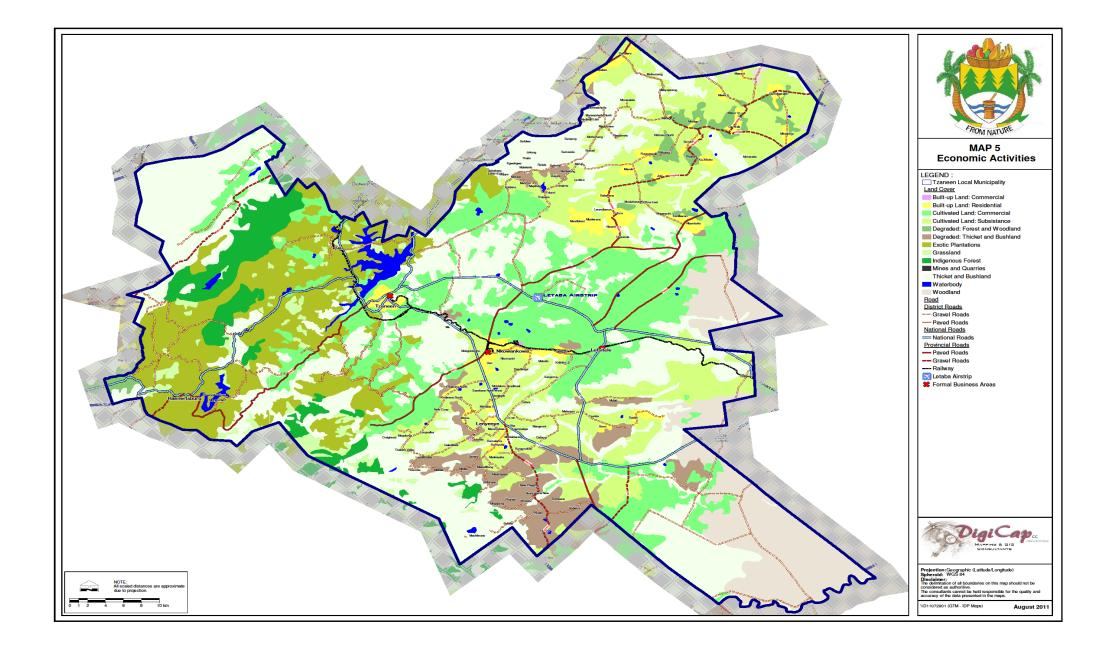
				First priority for provision of a cemetery at Lenyenye and Nkowankowa extension. Upgrading of R36 of high priority.
3.	Burgersdorp (Municipal Growth Point)	Burgersdorp, Maake, Gabaza, Ramalema, Rita, Myakayaka, Makhwibidung, Co-op, Matselapata, Shiluvane.	Residential, business, industries, institutional	Second priority for residential, infrastructural, social and economic development. Development of community hall. 1st priority for development of filling station with taxi rank and hawker facilities. First priority for development of Maake Shopping Centre. First priority for provision of a cemetery. Community Prevention of indiscriminate settlement. Community and village tourism development.
4.	Moleketla / Mandlakazi (Municipal Growth Point)	Moleketla, Mopye, Motupa, Jokong, Thako, Moruji, Sethone, Relela, Bokuta, Fobeni, Lerejene, Thapane, Mapitlula, Marinoni, Kobjana, Mandlakazi, Mbekwana, Nwamitwa, Fofoza, Lwandlamuni, Babanana, Rwanda	Residential, business, industries, institutional	Second priority for residential, infrastructural, social and economic development. Development of community hall. 1st priority for development of filling station with taxi rank and hawker facilities. First priority for development of Nwamitwa Shopping Centre. Prevention of indiscriminate settlement. Community and village tourism development
5.	Letsitele (Municipal Growth Point	Letsitele, Mariveni, Makotlo, Khwitini	Residential, business, industries, institutional	Third priority for residential, infrastructural, social, and economic development. First priority Tourism development.

 Table 5: Proposed Settlement Cluster for the GTM area.



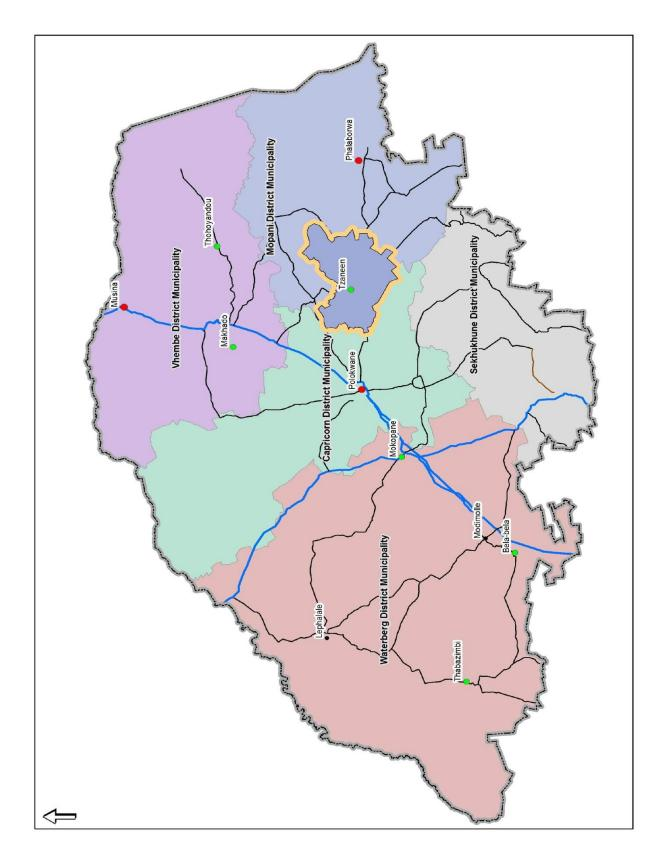
# 2.10 Strategically located Land

- All the vacant land on the periphery of **Tzaneen**, **Nkowankowa** nodes of which most of them have already been ceded to the municipality
- Opportunities exists in Nkowankowa and Tzaneen factory sites
- The Valoyi Tribal Authority vacant land for shopping mall

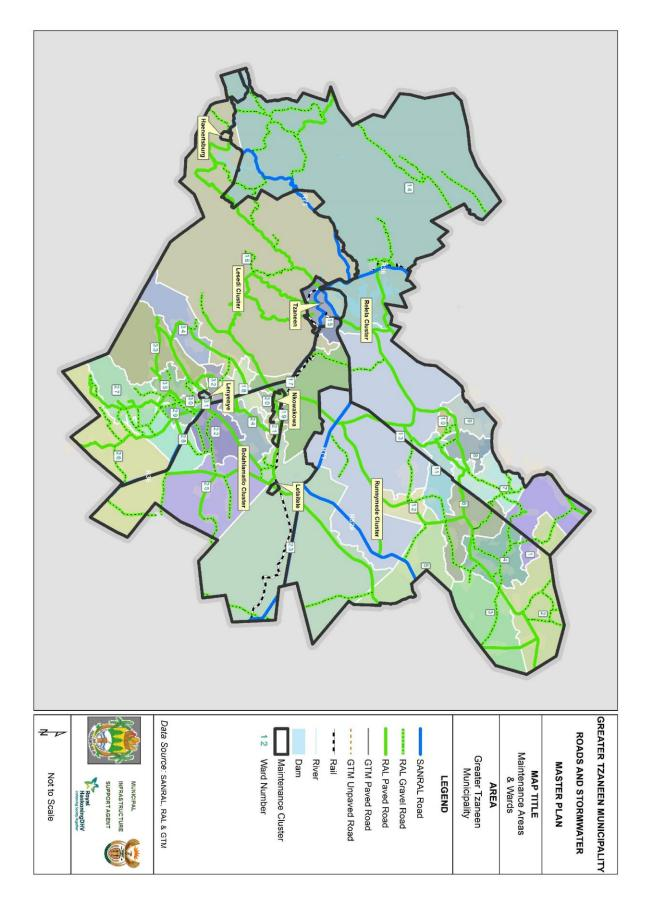


The map above indicates that Agricultural activities dominate spatially within the G.T.M municipality. The coordinates of the munciplaity is -23.8291776846248 latitude and 30.15877604898 longitude. The table below from the Mopani District Municipality National Council of Provinces' Report of 10 September 2014 indicates that within the district of Mopani, Agriculture is the second highest creator of jobs after Social and infrastructure projects.

Industry	TOTAL NUMBER OF .	<b>JOBS CREATED FOR N</b>	UMBER OF PERSONS
	Temporary	Permanent	Total
Agriculture	785	763	1548
New Agriculture projects	500	56	556
Manufacturing projects	0	178	178
New Manufacturing projects	14	28	42
Tourism	165	14	179
Social and Infrastructure Projects	7049	205	7254
NewSocialandInfrastructure Projects	7099	205	7304
TOTALS	15612	1449	17061



Locality Map of Greater Tzaneen Municipality: RSWMP 2017



GTM Map: Roads Maintenance & Wards

#### 2.11 Land Claims

Our municipality has quite a number of parcels of land under claims by different communities. The issues of land claims impact negatively to our spatial planning in our municipality as there cannot be any form of development on land under claims.

#### 2.12 Dispensed settlements

- The population densities of settlements illustrate the scale of displacement of settlements from each other as well as the location of nodal points.
- Approximately 125 settlements varying in size are scattered throughout the GTM municipal area (see Map 3). This spatial pattern was mostly determined by political rather than economic processes and forces.
- Almost all these settlements have no or a very small economic base and function as dormitory settlements.
- Many of the residents are therefore also dependant on subsistence agriculture and/or from money, which is sent home from family members working as migrants elsewhere in primarily the metropolitan areas (Gauteng Province).
- Economic and political processes and forces are undoubtedly the two most important development determinants for spatial development in the GTM Municipality area. These two processes and forces, which shaped the existing spatial pattern, will most definitely also be the most important influencing factors to guide spatial development in the future.

## 2.13 Land ownership

- The higher percentage of commercially viable land is in hand of private sector and is located in close proximity to urban centres.
- Approximately 66% of the total land area is privately owned while 33% of the total land area is owned by the state mainly in Traditional Authority areas. A negligible extent is municipal commonage. Map 6 indicates land owned by the state versus land owned privately.

#### 2.14 Land restitution and redistribution

- Land restitution and land redistribution are all part of the Government's policy on land reform. Land restitution is a programme to restore land to people who were dispossessed since 1913. It is a precious resource that forms the basis of a nation's wealth, security, pride and history. It is a major resource on which all spatial development proposals are based.
- Land and its ownership and use play an enormous role in shaping the political, economic and social processes. The importance of land claims and land redistribution in the compilation of a spatial plan for the Greater Tzaneen Municipality cannot be over-emphasized.

#### 2.15 Illegal settlements and occupation of land

The following are some of the illegal occupation of land within our municipality in addition the ones mentioned on point number 4:

- a) Talana Hostel there's lot of illegal shacks behind each house, the Municipality has appointed Talana Attornyes to evict those illegal occupants
- b) Illegal car washes along Mariven Road, Land & Human Settlement Division issue notices to illegal business, we also inform the Engineering Dept. to cut off water supply to the illegal business.
- c) Lenyenye Taxi Rank, there's illegal structure and car washes, we have issue letters of illegal occupation to the owners but they do not adhere to the notices.
- d) Illegal activities along Lydenburg road (Tilly Ramphala) who is doing brickyard just before entrance to Lenyenye from Town, we served him with letter of illegal occupation, these includes all people who were given by Bakgaga to occupy the portion opposite to Lenyenye entrance, including Lenyenye entrance however Chief Mhlava has appointed Steven Van Rensburg Attornyes to evict the occupants, this include the illegal structure after Lenyenye bridge, fortunately some of them has been vacated voluntarily.

# 2.16 Engineering Infrastructure Constraints

- Inadequate and fragile infrastructure is a challenge within the municipality
- The challenge is compounded because we have to deal with inherited shortcomings of existing infrastructure regarding age, access, and an unprecedented demand for new infrastructure driven by rapid urbanization

#### 2.17 Incoherent Public Transportation

- The Integrated Transport Plan with municipal chapters is being developed.
- There is generally only one mode of public transport (buses and taxis)
- The other challenge is that not all areas are serviced by this mode of transport
- Other areas within the municipality also experience transportation through bakkies (Vans) which is risky and unreliable.

2.18 Environmental Constraints

• There are areas within the municipality where there is a serious environmental constraints such as mountainous areas etc.

#### 2.19 Land Use Management System

Currently there is no system to regulate LUMS in the municipality. However the Land Use Management Scheme is beign developed in the 2016/17 financial year.

#### 2.20 Greater Tzaneen Spatial Challenges

The municipality is faced with several spatial challenges that are not necessarily unique to Greater Tzaneen but a common phenomenon in most towns and cities in South Africa due to the apartheid policy of planning which advocated for separate development.


### **3.1 ENVIRONMENTAL HEALTH**

The following acts/legislations regulate all matters relating to Environmental Management in our country:

Legislation	Summary/Scope of Legislation
National Environmental Management Act no 107 of 1998	To provide for co-operative environmental governance by establishing principles for decision-making on matters affecting the environment, institutions that will promote co-operative governance and procedures for co-ordinating environmental functions exercised by organs of state;
National Environmental Management: Biodiversity Act No 10 of 2004	To provide for the management and conservation of South Africa's biodiversity within the framework of the National Environmental Management Act;
	The protection of species and ecosystems that warrant national protection; The sustainable use of indigenous biological resources;
	The fair and equitable sharing of benefits arising from bio prospecting involving indigenous biological resources;
	The establishment and function of a South African National Biodiversity Institute
National Environment Management: Air Quality Act No 39 of 2004	To reform the law regulating air quality in order to protect the environment by providing reasonable measures for the prevention of pollution and ecological degradation and for securing ecologically sustainable development while promoting justifiable economic and social development;
	To provide for national norms and standards regulating air quality monitoring, management and control by all spheres of government; for specific air quality measures
National Water Act, 117 of 1998	Provides for the protection, use, development, management and conservation of water resources.
National Health Act,	

#### 3.1.1 The Scope of Practice for Environmental Health

Environmental Health comprises those aspects of human health, including quality of life, that are determined by physical, chemical, biological, social and psychosocial factors in the environment. It also refers to the theory and practice of assessing, correcting, controlling and preventing those factors in the environment that can potentially affect adversely the health of present and future generations.



Graph 9: The scope of practice for Environmental health

# 3.1.2 Environmental Health Services includes performance of the following:

- 1) Water quality monitoring;
- 2) Food control;
- 3) Waste management;
- 4) Health surveillance of premises;
- 5) Surveillance and prevention of communicable diseases, excluding immunisations
- 6) Vector control;
- 7) Environmental pollution control;
- 8) Disposal of the dead; and
- 9) Chemical safety

# 3.1.3 Water quality monitoring:

Safe drinking-water is required for all usual domestic purposes, including drinking, food preparation and personal hygiene. Water samples are collected on a monthly basis at strategic points ensure that water for domestic, industrial and food production is safe in respect of its microbiological, chemical and physical quality. A total of 314 water samples were taken during the period July 2016 to June 2017. With only 14.52%. There is 100% compliance to water quality.

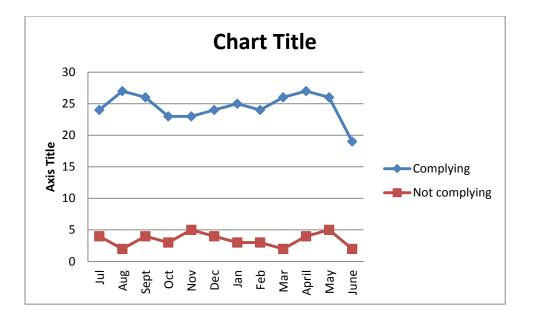
ssessment of the fitness for use

### 3.1.4 Water samples taken in 2016-2017

	Monthly wate	Monthly water sampling results 2016/17														
	Result	Jul	Aug	Sept	Oct	Nov	Dec	Jan	Feb	Mar	Apr	May	June	Feb	Mar	April
		24	27	26	23	23	24	25	24	26	27	26	19			
	Complying													24	26	
ſ	Not	4	2	4	3	5	4	3	3	2	4	5	2			
	complying													3	2	

% of samples complying 87.6

% of samples not complying 12.4



### 3.1.5 Environmental pollution control

This entails conducting Environmental Health Impact Assessments on proposed developments, advising on projects which require Environmental Authorizations and commenting on Environmental Impact Assessment There is an increase in the number of households who are using on-site sanitation systems, some water borne and and most dry VIP latrines. Applications. A total of 21 pre-assessment committee applications have been commented on, 12 Environmental Impact Assessment applications have been commented on. Monitoring of industrial premises and any other facility which might give rise to a health hazard has been done.

#### 3.1.5 Food control

This entails evaluating food handling premises to ensure food safety in respect of acceptable microbiological and chemical standards, quality of all food for human consumption and optimal hygiene control throughout the food supply chain from the point of origin, all primary raw material or raw products production, up to the point of consumption. There are a total of 356 formal food handling premises including accommodation facilities in our area of jurisdiction. As Greater Tzaneen Municipality EHS, we are currently serving 164 food premises and 13 accommodation facilities. In the period under review we have seen an increase in the volumes of foodstuff that had to be declared unfit for human consumption. There is an increase in home industries and spaza shops. The spaza shops are rented out to foreign Nationals, in most instances there is a language barrier which makes health education ineffective.

TAverage rating for food handling premises, 2011/12 – 2015/16							
	2011/12	2012/13	2013/14	2014/15	2015/16	2016/17	
Haenertsburg	86	86	87	90	90.4	93.5	
Lenyenye	75.4	75	77	76.4	77.1	75.4	
Letsitele	84	83	83.4	85	84.4	82.8	
Nkowankowa	80	82.12	82.4	80	83.1	83.4	

TAverage rating for food handling premises, 2011/12 – 2015/16								
	2011/12	2012/13	2013/14	2014/15	2015/16	2016/17		
Tzaneen North	90	89.37	92	93,3	93	94		
Tzaneen South	91	91.37	93	94.2	94.1	94.4		
Tzaneen East	95	95	95.4	95,1	95.2	95.3		

# 3.1.6 Biophysical Environment

We have one of the highest levels of biodiversity in the country and in particular our municipal area. We have thirteen areas which fall under the Kruger to Canyon bio-sphere. These are:

- Lenyenye
- Rita
- Burgersdorp
- Shilubane
- Mogapeng
- Rhulani
- Pharare
- Haenertsburg
- Nyanyukani
- Solani
- Hovheni
- Ga-Masoma
- Hweetsi

# 3.1.7 Global warming and climate change

Greater Tzaneen Municipality has both an urban and rural setting within its area of jurisdiction. Its main economic driver is agriculture followed by tourism then rest is made up of various sectors including the informal sector. Intense weather events such as flash floods in the urban area with associated infrastructural damage may lead to the spread of water borne diseases. Crop failure for both commercial and subsistence farmers will impact on food security. Malaria was endemic in the area; increased temperature and erratic wet weather create an environment conducive for the breeding of malarial mosquitoes. We are a signatory to the Durban Adaptation charter on Climate change.

#### 3.1.8 Air Quality

To prevent air pollution and ecological degradation, the municipality is mandated to develop an Air Quality Management Plan. This will set out mechanisms and systems to attain compliance with ambient air quality standards. The main source of air pollution is the burning of fossil fuels for energy. Fugitive dust from cement brick making is also on the increase. The table below lists the various types of sources of energy in use by residents within municipalities in Mopani

Туре	GGM	GLM	GTM	BPM	MLM	MDM
			HOUSE HOL	DS		
Electricity	12433	13160	34802	20353	6353	87101
Gas	0	242	80	149	175	646
Paraffin	303	1119	2031	1741	180	5374
Wood	43866	44586	50672	11285	17645	168054
Coal	59	122	286	60	0	527
Animal	0	0	0	0	0	0
dung						
Solar	0	0	187	0	0	187
Other	876	310	1773	203	237	3399

 Table 14: Energy usage for heating by municipalities
 Source: Community Survey, 2007, STATSSA

### **3.1.9 Waste Management**

Monitoring is done to ensure that approved methods of waste collection, storage, transportation and disposal are adopted and implemented. The collection, storage and disposal of general waste, must be managed in accordance with the requirements as specified in *Part U* of the *National Building Regulations and Section 2-5 of the Norms and Standards for Waste Management*. Most major centres have an approved refuse area for the storage of all refuse pending removal.

#### Waste collection in rural areas

Greater Tzaneen Municipality has development a comprehensive rural waste minimization programme. The rural areas has been divided into different zones. The schools in the rural areas have been identified as Drop Off centres. There are litter bins which been placed around the schools. Communities collect their waste and drop them in the nearby schools into the litter bins. These bins are collected regularly and the waste transported to the central place where they are sorted. Disposable waste is disposed off and the recyclable are stored and recycled accordingly. There is a challenge of funding. The programme is currently co-funded through Expanded Public Works Programme.

# 3.1.10 Overgrazing

Subsistence farming; and small scale cattle ranching are part of economic activity in the rural area. Development in the rural areas has resulted in the encroachment of residential area onto grazing land. Grasslands are diminishing due to overgrazing. The negative impact of overgrazing is loss of bio diversity of the land. It displaces habitats and lead to erosion

# 3.1.11 Veld fire

During the fire season, from June to October, our municipal area becomes affected by veld fires which in the recent years were catastrophic. Land use patterns are changing rapidly under the influence of diverse factors, including the expansion of towns and cities, causing an expanding urban-rural interface, and exposing more assets to the hazard of wildfires. The areas which prone to veld fires are:Tarentaal, Letsitele valley,Hasivuna, Lushof, Broederstroom drift, and Yarmona and Adams farms.

#### 3.1.12 Heritage sites

Section 27 of the National Heritage Resources Act (NHRA) of South Africa provides for places of historic or cultural importance to be designated National heritage sites. A State of the Heritage study needs to be undertaken to in order to document the rich heritage of our area. There are land marks, natural and man-made which in terms of the act need to be preserved. Restoration project of the old Post Office by sector departments has stalled.

#### 3.1.13 Natural Water bodies and wetlands

Greater Tzaneen municipal area falls within the Letaba/Levubu and the Olifants catchment areas. Due to the topography of our area; we have a lot of drainage areas which develop into wetlands. The activities near and around these water bodies affect their state of health negatively.

#### 3.1.14 Chemical Spills

Accidents involving vehicles transporting fuels and other hazardous substances are a major cause of chemical spillages. We have had major chemical spillage of poly fuels from a premises in the old industrial area. The mushrooming of bush mechanics in the Tzaneen and Letsitele CBDs is also of major concern.

#### 3.1.15 Informal Settlement

The establishment of informal settlements has along with it associated health risks. The informal settlement around Talana Hostel is a classical example. In the face of re-emerging diseases, its location and lack of basic services may lead to a quick spread of communicable diseases in the event of an outbreak.

# **KPA 2: BASIC SERVICE DELIVERY AND INFRASTRUCTURESERVICES**

#### 4. WATER AND SANITATION

### 4.1 Legislative Framework

The following acts/legislations	1 , 11 , 1 , 1 ,		•
The following acts/legislations	regulate all matters relating	to water and canifatior	in our country
The following dets/fegislations	regulate all matters relating	to water and samuation	III Our Country.

Legislation	Summary/Scope of Legislation
Constitution of the Republic of South Africa, Act 106 of 1996, Chapter 2, section 27 (1) (b)	Everyone has the right to sufficient food and water;
Water Services Act 108 of 1997	To provide for the rights of access to basic water supply and basic sanitation; To provide for the setting of national standards and of norms and standards for tariffs; To provide for water services development plans; To provide a regulatory framework for water services institutions and water services intermediaries; To provide for the establishment and disestablishment of water boards and water services committees and their powers and duties; To provide for the monitoring of water services and intervention by the Minister or by the relevant Province; To provide for financial assistance to water services institutions;
National Water Act 36 0f 1998	To provide for fundamental reform of the law relating to water resources; to repeal certain laws
SANS 241:2011	Provides for monitoring of drinking Water and setting of minimum and maximum levels of determinants.
Water and Wastewater by-laws	Provides for regulation of water and wastewater use as well as its relevant management requirements.
ISO 17025:2005	Specifies the general requirements for the competence to carry out tests and/or calibrations, including sampling by water laboratory.

# 4.2 POWERS AND FUNCTIONS

#### 4.2.1 Water Service Authority

• Mopani District Municipality MDM is a Water Services Authority.

#### 4.2.2 Water Service Provider

• A Service Level Agreement with scope of works has been signed between Mopani District Municipality and Greater Tzaneen municipality. Greater Tzaneen Municipality has been appointed by MDM (WSA) to be Water Service Provider in Tzaneen town, Haenertsburg, Letsitele, Nkowankowa and Lenyenye.

#### 4.3 Water catchment areas

Greater Tzaneen municipality

#### 4.4 Water sources and quality and Water services Infrastructure

Greater Tzaneen Municipality is supplied through these systems:

No	Area Served	Plant/Water Source	Capacity	Managed by	Quality
1	Letsitele	Letsitele WW	1.8 Ml/day	GTM	Class 1
2	Lenyenye	Thabina WW	12 Ml/day	MDM	To be confirmed
3	Tzaneen	Georges Valley WW Tzaneen D WW	9.0 Ml/day 6.0 Ml/day	GTM GTM	Class 1 Class 1
4	Nkowankowa	Ritavi WW	24 Ml/day	Lepelle N Water	Class 1
5	Haenertsburg	Ebenezer WW	50 Ml/day	Lepelle N Water	Class 1
6	Bolobedu	Thapane WW	4.5 Ml/day	MDM	To be confirmed
7	N'wamitwa	Nkambako WW	12 Ml/day	MDM	To be confirmed
8	Ward 1	Modjadji WW	12 Ml/day	Lepelle N water	Class 1
9	Politsi	Politsi WW	5.5 Ml/day	Lepelle N water	Class 1
10	Tours	Tours WW	4.5 Ml/day	MDM	To be confirmed
11	Rural Segments	Boreholes (280 plus)	Variation	MDM and GTM	To be confirmed

 Table 15: GTM Water sources and quality and Water services Infrastructure

# 4.5 Water Sources

Source of water	Percentage
Regional/Local water scheme (operated by municipality or other water services provider)	44,1%
Borehole	18,8%
Spring	2,8%
Rain water tank	0,7%
Dam/Pool/Stagnant water	11,2%
River/Stream	8,8%
Water vendor	6,1%
Water tanker	2,3%
Other	5,2%

 Table 16: Water sources

Source: StatsSA census 2011

4.6 Increase on Water quota

An application to increase the water quota was made to Department of Water and Sanitation however it was rejected on the bases that Tzaneen Dam has reached its firm yield of 60 million cubic meters per annum. DWS has appointed Lepelle Northern Water as an implementing agent of Greater Letaba Water Development Project (GleWap). Part of the project is to raise the Tzaneen Dam wall by three meters which will then increase the storage capacity from 157 million cubic meters to 203 million cubic meters, this will increase the firm yield with 6% from 60million m<sup>3</sup>/a to 66million m<sup>3</sup>/a. The following progress has been made on site:

- The stock piling of materials for earthworks is 100% completed
- The demolishing contractor started in February 2017 and expected to complete the works in 30 September 2017.
- The construction works is anticipated to commence next year in April 2018 if the procurement process is not delayed.

•

The Department of Water and Sanitation will also assist municipality in ensuring that the following key issued are addressed.

- Introduction of Water Demand Management Systemswhich will ensure that the available allocated water is used cautiously
- Revisiting of other unused water allocated to farmers and negotiates with them for transfer.

# 4.7 Blue Drop Water System Award

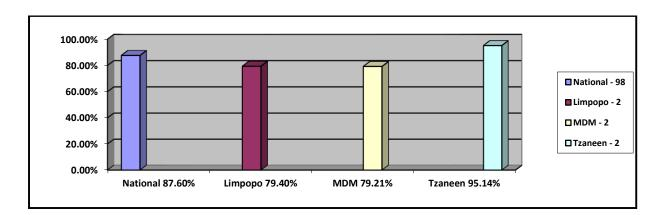
The Greater Tzaneen Municipality has retained its Blue Drop (Drinking Water Quality) status for the third year running. The award which was handed over by Minister of Water Affairs, Edna Molewa at the Cape Town International Convention Center (ICC) on the 30<sup>th</sup> of June 2012 is for the Tzaneen and Letsitele Systems. GTM is one of the two local municipalities to be certified blue drop in Limpopo and one of the 98 countrywide. The systems (starting from abstraction to the tap) which produce a combine 25 mega million litres had to meet the following requirements.

- 1. Water Safety Plan Process and Incident Report Management
- 2. Process Control, Maintenance and Management Skill
- 3. Drinking Water Quality Monitoring Programme
- 4. Drinking Water Sample Analysis Credibility
- 5. Submission of Drinking Water Quality Results
- 6. Drinking Quality Compliance
- 7. Publication of Drinking Water Quality Management Performance
- 8. Drinking Water Asset Management

The award is an indication of GTM's high level of professionalism, performance and compliance.

The award will also boost GTM's tourism prospects and investment. The Blue Drop status is recognised globally and has a potential to a allay tourists fears of contacting disease. High Water quality is also essential for the production of food and beverages, hence ensuring GTM's commitment to ensuring a quality of human life.

# NB: The last assessment that was done for Blue Drop was in 2014 and Green Drop assessment in 2013



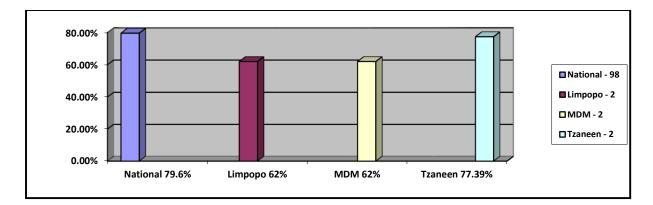


Table 16: GTM Blue Drop Certification Assessment 2011 to 2014

Table 17: Blue Drop Performance Records for Tzaneen and Letsitele Systems

Performance Area	Tzanee n 2011	Tzaneen 2012	Letsitel e 2011	Letsitel e 2012	Tzane en 2014	Letsitele 2014
Water Safety Plan	95	90	95	89	26.6	26.25
Process Control & Maintenance competency	100	100	100	100	5.6	6.0
DWQ compliance	94	100	94	100	30.0	23.25
Management Accountability	93	84	93	84	7.53	7.53
Data Submission to DWA	100	88	100	88		
Asset Management					5.43	8.26
Use Efficiency, Loss Management					0.00	0.00
Bonus Score		2.09		2.13	2.24	2.15
Penalties		0		0	0	0
Blue Drop Score + trend	95.08	95.14	95.05	95.02	77.39	73.44

# 4.8 Water challenges

Water supply challenges is being experienced in the entire municipality especially where boreholes are dysfunctional due to lack of regular maintenance, theft of electrical cables while others being that they never operated from the time of construction. Some water schemes initially designed to cater certain number of households are unable to supply due to increase in demand while those schemes were not upgraded.

Water tankers are being used to supply the villages without water and this exercise is exerting extreme stress on financial situation of the municipality. Our current budget cannot cater for those areas and these results in overspending or compromise other responsibilities to cater for these community needs.

GTM Challenges	Mopani District Challenges
<ul> <li>Ageing and lack of maintenance on water and wastewater works and boreholes.</li> <li>Lack of water reticulation in villages</li> <li>Vandalism and illegal water connections by communities, leaving huge water loss in the system</li> </ul>	<ul> <li>Mopani District Challenges</li> <li>Inadequate bulk water supply</li> <li>Over – reliance on boreholes</li> <li>Illegal connections, theft and vandalism</li> <li>Ageing water infrastructure</li> <li>Water rights and allocation</li> <li>Skewed water supply</li> <li>Quality of drinking supply</li> <li>Inadequate funding</li> </ul>

• Lack of cost recovery plans in rural areas	Poor performance by service providers
especially when water supply is consistent	resulting in poor progress on site to complete
and reliable.	projects.
• Lack of Water Master Plan.	• Turnaround time to fix or repair the
• Lack of Water Demand Management System.	boreholes is too long, which leads to water
• Insufficient electricity for completed water	supply challenges in the communities.
projects	
• Water Services Supply constraints	

### 4.9 Sanitation challenges

- Huge backlog against small allocation making it difficult to reduce or close the backlog.
- Increase on number of household which also need the services in areas where there are no services.
- Wastewater works not big enough to cater for rapid increase of households who need to be connected. (Funds needed for upgrading of treatment works)
- Huge sanitation backlog caused by construction of many RDP houses without VIP's or sanitation.

# 4.10 Indicate FREE basic water and sanitation

#### 4.10.1 Water

• Number of Households with access to free basic Water in Greater Tzaneen Municipality 2273 and number of backlogs 85475.

### 4.10.2 Sanitation

• Number of Households with access to Free Basic sanitation in Greater Tzaneen Municipality **1360** and number of backlogs **86388** 

#### 4.12 HIV/AIDS mainstreaming on Water and Sanitation

The following are challenges to be addressed in order to mainstream HIV/AIDS in relation to water and sanitation in our municipality:

- People affected by HIV/AIDS are often marginalized by society and face extraordinary difficulties in accessing safe water and sanitation, while both is vital to their health.
- Diseases related to poverty, such as diarrhoeal and skin diseases, are the most common for people suffering from HIV/AIDS. Moreover, access to improved Water, Sanitation and Hygiene services is also important for health and livelihoods in general, helping to prevent exposure to infection.
- That there is general risk of women and children being raped due to the location of standpipe, rivers and toilets.
- Limited or no access to water and sanitation Increases the disease burden and presents challenges to providing care; and how do HIV-positive mothers mix infant formula?
- Mothers cannot mix infant formula if there is no clean water, instead of adhering to bottle feeding can also give breast feeding.
- Availability of water plays an important role in doing their home garden for vegetables.

#### 4.13 Gender mainstreaming on Water and Sanitation

- Women and girls, far more than men and boys, face difficult issues of privacy, safety and health in finding spaces to relieve themselves.
- Sanitation facilities should be improved at the household and community levels to mitigate safety, convenience, and hygiene issues in our municipality.
- The need to construct separate and appropriate latrines for boys and girls in schools is also an urgent issue
- In our rural areas, it is generally women and especially girls who are more affected than men by inadequate provision of water because they have the responsibility for collecting water, often queuing for long periods in the process and often having to get up early or go late at night to get the water. There are continued crimes committed en route to collecting water
- Poor sanitation can cause spread of infection through water pollution.

### 4.14 Disability mainstreaming on Water and Sanitation

- The needs of most disabled people can be met by ordinary facilities and services. Minor changes can enable them to be included in regular water and sanitation service provision. This would make a great difference to a group of people who are often excluded from access and who are particularly vulnerable to the causes and consequences of poverty.
- Improving disabled people's access to and use of the domestic water cycle could assist in restoring the social integration and dignity of the individual disabled person. It would reduce the burden of personal care placed on family members and release valuable time, enabling disabled people and their families to apply more effort to improving income and reducing poverty.

# 5. Energy and Electricity

# 5.1 Legislative Framework

The following acts/legislations regulate all matters relating to energy and electricity in our country:

Legislation	Summary/Scope of Legislation
Occupational Health and Safety Act 85 of 1993	To provide for the Health and Safety of persons at work and for the health and safety of persons in connection with the use of plant and machinery; the protection of persons other than persons at work against hazards to health and safety arising out of or in connection with the activities of persons at work; to establish an advisory Council for Occupational health and Safety; and to provide for matters connected therewith.
National Energy Regulator Act no 40 of 2004	To establish a single regulator to regulate the electricity, piped-gas and petroleum, industries; and to provide for matters connected therewith.
National Energy Act no 34 of 2008	To ensure that diverse energy resources are available, in sustainable quantities and at affordable prices, to the South African economy in support of economic growth and poverty alleviation, taking into account environmental management requirements and interactions amongst economic sectors; To provide for energy planning, increased generation and consumption of renewable energies, contingency energy supply, holding of strategic energy feed stocks and carriers, adequate investment in, appropriate upkeep and access to energy infrastructure; To provide measures for the furnishing of certain data and information regarding energy demand, supply and generation; to establish an institution to be responsible for promotion of efficient generation and consumption of energy and energy research;
White paper on Renewable Energy 2003	To bring about integration of renewable energies into the mainstream energy economy; To ensure that the renewable energy resources are used optimally; To ensure renewable energy for rural communities, far from the national electricity grid, remote schools and clinics, energy for rural water supply and desalination, and solar passive designed housing and solar water heating for households in urban and rural settings and commercial applications
Eskom Conversion Act no 13 of 2001	To provide for the conversion of Eskom into a public company having a share capital incorporated in terms of the Companies Act;
Electricity Regulation Act no 4 of 2006	To establish a national regulatory framework for the electricity supply industry; To make the National Energy Regulator the custodian and enforcer of the national electricity regulatory framework; To provide for licences and registration as the manner in which generation, transmission, distribution, trading and the import and export of electricity are regulated

### **5.2 Powers and Functions**

The Greater Tzaneen Municipality is a licensed service provider for electricity within the proclaimed towns and townships (Tzaneen, Letsitele, Haenertsburg, and Gravelotte).

### 5.3 Distribution Area

The Greater Tzaneen Municipality is one of the largest non-Eskom distributors (in terms of distribution area size) of electricity in the country. The municipality currently distributes, under License, to an area approximately 3500 km<sup>2</sup> in extent.

The distribution area does not correspond with the municipality's jurisdiction area. The two main areas of difference is the general areas of Nkowankowa, Lenyenye and Southern most areas, which are serviced by Eskom, but fall within the Tzaneen Municipal area. The Municipality has bulk supply points to these areas at Nkowankowa and Lenyenye T-Off.

The second general area of difference is that of Letsitele (farming area), Eland and Gravelotte, which forms part of the Ba-Phalaborwa Municipality, but has electricity supplied to it by the Greater Tzaneen Municipality. GTM has also bulk supply points to Eskom's licensed distribution area at Spitzkop (Segwashe – Polokwane Municipality) and Three (3) at Selwane (Ba-Phalaborwa Municipality).

Electricity is currently being distributed to areas including Letaba Ranch, Eiland, Waterbok, Gravelotte, Letsitele, Letaba, Deerpark, Tzaneen, Haenertsburg, Politsi, Magoebaskloof and bulk supplies to Nkowankowa, Lenyenye, whilst all the in between farming areas are also part of the distribution area.

Income from the electricity supply to the above areas amounts to almost 68% of the total Council's operating income.

#### 5.4 Electricity infrastructure

The bulk electricity supply from Eskom with a firm capacity of 120 MVA, is supplied through 3 x 60 MVA, 132/66 kV transformers at Tarentaalrand substation. Five other main substations (66/33 kV and 66/11 kV) comprising of the Tarentaalrand T-off, Letsitele Main, Tzaneen Main, Western Substation, Rubbervale and Letsitele Valley serve as main distribution substations. The main distribution network (66 kV primary) consists of the following:

- 3 x 60 MVA, 132/66 kV transformers with outdoor switchgear at Tarentaalrand substation which is the main bulk intake point from Eskom.
- 4 x 10 MVA 66/33 kV transformers with outdoor switchgear at Letsitele substation.
- 2 x 15 MVA and 1 x 10 MVA, 66/11 kV transformers with indoor switchgear at Tzaneen substation (Town feed).
- 3 x 10 MVA, 66/33 kV transformers with outdoor switchgear at Tzaneen substation (Rural feed)
- 2 x 1.6 MVA, 66/11 kV transformer with outdoor switchgear at Letsitele Valley.
- 1 x 10 MVA, 66/33 kV transformer with outdoor switchgear at Rubbervale Substation.
- 1 x 5 MVA, 66/11 kV transformer with outdoor switchgear at Tarentaalrand T-off Switchyard.
- 2 x 20 MVA, 66/11 kV transformers with indoor switchgear at Western Substation (Town Feed).

The 33/11 kV rural network consists of more than 40 transformers with a total capacity exceeding 60-MVA. The rest of the network is 33/0.400-kV and 11/0.400-kV which forms a bulk of end-use consumer points. The total length of the overhead power lines is estimated at exceeding 2000-km.

The 11-kV urban network consists of 41 substations and 97 mini-substations in the 4 towns of Haenertsburg, Tzaneen, Letsitele and Gravelotte. The 11-kV cable network in towns is estimated at 133-km. (*Greater Tzaneen Municipality: Status Quo Survey Report; 2003*)

#### 5.5 Electrical Distribution System Capacity

A combination of phenomenal growth and insufficient capital reinvestment had culminated in the entire Tzaneen distribution area not having sufficient electrical capacity to allow any further growth. This was a major concern for Council and consequently applications for funding to the tune of R162 million (for Tzaneen capacity), R247 million (for Tzaneen and other 4 towns capacity)) and R408 million (infrastructure and capacity, total area) were submitted to various government departments during the first part of 2007.

A loan of R30 million and R15 million for system capacity was approved for the 2010/11 financial year and financed by the DBSA and ABSA respectively. A further R8.5 million was budgeted for the 2011/12 financial year and phase1 of the project completed in December 2011. Phase1 of the project consisted of a 40MVA substation behind Unicorn Primary school and strengthening of the cable network up to the new Church Switching Station area. Phase II of the project consisted of a cable ring from Prison substation to the new Church substation in Aquapark and was completed in October 2013 for the total amount of R11.3 million. It is estimated that the total cost to reinforce the cable network back to Tzaneen main substation is in the region of R16.5 million and will have to be budgeted for in phases from 2017/18.

### 5.6 Tzaneen Town Distribution Network

The firm 11-kV capacity at Tzaneen main substation is 25 MVA, and the new Western Substation is 20 MVA. Tzaneen substation consists of 1 x 10 MVA and 2 x 15 MVA transformers and the Western substation consists of 2 x 20 MVA transformers. The maximum recorded network demand at Tzaneen Main Substation is 26,31 MVA, thus exceeding the firm capacity by 1.31-MVA or 5.24%. A master plan study was commissioned to detail the requirements for the alleviation of the problem over a short term and long term periods.

Although the capacity project has been initiated, there is a need to ensure all the projects phases are completed. The existing and outdated sections of the town distribution system will not be able to handle the increased electrical demand as a result of the increased development. There is a need to attend to:

- Upgrading/replacement of existing cable network.
- Upgrading/refurbishment of existing substations.

# 5.7 Rural Distribution Network

Also historically neglected, the rural system capacity also needs urgent attention. Certain substations are already overloaded. The following substations need to be attended to:

• Agatha (New 2 MVA substation),

• Riverside (Autoreclosers and Capacitor Banks)

#### 5.8 Electrical Distribution System Status

#### a) Status of the urban network

The infrastructure in Greater Tzaneen Municipality is generally older than 25 years which exceeds the life expectancy of a cable, especially in light of the fact that most cables are being utilized at more than 100% capacity. Old switchgear technology combined with the age of the switchgear is of great concern to safety of both the workers and the public. Tzaneen town has grown with a very consistent percentage each year and the infrastructure couldn't handle the expected growth.

#### b) Status of the rural network

Along with a sudden and pronounced increase in demand due to surging development, the Electrical Engineering Department has recently experienced increased power outages and customer complaints due to various reasons regarding continuous power supply and the quality of supply. Measures were implemented to log customer complaints and power outages to determine the extent of the problem. Instructions were also given to "maintenance" personnel to report on the state of the system.

It transpired from the findings that the system has deteriorated to unacceptable levels which will ultimately cause the total and imminent collapse of some parts of the network, unless drastic and immediate intervention is undertaken. There are also increased incidences of lines falling to the ground during storms because of old and rotten poles.

The implications of these problems are:

- Potential negative impact on development.
- Loss of revenue due to unnecessary power outages.
- Possible sanctions by NERSA for non-compliance.
- Dissatisfied customers.
- Increased power losses in the system.
- Increased maintenance costs and overheads
- De-motivated and overworked employees due to recurring breakdowns and overtimes.
- Increased wages caused by unplanned overtime due to recurring breakdowns.
- Unsafe conditions for both public and private property (fires, electrocution, etc.)

The following salient factors also need to be highlighted:

- Some parts of the network (±50%) exceeded the end of their projected lifespan. Indicators are the rotten poles and breaking of overhead conductors due to aging. It should also be noted that rotten poles are the main cause for the need to rebuild lines.
- Sometime ago a decision was made in the Electrical Department that all 'old technology' steel earth wires used as conductors should be replaced by 0.05" ACSR (aluminium conductor steel reinforced) conductor. The reason is that the steel wire is old and breaks easily because it becomes brittle with aging and overload. The steel lines also breaks easily if a tree falls on the line

during storms, a common event especially during the rainy season. The length of steel line in the system is estimated at  $\pm 20\%$  of the total length in the 11 kV network.

• A high percentage of existing auto re-closers (±40%) are not in good working condition. Not only is this due to them being old generation technology, but in most instances counters are not even working and it is therefore not possible anymore to determine their number of operations, or monitor their efficiency. Not only must the old auto re-closers be replaced, but the number of units in the system needs to be increased. An initial 20 of the most critical auto re-closers have to be replaced, with an additional 6 per annum thereafter.

It is also obvious that it is not possible to conduct follow-up investigations of power outages due to the frequency with which breakdowns occur. Recurring problems can thus not be adequately addressed and eliminated.

- More than 70% of the rural personnel's man-hours are used for breakdowns. Concerted efforts should be made to reverse the situation so that more than 70% is used for planned maintenance and less than 30% for breakdowns.
- Some of the distribution transformers have exceeded their life-span and loading capacity and must be replaced by new transformers.

#### 5.9 Overhead Power lines

In order to address the neglected state of the system and the future maintenance of the system, distinction has been made between the two main aspects of remedying the situation. Addressing backlogs, this entails either the refurbishing or total rebuilding of overhead lines, which are regarded as severely neglected. The following is applicable:

Lines rebuild	: +200km
Remaining Backlog	: +380km
Lines Refurbished	: +146km
Remaining Backlog	: +154km

#### 5.10 Electrification

#### a) Integrated National Electrification Programme

In accordance with the White Paper on Energy Policy for the republic of South Africa, published in December 1998, government through the Department of Minerals and Energy took responsibility for the electrification programme. The Integrated National Electrification Programme (INEP) commenced during the year 2002. The programme, which is within the Department of Energy, was aimed at eliminating electrification backlogs of household dwellings and schools and clinics in South Africa.

Funds are made available as part of the Medium Term Expenditure Framework of National Government budgeting process on the line budget of the Department of Energy. The implementing agencies for the programme are the licensed distribution entities, i.e. Eskom and municipalities.

Municipalities' involvement with Eskom's programme is through the Integrated Development Plans (IDP) which guides the implementation priorities. Progress and annual connections achieved depend on the allocated funds and cost per connection as determined by Eskom.

#### b) Electrification Backlog and Free Basic Electricity

The Greater Tzaneen Municipality (GTM) benefits from the INEP through both Eskom's programme and direct applications by the municipality.

The municipality has more than 125 villages, with an estimated 108,926 households. All villages have access to electricity. The only recorded households without access to electricity are in newly established settlements or extensions to existing villages. A total number of 4,775 out of 108,926 households in the municipality receive Free Basic Electricity.

# c) Electrification in GTM licensed distribution areas

Farm Labour housing projects, funded by the Department of Energy (DoE), were initiated in 2004/2005 financial year. The Municipality is responsible for the management of the programme as well as the design and implementation of electrification projects. The backlog is dependent on applications received from farmers and no applications were received since 2012/13.

#### d) Pre-Paid metering in GTM licensed area

The Electrical department embarked on a project to develop a smart pre-paid system with the main focus on revenue enhancement. This project entails the conversion of domestic customers in town areas to pre-payment metering. This project kicked off as a pilot project in 2005/2006 and since then 650 meters were installed on 4 rural pilot sites and Tzaneen Town. The project is now being fully rolled out to all qualifying households.

#### 5.11 Solar Energy

Municipalities have a significant role in climate mitigation and promotion of the green economy. As electricity distributors responsible for managing the interface with domestic and industrial consumers of power, municipalities have critical role to play in the rollout of renewable energy programmes. As planners and local regulators municipalities can also crucially influence and enable the development of renewable energy projects by private developers. Furthermore, municipalities own and operate infrastructure that have significant renewable energy potential, such as landfills and sewage treatment plants.

Greater Tzaneen Municipality can also begin to plan towards rolling out the renewable energy programme within our area of jurisdiction as part of our contribution towards the promotion of the green economy. Some of the renewable energy supply sources that could be looked upon are as follows:

- a) Biogas
- b) Concentrated solar power
- c) Landfill gas

d) Solar water heaters, and

e) Solar photovoltaic

#### 5.12 System Performance

#### a) Metering

A total number of 34 substations (33-kV / 11-kV substations) need 33-kV metering. We currently have 30 metering units and a backlog of 4 metering units.

#### b) System Protection

We currently have around 100 auto re-closers in the system. The need for auto re-closers is done on an ongoing basis with changes in the system configuration. Substation protection relays are also being replaced on an ongoing basis during substation refurbishment or upgrading

#### c) Main rings

The building of main rings is necessary to enable the department to minimize the number of consumers without power during outages or maintenance and also to allow the shifting of loads when networks become over-loaded due to seasonal or other reasons. This is done on an ongoing basis.

#### d) Management Information System (MIS)

To a large degree this department finds itself in a crisis situation due to the lack of a comprehensive MIS system. Unbelievably, use is still made of a manual paper system to record customer complaints and queries. Lack of monitoring systems make it very difficult to track the systems performance. In order to bring us into line with the minimum acceptable standards, there is a to install, implement and populate a comprehensive MIS system at an estimated short term cost of around R 2 500 000.00.

### e) Quality of supply

Suitable test equipment such as fault locating equipments and quality of supply monitoring equipment were procured in the 2010/2011 financial year. SCADA systems, modern line building equipment and vehicles are a necessity if we are to maintain the system at a high standard over the next few decades. These requirements are also short term and are estimated to cost around R10, 000,000.00.

#### 5.13 New Developments

Tzaneen town is currently experiencing a massive growth in residential and business units. This trend is mirrored in the surrounding GTM towns and farming areas, an occurrence which clearly defines the investor and developer confidence as extremely positive, whilst Greater Tzaneen Municipality is often praised and highlighted as a leader and example of a South African success story.

The phenomenal growth and expansion coupled with the unfortunate occurrence of our predecessors to insufficiently financially invest in the maintenance and expansion of our distribution system has placed us in a crisis situation.

As food for thought and for the sake of adding some perspective, it needs to be noted that the Tzaneen electrical distribution system is not only one of the most expansive (3500 square kilometres) in the country, but our electrical loading compares to that of Polokwane. The maximum demand metered for Tzaneen was 121-MVA, whilst Polokwane registered just over 150-MVA during the corresponding period. Comparing the electrical budgets of the two electrical departments will indicate the severe and unrealistic financial challenges faced by the Greater Tzaneen Municipality and will clarify just how the Electrical Engineering Department found itself in this crisis.

Serious financial intervention into the electrical infrastructure is required to ensure that the Tzaneen area retains its position as preferred and prime development area.

Short-term funding of **R 161,949,066.00** and long-term funding of **R 247,035,000.00** will not only resolve the crisis facing our electricity, it will also place us in an ideal position to meet the future demands of the Developers whom are flocking to Tzaneen because of the beauty of the area, the friendliness of our people, the strength of our Municipality and the drive and pride of its officials to excel.

The current replacement value of the Electrical Engineering Department and related equipment is around R700 million. The upgrading and/or refurbishment of the electrical infrastructure in terms of the minimum NERSA or EDI reinvestment benchmarks is beyond the financial capability of the Council. External funding is the only possible solution to eliminate the current backlogs.

It needs to be noted that as far as personnel capacity, drive, commitment and passion is concerned, the GTM has sufficient resources, albeit external outsourcing of specialised services.

#### 5.14 Energy Master Plan Study

On informally hearing of developers intending to build many varied and large developments, the department took a proactive step and in July 2006 procured the services of Africon Engineering International Energy and Industrial Consulting Services to conduct a study with the purpose of compiling a long term (15 years) Electrical Master Plan for the electrical distribution network, to account for the expected growth, expansion and necessary reinforcements or refurbishment thereof.

An amount of R400 000 was budgeted for the review of the Energy Master Plan in the 2016/17 financial year. It consists of a short term plan (5 years) to strengthen the reticulation system and a long term plan (15 years) to ensure capacity and sustainability of the distribution system.

DIVISION	SHORT TERM (Urgent)	MEDIUM TERM
Rural	R 33,060,000.00	R 132,600,000.00
Urban	R 105,000,000.00	
Strategic light and streetlights	R 5,400,000.00	R 15,000,000.00
Miscellaneous requirements	R 12,500,000.00	
Total	R 155,960,000.00	R 147,000,000.00
Grand Total		R 303,560,000.00

 Table 18: Financial Summary

# 5.15 Energy Efficiency and Demand Side Management

This project is a material response from the DOE to reduce the electricity demand on the National grid. This entails the installation of the latest energy efficiency technology on street lights, buildings and pump stations on municipal assets. This project began in the 2013/2014 financial year with a budget of R15 million funded by the DOE over a 3 year period.



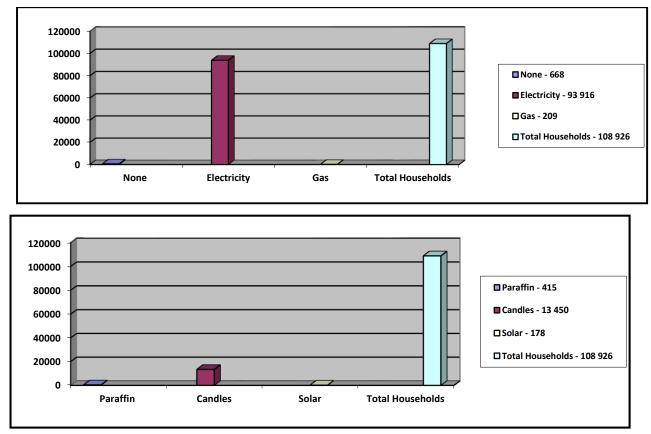


Table 19: GTM Household Access to electricity

(Source: StatsSA Census 2011)

# 5.17 Challenges

- Expansion & Strengthening of electrical network and related auxiliary services
- Operations & Maintenance of electrical network and related auxiliary services
- Customer and retail services
- Quality of supply and quality of service

# 5.18 HIV/AIDS mainstreaming on Energy and Electricity

In modern medicine, electricity provides the backbone for any functional medical center. In a country where the infection rates of HIV and tuberculosis (TB) are extraordinarily high, electricity is essential for medical technologies such as lab analysis, medical equipment, and diagnostic testing at hospitals and clinics.

The provision of reliable electricity to our health facilities and communities is critical for the provision of quality health care for our people.

# 5.19 Gender mainstreaming on Energy and Electricity

- As a sphere related to technology, energy is a highly male dominated issue. Because of the predominating division of labour by gender, women are represented marginally in this domain.
- Moreover, energy is considered as dangerous and risky, in terms of the risks of nuclear power, as well as for electricity in private households. Boys are expected to face and master these dangers. Whereas they are encouraged to get acquainted with electricity step by step, girls are kept away not only from electric power but also from the power of knowledge.
- As a result of this socialization, a clear gender separation is found as regards energy equipment and environmental friendly energy use in private households: Men are primarily considered to be responsible for the technical side and the investments in thermal insulation of homes, boilers, and hot water installations.
- In contrast to this, women are expected to save energy based on behaviour, and to communicate the necessary rules of conduct to the rest of the family, such as abstaining from the use of electric applications, reasonable loading of washing machines and dishwashers, etc., similar to other environmental fields

#### 5.20 Disability mainstreaming on Energy and Electricity

- The provision of basic services such as electricity could assist in restoring the social integration and dignity of the individual disabled person in our communities.
- Whilst it is easy for able bodied persons to access other forms of cooking and boiling water such as fire woods, for the disabled persons it becomes a burden.
- · Hence it is very important to prioritize households with disabled persons in the provision of electricity in our communities

#### 6. ROADS AND STORM WATER DRAINAGE

#### 6.1 Legislative Framework

The following acts/legislations regulate all matters relating to roads and storm water in our country:

Legislation	Summary/Scope of Legislation
National Roads Act no 7 of 1998	To make provision for a national roads agency for the Republic to manage and
	control the Republic's national roads system and take charge, amongst others, of
	the development, maintenance and rehabilitation of national roads within the
	framework of government policy; for that purpose to provide for the establishment
	of The South African National Roads Agency Limited, a public company wholly
	owned by the State;
	To provide for the governance and management of that company ("the Agency")
	by a board of directors and a chief executive officer,
	respectively, and to define the Agency's powers and functions and financial and
	operational accountability, and regulate its functioning;
	To prescribe measures and requirements with regard to the Government's policy
	concerning national roads, the declaration of national roads by the Minister of
	Transport and the use and
	protection of national roads;
Constitution of South Africa act no 108 of	Make provision for maintenance of local roads
1996, Schedule 5B	

#### **6.2 POWERS AND FUNCTION**

### 6.2.1 Powers and function on Roads and Storm water

• Greater Tzaneen Municipality is responsible for providing and maintaining local roads as stated in Schedule 5B of the Constitution of the Republic of South Africa.

# 6.2.2 Powers and function of other institutions (national, Provincial, district roads) within GTM

- All the Provincial and District roads are maintained by Department of Public Works.
- All the Provincial and District roads are rehabilitated and upgraded by RAL
- All the National roads are the responsibility of SANRAL

### 6.3 State of Roads and Storm Water drainage

The Road Master plan has been developed and it is about to be approved by council. The Road Master Plan is going to provide the Municipality with the technical information with regard to the status quo of road infrastructure; capacity; capabilities; needs, and thereby to guide the implementation of Integrated Development Planning projects.

The road network which Greater Tzaneen Municipality is responsible for consist of 3 091.36 km (256.49 km surfaced tar roads, 2834.87 km of gravel / dirt roads are in townships and rural segment of Greater Tzaneen Municipality). The maintenance of gravel roads has since placed an enormous burden on the Greater Tzaneen Municipality maintenance budget, as almost 92% of the road infrastructure consists of gravel / dirt road. Officials are constantly pressurized by politicians and residents to provide full standard roads, but with the current funding level this dream can only become reality over the next 100 years.

#### 6.4 Road Network

Greater Tzaneen Municipality consists of 4 085.67 kmof road network. This network comprises of 3091.36 kmmunicipal access roads, 821.31 km RAL roads and 173 km SANRAL roads in terms of road classification.

The municipality is only tasked with the planning, design, maintenance, construction and usage of municipal access roads. It is also required to prevent the deterioration of surfaced roads by conducting preventative maintenance, control of storm water and provision of drainage structures and to surface priority roads.

# An overview

#### 6.5 Maintenance of rural gravel roads

- We have four hired (4) graders which are operating in all clusters namely: Relela, Runnymede, Lesedi and Bulamahlo.
- Greater Tzaneen Municipality have three graders which are grading the streets in all the clusters. 2 x TLB,2 x Bomag rollers,2 x Water tankers and 4 x Tipper trucks have been purchased to assist with re-gravelling. One grader have been deployed to the municipality by Mopani District Municipality.
- Every week, Monday and Tuesday are dedicated for grading of internal streets in villages as per programme and Wednesday to Friday are dedicated for the grading of funeral roads.
- Due to large numbers of funeral roads requests on a weekly basis we sometimes start to attend to them on Mondays and Tuesdays.
- Due to high demand of maintenance of gravel roads, there is a need for the purchasing of excavators, bulldozer, low bed and additional graders which is difficult because of insufficient budget.

#### 6.6 Classification of road network

Within our Municipality jurisdiction we only have the following roads:-

- **MunicipalInternal streets** GTM roads
- District Roads RAL
- **Provincial Roads** RAL
- National Roads SANRAL

# 6.7 Lists of roads infrastructure withinGreater Tzaneen Municipality

# 6.7.1 Lists of major roads withinGreater Tzaneen Municipality

List	List of major roads within Greater Tzaneen Municipality		
ID	Corridor	Description	
1	Tzaneen to Nkowankowa and	Along road R36 south-west of Tzaneen through Nkowankowa up to	
	Lenyenye	Lenyenye	
2	Tzaneen to Boyne	Along road R71 west of Tzaneen up to Boyne and Polokwane	
3	Tzaneen to Modjadjiskloof	Along road R36 north-west of Tzaneen to Road R529	
4	Tzaneen to N'wamitwa	Along a road east of Tzaneen to road R529	
5	Nkowankowa to Letsitele	Nkowankowa through east to Letsitele	

Table 20: list of major roads within the district

# 6.7.2 National Roads in Greater Tzaneen Municipality

The following are national roads under the custodianship of South African National Roads Agency Limited (SANRAL):

- R36: From outside Morebeng to junction R71 & R36 (junction Makgobaskloof & Modjadjiskloof roads)
- R71: From Haenertzburg to Gravelotte (junction R40 & R71 roads)

All roads works in these sections of the roads are the responsibility of SANRAL and so far maintenance is quality controlled.

#### 6.7.3 Provincial and District Roads Services Levels

	Municipality	Tarred roads (km)	% Tarred	Gravel roads (km)	% Gravel	Total	
	Greater Tzaneen	428,79	42,2	392,82	47,8	821,31	
Т	able 21: Provincia	l & District roads serv	ice levels	Sour	ce: Draft Roa	d Master Plan (C	TM, 2016/17)

6.7.4 Lists of Greater Tzaneen Municipality internal streets/roads.

Order (General by Ward)	Project Number	Village	Project
1	1.1.1	Senopelwa Village	Stormwater damaged main streets to be regravelled in Senopelwa to Masopha Senior Secondary School
2	1.1.2	Senopelwa Village	Stormwater damaged main streets to be regravelled in Senopelwa
3	1.1.3	Senopelwa Village	Main connector road between the four villages to be paved (Senopelwa, Matswa, Palana, Senakwe)
4	1.2.1	Mantswa Village	Main street in Mantswa to be regravelled
5	1.2.2	Mantswa Village	Matswa Village internal streets to be regravelled
6	1.3.1	Pelana Village	Pelana Village main street to be regravelled
7	1.3.2	Pelana Village	Pelana Village internal streets to be regravelled
8	1.4.1	Senakwe Village	Senakwe Village main street to be regravelled
9	1.4.2	Senakwe Village	Senakwe Village internal streets to be regravelled
10	1.4.3	Senakwe Village	Senakwe Village require traffic calming due to high accident rate on D3195 near the Mokwakwaila Post Office (RAL)
11	1.5.1	Maunatlala Village	Maunatlala Village main street to be regravelled
12	1.5.2	Maunatlala Village	Maunatlala Village internal streets to be regravelled

13	1.6.1	Moloko Village	Moloko Village internal street to be regravelled
14	1.6.2	Moloko Village	Moloko Village main streets to be regravelled
15	1.7.1	Patamedi Village	Patamedi Village main streets to be regravelled
16	1.7.2	Patamedi Village	Patamedi Village internal streets to be regravelled
17	1.8.1	Morapalala Village	Morapalala Village main streets to be regravelled
18	1.8.2	Morapalala Village	Morapalala Village internal streets to be regravelled
19	1.R.1	Morapalala Village	Link road between Ezakaya/Patamedi and Morapalala from D3198 to D3237 has drainage issues due to relief and requires stormwater drainage
20	1.SW.1	Senakwe Village	Low Water Bridge needed to link villages (Mantswa with Palana and Senakwe) near Senakwe Primary School
21	1.SW.2	Senopelwa Village	Low Water Bridge needed to link villages (Mokope with Senopelwa)
22	1.SW.3	Senopelwa Village	Low Water Bridge needed to link villages near Masopha Senior Secondary (Senopelwa with Mantswa)
23	1.SW.4	Senopelwa Village	Low Water Bridge needed to link villages (Mokope with Senopelwa)
24	1.SW.5	Senopelwa Village	Low Water Bridge needed to link villages near Senobela Clinic (Mokope with Senopelwa)
25	1.SW.6	Senopelwa Village	Low Water Bridge needed to link villages (Mokope with Senopelwa)
26	1.SW.7	Senopelwa Village	Low Water Bridge needed to link villages (Senopelwa with Mantswa)
27	1.SW.8	Senopelwa Village	Low Water Bridge needed to link villages (Mokope with Senopelwa)
28	2.1.1	Mawa	D3200 from Mokwakwaila to Mawa Road to be paved from D3187 up to Khewethwane High School and on to Mawa Primary School (RAL)
29	2.1.2	Mawa	D3229 from D3200 at Mawa Block 8 to Mawa Block 9 to be paved up to D3227 and Masefora Primary School (RAL)
30	2.1.3	Mawa	D3187 to be paved from Mokgwati Clinic eastwards to Lekwareng via Mashooro High School
31	2.1.4	Mawa Block 9	Cemetery in Mawa Block 9 access road to be regravelled
32	2.1.5	Mawa Block 8	Road from Mawa Block 8 to Mawa Block 5 regravelling and construction of a culvert.
33	2.1.6	Mawa Block 9	Require bridge on D3189 (RAL)
34	2.R.1	Mawa Block 8	D3198 from Mokwakwaila to Mawa Road to be paved (RAL)
35	3.1.1	Ga-Wale Village	Road from Mathabeni to Ramoshinyadi to be regravelled D3198 (RAL)
36	3.1.2	Ga-Wale Village	Road from Sethabe to Mawa Block 12 to be regravelled for the graveyard
37	3.1.3	Ga-Wale Village	Road from Bosetsi Joyce to Malatji Lawrence to be regravelled.
38	3.1.4	Ga-Wale Village	Road from Malatji Matome to Lekgowa Creche to be regravelled
39	3.1.5	Ga-Wale Village	Road from Ebeneze Lounge to Masedi Steyn to be regravelled.
40	3.1.6	Ga-Wale Village	Road from Makobo to Modidima to be regravelled
41	3.1.7	Ga-Wale Village	Road from Ooghoek School to Ramathoka to be regravelled.
42	3.1.8	Ga-Wale Village	Road from ZCC Church to main paved road to be regravelled
43	3.1.9	Ga-Wale Village	Road from Mawilies to Old graveyard to the paved road to be regravelled
44	3.1.10	Ga-Wale Village	Road from Steve Kapa to Mosina to be regravelled
45	3.1.11	Ga-Wale Village	Road from Ga-Wale/Ooghoek to Morwatshehla/Wale to be regravelled
46	3.2.1	Miragoma Village	Construction of bridge/culvert to Ramotshinyadi (D3198) (RAL)

47	3.2.2	Miragoma Village	Silver Street to be regravelled and crossing over the Merekome River
48	3.2.3	Miragoma Village	Road from Papala to Malapane Peter to be regravelled
49	3.2.4	Miragoma Village	Road from Masetla to Mabobe/Ramothwala to be regravelled
50	3.3.1	Radoo Village	Road from Xihoko taxi rank to Joppe to be regravelled. RAL D3252
51	3.3.2	Radoo Village	Road to Albert Mohale to Mochabi to be regravelled.
52	3.3.3	Radoo Village	Road from Danie Ngobeni to Matsebetsebe to be regravelled
53	3.3.4	Radoo Village	Road from Mooi Kahle to Shai Tarven to be regravelled
54	3.3.5	Radoo Village	Road fro Maimele to Mthombeni to be regravelled
55	3.3.6	Radoo Village	Road from Nkuna to Chomna Chop Spaza to be regravelled
56	3.3.7	Radoo Village	Road from Nkuna Lounge to Ndzungulwana School to be regravelled
57	3.SW.1	Ramotshinyadi	Low-water bridge/stormwater culverts required in Miragoma (Ramotshinyadi)
58	4.1.1	Nwamungololo	Road D3186 from Nwamungololo to D3198 to be paved. Damaged bridge to be repaired or new bridge constructed. (RAL)
59	4.1.2	Nwamungololo	Road from Nwamungololo (D3186) to Mookgo Block 6 via Seruluru to be paved, road signs to be installed and speed control to be installed.
60	4.2.1	Mookgo Block 7	Mookgo Block 7 road from Molokwane Primary School to Mamoding High School to be regravelled
61	4.2.2	Mookgo Block 7	Mookgo Block 7 road from Mamoding High School to Xiburi graveyard to be regravelled
62	4.2.3	Mookgo Block 7	Mookgo Block 7 internal road to be regravelled
63	4.3.1	Mookgo Block 6	Road to Raolane Spaza to Nkuna to be regravelled
64	4.3.2	Mookgo Block 6	Road to sport ground to be regravelled
65	4.4.1	Nwamungololo (Rikhotso) Village	Road from Mathebula Iris to Mahlaweto be regravelled
66	4.4.2	Nwamungololo (Rikhotso) Village	Road from Malatji Werewere to Marata Street to be regravelled.
67	4.4.3	Nwamungololo (Rikhotso) Village	Road from January Mdaka to Sebashe Café to be paved, road signs to be installed and speed control.
68	4.5.1	Xihoko Village	Road from taxi rank to white house to be regravelled.
69	4.5.2	Xihoko Village	Tapi Road to Peter Cross to be regravelled.
70	4.5.3	Xihoko Village	Road from tribal office to Mayimela to be paved, road signs and speed control installed.
71	4.5.4	Xihoko Village	Matlou Road at Day by Day to be regravelled
72	4.R.1	Xihoko Village	D3198 from Mokwakwaila to Mawa Road to be paved (RAL)
73	4.SW.1	Nwamungololo	D3186 bridge north of Nwamngololo requires stormwater damage repairs (RAL)
74	4.SW.2	Nwamungololo	D3186 require a bridge over donga just north of Nwamngololo (RAL)
75	5.1.1	Mosiphane Village	Road to Munyunyu Primary School in Mosiphane Village to be regravelled
76	5.1.2	Mosiphane Village	Teeges Street via East extension in Mosiphane Village to be regravelled
77	5.1.3	Mosiphane Village	Road from Manchester Sports Ground to Munyunyu School in Mosiphane Village to be regravelled
78	5.1.4	Mosiphane Village	Main Street from Raulph Street to Sithole Street in Mosiphane Village to be regravelled
79	5.1.5	Mosiphane Village	Mugodeni Clinic acess street in Mosiphane Village to be regravelled
80	5.1.6	Mosiphane Village	Monyela Street up to Ngomana Street in Mosiphane Village to be regravelled

81	5.2.1	Mugwazeni Village	January Street in Mugwazeni Village to be regravelled
82	5.2.2	Mugwazeni Village	Moses Letseparela Street in Mugwazeni Village to be regravelled
83	5.2.3	Mugwazeni Village	Anania Street in Mugwazeni Village to be regravelled
84	5.2.4	Mugwazeni Village	Engine Street in Mugwazeni Village to be regravelled
85	5.2.5	Mugwazeni Village	Derrick Ngobeni Street in Mugwazeni Village to be regravelled
86	5.2.6	Mugwazeni Village	Zahel Street in Mugwazeni Village to be regravelled
87	5.2.7	Mugwazeni Village	Mathebula Spaza access street and new village extension road in Mugwazeni Village to be regravelled
88	5.2.8	Mugwazeni Village	Malubana Primary School to cemetery in Mugwazeni Village to be regravelled
89	5.3.1	Akanani Village Extension	Road from Nkambako Primary School to Akanani School and new village extension. Requires culverts.
90	5.3.2	Akanani Village Extension	Road from Bingo Spaza to Ngomana construction of new culvert/bridge
91	5.3.3	Akanani Village Extension	Akanani School Street from Mojoloba Spaza to Akanani North Extension regravelling
92	5.3.4	Akanani Village Extension	Malubana Primary School to cemetery to be regravelled
93	5.4.1	Maweni Village	Machete Street in Maweni Village to be regravelled
94	5.4.2	Maweni Village	Nkambako Supermarket to Majoloba Spaza via Maweni Cemetery to be regravelled
95	5.4.3	Maweni Village	Road from Maweni Clinic to Mathebula Street (Question Mark Ground) regravelling
96	5.4.4	Maweni Village	Road from Malubani Cemetery to Lucas Spaza via Shining Stars Sports Grounds regravelling
97	5.4.5	Maweni Village	Magwahwa High School to Akanani Primary School. To be regravelled
98	5.5.1	Malubani Village	Headman Malubani Street regravelling
99	5.5.2	Malubani Village	Vhulakanjani Primary School to Monyela Farm, Janeth Tavern, ZCC Church and PP Church to be regravelled in Malubani Village
100	5.5.3	Malubani Village	Nkasha Street (to Maheda Sports Ground, Rampedi Tavern) regravelling
101	5.5.4	Malubani Village	Mamitwa Street (to Alone and Jack Scrapyard) regravelling
102	5.5.5	Malubani Village	Road from Meshack Spaza to Gubuza Farm regravelling
103	5.5.6	Malubani Village	Low water bridge required. Difficult for learners during rain season
104	5.6.1	Mackery Village	AFM Church to Headman Mackery regravelling
105	5.6.2	Mackery Village	Road from Malubani School to Xipodzo bridge regravelling
106	5.6.3	Mackery Village	Road from Malubani Cemetery to Ten Ten Supermarket regravelling
107	5.6.4	Mackery Village	Buddrick Street to Suprice Driving School regravelling
108	6.1.1	Joppe Village	Joppe internal street via Gorshel to be regravelled
109	6.1.2	Joppe Village	Road from Nwamugewu to Staff Zitha to be regravelled
110	6.1.3	Joppe Village	Road from Mavabaza Primary School to D3252 to be regravelled.
111	6.1.4	Joppe Village	Road from Riswa John to Taxson Mkhavana to be regravelled
112	6.2.1	Mavele Village	Mavele Main Street to be regravelled
113	6.2.2	Mavele Village	Road from Baloyi Café to Magirigamba Street to be regravelled
114	6.2.3	Mavele Village	Mashere Street to the bottle store to be regravelled
115	6.2.4	Mavele Village	Road from Mavele Primary to the graveyard to be regravelled
116	6.2.5	Mavele Village	Road from the reservoir to Tlarihami Creche to be regravelled

117	6.3.1	Pjapjamela Village	Pjapjamela Main Street to be regravelled
118	6.3.2	Pjapjamela Village	Sakajan Street to Hitekani Gard to be regravelled
119	6.3.3	Pjapjamela Village	Former Councellor Baloyi Street to Zoo Tavern to be regravelled
120	6.3.4	Pjapjamela Village	Road from Windus to Nelson Ngobeni to be regravelled
121	6.3.5	Pjapjamela Village	Bingo Street to Frederic Mkhatshwa to be regravelled
122	6.3.6	Pjapjamela Village	Hendry Ntimbani Street to Phides Street to be regravelled
123	6.4.1	Runnymede	Road to Runnymede Primary School to be regravelled
124	7.1.1	Seopeng	Paved road to two schools (Kheophene Primary School and Semarela Secondary School) has potholes and has to be resurfaced (steep gradient)
125	7.1.2	Seopeng	Road at Motarapana in Seopeng to be regravelled
126	7.2.1	Mathomeng	Road to Modipe Secondary School in Mathomeng to be regravelled
127	7.3.1	Morwasetla	Road D1350 from Madumane to Morwasetla to be paved. (RAL)
128	7.SW.1	Seopeng	D1350 stormwater issues through Seopeng at Botludi Primary School (RAL)
129	7.SW.2	Seopeng	Stormwater at Botludi Primary School through Seopeng at Botludi           Primary School (RAL)
130	8.1.1	Semarela Village	Main road from Morutji to Semarela Village to be paved
131	8.1.2	Semarela Village	Regravel Sengange Street in Semarela Village
132	8.1.3	Semarela Village	Regravel ZCC Street in Semarela Village
133	8.1.4	Semarela Village	Schuping Street regravelling
134	8.1.5	Semarela Village	Rasetelo Street regravelling
135	8.1.6	Semarela Village	Maletere Street regravelling
136	8.2.1	Sethone Village	Road from Mmarakeng to Ramawela regravelling
137	8.2.2	Sethone Village	Road from Fruitshop to Sports Ground regravelling
138	8.2.3	Sethone Village	Road from Bus Stop to Kgorong regravelling
139	8.2.4	Sethone Village	Road from Bus Stop to Mogobi regravelling
140	8.2.5	Sethone Village	Road from Spiro to Sethone Primary School regravelling
141	8.3.1	Relela Village	Pave Main Road from Bus Stop to Relela Cemetery
142	8.3.2	Relela Village	Pave road from Mailula Reuben to Mathibela and Mabje A Kgoro Primary School
143	8.3.3	Relela Village	Road from Makete to Mapula Mawai regravelling
144	8.3.4	Relela Village	Road from Manaleng to Letsie regravelling
145	8.3.5	Relela Village	Road from Gideon to Rihlamfu regravelling and construction of a bridge/culvert.
146	8.3.6	Relela Village	Road from Bus Stop to Motrousi and Montopi regravelling
147	8.3.7	Relela Village	Road from Two for Joy to Mission Centre regravelling
148	8.3.8	Relela Village	Road from Ngobeni to Mokwena regravelling
149	8.3.9	Relela Village	Road from Sebopetsa to Shabri regravelling and realigning around electric pole within the road reserve/repositioning the electric pole
150	8.3.10	Relela Village	Road from Sebopetsa to Mmola regravelling
151	8.3.11	Relela Village	Road from Bus Stop to Ramatsoma regravelling
152	8.3.12	Relela Village	Main Road from Bus Stop to Ramatsome High School regravelling

153	8.3.13	Relela Village	Mable a Kgoro ro Manareng Day Care to be regravelled
154	8.4.1	Ramphelo/Seeteni Village	Road from Selepe to Mphatasediba regravelling
155	8.4.2	Ramphelo/Seeteni Village	Road fro Madiba to Ramatshie regravelling
156	8.R.1	Ramphelo/	Pave road to improve access to school (Mabje A Kgoro Primary School)
157	8.SW.1	Bokhuata	Adress stormwater issues in area between Relela and Sethome (Ward 8)
158	8.SW.2	Semarela Village	Adress stormwater issues in area around Mapitula
159	8.SW.3	Ramphelo	Upgrade low water bridge to improve access to school (Mabje A Kgoro Primary School)
160	8.SW.4	Relela Village	D3175 adress stormwater issues in Relela (RAL)
161	8.SW.5	Ramphelo	Upgrade low water bridge to improve access to school (Mabje A Kgoro Primary School)
162	8.SW.6	Relela Village	Adress stormwater issues in Relela to cemetery
163	8.SW.7	Relela Village	D3175 adress stormwater issues in Relela (RAL)
164	8.SW.8	Relela Village	Adress stormwater issues in Relela east of Mabje a Kgoro Primary School
165	9.1.1	Mopje Village	Pave road to Mopye High School and Tlhapedi Primary School in Mopye Village
166	9.1.2	Mopje Village	Tlapedi Primary School to Eskom via Cemetery regravelling
167	9.1.3	Mopje Village	Road from Headman Rabothata to Mopje High School regravelling
168	9.1.4	Mopje Village	Road from Rabothata to Khoza regravelling
169	9.1.5	Mopje Village	Road from Ramalepe to Mafoho regravelling
170	9.1.6	Mopje Village	Road from Tlapedi to Gezi regravelling
171	9.1.7	Mopje Village	Magigiyela Road regravelling
172	9.1.8	Mopje Village	Road from Motupa to Maake regravelling
173	9.1.9	Mopje Village	Road from Thabo Spaza to Headman regravelling
174	9.1.10	Mopje Village	Road to graveyard to be regravelled
175	9.2.1	Sebabane Village	Road from Moretli to Headman Kgatla (via cemetery) regravelling.
176	9.2.2	Sebabane Village	Road from Moretli to Sebabane (Mopje High School) regravelling
177	9.3.1	Kgwekgwe Village	Road from Sekholomela to Kelekeshe (via Makgomola ) regravelling
178	9.3.2	Kgwekgwe Village	Road from Maenetja to Kelekeshe (via Motsai) regravelling
179	9.3.3	Kgwekgwe Village	Road from Khethapoye Primary School to Pastor Lekota regravelling
180	9.3.4	Kgwekgwe Village	Road from Khethapoye bus stop to Kgwekgwe (via Moyaba) low level bridge at Sefote.
181	9.3.5	Kgwekgwe Village	Bridge upgrade
182	9.4.1	Thako Village	Pave earth road to Thako Sefolwe Primary School and Malemela Primary School due to steep gradient and slippiryness when wet
183	9.4.2	Thako Village	Road from Sophe Spaza to Lebepe Church (via Tipeni) regravelling
184	9.4.3	Thako Village	Road from Mooshapoko to Kgwekgwe regravelling
185	9.4.4	Thako Village	Road from Mokhubidung to Jokong Assembles of God regravelling
186	9.4.5	Thako Village	Bridge required
187	9.5.1	Moleketla	Road from Lelope to Moshakgatepeng regravelling
188	9.5.2	Moleketla	Road from Selokela to Makola Dimpompini regravelling

189	9.5.3	Moleketla	Road from Kelekeshe to Mputlu regravelling
190	9.R.1	Motupa Village	Pave earth road to Tlhapedi Primary School due to steep gradient and slippiryness when wet
191	9.R.2	Motupa Village	Pave earth road to Tlhapedi Primary School due to steep gradient and slippiryness when wet
192	10.1.1	Marirone	Leoka to Mokgwathi Main Road to be paved
193	10.1.2	Marirone	Mamokhere village to Malatji Street stormwater damage to be repaired
194	10.1.3	Marirone	Road to Marirorone Cemetery to be regraveled
195	10.1.4	Marirone	Mamporte Street to be regravelled
196	10.1.5	Marirone	Mathipa village to Lebea Street to be regravelled
197	10.1.6	Marirone	Eketleng Street to be regravelled
198	10.1.7	Marirone	Molekane Street in Ramawela to be regravelled
199	10.1.8	Marirone	Road to Pholoahlaba Primary School to be regravelled
200	10.2.1	Kubjane Village	Road to Kubjane Cemetery to be regravelled
201	10.2.2	Kubjane Village	Mpope Street to be regravelled
202	10.2.3	Kubjane Village	Momamo Street to be regravelled
203	10.3.1	Motupa Village	Balepeng Street to be regravelled
204	10.3.2	Motupa Village	Molewa to English Street to be regravelled
205	10.3.3	Motupa Village	Hoshane Street to be regravelled
206	10.3.4	Motupa Village	Mohlaphone Street to be regravelled
207	10.3.5	Motupa Village	Motupa Kgomo Street to be regravelled
208	10.SW.1	Mapitula	Address stormwater issues in Mapitula around Mapitlula Primary and D1327 (stonepitching and shaping road and side drains) (RAL and GTM)
209	10.SW.2	Mapitula	Address stormwater issues in Mapitula at Stanley Mopai Secondary School
210	10.SW.3	Mapitula	Low water bridge Required in Mapitula
211	11.1.1	Ward11	D3175 RAL regravel road
212	11.1.2	Ward11	RAL D1327 to pave
213	11.1.3	Ward11	Regravel all link roads to schools
214	11.1.4	Ward11	Fobene to Bukhuata regravel
215	11.1.5	Ward11	Fobene to Mandlakzi regravel
216	11.SW.1	Ward11	Improve stormwater drainage (Add culverts) on gravel road linking Fobene with Babanana
217	12.R.1	Nwamitwa, Mandlhazi	Regravel road to Mandlhazi cemetery from D3247
218	12.SW.1	Nwamitwa, Mandlhazi	Regravel road and address stormwater issues in Mandlhazi
219	13.1.1	Mbekwani Village	Road from Mbekwana to Mandlakazi to be regravelled
220	13.1.2	Mbekwani Village	Mother Street to be regravelled
221	13.1.3	Mbekwani Village	Banda Street to be regravelled
222	13.1.4	Mbekwani Village	Mfeyisi School Road to be regravelled
223	13.1.5	Mbekwani Village	White House Street to be regravelled
224	13.1.6	Mbekwani Village	Puyi Spaza Shop Street to be regravelled

225	13.1.7	Mbekwani Village	Willemina Street to be regravelled
226	13.1.8	Mbekwani Village	Dudu Street to be regravelled
227	13.1.9	Mbekwani Village	Gift Khosa Street to be regravelled
228	13.1.10	Mbekwani Village	Bampi street to be regravelled
229	13.1.11	Mbekwani Village	Silese Street to be regravelled
230	13.1.12	Mbekwani Village	Vhelemu Supermarket Street to be regravelled
231	13.2.1	Mandlakazi extension	Gomu Tarven Street to be regravelled
232	13.2.2	Mandlakazi extension	Devilious Street to be regravelled
233	13.2.3	Mandlakazi extension	Mholombo Street to be regravelled
234	13.2.4	Mandlakazi extension	Headman Madumelani Street to be Regravelled
235	13.2.5	Mandlakazi extension	Mnisi/Kapela Street to be regravelled
236	13.2.6	Mandlakazi extension	Ndlovu/Manyangatsani Street to be regravelled
237	13.3.1	Mandlakazi old settlement	Africa Street to be regravelled
238	13.3.2	Mandlakazi old settlement	Tsakani Primary Street to be regravelled
239	13.3.3	Mandlakazi old settlement	Risaba Street to be regravelled
240	13.3.4	Mandlakazi old settlement	Mageza Street to be regravelled
241	13.3.5	Mandlakazi old settlement	Mabata Street to be regravelled
242	13.3.6	Mandlakazi old settlement	Road from Nwanyembula to Seda Street to be regravelled
243	13.3.7	Mandlakazi old settlement	Pinaar Street to be regravelled
244	13.R.1	Nwamitwa	Regravel road and address stormwater issues on earth road linking Nwamitwa and Fofoza
245	13.SW.1	Mandlakazi	Address stormwater issues in Mandlakazi
246	13.SW.2	Mandlakazi	Add sidedrains on D3248 in Mandlakazi to relay stormwater away from 13.SW.1 between Tsakani and Fofoza (RAL)
247	14.1.1	Tzaneen	Repair potholes and overlay Deerpark Road (D978) and Tarentaal Rand Intersection (RAL)
248	14.1.2	Tzaneen	Install speedhump on Aqua Street between John Smit and Maritz Street In Tzaneen Ward 14
249	14.1.3	Tzaneen	Resolve fountains and subsoil drainage issues between Voortrekker Road and Maritz Street
250	14.1.4	Tzaneen	Reseal roads in Tzaneen Ext 6
251	15.1.1	Tzaneen	Resolve stormwater issues at Tzaneen Taxi Rank
252	15.1.2	Tzaneen	Rehabilitate R36 through Tzaneen (Sepekoe, Circle, Claude Wheatley) (SANRAL 2017)
253	15.1.3	Tzaneen	Resolve stormwater issues in Tzaneen CBD (Messer/Kew) due to fountains
254	15.1.4	Tzaneen	Resolve stormwater issues at Tzaneen in Kew Street
255	15.1.5	Tzaneen	Install speedhump on Billy Maritz Street In Tzaneen Ward 15
256	15.1.6	Tzaneen	Van Velden Street from R36 to Tooley Street: Rehabilitate paved road and address fountain/subsoil water issues (truck use road as alternative to R36 through town)
257	15.1.7	Tzaneen	Rehabilitate Sapekoe/Plantasie Street in Tzaneen Industrial Area
258	15.1.8	Tzaneen	Rehabilitate Impala Street in Tzaneen Industrial Area
259	15.1.9	Tzaneen	Reseal roads in Tzaneen

260	15.1.10	Tzaneen	Rehabilitate Agatha Street main road into Tzaneen CBD via Tzaneen Laerskool
261	16.1.1	Haenertsburg	Pave road to Haenertsburg cemetery
262	16.1.2	Haenertsburg	Pave road to Haenertsburg refuse site (RAL)
263	16.2.1	George's Valley	Repair potholes at bridge at the Hub along Georges Valley Road (D1286) (RAL)
264	16.3.1	Topana Village	Regravel road (D3762) from Khujwana to Lenyenye (RAL)
265	16.3.2	Topana Village	Serorobele Secondary School Road Regravelling
266	16.3.3	Topana Village	Thabeng Primary School Road Regravelling
267	16.3.3	Topana Village	Road to Sikhathi Primary School regravelling
268	16.4.1	Sagabeni	Road to Joseph Mantja Junior Primary School to be regravelled
269	16.4.2	Sagabeni	Road to Topana graveyard regravelling and a low level bridge
270	16.5.1	Khujwana Village	Road to Khujwana graveyard paving and stormwater drainage.(RAL)
271	16.5.2	Khujwana Village	Road to Khujwana Primary School to be regravelled
272	16.5.3	Khujwana Village	Road to Khujwana Dam regravelling and low level bridge
273	17.1.1	Mokgolobotho	Road through Mokgolobotho to be paved (Rain washes road away)
274	17.1.2	Dan Village	Fix Potholes along main road through Dan (alternative to R36)
275	17.R.1	Mokgolobotho	Regravel earth road through Mokgolobotho to give alternative route for taxis to pick up people than using R36
276	17.R.2	Mokgolobotho	Pave road through Mokgolobotho to give alternative route for vehicles to bypass the congested R36/D673 intersection
277	17.R.3	Mokgolobotho	Regravel road through Mokgolobotho from R36 via Sebone Primary School
278	18.1.1	Khujwana Village	Stormwater measures needed for flooding of road in Khujwana
279	18.2.1	Mohlaba Cross	Stormwater measures needed for flooding of roads in Mohlaba Cross
280	18.3.1	Dan Village/Makgolobotho	Road to graveyard in Dan Village to be regravelled
281	18.3.2	Dan Village/Makgolobotho	Regravel roads in Dan village and address stormwater issues
282	18.3.3	Dan Village/Makgolobotho	Low level bridge required
283	18.SW.1	Petanenge	Low level bridge required to connect Petanenge with Dan Village
284	18.SW.2	Mbambamencisi	Mbambamencisi stormwater repairs on various streets
285	19.1.1	Nkowankowa	Road from Kulani to Mondlane Section (via the Brickyard) repair/resurfacing
286	19.1.2	Nkowankowa	Regravel Kaya Street in Nkowankowa
287	19.1.3	Nkowankowa	Regravel road from Plaza to Chodesa in Nkowankowa
288	19.1.4	Nkowankowa	Regravel Nyandayeye Street from Codesa to Testing grounds
289	19.1.5	Nkowankowa	Rehabilitate road D5011 from Hoxani to Mariveni by RAL
290	19.R.1	Nkowankowa	Rehabilitate (asphalt overlay and base reconstruction) of main road (D5011) through Nkowankowa (RAL)
291	20.1.1	Dan Village	Main Road to R36/Build It/P&L hardware via Dan Village requires pothole repairs
292	20.1.2	Dan Village	Road to Dan Village cemetery regravelling and stormwater drainage
293	20.1.3	Dan Village	Road from Dan Village to Ka-Mohlaba low level bridge
294	20.1.4	Dan Village	Ka-Mohlaba internal streets stormwater drainage and regravelling

295	20.1.5	Nkowankowa	Rehabilitate (asphalt overlay and base reconstruction) of main road through Mbambamencisi and Nkowankowa
296	20.1.6	Nkowankowa	Rehabilitate (asphalt overlay and base reconstruction) of main road through Dan Village (also taxi route)
297	20.1.7	Nkowankowa	Rehabilitate (asphalt overlay and base reconstruction) shortcut from D5011 to Dan Village
298	21.1.1	Nkowankowa Block B	Gwayimana Street regravel
299	21.1.2	Nkowankowa Block B	Makgoro Street regravel
300	21.1.3	Nkowankowa Block B	Magatla Street regravel
301	21.1.4	Nkowankowa Block B	Mangatlo Street regravel
302	21.1.5	Nkowankowa Block B	Mangatlo Street regravel
303	21.1.6	Nkowankowa	Regravel internal roads and resolve stormwater issues in Nkowankowa to Bombeleni Primary School (Road 1)
304	21.1.7	Nkowankowa	Regravel internal roads and resolve stormwater issues in Nkowankowa to Bombeleni Primary School (Road 2)
305	21.2.1	Nkowankowa Block C	Regravel street to UPC Church
306	21.2.2	Nkowankowa Block C	Regravel street from Nkwashu scrapyard to Masungulo School
307	21.2.3	Nkowankowa Block C	Regravel street to Shikwambana Spaza Shop
308	21.2.4	Nkowankowa Block C	Regravel street to Nazareth Church
309	21.2.5	Nkowankowa Block C	Regravel street to Section C taxi rank
310	21.2.6	Nkowankowa Block C	Regravel street to indoor sports centre
311	21.2.7	Nkowankowa Block D	RAL D5011 Regravel street from Hoxani to Mariveni
312	21.3.1	Nkowankowa Block D	Rehabilitate (asphalt overlay and base reconstruction) of main road (Dr Mongwe Road) between Section D and Section C of Nkowankowa
313	21.3.2	Nkowankowa Block D	Regravel street to Madiba Tuckshop
314	21.3.3	Nkowankowa Block D	Regravel street to Pastor Maluleka Church.
315	22.1.1	Khoho	Complete paving of road D3767 to graveyard in Khoho (RAL) (Contract has stopped)
316	22.1.2	Khoho	Regravel Old Malaria Street in Khoho
317	22.2.1	Rita	Regravel road to Rita graveyard
318	22.2.2	Rita	Regravel connector road between RAL roads (D3767 and R36) in Rita
319	22.3.1	Mangweni	Construct low water bridge in Mangweni on road to cemetery
320	22.4.1	Lefara	Pave road to school
321	22.4.2	Mafarana	Regravel D3767 to Mafarana cemetery (RAL road to be done by GTM)
322	23.1.1	Mariveni	Pave road - Houses get a lot of dust
323	23.1.2	Mariveni	Road to clinic - fix potholes, regravel
324	23.1.3	Mariveni	Road with rail crossing, Flooding/muddy when it rains
325	23.1.4	Mariveni	Stormwater measures
326	23.1.5	Mariveni	Community unhappy with quality of road construction 2015,Soil blows onto tar Poor (RAL)
327	23.1.6	Mariveni	Bridge required learners walk to school
328	23.1.7	Mariveni	Water pipes leak and damage road
329	23.1.8	Mariveni	Road to be regravelled due to rain damage in Mariveni

330	23.1.9	Mariveni	Road to be regravelled due to rain damage in Mariveni
331	23.1.10	Mariveni	Install culverts to improve cross drainage and regravel
332	23.1.11	Mariveni	Regravel entrance road to Mariveni C
333	23.1.12	Mariveni	Road slippery when wet, improve stormwater measures and regravel
334	23.1.13	Mariveni	Road in poor condition, poor intersection. Regravel road and upgrade intersection
335	23.1.14	Mariveni	Road requires a culvert
336	23.1.15	Mariveni	Road to graveyard requires culverts and reshaping/stormwater measures as water ponds after rain
337	23.1.16	Letsitele	Pothole repairs and reseal internal roads in Letsitele
338	23.1.17	Letsitele	New road in Letsitele from garage to hill
339	23.2.1	Letsitele	Upgrade D8 through Letsitele (RAL)
340	23.2.2	Letsitele	Pothole repairs in Letsitele
341	23.SW.1	Shipungu	Address stormwater issues on D3986 near Shipungu (RAL) and regravel road
342	24.1.1	Sasekane	Road to Tinghitsi Primary School in Sasekane to be regravelled
343	24.2.1	Mohlaba Head Kraal	Road to graveyard in Mohlaba Head Kraal to be regravelled
344	24.3.1	Petanenge	Internal road in Petanenge from taxi rank to be regravelled
345	24.3.2	Petanenge	Road to Marito Combined Primary School in Petanenge to be regravelled
346	24.3.3	Petanenge	Road to graveyard in Petanenge to be regravelled
347	24.4.1	Makotlo	Internal road in Makotlo to Malwandla Primary School to be regravelled
348	24.4.2	Makotlo	Road linking Sangoma with Makotlo to be reshaped and attention to stormwater
349	24.4.3	Makotlo	Road from D3766 to Zangoma Clinic be regravelled
350	25.1.1	Tsanko	Road to Nyantshiri Primary School to be regravelled
351	25.1.2	Mulati	Road D3768 to Library to be regravelled (RAL)
352	25.1.3	Sedan	Internal road in Sedan to D3767 to be regravelled
353	25.1.4	Mulati	Road to cemetery in Mulati to be regravelled
354	25.1.5	Mafarana	Road to schools in Mafarana to be regravelled
355	25.1.6	Sedan	Address stormwater issues inside Sedan village
356	25.5.1	Bonn	Road to drop-in centre and Mbangwa Primary School in Bonn to be regravelled
357	25.SW.1	Sedan	Upgrade low-water bridge on D3767 through Sedan (RAL)
358	26.1.1	Hweetji	D3896 to be regravelled (RAL)
359	26.1.2	Ward 26	Road D3772 from Julesburg to old Bordeux to be regravelled (RAL)
360	26.1.3	Rhulani	Road from Julesburg to Rhulani Primary School to be regravelled
361	26.1.4	Rhulani	Regravel all internal roads within Rhulani
362	26.SW.1	Ward 26	Replace existing low water bridge with bridge
363	27.1.1	Malekeke	Road from D3893 to D3890 to be regravelled
364	27.1.2	Malekeke	Road from Bokgaga High School to Malekeke and D4132 to be regravelled
365	27.1.3	Shiluvane	Road to Shiluvana Hospital from D4132 in Shiluvane to be regravelled

366	27.1.4	Malekeke	Road from D4122 to Khataza High School in Shiluvane to be regravelled
367	27.1.5	Pharare	Road from Malatji to Mmasathwana via Nyesa in Pharare to be regravelled
368	27.1.6	Pharare	Road from Cell C to Phepeni to be regravelled
369	27.1.7	Pharare	Road to church in Pharare to be regravelled
370	27.1.8	Shiluvane	Road to Shiluvane graveyard to be regravelled
371	27.1.9	Malekeke	Road from Shiluvane to Shoromone village via Shiluvane west to be regravelled
372	27.1.10	Malekeke	Road from Sonkwa Magret to Mahhlo via Chippa in Mogapeni to be regravelled
373	27.1.11	Myakayaka	Regravel internal roads in Myakayaka
374	28.1.1	Burgersdorp	Regravel road to Carlotta HIV Clinic in Burgersdorp between D3769 and R36
375	28.1.2	Burgersdorp	Road to Timangeni School to be regravelled
376	28.1.3	Burgersdorp	Address stormwater issues on D3769 through Burgersdorp to reduce flooding in town (RAL)
377	28.2.1	Gabaza	Road to Gabaza/Moime graveyard to be regravelled and stormwater issues addressed
378	28.3.1	Phephene	Road to Phephene graveyard to be regravelled
379	28.3.2	Phephene	Road D3892 from D3770 to 2 schools (Phepene L&H Primary School and Molati Primary School) to be regravelled (RAL)
380	28.4.1	Pharare	Drift Floods - fix stormwater issues in Pharare
381	28.R.1	Gabaza	Address stormwater issues on gravel road D3769 (RAL)
382	29.1.1	Sunnyside	Rehabilitate D3770 through Sunnyside (RAL)
383	29.1.2	Burgersdorp	Grading and regravelling of all internal streets (Sunnyside/Burgersdorp)
384	29.1.3	Burgersdorp	Road to Phepheni graveyard to be regravelled
385	30.1.1	Ramalema	Road to Mabushe High School in Ramalema to be regravelled
386	30.1.2	Ramalema	Road to Malesa cemetery in Maselapata to be regravelled
387	30.1.3	Ramalema	Road to Phiriyanka cemetery to be regravelled
388	30.1.4	Ramalema	Road to Nelson Ramodike Secondary School in Ramalema to be regravelled
389	30.1.5	Ramalema	Road from Ramalema to Maselepate to be regravelled and stormwater issues addressed
390	30.1.6	Ramalema	Regravel internal roads in Ramalema
391	30.R.1	Ramalema	Road from Ramalema to Lenyenye to be paved and stormwater issues to be addressed
392	30.R.2	Ramalaema	Regravel Road D3881 (RAL)
393	31.1.1	Moime	Road to Moime/Lenyenye graveyard and Mogoboya Ramodike Primary School to be regravelled
394	31.1.2	Moime	Regravel internal road in Moime and address stormwater issues to link D4157 with D3881
395	31.1.3	Lenyenye	Regravel internal road and address stormwater issues in Lenyenye south of Matsetseu Combined School and Lenyenye Sport Stadium
396	31.1.4	Lenyenye	Regravel internal road and address stormwater issues in Lenyenye to Marumogase Primary School
397	31.1.5	Lenyenye	Regravel internal road and address stormwater issues in Lenyenye south of Matsetseu Combined School and Lenyenye Sport Stadium and R36
398	32.1.1	Moime	Road between Bridgeway and Moime to be paved

399	32.1.2	Moime	Regravelling of internal streets at Moime
400	32.1.3	Moime	Regravelling of internal streets at Muhlaba Cross
401	32.1.4	Moime	Regravelling of internal streets at Shikwambana
402	32.1.5	Moime	Regravelling of internal streets at Wisani
403	32.1.6	Moime	Road to Moime graveyard to be regravelled
404	32.1.7	Xikwambana	Upgrade gravel access road D4157 to paved road from R36 to Xikwambana (RAL)
405	32.SW.1	Ward 32	Current bridge to be checked
406	33.1.1	Ward 33	Road to Thabina Cemetery in Moime to be regravelled
407	33.1.2	Ward 33	Road from Mhlava Cross to Moime to be regravelled
408	33.1.3	Ward 33	Road from Lenyenye to Mmashile to be regravelled
409	33.1.4	Ward 33	Road D3880 from Lenyenye to Thabina to be regravelled (RAL)
410	33.1.5	Ward 33	Main Road D3880 to Thabina to be regravelled (RAL)
411	33.1.6	Ward 33	Road from Thabina to Rasebelane to be regravelled
412	33.1.7	Ward 33	Road from Leolo to Bokgaga to be regravelled
413	33.1.8	Ward 33	Road from Mmashile to graveyard to be regravelled
414	33.1.9	Ward 33	Mmaphala to graveyard to be regravelled
415	33.1.10	Ward 33	Road to Mmaphala graveyard to be regravelled
416	33.1.11	Ward 33	Road from Ramoraqa to Ramoba to be regravelled
417	33.1.12	Ward 33	Road from Mosorone to Tribal to be regravelled
418	33.1.13	Ward 33	Road from Maake to Serare to be regravelled
419	33.1.14	Ward 33	Road from Maake to Dipatsene to be regravelled.
420	33.1.15	Ward 33	Road from tribal to graveyard to be regravelled
421	33.1.16	Ward 33	Road to private graveyard in Yosmit to be regravelled
422	33.1.17	Ward 33	Road to private graveyard in Yosmit to be regravelled
423	33.1.19	Moime	Stormwater measures required
424	34.1.1	Khopho/Longvalley	Road D3873 from Lephaphane to Dipeng regravelling (RAL)
425	34.2.1	Lephaphane/Mahlongwe	Road from Mmarakeng to Craighead regravelling
426	34.2.2	Lephaphane/Mahlongwe	Road from Matapa to Ga-Majele bottlestore regravelling
427	34.3.1	Rasebalane	Road to Mogabe Primary School and Mahlane High School in Lephepane to be regravelled
428	34.3.2	Rasebalane	Mogabe Road to Ga-Pendah - low level bridge
429	34.3.3	Mogoboya	Internal roads in Mogoboya to be regravelled
430	34.4.2	Mogoboya	Regravel road to Lehphepane Primary School
431	34.4.3	Khopo	Regravel road to Mokhapa High School
432	34.4.4	Khopo	Regravel road to Maje Primary School
433	34.SW.1	Khopo	Low water bridge in Khope
434	34.SW.2	Mogoboya	Low water bridge in Mogoboya
435	35.1.1	Tshidinko	Road from Tsidinko to Ga-Rashiveshele/Semana Cemetery regravelling and a bridge/culvert at Mogabe River.
436	35.1.2	Tshidinko	Crossing to graveyard - culvert required

437	35.3.1	Sepopo	Road from Maake Clinic to Bessie Maake High School and Majakaneng cemetery regravelling and bridge/culvert next to Ga- Titos General Dealer
438	35.3.2	Sepopo	Road from Rasemana High Sschool to Lenyenye and Nelson Ramodike High School upgrading and installation of stormwater drainage with two culverts.
439	35.3.3	Sepopo	Road from Sefatene to Maake Clinic Main Street upgrading and installation of stormwater drainage.
440	35.4.1	Ramalema	Semana primary School to Dr. CN. Phathudi hospital link road link streets upgrading, installation of stormwater drainage and two culverts.
441	35.4.2	Ramalema	Road from Tsidinko to Makhubidung upgrading, installation of storwater drainage and a bridge at Semana river.
442	35.5.1	Shiluvane	Topana Scrapyard to Semana Cemetery access road upgrading and installation of stormwater drainage and one culvert.
443	35.6.1	Masepalata	Culvert required
444	35.7.1	Sunnyside	Mokhomotji to Ba-Tlabine brick yard regravelling and a bridge /culvet next to The Real Tavern
445	35.R.1	Maselapa	Pave link road between Maselapata and Mokomotsie to link D3890 with D3881

### Source: GTMRoads and Storm water Master Plan (Draft) 2016/17

#### 6.8 Roads and Storm waterChallenges

- Insufficient funding for maintenance of municipal gravel roads and internal streets
- Insufficient funding for re-gravelling and tarring of municipal roads
- Insufficient funding for construction of storm water drainage systems
- There is no enough machinery for maintenance of gravel roads
- There are no enough general workers to construct stone pitching, wing walls and other maintenance related tasks which need to be done by general workers.
- The municipality is sometimes forced to maintain roads which need to be attended to by the Department of Roads and Transport as they take too long to maintain them. This has a negative effect on our programme and budget.

#### 6.9 Solutions for challenges

- Road management system to help with maintenance of all surfaced / paved roads estimated at R1, 5 million.
- Priority be given to the tarring of the remaining gravel roads in townshipslike Nkowankowa and Lenyenye.
- Employment of general workers for roads and storm water maintenance
- Purchasing of the following machinery will help in improving the level of roads maintenance service delivery:
  - 4 x Graders
  - 2 x Excavators
  - 1 x Bulldozer
  - 1 x Low Bed

#### 6.10 Roads and Storm water backlogs

• There is a backlog on roads and storm water since that 2834.87 km of roads are still gravel and some of the tarred roads need rehabilitation.

#### 6.11 HIV/AIDS mainstreaming on Roads and Storm water

- The provision of quality and accessible roads in our communities is critical for the provision of quality health care for our people.
- The provision of workplace HIV and AIDS education interventions to construction workers on site will also increase levels of HIV knowledge and responsibility

#### 6.12 Gender mainstreaming on Roads and Storm water

- The municipality should begin to look at a gender perspective in the design of rural roads operations to improve the quality of both roads and road maintenance, promote overall entrepreneurial capacity, and increase job opportunities for women.
- Increasing women involvement in small-scale contracting also adds to their income-generating options. However, there are constraints on their involvement in labour-based works. These include' negative perceptions by men, both within the household and the community as well as contracting procedures that may inadvertently exclude women. Male prejudice must be reduced and provisions that ensure that contractors comply with measures to ensure gender equality must be enforced.
- The municipality must stimulate the development of female-owned construction enterprises by defining more flexible criteria for selection of enterprises to be trained as small and medium rehabilitation contractors, thus removing the present bias towards firms led by technically qualified male degree holders.
- The municipality should make it a policy of 50/50 gender parity to redress the gender imbalances especially in construction industry and also intense workshops to turn gender steriotypes.

#### 6.13 Disability mainstreaming on Roads and Storm water

- The provision of basic services such as quality and accessible roads infrastructure could assist in restoring the social integration and dignity of the individual disabled person in our communities.
- The design of our roads should be in such a way that disabled persons have easy access such as pedestrian crossings, parking's, pavements etc.

### 6.11 HIV/AIDS mainstreaming on Roads and Storm water

- The provision of quality and accessible roads in our communities is critical for the provision of quality health care for our people.
- The provision of workplace HIV and AIDS education interventions to construction workers on site will also increase levels of HIV knowledge and responsibility.

#### 6.12 Gender mainstreaming on Roads and Storm water

- The municipality should begin to look at a gender perspective in the design of rural roads operations to improve the quality of both roads and road maintenance, promote overall entrepreneurial capacity, and increase job opportunities for women.
- Increasing women involvement in small-scale contracting also adds to their income-generating options. However, there are constraints on their involvement in labour-based works. These include' negative perceptions by men, both within the household and the community as well as contracting procedures that may inadvertently exclude women. Male prejudice must be reduced and provisions that ensure that contractors comply with measures to ensure gender equality must be enforced.
- The municipality must stimulate the development of female-owned construction enterprises by defining more flexible criteria for selection of enterprises to be trained as small and medium rehabilitation contractors, thus removing the present bias towards firms led by technically qualified male degree holders.

#### 6.13 Disability mainstreaming on Roads and Storm water

- The provision of basic services such as quality and accessible roads infrastructure could assist in restoring the social integration and dignity of the individual disabled person in our communities.
- The design of our roads should be in such a way that disabled persons have easy access such as pedestrian crossings, parking's, pavements etc.

#### 13. Building Control, MaintenanceandMechanical workshop.

#### **13.1 Legislative Framework**

The following acts/legislations regulate all matters relating to Building control in our country:

Legislation	Summary/Scope of Legislation

National Building Regulations Act no 103 of 1977	To provide for the promotion of uniformity in the law relating to the erection of buildings in the areas of jurisdiction of local authorities; for the prescribing of building standards
SANS on Building requirements	To provide standardization on built environment

### 13.2 Building control

Local Municipalities are required to enforce compliance to the National Building Regulations Act of 1977 and SANS 1400 within their area of jurisdiction.

The division is receiving  $\pm 80$  building plans per month and almost half are returned for corrections. The Municipality is approving  $\pm 40$  building plans per month, which are being approved within the 30 day period as stipulated in the building regulations. Process involved in approving building plans is that after payment of plan/administration fees, a file is opened, then circulated to various departments for respective comments and once all the requirements are met, an approval letter is issued to the applicant.

Site Inspections are also carried out during the construction phase once construction has commenced, thus;

- Foundation inspection,
- Open sewer inspection and
- Overall completion inspection wherein an occupational certificate will be issued if all met the building regulations standards.
- There's a decline in number of building plans approved due to non financing by banks and other financial institution and also the effects of the global economic meltdown of some European countries including effects of Recession.

The unit is however faced with numerous challenges as discussed hereunder;

- Lack of electronic building control system to assist in scanning and circulating the plans to shorten response time, whilst improving on safe keeping/achieving of the building plans, makes the function to even be more difficult to be administered effectively and efficiently. The cost of this system is estimated to be R2 million, which can extended/incorporated to the existing collaborator software. Acquisition of this will assist in terms of Information management whilst enhancing institutional memory at the same time avoiding the risk of losing information due to lack of backup system.
- The ambiguous institutional arrangements between the local Government And Housing department and the municipality in terms of technical and financial administration and project monitoring of RDP/PHP programme poses a confusion in terms of clarification of roles and responsibilities.

### **13.3 Municipal Buildings**

#### 13.3.1 Legislative Framework

The following acts/legislations regulate all matters relating to Building Maintenance in our country:

Legislation	Summary/Scope of Legislation	
Occupational health and safety act and facilities regulation	To provide a good working environment that is free and safe for all the employees.	
Facilities regulation	To provide standardization and regulations relating to facilities	

The unit is as well responsible for maintenance and management of all municipal buildings. Municipal buildings are maintained and managed according to the allocated annual budget, which has not been sufficient to can neither meet the needs nor satisfy Occupational Health and Safety Act requirements. The responsibility of the unit includes maintaining all municipal buildings which consists of the following:

Georges valley water treatment plant	• All council own houses in Letsitele, Nkowa nkowa,
	Lenyenye, Tzaneen and Haenertzberg
Tzaneen Dam water treatment plant	• All pay points at Dan, Khujwani, Mariveni, Muhlava
	cross and other areas
Letsitele library	Tzaneen Library
All sewerage pump stations in Tzaneen	Letsitele library
• Letsitele water treatment plant	Relela community hall
Tzaneen waste water treatment plant	• All ablution block and storerooms in cemeteries in
	Tzaneen, Nkowa nkowa, Letsitele, Haenertsburg and lenyenye
Plumbers workshop in Tzaneen	All VIP toilets and pit latrines in all the villages within GTM
Plumbers workshop in Nkowa nkowa	Tzaneen museum
Plumbers workshop in Lenyenye	All community halls
Solid waste offices in letsitele	Letsitele, Nkowankowa, Lenyenye and Haenertzburg     Satellite offices.
Solid waste offices in Nkowa nkowa	Relela, Bulamahlo, Runnymede and Lesedi Thusong centres.
Solid waste offices in tzaneen	Recreational facilities; Nkowankowa stadium, Lenyenye stadium and the swimming pool in Tzaneen.
Solid waste offices in Haenertzberg	Community halls Muhlaba hall, Nkowa nkowa     Minitzani and Lenyenye hall.
Land fill site offices in Tzaneen	• All public toilets in Tzaneen, Nkowankowa, Lenyenye, Haenertzburg and Letsitele.

Parks workshop in tzaneen	• All council own houses in Letsitele, Nkowa nkowa,
	Lenyenye, Tzaneen and Haenertzberg
Electrical power station and control room	• All pay points at Dan , Khujwani ,Mariveni ,Muhlava
offices	cross and other areas
Main Civic centre offices at Agatha street in	Tzaneen Library
Tzaneen	
Haenertzburg Library	Letsitele library
Pioneers old age home	Shiluvane and Mulati library
All cemetery building in all five towns	Runnymeadmutli sports complex (under construction)
including rural areas	Burgerdsdorp sports complex ( under costruction)
	Julesburg sports complex

### **13.4 Solution for challenges**

- The biggest challenge is office space and the state of condition of municipal buildings.
- The ultimate solution will be to budget for construction of new Civic Centre.
- The major challenge that council is facing is on budget each year the budget is not proportional to cover the needs of all the infrastructure in particular the building section of course it affects all the departments
- The prioritization on capital budget was focusing more on roads and bridges, which was taking all the MIG grant funding including own capital and left nothing for the other infrastructure
- We are currently exploring the route of PPP in order to address office space challenge like what other metros and Limpopo provincial departments did.
- The challenge of in-accessibility of municipal offices especially for disable people in the civic centre (installation of lift estimated at R 2million)
- The acquiring of the building facility management system estimated at R1million will as well assist in capturing detailed buildings conditions and advice on when and what type of maintenance is due.
- In order to meet the needs of maintaining municipal building a budget of around R4m a year is therefore required and currently only R1.6 million which represent about 40% and leaves a shortfall of R2.4 million.

#### 13.5 Fleet Management (Mechanical Workshop)

#### 13.5.1 Legislative Framework

The following acts/legislations regulate all matters relating to municipal fleet management and regulation in our country:

Legislation	Summary/Scope of Legislation
GTM fleet policy	To provide control measures relating to fleet management

National traffic act of 1998	To provide municipal fleet that is road worthy and comply with the requirement of the act.
Systems act of 2000	To provide sustainable and cost effective fleet management

The primary responsibility of the mechanical workshop sub-section is to make vehicles available to the entire users and to put in place control mechanism for various divisions and directorate to implement.

The age of the current fleet is resulting in huge maintenance costs and there's no provision for capital replacement.

A capital project was forwarded to the IDP during the budget process for 2017/2018 and it was not prioritized

The main challenge faced by the department is mainly of negligent drivers and operators of plant and equipment.

There's one grader in Nkowankowa road camp which is not being looked after by the user department or division and its costing council close to quarter of a million to repair this specific grader.

The life span and good running condition of the machines depends on good operators and currently our operators are not safeguarding the equipment's .Urgent training for operators must be initiated to assist in safeguarding and taking ownership of this equipment.

The entire fleet is currently being managed and monitored without a fleet management system.

#### The following list of vehicle to be auctioned

- 2 JCB front end loader and TLB
- 2 JCB TLB
- Other vehicles will still be identified

The auction is planned for this current financial year 2017/2018

#### **13.6 Fleet Management Challenges**

- Shortage of personnel especially Artisans Mechanics and Auto electricians.
- High maintenance costs due to negligent operators on the plant and equipment.
- Vandalism and theft of council tires and battery in camps of user departments.

- Security for safeguarding the equipment on site and camping facilities will also be needed on site
- There's no Low bed to transport equipment to various sites in the four clusters.
- Lack of workshop management system and currently everything in is done manually in excel spreads sheets.
- Nonfunctional of the fleet and accident committee.
- User departments not complying to control measures and complete ignorance of their responsibilities.
- Non adherence to basics k53 checks and completion of trip authorizations and keeping fuels slip
- User department must manage their own vehicle and take full responsibility of entire Fleet allocated to them.
- New crane for electrical truck should be prioritized during the budget process as the current crane has seized to function and cannot be repaired anymore
- Capital tool required for the workshop including diagnostic equipment for vehicles

#### Mainstreaming on Building and Maintenance

• Crucial adjustments are needed in project designs and planning processes ensure equal gender benefits. To take a very basic example, the provisioning of toilet facilities for women is inadequate.

#### 13.8 Disability mainstreaming on Building and Maintenance

- Disabled persons must be able to access any building that the public is allowed to enter or use, and to have access to any goods, services or facilities just like any other customer or visitor. This applies to all levels of Government and the private sector
- The following areas should be looked at in order to respond to the needs of people with disabilities:
  - ✓ Lift for easy access to higher building floors?
  - ✓ Toilets that are disabled friendly are not sufficient?

## 7. WASTE MANAGEMENT

## 7.1 LEGISLATIVE FRAMEWORK

The following acts/legislations are only a few most important ones to regulate matters relating to Waste Management in our country:-

Leg	gislation	Su	mmary/Scope of Legislation
A.	National Environmental	1.	To reform the law regulating waste management in order to protect health and the
	Waste Management Act (Act		environment by providing reasonable measures for the prevention of pollution and
	59 of 2008)		ecological degradation and for securing ecologically sustainable development;
		2.	To provide for institutional arrangements and planning matters;
		3.	To provide for national norms and standards for regulating the management of waste
			by all spheres of government; to provide for specific waste management measures;
		4.	To provide for the licensing and control of waste management activities;
		5.	To provide for the remediation of contaminated land; to provide for the national waste
			information system;
		6.	To provide for compliance and enforcement;
В.	Environmental Management	1.	To provide for co-operative, environmental governance by establishing principles for
	Act (Act 107 of 1998)		decision-making on matters affecting the environment, institutions that will promote
			co-operative governance and procedures for co-ordinating environmental functions
			exercised by organs of state;

C.	Environmental Conservation Act (Act 73 of 1989)	1.	To provide for effective protection and controlled utilization of the environment
D.	Greater Tzaneen Municipality Solid Waste By-Law, Notice no 12 of 1990	1.	To regulate management of storage and collection of solid waste

## 7.2 POWERS AND FUNCTION ON WASTE MANAGEMENT

- 1) The mandate of GTM is to provide all households with a basic removal service to protect the environment for the benefits of future and present generations through legislative and other measures to prevent pollution and ecological degradation promote conservation to secure sustainable development
- 2) Section 84 read with Section 85 of the Municipal Structures Act 117 of 1998; determine the division of powers and functions between and such require Landfill-site to be a district function for more than one municipality
- 3) The Department of Environmental Affairs already resolved that a process of Landfill "REGIONALIZATION" must be pursued, which is aligned with Sec. 84 (1) (e) (iii) of the above-mentioned Act
- 4) International Guidelines / Prescriptions
  - a) The Rio declaration
  - b) The Agenda 21 principles
  - c) Kyoto protocol
  - d) The recent Copenhagen agreement (COP19)
  - e) 19 x other International agreements
- 5) The National Context
  - a) The Bill of Rights (Section 24) of the National Constitution provides as follows:-
  - i) "Everyone has the right to an environment that is not harmful to their health or well-being"
  - b) The Environmental Management Act (Act 107 of 1998)
  - c) The Environmental Waste Management Act (Act 59 of 2008)
  - d) Environmental Conservation Act (Act 73 of 1989)
  - e) The Solid Waste By-Laws (Notice 12 of 1990)
  - f) The Waste Management Policy

## 7.3 DESCRIPTION OF THE REFUSE COLLECTION FUNCTIONS

- 1) Waste Minimization
  - a) Key Issues
    - i) Recycling
      - (1) At-source are done selectively from the big business & industrial premises, & is undertaken in all formal suburbs via:-
        - (a) Tzaneen
        - (b) Nkowankowa
        - (c) Lenyenye egg. @ Maake Plaza
        - (d) Letsitele
        - (e) Haenertsburg
      - (2) Collection and transportation of recyclable materials is being undertaken by 2 x licensed Section 25 "Transporter-of-Waste" as follows via:-
        - (a) Domestic recycling is collected directly from residences as per the kerbside removal-schedules
        - (b) Business- & Industrial recycling take place from the premises as per the kerbside removal-schedules, and are motivated via the tariff-methodology...*recycle more and reduce your municipal-bill*
    - ii) Composting
      - (1) Organic waste (garden) is diverted at the entrance-gate to a basic technology pre-composting site, which effectively contribute towards:-
        - (a) Saving airspace in extending the life-span of the Landfill-site
        - (b) Mitigation of the formation of methane-gas (Greenhouse-gas) from the Landfill-site
      - (2) Tub-grinder/Chipper is available, which place to ensure the texture of organic-waste to be composted

- (3) Composted materials from the pre-compost plant is being transported to another "Permitted Compost-site" (on farmland) where further processing take place suitable for the agricultural markets
- (4) Urban collection and transportation of organic- materials @ Tzaneen is being undertaken by a licensed Section
   25 "Transporter-of-Waste" to the Landfill (Pre-compost Plant)
- (5) Re-use
  - (a) Re-use of firewood (tree-stumps and -logs) from the Landfill are delivered to various rural Schools for utilization i.t.o. the National Feeding Scheme
  - (b) Re-use of firewood (tree-stumps and -logs) from the Landfill contribute towards:-
    - (i) Saving airspace in extending the life-span of the Landfill-site
    - (ii) Mitigation of the formation of methane-gas (Greenhouse-gas) from the Landfill-site
    - (iii) Mitigation of deforestation-practices
- iii) Rural Waste Management
  - (1) 47,822 (44%) H/h's in rural-areas receive a basic removal service or level 2- service via:-
    - (a) Community transfer to central collection point (medium density settlements) {10 40 x dwellings /ha}
  - (2) 52,170 (48%) H/h`s using communal dump + own refuse dump and do not receive EVEN a level 3-service being defined as follows via:-
    - (a) On-site appropriate and regularly supervised disposal in areas designated by the municipality (mainly to remote rural areas with low density settlements and farms supervised by a Waste Management Officer) <u>≤ 10 x dwellings /ha}</u>
  - (3) The procurement of a minimum of 04 x W.D.W.'s (Waste-Development-Workers) to do awareness activities as follows via:-
    - (a) Awareness- & clean-up campaigns at various W.S.A.'s (Waste Service Areas)
    - (b) Activate the operationalization of ± 59 x rural D.o.C.s sitting in the operational W.S.A.`s (Waste Service Areas)
    - (c) It might become "White Elephants "if dedicated intervention are not implemented i.t.o. the National B.R.R.-Policy via the EPWP programme
  - (4) Skips are provided at the operational W.S.A.'s viz:-

Les	Lesedi		
1	Khujwana		
2	Magoza		
3	Margret Shill		
4	Mariveni		
5	Mavhumba		
6	Masungulo		
7	Matlhani		
8	Maje Primary School		
9	Mokhapa		
10	Petanenge		
11	Puluneng		
12	Shikhati		
13	Totwana Primary school		
14	Tiinghitsi		
15	Zivuko Secondary School		
Bul	amahlo		
16	Hoveni Primary school		
17	Lebitso High School		
18	Lefara School		
19	Lehlogonolo Educare Creche		
20	Makhanya Secondary School		
21	Maroboni		
22	Mbangwa		

23	Mohlaba
24	Mmaphai
25	Mokhapa
26	Napscom Secondary School
27	Pulaneng Secondary School
Rur	nymede
28	Akanani
29	Fofoza
30	Lekgwareng
31	Mark Shope Primary School
32	Mahwahwa
33	Masefora (Mawa Block 9)
34	Manyunyu
35	Miragoma primary school
36	Mashooro (Mokwathi Village)
37	Mavabaza
38	Mawa Primary school (Block 8)
39	Mohale (Mawa Block 12)
40	Mookgo Secondary School
41	Mpapalati
42	Nwamugololo
43	Ooghoek
44	Runnymede Primary School
45	Sevengwane High School
46	Shongani school
47	Vasasele (Sevemgwane)
48	Xihoko Primary School
Rel	ela
49	Boke High School
50	Fobeni High School
51	Kgwekgwe High School
52	Maselekwane Secondary School
53	Masopha
54	Matokane
55	Motupa Kgomo Primary School
56	Senakwe
57	Senopela
58	Thako
59	Thlapedi Primary School

# b) Intervention

- i) Recycling
  - (1) The registration of 2 x Section 25 T.o.W.'s (Transporters-of-Waste) was finalized to collect & transport recyclable-materials via;-
    - (a) MGK Box @ Tzaneen
    - (b) Protonka @ Modjadjiskloof
  - (2) Storage MRF's (Material Recycling Facilities) are permitted by LEDET to store and process recycled materials viz:-
    - (a) MGK Box @ Tzaneen
    - (b) Protonka @ Tzaneen (next to the Landfill-site)
- ii) Composting

- (1) The registration of a Section 25 T.o.W.'s (Transporters-of-Waste) was finalized to do kerbside-collections & transportation of organic-materials @ Tzaneen premises
- (2) The procurement of a M.S.P. with appropriate equipment to operate compost-making, as part of Landfill management was finalized
- iii) Rural Waste Management
  - (1) Declaration of demarcated localities for BRR Services
    - (a) That Council (Town planning) must ensure the demarcation of W.S.A.s (Waste Service-Areas) indicating settlement densities to enable the Waste Division to determine a collection, transportation & disposalmethodology
  - (2) Financing basic refuse removal services
    - (a) Council via the C.F.O. must ensure to:-
      - (i) Investigate an appropriate tariff- & billing-system for non-indigent households in rural areas
      - (ii) Investigate the allocation of sufficient E.S.G. (Equitable Share Grant) to ensure BRR-services to all indigent households in the area of jurisdiction
      - (iii) Investigate other funding mechanisms as proposed in the National Policy via:-
        - 1. Other taxes and/or Cross-subsidies
        - 2. Additional fixed waste-rates
        - 3. E.P.W.P.-grant allocations
        - 4. M.I.G.-grant allocations
        - 5. Rural Businesses egg. Shops;Taverns; etc
        - 6. Informal Sector (Hawkers)
      - (iv) Establish an updated and reconciled Indigent-register, inclusive of the Rural-Area
  - (3) <u>Institutionalization of BRR service</u>
    - (a) Council via Corp. Services (H.R.) ensure to:-
      - Develop the necessary staff-establishment on the organizational layout of the Community Services Department (Waste Management Division) to enable the Waste Division to render BRR-services via:-
        - 1. Storage
        - 2. Collections & transportation
        - 3. Treatment
        - 4. Disposal
        - 5. Education & Awareness raising
    - (b) That Council re-confirm the appointment of W.D.W.'s (Waste Development Workers)
  - (4) I.D.P. projects registration
    - (a) Council via C.S.D. & I.D.P.-Office ensure to:-
      - (i) To register 66 x Rural projects as I.D.P.-projects & subsequent prioritization
      - (ii) That appropriate project-prioritization be conducted to ensure dedicated implementation of the programme in all un-serviced areas
  - (5) Appointment of Service-Providers from Communities
    - (a) Council via S.C.M.U. ensure to:-
      - (i) Develop appointment-procedures to ensure "Community Empowerment" in the different W.S.A.'s for the collections & transportation
        - 1. 1 x T.o.W. each in all 66 x W.S.A.`s
        - 2. M.S.P./-s for "bulk-removals" to the Landfill-site
  - (6) Implementation
    - (a) Council via C.S.D. ensure to:-
      - (i) To implement the Rural Waste Minimization Programme as soon as possible after final approved I.D.P. // Budgets
- Collection & Transportation
- a) Key Issues

2)

- i) Kerbside collections is rendered at the following suburbs (represents only 8% of all households) via:-
  - (1) Nkowankowa
  - (2) Lenyenye
  - (3) Letsitele
  - (4) Haenertsburg

(5) Tzaneen

- ii) 92% of all households representing rural households do not receive a FULL kerbside collection
  - (1) The cost to address the service in full (urban & rural) with immediate effect, will be approximately ± R138, 000,000-00 p.a.(Source: Stats SA Census 2011)
- iii) Litter Picking
  - (1) Urban streets; main roads @ District/Rural; urban taxi / bus ranks are cleaned on a regular and period schedule from all debris and solid waste
  - (2) 31,438  $m^3$  are collected monthly-show a decrease since 2015/16 (48,192  $m^3$ )
  - (3) Roads and streets @ W.S.A.'s are not yet FORMALLY being attended to due to budget-constraints
- iv) Vehicle replacements
  - Replacement of vehicles on a 5 x year schedule MUST be implemented URGENTLY by the Mechanical Workshop
  - (2) Backlogs in service-standards exist due to a SLOW repair TURN-AROUND-RESPONSE
  - (3) Fleet ageing create longer non-operational times
- v) H.C.R.W. removals
  - (1) The service is at present being rendered by a M.S.P. satisfactorily
- b) Intervention
  - i) See paragraph 7.3 above at Rural Waste Management
  - ii) Cost recovery for rural removals had to be debited against the relevant accounts
  - iii) Intensive Work-study for the appointment Rural Waste Management staff
  - iv) Replacement programme of vehicles which had to commenced already in 2014/15 must be strictly adhered to
  - v) Repair- & maintenance programme of vehicles must be strictly adhered to
- 3) Treatment & Disposal
  - a) Key Issues
    - i) One 11 x ha permitted landfill classified as a G.M.B- site, are managed in compliance with specifications ,with an expected life-span of the site is  $\pm$  15 x years
    - ii) Lack of weather-proof entrance & internal roads @ Landfill
    - iii) Drop-of Centers (D.o.C.s) each situated at:-
      - (1) Nkowankowa
      - (2) Lenyenye
      - (3) Letsitele
      - (4) Haenertsburg
      - (5) D.o.C. Management
        - (a) 6m<sup>3</sup> skips utilized for this purpose and are cleaned on a daily basis at the Tzaneen Landfill.
        - (b) All D.o.C.s are managed by a Service Provider
      - (6) Hazardous Waste Management
        - (a) Oil is diverted at the Landfill-gate to a purpose made Container for frequent removal by a Registered T.o.W.
        - (b) WEEE is diverted at the Landfill-gate to a purpose made Container for frequent removal by a Registered T.o.W.
        - (c) HCRW is removed by kerbside collections and transported to a licensed Treatment Facility
  - b) Intervention
    - i) Engagement by Top-Management with the M.D.M. to initialize the establishment of a District Landfill in accordance with the National Waste Sector Plan viz:-
      - (1) Section 84 read with Section 85 of the Municipal Structures Act 117 of 1998; determine the division of powers and functions between and as such require Landfill-site to be a district function for more than one municipality
      - (2) Landfill "REGIONALIZATION" must be pursued as part of the national Waste Management Strategy (aligned with Sec. 84 of the above-mentioned Act)
    - ii) Civil Engineering to address Roads & Storm water maintenance at the Landfill & D.o.C.s
    - iii) GRAP 19 study to:-
      - (1) Ensure compliance for permitted closure of such Landfill-site at the end of its life-span
      - (2) Provide for new site selection (New Landfill-site)
    - iv) Sufficient budget provision for the operations of the Landfill-site
- 4) Pollution Control

- a) Key Issues
  - i) Management of toilet blocks viz:-
    - (1) 6 x blocks at Tzaneen
    - (2) 1 x block at Nkowankowa
    - (3) 1 x block at Letsitele
    - (4) 1 x block at Haenertsburg
    - (5) 1 x block at Lenyenye (partly operational due water-provisioning interruptions)
    - (6) Shortage of toilets due to occupation-ration is as follows:-
      - (a) Tzaneen=  $\pm$  77 x toilets
      - (b) Nkowankowa =  $\pm 10$  x toilets
      - (c) Letsitele =  $\pm 5 x$  toilets
      - (d) Haenertsburg = 0 x toilets
      - (e) Lenyenye =  $\pm 5 x$  toilets
  - ii) Law Enforcement
    - Appointment of 2 x Environmental Law Enforcement Officers delayed due to lack of Workload-assessment & organizational layout
  - iii) Awareness
    - (1) Circulars; Removal-maps; Flyers is being distributed in and around at strategic areas viz:-
      - (a) Pinboards at Clinics
      - (b) Councillors pigeonholes
    - (2) Roadside-bins with "Awareness-slogans" is being placed @ strategic positions
    - (3) No-dumping signpost is being placed @ strategic positions
    - (4) There is a lack of a sufficient number of W.D.W.'s in Rural Waste Programme
    - (5) Law Enforcement Division to address the issue of appointments
- b) Intervention
  - i) E.S.D. to ensure structural operationalization & extension of blocks as per above shortages
  - ii) Appointment of dedicated E.M.I.'s (Environmental Management Inspectors) at Waste Division
  - iii) Awareness-Projects
    - (1) 02 x W.D.W.'s per Cluster to be appointed to do awareness talks at MPCC; Clinics; Funerals etc.
    - (2) Active utilization for promoting waste-matters on the local Radiostation; GTM-Website; CCTV's in town by the Communication Division
- 5) Management, Administration, Communication & Logistics
  - a) Key Issues
    - i) Administrative support due to a lack of "Workload" assessment
    - ii) Insufficient budget-provision
    - iii) M.I.S.- Lack of integrated applications software
    - iv) Networking-Lack of network at "outside" offices
    - v) Lack of electronic "Data-capturing"
    - vi) Lack of O&D interventions by H.R.
  - b) Intervention
    - i) Annual requests to relevant Depts. & Divisions during budget cycle

## **7.4 THE MUNICIPAL MANDATE**

- 1) The Mandate
  - a) The mandate of GTM is to provide all households with a basic removal service to protect the environment for the benefits of future and present generations through legislative and other measures to prevent pollution and ecological degradation promote conservation to secure sustainable development to achieve the International & National goals
- 2) Integrated Waste Management Plan
  - a) The I.W.M.P. 's objectives is to:
    - i) To provide all households with a basic removal service
    - ii) To protect the environment for the benefits of future and present generations
    - iii) To prevent pollution and ecological degradation
    - iv) To promote conservation to secure sustainable development

## 3) Analyses

1.Personnel associated with refuse removal 1.1. Divisional Waste Management OfficerActualTarget1.1.Divisional Waste Management Officer1111.2.Regional Waste Management Officer3331.3.Waste Management Officers0661.4.Waste Management Officers (W.D.W.s)01611.5.Admin Officer0111.6.Administration Clerk1111.7.Secretary/Typist0111.8.Snr. Team leaders12781.9.Snr. Labourers12117452.Households receiving removal servicesNumber2.1.Residential premises serviced8,5372.2.Business & Industrial premises serviced7952.3.Own removals at Rural Areas100,1503. $m^3$ of refuse received at the Landfill-siteTotalProjected3.1.Domestic & Commercial109,445 m³+ 10%3.2.Garden17,551 m³+ 10%4.Details of Landfill-site/s 4.1.Capacity 711,000m³Lifespan 15 x years	-,							
1.2. Regional Waste Management Officer331.3. Waste Management Officers061.4. Waste Management Officers (W.D.W.s)0161.5. Admin Officer011.6. Administration Clerk111.7. Secretary/Typist011.8. Snr. Team leaders12781.9. Snr. Labourers12117452. Households receiving removal servicesNumber2.1. Residential premises serviced8,5372.2. Business & Industrial premises serviced7952.3. Own removals at Rural Areas100,1503. $\underline{m^3 of refuse received at the Landfill-site}$ $\overline{Total}$ 3.1. Domestic & Commercial109,445 m³3.2. Garden17,551 m³4. Details of Landfill-site/s $\overline{Capacity}$ 4.1. 1 x G.M.B site for (G) waste $\overline{Capacity}$ Lifespan711,000m³15 x years	1.	Personnel associated with refuse removal	Actual	<u>Target</u>				
1.3. Waste Management Officers061.4. Waste Management Officers (W.D.W.s)0161.5. Admin Officer011.6. Administration Clerk111.7. Secretary/Typist011.8. Snr. Team leaders12781.9. Snr. Labourers12117452. Households receiving removal services8,5372.1. Residential premises serviced7952.3. Own removals at Rural Areas100,1503. $\underline{m^3 of refuse received at the Landfill-site}$ $\overline{Total}$ 3.1. Domestic & Commercial109,445 m³3.2. Garden17,551 m³4. Details of Landfill-site/s $\overline{Capacity}$ 4.1. 1 x G.M.B site for (G) waste $\overline{Total}$ 2.3. Carden $\overline{Total}$ 3.4. Commercial $10\%$ 3.5. Capacity $11\%$ 3.6. M.B site for (G) waste $711,000m^3$		1.1. Divisional Waste Management Officer	1	1				
1.4. Waste Management Officers (W.D.W.s)0161.5. Admin Officer011.6. Administration Clerk111.7. Secretary/Typist011.8. Snr. Team leaders12781.9. Snr. Labourers12117452. Households receiving removal servicesNumber2.1. Residential premises serviced8,5372.2. Business & Industrial premises serviced7952.3. Own removals at Rural Areas100,1503. $\frac{m^3 of refuse received at the Landfill-site}{3.1. Domestic & Commercial}Total3.1. Domestic & Commercial109,445 m³3.2. Garden17,551 m³4. Details of Landfill-site/sCapacity4.1. 1 x G.M.B site for (G) wasteCapacity711,000m³15 x years$		1.2. Regional Waste Management Officer	3	3				
1.5. Admin Officer011.6. Administration Clerk111.7. Secretary/Typist011.8. Snr. Team leaders12781.9. Snr. Labourers12117452. Households receiving removal services $Number$ 2.1. Residential premises serviced8,5372.2. Business & Industrial premises serviced7952.3. Own removals at Rural Areas100,1503. $\frac{m^3 of refuse received at the Landfill-site}{3.1. Domestic & Commercial}Total3.2. Garden17,551 m³4. Details of Landfill-site/sCapacity4.1. 1 x G.M.B site for (G) wasteT1,000m^3$		1.3. Waste Management Officers	0	6				
1.6. Administration Clerk111.7. Secretary/Typist011.8. Snr. Team leaders12781.9. Snr. Labourers12117452. Households receiving removal services $Number$ 2.1. Residential premises serviced $8,537$ 2.2. Business & Industrial premises serviced $795$ 2.3. Own removals at Rural Areas $100,150$ 3. $\frac{m^3 of refuse received at the Landfill-site}{3.1. Domestic & Commercial}$ $Total$ $Projected$ 3.1. Domestic & Commercial $109,445 \text{ m}^3$ $+10\%$ 3.2. Garden $17,551 \text{ m}^3$ $+10\%$ 4. Details of Landfill-site/s $4.1. 1 x G.M.B$ site for (G) waste $Capacity$ $711,000m^3$ $Lifespan$ $15 x years$		1.4. Waste Management Officers (W.D.W.s)	0	16				
1.7. Secretary/Typist011.8. Snr. Team leaders12781.9. Snr. Labourers12117452. Households receiving removal services $Number$ 2.1. Residential premises serviced $8,537$ 2.2. Business & Industrial premises serviced $795$ 2.3. Own removals at Rural Areas $100,150$ 3. $\frac{m^3 of refuse received at the Landfill-site}{3.1. Domestic & Commercial}$ $Total$ $Projected$ 3.2. Garden $17,551 m^3$ $+10\%$ 4. Details of Landfill-site/s $Capacity$ $Lifespan$ 4.1. 1 x G.M.B site for (G) waste $711,000m^3$ $15 x years$		1.5. Admin Officer	0	1				
1.8. Snr. Team leaders12781.9. Snr. Labourers12117452. Households receiving removal services $121$ 17452.1. Residential premises serviced $8,537$ $795$ 2.2. Business & Industrial premises serviced $795$ $100,150$ 3. $\underline{m^3 of refuse received at the Landfill-site}$ $100,150$ $\underline{Projected}$ 3.1. Domestic & Commercial $109,445 \text{ m}^3$ $+10\%$ 3.2. Garden $17,551 \text{ m}^3$ $+10\%$ 4. Details of Landfill-site/s $\underline{Capacity}$ $\underline{Lifespan}$ 4.1. 1 x G.M.B site for (G) waste $711,000\text{m}^3$ $15 \text{ x years}$		1.6. Administration Clerk	1	1				
1.9. Snr. Labourers12117452. Households receiving removal services 2.1. Residential premises serviced 2.2. Business & Industrial premises serviced 2.3. Own removals at Rural AreasNumber $8,537$ 3. $\underline{m^3 of refuse received at the Landfill-site}3.1. Domestic & Commercial3.2. GardenTotal109,445 \text{ m}^3Projected+ 10\%4. Details of Landfill-site/s4.1. 1 x G.M.B.- site for (G) wasteCapacity711,000m^3Lifespan15 x years$		1.7. Secretary/Typist	0	1				
2.Households receiving removal services 2.1. Residential premises serviced 2.2. Business & Industrial premises serviced 2.3. Own removals at Rural AreasNumber $8,537$ $795$ $100,150$ 3. $\underline{\mathbf{m}}^3$ of refuse received at the Landfill-site $3.1.$ Domestic & Commercial $3.2.$ Garden $\underline{\mathbf{Total}}$ $109,445 m^3$ $17,551 m^3$ $\underline{\mathbf{Projected}}$ $10\%$ 4. $\underline{\text{Details of Landfill-site/s}}$ $4.1.$ 1 x G.M.B site for (G) waste $\underline{\mathbf{Capacity}}$ $711,000m^3$ $\underline{\text{Lifespan}}$ $15 x years$		1.8. Snr. Team leaders	12	78				
2.1. Residential premises serviced $8,537$ 2.2. Business & Industrial premises serviced $795$ 2.3. Own removals at Rural Areas $100,150$ 3. $\underline{m^3 of refuse received at the Landfill-site}$ $\underline{Total}$ 3.1. Domestic & Commercial $109,445 \text{ m}^3$ 3.2. Garden $17,551 \text{ m}^3$ 4. <a href="Details of Landfill-site/s"></a> 4.1. 1 x G.M.B site for (G) waste7.1. Normal		1.9. Snr. Labourers	121	1745				
2.2. Business & Industrial premises serviced7952.3. Own removals at Rural Areas100,1503. $\underline{m^3 \text{ of refuse received at the Landfill-site}}{3.1. Domestic & Commercial}$ $\underline{Total}$ 3.1. Domestic & Commercial109,445 m <sup>3</sup> 3.2. Garden17,551 m <sup>3</sup> 4. <a href="Details of Landfill-site/s"></a> 4.1. 1 x G.M.B site for (G) waste7.1. 1 x G.M.B site for (G) waste	2.	Households receiving removal services	Number					
2.3. Own removals at Rural Areas $100,150$ 3. $\underline{m^3 \text{ of refuse received at the Landfill-site}}{3.1. Domestic & Commercial}$ $\underline{Total}$ $\underline{Projected}$ 3.2. Garden $109,445 \text{ m}^3$ $+ 10\%$ 4. $\underline{Details of Landfill-site/s}$ $\underline{Capacity}$ $\underline{Lifespan}$ 4.1. 1 x G.M.B site for (G) waste $711,000m^3$ $15 x years$		2.1. Residential premises serviced	8,537					
3. $\underline{\mathbf{m}^3 \text{ of refuse received at the Landfill-site}}{3.1.\underline{\mathbf{Total}}\underline{\mathbf{Projected}}3.1.Domestic & Commercial109,445 \text{ m}^3+ 10\%3.2.Garden17,551 \text{ m}^3+ 10\%4.Details of Landfill-site/s\underline{\mathbf{Capacity}}\underline{\text{Lifespan}}4.1.1 x G.M.B site for (G) waste711,000\text{m}^315 \text{ x years}$		2.2. Business & Industrial premises serviced	795					
3.1. Domestic & Commercial $109,445 \text{ m}^3$ $+10\%$ 3.2. Garden $17,551 \text{ m}^3$ $+10\%$ 4. Details of Landfill-site/s $Capacity$ Lifespan4.1. 1 x G.M.B site for (G) waste $711,000m^3$ $15 x years$		2.3. Own removals at Rural Areas	100,150					
3.2. Garden $10\%$ 4. Details of Landfill-site/s $17,551 \text{ m}^3$ 4.1. 1 x G.M.B site for (G) waste $2apacity$ 711,000m³ $15 x years$	3.	m <sup>3</sup> of refuse received at the Landfill-site	Total	Projected				
4.Details of Landfill-site/s 4.1.Lifespan 15 x years4.1 x G.M.B site for (G) waste15 x years		3.1. Domestic & Commercial	109,445 m <sup>3</sup>	+ 10%				
4.1. 1 x G.M.B site for (G) waste $711,000m^3$ $15 x years$		3.2. Garden	17,551 m <sup>3</sup>	+ 10%				
	4.	Details of Landfill-site/s	Capacity	Lifespan				
		4.1. 1 x G.M.B site for (G) waste	711,000m <sup>3</sup>	15 x years				
5. <u>Total operating cost</u> <u>Value</u>	5.	Total operating cost	Value					
5.1. Operating cost of collections & disposal R 50,1 milj	1	5.1. Operating cost of collections & disposal	R 50,1 milj					
5.2. Operating cost of litter picking R 27,2 milj	1	5.2. Operating cost of litter picking	R 27,2 milj					
5.3. Operating cost of public toilet R 7,7 milj	1	5.3. Operating cost of public toilet						
5.4. Total R 85,0 milj		5.4. Total	R 85,0 milj					

## 7.5 KEY PERFORMANCE AREAS

1	Waste Minimization	A stual	Torgot
1.		Actual	<u>Target</u>
	1.1. Recycling project @ Landfill	1	
	1.2. Recycling projects @ source	2	5
	1.3. High tech-compost plant	1	1
	1.4. Firewood re-use	1	1
2.	Collection & Transportation	Actual	Target
	2.1. Rural Waste Service Areas serviced (EPWP)	40	66
	2.2. Kerbside collections	100%	100%
	2.3. Bulk removals	100%	100%
	2.4. H.C.W. removals	100%	100%
	2.5. Litter picking-routes-schedules	100%	100%
	2.6. Replacement/stand-by vehicles	0%	100%
3.	Treatment and Disposal.	Actual	<u>Target</u>
	3.1. % disposal @ permitted landfill	100%	100%
	3.2. % disposal H.C.R.W. @ permitted facility	100%	100%
	3.3. % disposal of fluorescent tubes	100%	100%
	3.4. Operation of urban D.o.C.s	5	5
4.	Pollution control	Actual	Target
	4.1. Operations public toilet-blocks	100%	100%
	4.2. Effective law-enforcement	0%	100%
	4.3. Awareness	0%	100%
5.	Management & I.C.T Systems	Actual	Target
	5.1. Electronic capturing	0	1
	5.2. R-c value of un-funded projects	R 0.00	R130 milj
	5.3. M.I.S. info-systems.	0	1
	5.4. I.C.T. Networking to all sub-offices	80 %	100 %
L			

5.5. SAWIC	100 %	100 %	
5.6. Sufficient monetary provision	60 %	100%	
5.7. Total operating costs	R 85.0 milj	R223.0 milj	

## 7.6 MANAGEMENT, ADMINISTRATION, COMMUNICATION & LOGISTICS

- 1) Key Issues
  - a) Administrative support due to a lack of "Workload" assessment
  - b) Insufficient budget-provision
  - c) M.I.S.- Lack of integrated applications software
  - d) Networking-Lack of network at "outside" offices
  - e) Lack of electronic "Data-capturing"
  - f) Lack of O&D interventions by H.R.
- 2) Intervention
  - a) Annual project approvals during IDP/Budget cycle

## 7.7 GEOGRAPHIC DISTRIBUTION

- 1) The jurisdiction area is divided by the main roads from Politsi via Tzaneen, Tarentaalrand, Letsitele and Trichardtsdal, in a Northern and Southern service region
- 2) Waste Management Services @ 108,687 (100%) households are executed as follows via:
  - a) 8,695 (8%) urban H/h`s receive a full kerbside service or Level 1-service via:
    - i) Organized transfer to central collection points and/or kerbside collection (high density settlements)  $\frac{1}{2} \ge 40 \text{ x}$ dwellings /ha}
  - b) 47,822 (44%) H/h`s in rural-areas receive a basic removal service or level 2- service via:
    - i) Community transfer to central collection point (medium density settlements) <u>{10 40 x dwellings /ha}</u>
  - c) 52,170 (48%) ( H/h`s using communal dump + own refuse dump and do not receive EVEN a level 3-service being defined as follows via:
    - i) On-site appropriate and regularly supervised disposal in areas designated by the municipality (mainly to remote rural areas with low density settlements and farms supervised by a Waste Management Officer)  $\frac{1}{10 \text{ x}}$ dwellings /ha}

## 7.8 LITTER PICKING

- 1) Urban streets; main roads @ District/Rural; urban taxi / bus ranks are cleaned on a regular and period schedule from all debris and solid waste
- 2) 31,438  $m^3$  are collected monthly-show a decrease since 2015/16 (48,192  $m^3$ )
- 3) Roads and streets @ W.S.A.'s are not yet FORMALLY being attended to due to budget-constraints

## 7.9 TREATMENT AND DISPOSAL (LANDFILL SITE)

- 1) Key Issues
  - a) One 11 x ha permitted landfill classified as a G.M.B- site, are managed in compliance with specifications ,with an expected life-span of the site is  $\pm$  15 x years
  - b) Lack of weather-proof entrance & internal roads @ Landfill
  - c) Drop-of Centers (D.o.C.s) each situated at:
    - i) Nkowankowa
    - ii) Lenyenye
    - iii) Letsitele
    - iv) Haenertsburg
    - v) D.o.C. Management
      - (1) 6m<sup>3</sup> skips utilized for this purpose and are cleaned on a daily basis at the Tzaneen Landfill.
      - (2) All D.o.C.s are managed by a Service Provider
    - vi) Hazardous Waste Management

- (1) Oil is diverted at the Landfill-gate to a purpose made Container for frequent removal by a Registered T.o.W.
- (2) WEEE is diverted at the Landfill-gate to a purpose made Container for frequent removal by a Registered T.o.W.
- (3) HCRW is removed by kerbside collections and transported to a licensed Treatment Facility
- 2) Intervention
  - a) Engagement by Top-Management with the M.D.M. to initialize the establishment of a District Landfill in accordance with the National Waste Sector Plan viz:
    - i) Section 84 read with Section 85 of the Municipal Structures Act 117 of 1998; determine the division of powers and functions between and as such require Landfill-site to be a district function for more than one municipality
    - ii) Landfill "REGIONALIZATION" must be pursued as part of the national Waste Management Strategy (aligned with Sec. 84 of the above-mentioned Act)
  - b) Civil Engineering to address Roads & Storm water maintenance at the Landfill & D.o.C.s
  - c) GRAP 19 study to:
    - i) Ensure compliance for permitted closure of such Landfill-site at the end of its life-span
    - ii) Provide for new site selection (New Landfill-site)
  - d) Sufficient budget provision for the operations of the Landfill-site

### 7.10 DROP-OF CENTRES (D.O.C.S)

- 1) Drop-of Centers (D.o.C.s) each situated at via:
  - a) Nkowankowa
  - b) Lenyenye
  - c) Letsitele
  - d) Haenertsburg
- 2) 6m<sup>3</sup> skips utilized for this purpose and are cleaned on a daily basis at the Tzaneen Landfill.
- 3) All D.o.C.s are managed by a Service Provider

## 7.11 POLLUTION CONTROL (PUBLIC TOILETS)

- 1) Key Issues
  - a) Management of toilet blocks viz:
    - i) 6 x blocks at Tzaneen
    - ii) 1 x block at Nkowankowa
    - iii) 1 x block at Letsitele
    - iv) 1 x block at Haenertsburg
    - v) 1 x block at Lenyenye (partly operational due water-provisioning interruptions)
    - vi) Shortage of toilets due to occupation-ration is as follows:-
      - (1) Tzaneen=  $\pm$  77 x toilets
      - (2) Nkowankowa =  $\pm 10$  x toilets
      - (3) Letsitele =  $\pm 5 x$  toilets
      - (4) Haenertsburg = 0 x toilets
      - (5) Lenyenye =  $\pm 5 x$  toilets
  - b) Law Enforcement
    - i) Appointment of 2 x Environmental Law Enforcement Officers delayed due to lack of Workload-assessment & organizational layout
  - c) Awareness
    - i) Circulars; Removal-maps; Flyers is being distributed in and around at strategic areas viz:-
      - (1) Pinboards at Clinics
      - (2) Councillors pigeonholes
    - ii) Roadside-bins with "Awareness-slogans" is being placed @ strategic positions
    - iii) No-dumping signpost is being placed @ strategic positions
    - iv) There is a lack of a sufficient number of W.D.W.'s in Rural Waste Programme
    - v) Law Enforcement Division to address the issue of appointments
- 2) Intervention
  - a) E.S.D. to ensure structural operationalization & extension of blocks as per above shortages

- b) Appointment of dedicated E.M.I.'s (Environmental Management Inspectors) at Waste Division
- c) Awareness-Projects
  - i) 02 x W.D.W.'s per Cluster to be appointed to do awareness talks at MPCC; Clinics; Funerals etc.
  - ii) Active utilization for promoting waste-matters on the local Radiostation; GTM-Website; CCTV's in town by the Communication Division

## 7.12 WASTE QUANTITIES AND CHARACTERISTICS

- 1) <u>Waste Quantities and Characteristics</u>
  - a) (G) General Waste received at the Landfill-site
    - i) Per annum =  $\underline{109,446m^3}$  (53,363 m<sup>3</sup>) or  $\underline{21,889 \ x \ t}$  (10,673 x t)
    - ii) Per day =  $438m^3$  or 88 x t
    - iii) Airspace utilized for  $2014/15 = \frac{27,361 \text{ m}^3}{(13,341 \text{ m}^3)}$
  - b) Health Care Waste collected at source
    - i) Per annum =  $\underline{123m^3}$  (160 m<sup>3</sup>)
    - ii) Per day =  $0.5 m^3 (0.5 m^3)$
  - c) Garden Waste received @ the Landfill
    - i) Per annum =  $\frac{17,551m^3/3,510 \text{ x t}}{(7,269 \text{ m}^3/1,454 \text{ x t})}$
  - d) Recycling
    - i) @ Source =  $\underline{14,243m^3}$  (11,901 m<sup>3</sup>)
    - <sup>ii)</sup> @ Landfill =  $3,883m^3$  (1,812 m<sup>3</sup>)

## 7.13 BACKLOG LEVEL OF WASTE MANAGEMENT, PLAN AND COST FOR THREE YEARS

Waste Management	Backlog	Plan	Cost
Waste Minimization	No collection at source at all suburbs and	Formal recycling system to be FULLY	No cost involved as the Section 25 T.o.W.
(Recycling)		implemented via Section 25 T.o.W. system	must do it for his own financial benefit
Waste Minimization	On-going WISE-UP-ON-WASTE	Tender specifications to be advertised for:-	1st year= R 7,1 milj
(Rural waste)	AWARENES training to be implemented at	WISE-UP-ON-WASTE Awareness	2nd year=R13,3 milj
	schools	Bulk-removals	3rd year=R 27,5 milj
Waste Minimization	Collections at Waste Service Areas	Budget allocations for	1st year= R 40.0 milj
(Rural waste collections)		W.S.A. collections and transportations	2nd year=R 80.0 milj
		Bulk-removals	3rd year = R128,5 milj
Collection and Transportation	Backlogs of new vehicles due to non-	Needs analyses submitted to C.E.M.	1st year = R 5.0 milj
(Vehicle replacements)	replacements to start @ 2014//15	annually during budget cycle	2nd year= R 6,7 milj
			3 rd year= R 9,2 milj
Treatment and Disposal	No site selections being done yet	Involve M.D.M. in development of future	1st year= R 7,0 milj
(New Landfill development)		Regional Site	2nd year= R10,0 milj
			3 rd year= R 16,0 milj
Treatment and Disposal	No closure investigations done [GRAP 19]	Finalization of design & construction plan to	1st year= R 0,9 milj
(Closure of Landfill)		determine the remaining life-span + closure	2nd year= R 3,0 milj
			3 rd year= R 4,0 milj
Treatment and Disposal	Insufficient budget for new tender	Awarding of new tender & costing on	1st year= R 12,0 milj
(Landfill operations)	allocations	landfill budget	2nd year=R 12,6 milj
			3rd year= R 14,9 milj
Treatment and Disposal	Insufficient budget for roads and storm water	Annual needs analyses to C.E.M. during	By C.E.M.
(Roads and storm water maintenance at access roads)	maintenance	budget cycle	
Pollution Control	Shortage of toilet blocks at urban taxi-& bus	Needs analyses to C.E.M. annually during	Cost for construction t.b.d by C.E.M.
(Toilet block management)	stops as per annual stats report	budget cycle	Cost for operations:-
			1st year= R 8,0 milj
			2nd year= R 10,6 milj
			3rd year= R 12,9 milj
Pollution Control	2 x vacancies for "EMI's"	Filling of vacancies	By Traffic Division
(Enforcement actions)			

## 7.13 BACKLOG LEVEL OF WASTE MANAGEMENT, PLAN AND COST FOR THREE YEARS

Waste Management	Backlog	Plan	Cost
Pollution Control	No institutional capacity to implement the	Filling of vacancies	1st year= R 7,1 milj
(Awareness Actions)	Rural Waste Programme		2nd year= R 13,3 milj
			3 rd year= R 27,5 milj
Management & I.C.TSystem	M.I.S.	Budget provision	Budget support
	Lack of operational software		
	Telephones at sub-offices		
	I.T. @ remote-offices		

Table 22: Backlog level of Waste Management, Plans and Cost or 3 Years

## 7.14 EXISTING WASTE MANAGEMENT PRACTICES

- 1) <u>Waste Minimization</u>
  - a) Recycling project @ Landfill
  - b) Recycling projects @ source
  - c) High tech-compost plant
  - d) Firewood re-use
- 2) <u>Collection & Transportation</u>
  - a) Rural Waste Service Areas serviced (EPWP)
  - b) Kerbside collections
  - c) Bulk removals
  - d) H.C.W. removals
  - e) Litter picking-routes-schedules
  - f) Replacement/stand-by vehicles
- 3) <u>Treatment and Disposal.</u>
  - a) % disposal @ permitted landfill
  - b) % disposal H.C.R.W. @ permitted facility
  - c) % disposal of fluorescent tubes
  - d) Operation of urban D.o.C.s
- 4) <u>Pollution control</u>
  - a) Operations public toilet-blocks
  - b) Effective law-enforcement
- 5) Management & I.C.T. Systems
  - a) Electronic capturing
  - b) R-c value of un-funded projects
  - c) M.I.S. info-systems.
  - d) I.C.T. Networking to all sub-offices
  - e) Solid waste information distribution.
  - f) Sufficient monetary provision

## 7.15 WASTE MANAGEMENT CHALLENGES

- 1) Development of a new Landfill site
- 2) Rural waste Programme
- 3) Waste Minimization
- 4) Collection and Transportation
- 5) Disposal and Treatment
- 6) Pollution Control
- 7) Management and ITC Information

## 7.16 HIV/AIDS MAINSTREAMING AT WASTE MANAGEMENT

- 1) The provision of reliable waste management services in our communities is critical for the provision of quality health care and the management of HIV/AIDS.
- 2) Improper disposal of medical waste is a also a health hazard in RURAL Waste Service Areas
- 3) Community need to be taught how to segregate and proper disposal of waste to avoid cross infection.

## 7.17 INTEGRATED WASTE MANAGEMENT PLAN

1) The Municipality has reviewed the Integrated Waste Management Plan in the year 2015/16. The IWMP provides details for the processes regarding Waste Management within the Municipality.

## 7.18 GENDER MAINSTREAMING ON WASTE MANAGEMENT

- 1) Ineffective solid waste management might create highly unsanitary conditions in areas with environmental threats to all residents via:
  - a) Can cause spread of cross infection to the community
  - b) Can cause Communicable diseases eg. HIV
- 2) To mitigate possible epidemics a RURAL programme is at present operational to register Sec. 25 " T.o.W. (Transporters of Waste) in rural areas to operationalize Rural Waste Management (eg. Collections; to do recycling at source & to use organic waste for compost
- 3) The procurement of a minimum of 04 x W.D.W.'s (Waste-Development-Workers) to do awareness activities was aquired as follows via:
  - a) Awareness- & clean-up campaigns at various W.S.A.'s (Waste Service Areas)
  - b) Activate the operationalization of 59 x rural D.o.C.s
  - c) Train un-employed residents-females (who spend more time inside homes/settlements- either in home based occupations or as home makers) on these health risk from unsanitary environments
- 4) Rural Waste Management is monitored via Ward Committees and Traditional Authorities to sustain the programme

## 8. PUBLIC TRANSPORT

### 8.1 Legislative Framework

The following acts/legislations regulate all matters relating to Transport and Public Transport in our country:

Legislation	Summary/Scope of Legislation
National land Transport Transitional	To provide for the transformation and restructuring of the national
Act no 22 of 2000	land transport system of the Republic
National Land Transport Act no 5 of	To provide further the process of transformation and restructuring
2009	the national land transport system initiated by the National Land
	Transport Transition Act, 2000 (Act No. 22 of 2000)

The Integrated Transport is being reviewed by Aurecon who have been appointed by Deaprtment of Transport. The Integrated Tarnsport Plan is expected to be completed during the year 2016/17. The following are issues as raised in the current Transport Plan.

8.2 Powers and Function on Public Transport

• The District municipality has powers (Constitution of the Republic of South Africa Act no 106 of 1996), schedule 5, Part B) to manage Public Transport within its area of jurisdiction.

## 8.3 Mode of public transport

- Buses
- Taxi's
- Maxi Taxi's

## 8.4 Public Transport Scheduled Services

#### a) Bus operations

- All bus operations run on schedules be it for private hire purposes, or for ferrying passengers on subsidized coupons like workers, or ordinary coupons so used, not excluding taxis who also schedule their operation on either fixed routes they operate, or on private trips.
- Unscheduled services will include taxi services running between two destinations in order to retain their position after returning from a trip, and they both are operated in our Municipality.

Other operations to and from other neighbouring Municipalities are:-

- Bus and taxi operations to and from Tzaneen/Greater Letaba Municipality.
- Taxi operations from/to GTM Grater Giyani Municipality.
- Taxi operations to/from Maruleng Local Municipality (Acornhoek)
- Taxi operations to/from Capricorn District Municipality and
- Taxi operations to/from Ba-Phalaborwa

### 8.5 Public Transport Scheduled Services

a) Facilities and Infrastructure in place will include:-

- Tzaneen Mall taxi facility which houses taxis to Giyani, Bolobedu, Ga-Kgapane, JHB/PTA, Polokwane, Acornhoek, Phalaborwa, Mamitwa.
- The Tzaneen Crossing facility that caters for taxis to The Oaks, Metz, Mogoboya, Masoma, Lephepane, Nkowankowa, Burgersdorp, Julesburg
- The Letsitele ranking facility that caters for Tzaneen, Mafarana, Rita, Sedan etc.

### 8.6 Minibus taxi facilities

In the Greater Tzaneen area there are 24 taxi facilities, of which only two that are in Tzaneen Town are formal and the rest are informal.

Taxi Facility		Description
1. Burgersdorp Minibus taxi rank	✓	Situated in Burgersdorp on road reserve along the R36 Tzaneen
		Lydenburg Road.
	$\checkmark$	Informal with no facilities
2. Gabaza Minibus taxi rank	✓	Situated in Gavaza opposite Burgersdorp on road reserve along
		the R36 Tzaneen Lydenburg Road.
	$\checkmark$	Informal with no facilities
3. Lenyenye Minibus taxi rank	~	Situated in Lenyenye entrance
	✓	Informal with no facilities
4. Leolo Minibus taxi rank	$\checkmark$	Situated in Leolo Settlement
	✓	Informal with no facilities
5. Lephephane Minibus taxi rank	✓	Lephepane near the market place on the road reserve
		Informal with no facilities
6. Letsitele Minibus taxi rank	√	Situated in Leisnere CDD area
	√	It is a formal minibus taxi rank occupying an area of about
		475m <sup>2</sup> . There are 7 platforms without shelters for loading
		purposes. There is an office and toilets that are provided and
		maintained by the Tzaneen Local Municipality
7. Letaba Cross Minibus taxi rank	~	Situated near the intersection between the roads D673 and R36
		on the Lydenburg/Tzaneen road.
	<ul> <li>✓</li> </ul>	Informal with no facilities
8. Letaba Hospital (E) Minibus taxi	~	Situated opposite Letaba Special School on road reserve
rank		D673.
	<ul> <li>✓</li> </ul>	Informal with no facilities
9. Letaba Hospital (W) Minibus taxi	~	Situated on the entrance of Letaba Hospital utilizing the public
rank		parking area meant for visitors to the hospital. The area is
	./	paved and has 30 demarcated parking bays. Informal with no facilities
	v	informat with no facilities

'	Taxi Facility		Description
• 10. Mafa	rana Minibus taxi rank	$\checkmark$	Situated on the entrance of Mafarana on road reserve at an
			intersection of roads D8
		$\checkmark$	Informal with no facilities
• 11. N'wa	mitwa Minibus taxi rank	$\checkmark$	Situated in N'wamitwa near the N'wamitwa Head Kraal
		$\checkmark$	It is a formal minibus taxi rank
• 12. Madu	umane Minibus taxi rank	$\checkmark$	Situated in Madumane
		$\checkmark$	Informal with no facilities
• 13. Moin	ne Minibus taxi rank	$\checkmark$	Situated on the South entrance of Moime Village
		$\checkmark$	Informal with no facilities
• 14. Mokg	gwathi Minibus taxi rank	$\checkmark$	Situated on the Mokgwathi at the T-Junction of the road from
			Merekome and D31
		$\checkmark$	Informal with no facilities
• 15. Mot	upa/Relela Minibus taxi	~	Situated at Motupa village
rank		$\checkmark$	Informal with no facilities
• 16. Nkan	nbako Minibus taxi rank	$\checkmark$	Situated at Nkambako Risaba junction on the road reserve
		$\checkmark$	Informal with no facilities
• 17. Nko	wankowa Minibus taxi	$\checkmark$	Situated at the Nkowankowa business area
rank		$\checkmark$	It is an on street informal type of minibus taxi rank with no
			facilities
• 18. Nwar	nahori Minibus taxi rank	$\checkmark$	Situated in Khujwana
		$\checkmark$	Informal with no facilities
• 19. Petan	nenge Minibus taxi rank	$\checkmark$	Situated on the entrance of Petanenge
		$\checkmark$	Informal with no facilities
• 20. Maal	ke Plaza taxi rank	$\checkmark$	Situated at Maake Plaza
		$\checkmark$	Formal with facilities
• 21 Khop	o taxi rank	$\checkmark$	Situated on the turn off to Letsitele via Lefaro/Zangoma from
			the R36 road
		$\checkmark$	Informal with no facilities
• 22. Thap	ane Minibus taxi rank	$\checkmark$	Situated at Thapane
		$\checkmark$	Informal with no facilities
• 23 Tza	neen Sanlam Centre	$\checkmark$	Situated next to Sanlam Centre shopping area occupying an
Minibus	taxi rank		area of about 3934 m <sup>2</sup> .
		$\checkmark$	There are 11 loading platforms with shelters
• 24. Tzan	een Pick 'n Pay Minibus	√	Situated next to Pick 'n Pay shopping mall occupying an area
taxi rank			of about 4763 m <sup>2</sup>
		$\checkmark$	There are two separate loading areas in the minibus taxi rank

## 8.7 Busses

- All bus operations are centralized at the Tzaneen Mall bus ranks, destination-wise spreading to places including Bonn, Julesburg, Lenyenye, Mamitwa, Bolobedu, Lephapane, Masoma, Dan/Nkowankowa.
- Infrastructure-wise, we have the Tzaneen-Lydenburg Road, Letsitele, Modjadjiskloof, Mamitwa, Giyani, Phalaborwa, Lephepane

#### 8.8 Public Transport challenges

- Public Transport disputes
- The municipality is unable to collect revenue from the taxi operators and their use of transport facilities within our area of jurisdiction
- Challenges with regard to public transport is that not all public transport is properly catered for in terms of ranking facilities, shelters and platforms that Council provides for these taxis/busses do not cover all users.
- The road condition at these ranking facilities are not conducive to healthy transport system, with damages in pot holes, little availability of parking spaces especially during peak times of month ends and festive seasons.
- Continued congestion due to the design of GTM infrastructure manpower to cater for all needy areas at any given time and place in town.
- The Public Transport by-law has not yet been Gazetted.

#### **8.9 Public transport backlogs**

- Shelter at Taxi ranks (Lenyenye, Mogoboya, Burgersdorp, Bolobedu South & Risava)
- Ablution facilities at all Taxi Ranks within GTM area

## 8.10 HIV/AIDS and Public Transport

- Transport has a crucial role to play as we come in to contact with millions of people every day and some of the people working in our sector are in the highest risk groups for exposure to infection by HIV/AIDS.
- With almost half of the country's population using public transport, commuters have become a large mobile audience for interactive HIV/AIDS prevention campaigns.
- Every truck driver, taxi driver, bus operator, commuter and passenger should be an active role player in spreading the HIV/AIDS prevention messages
- •

## 8.11 Truck Drivers:

- It is generally accepted and well-documented that long distance truck drivers have been and remain one of the key forces in the spread of HIV/AIDS pandemic across the African continent. The role of truck drivers in the transmission of HIV/AIDS and other sexually transmitted diseases is rooted in the lifestyle that comes with the profession, as well as the broader social and economic societal factors.
- Truck drivers are highly mobile and spend long hours on the road away from their families. Their need for entertainment and female companionship, coupled with relative solvency compared to the rest of the population, makes them very likely to use the services of commercial sex workers in stop-over towns near major transportation routes.

### 8.12 Gender mainstreaming and Public Transport

- Transport plays such a vital role in most women's daily routines. Major differences in the basic mobility needs of women and men are grounded in the gender-based division of labour within the family and community.
- Men's stereotypical role in almost all societies is the one of the income-earning breadwinner, who leaves the house for work in the morning and comes back in the evening.
- Women, however, usually perform triple roles as income earners, home-makers, and community-managers. Women's complex household and caretaking responsibilities usually force women to make multiple stops. Women also frequently carry shopping bulky loads and are accompanied by children or elderly relatives
- Gender analysis needs to be incorporated into all transport planning, so that gender impacts are studied and considered before project implementation

#### 8.13 Disability mainstreaming and Public Transport-Gaveni

- There is lack of accessible public transport for the physically challenged, the visually impaired and hearing impaired people, which makes it extremely difficult for them to travel to places of employment and health facilities.
- Our Public Transport planning should take cognizance of the needs of disabled persons.

## 9. SOCIAL ANALYSIS

#### 9.1 HUMAN SETTLEMENTS/ HOUSING

#### 9.1.1 Legislative Framework

The following acts/legislations regulate all matters relating to Housing in our country:

Legislation	Summary/Scope of Legislation
Constitution of the Republic of South Africa, Act 106 of 1996, Chapter 2, section 26 (1)	Everyone has the right to have access to adequate housing.
Housing White Paper, 1994	To provide a framework for future provision of sustainable housing in the country
Housing Act no 107 of 1997	<ul> <li>To provide for the facilitation of a sustainable housing development process; For this purpose to lay down general principles applicable to housing development in all spheres of government,</li> <li>To define the function of national, provincial and local governments in respect of housing development;</li> <li>To provide for the establishment of a South African Housing Development Board, the continued existence of provincial boards under the name of provincial housing development boards and the financing of national housing programme.</li> </ul>

### 9.1.2. The Functions of National Government

The Minister must:

- a) determine national policy, including national norms and standards, in respect of housing development;
- b) set broad national housing delivery goals and facilitate setting of provincial and, where appropriate, localgovernment housing delivery goals in support thereof;
- c) Monitor the performance of the national governmentand, in co-operation with every MEC, the performance of provincial and local governments against housing delivery goals and budgetary goals.

## **The Functions of Provincial Government**

Every Provincial Government must through its MEC-

- a) determine provincial policy in respect of housingdevelopment;
- b) promote the adoption of provincial legislation to ensureeffective housing delivery;
- c) take all reasonable and necessary steps to support and strengthen the capacity of municipalities to effectively exercise their powers and perform their duties in respect ofhousing development;
- d) co-ordinate housing development in the province;
- e) take all reasonable and necessary steps to support municipalities in the exercise of their powers and the performance of their duties in respect of housing development;
- f) when a municipality cannot or does not perform a dutyimposed by this Act, intervene by taking any appropriatesteps in accordance with section 139 of the Constitution toensure the performance of such duty; and

g) prepare and maintain a multi-year plan in respect of the execution in the province of every national housing programme and every provincial housing programme, which is consistent with national housing policy and section 3 (2) (*b*), in accordance with the guidelines that the Minister approves for the financing of such a plan withmoney from the Fund.

## The Functions of Municipalities

Every municipality must, as part of the municipality's process of integrated development planning, take all reasonable and necessary steps within the framework of National and Provincial housing legislation and policy to-

- a) Ensure that-
  - (i) The inhabitants of its area of jurisdiction have access to adequate housing on a progressive basis;
  - (ii) Conditions not conducive to the health and safety of the inhabitants of its area of jurisdiction are prevented or removed;
  - (iii) Services in respect of water, sanitation, electricity, roads, stormwater drainage and transport are provided in a manner which is economically efficient;
- b) set housing delivery goals in respect of its area of jurisdiction;
- c) identify and designate land for housing development;
- d) create and maintain a public environment conducive to housing development which is financially and socially viable;
- e) promote the resolution of conflicts arising in the housing development process;
- f) initiate plan, co-ordinate, facilitate, promote and enable appropriate housing development in its area of jurisdiction;
- g) provide bulk engineering services, and revenue generating services in so far as such services are not provided by specialist utility suppliers; and
- h) Plan and manage land use and development.
  - The role of the municipality is mainly to coordinate the identification of sites, beneficiaries and monitoring the construction process.

## 9.1.3 State of housing in the municipality

- 12752 units build to date and the backlog still stand at 12 590 according to municipal housing database.
- 600 units allocated for 2016/17 financial yearand 355 completed
- 16 disaster units allocated and 16 completed
- 25 units allocated for Military Veterans ,15 approved and 15 completed
- 20 blocked project units allocated only 8 are completed
- 5 donated houses from Standard bank and 5completed.
- 600 housing units allocated for 2017/18.

# 9.1.4 Current National Housing Programmes

- Integrated Residential Development Programme.
- Upgrading of Informal Settlements
- Provision of Social and Economic Facilities
- Housing Assistance in Emergency Circumstances
- Social Housing Programme
- Institutional Subsidies
- Community Residential Units Programme
- Individual Subsidy Programme
- Rural Subsidy : Communal Land Rights
- Consolidation Subsidy Programme
- Enhanced Extended Discount Benefit Scheme
- Rectification of Certain Residential Properties Created Under the Pre-1994 Housing Dispensation

#### 9.1.5 Housing Consumer Educations

• 600 beneficiaries were trained on consumer housing education 2016/17.

# 9.1.6 New Developmental Areas

Extension 60, 70, 78, Dan Ext 1.Portion 14 and 34 of farm Dwarsfontein in Politsi, Talana, Pusela 6 and Erf 1628 Nkowankowa. Mix development of National Housing Programmes. eg. Community Residential Units. Social Housing and Middle Income Housing.

#### Housing challenges

- Allocation of houses from the department versus the demand of the Municipality does not meet the Municipality demands.
- Pioneers Old Age home, there are eighty seven (87) people on the waiting lists and GTM has only 37 units which are all occupied.
- Insufficient land for development
- Land grab on tribal land/unauthorised demarcation of land.
- Allocation of 600 units for 2016/17 and reduce it to 392. Community expectations raised
- Poor communication during allocation of units by the department result in wrong prioritisation of villages
- Selling and Renting of RDP houses by beneficiaries
- Slow action by COGHSTA on reported cases

#### 9.1.7 Housing Backlogs

- Municipality housing backlog is standing at twelve thousands, five hundred and ninety (12 590) pending the review of beneficiaries for 2017/18.
- Middle Income backlog is standing at one thousand five hundred and sixty three (1 630)

#### 9.1.8 Backlog in the provision of housing in the municipality

- The back log still stand on **12 590**, the allocation versus backlog doesn't match.
- The untouched blocked project standing at 78units.
- Touched blocked project are standing at **135 units**.

#### 9.1.10 Gender mainstreaming in the Housing sector

• Housing is important in that it provides a place to live and a shelter for human beings. Traditionally, it is a place of work for women and more recently a place for home-working for women and men in the labour market.

- Factors such as men and women employment patterns can and do affect access to housing for women. Low incomes, part time employment and lower pensions mean that many women may have limited access to housing. Evidence also shows that homelessness is experienced in a different way by men and women with different causes and outcomes
- The cost of housing, whether owner occupied or rented, relative to people's income, is a significant issue for women. A number of factors may mean that they experience greater difficulties in accessing finance
- A range of issues around home ownership, provision of social infrastructure such as transport, shopping and leisure facilities need to be viewed through a gender lens in order to mobilise policies around the strategy to mainstream gender equality in the housing sector.
- The issue of discriminatory inheritance practices also puts women and children in the streets

# 9.1.10. Disability mainstreaming on the Housing sector

- Disabled people are twice as likely to be social housing tenants, less likely to own their own homes and more likely to live in 'non-decent' homes.
- There is a need to ensure that the housing requirements, aspirations and experiences of disabled people are reflected in during the housing provisioning processes;.
- Lobby for the need to introduce the supply and efficient use of accessible housing in our municipality
- A need to prioritize disabled persons in the provision of housing in our municipality.

# 9.2PROPERTY

# 9.2.1 Legislative Framework

The following acts/legislations regulate all matters relating to Property in our country:

Legislation	Summary/Scope of Legislation
Constitution of the Republic of South Africa, Act 106 of 1996, Chapter 2,	• To provide for the management of property in the country
section 25 Municipal property rates act 6 of 2004 and Act 12 of 2007	• To regulate the power of a municipality to impose rates on property.

#### 9.2.2 Powers and Function

- The role of the municipality is the management of Council property through lease and sale.
- Power to levy rates i.t.o chapter 2 of the MPRA 6 of 2004

#### 9.3 LAND

#### 9.3.1 Legislative Framework

The following acts/legislations regulate all matters relating to Land in our country:

Legislation	Summary/Scope of Legislation	
Restitution of Land Rights Act no 20 of	• To provide for the restitution of rights in land in respect of	
1994.	which persons or communities were dispossessed under or	
	for the purpose of furthering the objects of any raciall	
	based discriminatory law;	
	• To establish a Commission on Restitution of Land Rights	
	and a Land Claims Court	

#### 9.3.2 Transfer and acquisition of Land

9.5.2 Transfer and acquisition of Land	
Land transferred to Greater Tzaneen Municipality by Public Works.	• Pusela 292 and 293
Transfer of top structures	• Pusela 6
Land transferred to Greater Tzaneen Municipality by Dept. of Rural Development and Land Reform	• Portion 37 Farm Hamawasha 567LT
Land transferred to Greater Tzaneen Municipality by COGHSTA	<ul> <li>Portion 9 and 39 of the Farm Hamawasha 542LT</li> </ul>
Possible Land to be transferred to Greater Tzaneen Municipality	<ul> <li>Haenersburg Town and Town land</li> <li>Portion 149 of the Farm Tzaneen</li> <li>Portion 23 Farm Gelukauf 497LT</li> </ul>
HDA in a process of appointing a service provider for township establishment.	<ul> <li>Portion 37, 9, 38, 292, 293 and part of portion 6</li> <li>Council budget for servicing of the property for financial year 2018/19</li> </ul>
Acquired Land by Greater Tzaneen Municipality	<ul> <li>GTM purchased Portion 14 &amp; 34 of the Farm Dwarsfontein.2014.</li> <li>GTM purchased Portion 2 of the Farm Novengilla Joubert &amp; May Attorneys are busy with the transfer processes. 2017.</li> </ul>

#### 19.3.3 Land Analysis

Greater Tzaneen Municipality comprises of land area of approximately 3240 km<sup>2</sup> and extends from Maribethema in the West, to Rubbervale in the East, and from South of Modjadjiskloof in the North to Trichardsdal /Julesburg in the South.

The municipality is predominantly rural in nature, with vast areas of land is the state land on the Trust of Traditional Authorities thus: Modjadji Traditional Authority, Baloyi Traditional Authority, Nyavana Traditional Authority, Bakgaga Traditional Authority, Mokgoboya Traditional Authority, Bankuna Traditional Authority and part of Mmamabolo Traditional Authority.

The space- economy land of the Greater Tzaneen Municipality is dominated by the five proclaimed towns which include Tzaneen Town, Nkowankowa, Letsitele, Lenyenye and Haenertsburg. In addition to the aforementioned towns, approximately 125 settlements of varying size are scattered system. These are mainly concentrated within the North-Eastern and South- Eastern extends of the Municipality.

#### a) Lenyenye

- Lenyenye is land locked.
- Extension 3, 4, 5 and 6 are not yet transferred to Greater Tzaneen Municipality.
- The Municipality only owns Parks, Municipal Offices, Taxi rank and Stadium.
- HDA has been requested to intervene due to delay by Public works and DRDL, meeting held on 4 August 2016

The transfer of extension 3,4,5 and 6 by Public Works and Rural Development and Land Reforms is on advanced stage according to their letter indicating that they have already commenced with the approval.

#### b) Nkowankowa

- The Town is landlocked which prevent future development however the remainder portion of 567LT Muhlaba's location on the Northern part can be used for extension of the boundary of the township.
- The Municipality owns few pieces of land with the majority being zoned parks and schools, which some of them can be rezoned for development of residential and commercial/business.

# c) Letsitele

- Letsitele is also landlocked by privately owned land and Berlin Farm which is under land claim.
- The owner of Novengilla farm is negotiating to contribute a million toward the extension of units for his employees.
- The full purchase price has been paid to the trust account of Joubert and May Attorneys and they started with the transfer of the property.

#### d) Haenertsburg

- The town is not yet transferred to Council is still a property of the National and provincial Department of Public Works.
- There are consensus to transfer portion of the land to GTM Council however there is a delay. We have sought intervention of HDA
- We have requested a date for a meeting regarding the progress with the Department of Public Works and LEDET, they will give us a date of a meeting
- Consensus has been reached between GTM and Public Works, however we have also requested assist from MEC of COGHSTA.

# e) Tzaneen town

- Tzaneen Town is a Provincial Growth Point.
- Industrial and Business Development is concentrated in Tzaneen Town. According to SDF, residential, formed business, industrial, infrastructural, social and economic development should be encouraged in Tzaneen Town.
- Bulk infrastructure, insufficient water and electricity supply presents a serious threat to the new development.

#### f) Politsi

- Portion 14 and 34 of the farm Dwarsfontein 541LT was purchased by Council for the purpose of farm worker housing. We requested HDA to assist with the planning process.
- Council must budget for appointment of service provider to develop a process plan and densification on 208/19 financial year.
  - The matter is still with the HDA

# **10. EDUCATION**

#### **10.1 Categories of schools**

There are two categories of schools around the Greater Tzaneen Municipal area:-

- Public Schools
- Independent / private schools

<b>Circuit Offices</b>	<b>Public</b> schools	Private/ Independent school
Tzaneen	20	4
Thabina	23	1
Mafarana	24	No independent/ Private
Xihoko	19	No independent/ Private
Shiluvane	23	1
Khujwana	19	1
Nwanedzi	24	No independent/ Private
Nkowankowa	26	2
Motupa	31	1
Mawa		

#### 11. HEALTH AND SOCIAL DEVELOPMENT

**Population Estimates for 2014** 

<b>Total Population</b>	Uninsured Population	% Uninsured
402 152	369980	92%

The majority of population is between the ages 20-24 years, there are more females than males, followed by under 5 years and 10-14 years. We need to strengthen women's health, maternal, child health and youth and adolescent health programmes.

Unemployment rate ranges from 36.9 to 47.1% which may contribute to increased risk of malnutrition, therefore nutrition security projects and health promotion will be prioritized. Access to sanitation ranges from 5.8% to 93.8% and leads to increased risk of diarrheal disease. Municipalities will be engaged and health promotion strengthened.

#### **11.1 Health facilities**

- 1 Regional Hospital
- 2 District Hopsitals
- 4 health centres
- 30 Clinics
- 10 Mobile Clinic

#### 11.2 Shortage/ backlogs

There are no backlogs with regard to health facilities

#### 11.3 Top 10 Causes of Death in Mopani

2012/13	2013/14	2014/15
TB	Gastroenteritis	Tuberculosis
Pneumonia	Tuberculosis	Pneumonia
Gastro - enteritis	Pneumonia	Gastroenteritis
Diabetes	Diabetes	Congestive cardiac failure
Cancer	Congestive cardiac failure	Cardiac Vascular Accident
Renal failure	Cardiac Vascular Accident	Renal failure
Cardiovascular accident	Renal failure	Diabetes
Anaemia	Retroviral Diseases	Cancer
Congestive cardiac failure	Cancer	Anaemia
Meningitis.	Anaemia	Liver failure
Narratives:		

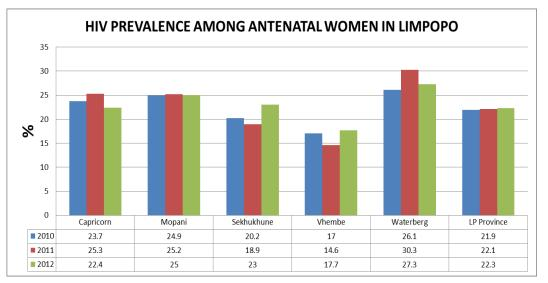
HIV/AIDS related diseases (TB, Pneumonia, Gastro enteritis) are the main causes of deaths; and the high prevalence of HIV and opportunistic infections strengthening of HAST programme. Chronic diseases of lifestyle (diabetes, congestive cardiac failure cardiovascular accident and cancer) are the second major causes of death; hence there is a need to strengthen health promotion and community mobilization.

# 11.4 State of prevalence of range of diseases including, HIV/AIDS and TB

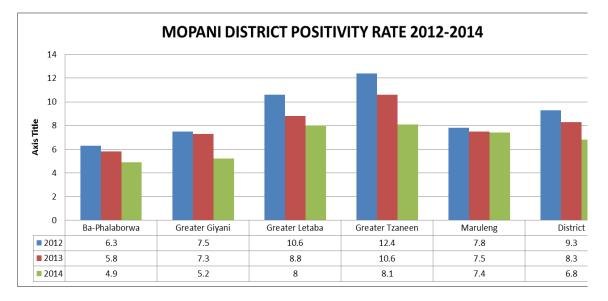
<u>Year</u>	<u>Sub-district</u>	<u>New cases</u>	<u>Cure rate</u>	Defaulter rate	Death rate
<u>2014/15</u>	<u>Ba-Phalaborwa</u>	<u>379</u>	<u>69.1%</u> <u>150/217</u>	<u>2.8%</u> <u>6/217</u>	<u>6.5%</u> <u>14/217</u> -
	<u>Greater Giyani</u>	<u>747</u>	<u>78.3%</u> 271/346	<u>6.4%</u> <u>22/346</u>	<u>5.8%</u> <u>20/346</u>
	<u>Greater Letaba</u>	<u>522</u>	<u>69.5%</u> <u>228/328</u>	<u>5.2%</u> <u>17/328</u>	<u>6.7%</u> <u>22/328</u> -
	<u>Greater Tzaneen</u>	<u>1369</u>	<u>76.9%</u> <u>415/540</u>	<u>5.6%</u> <u>30/540</u>	<u>7%</u> <u>38/540</u>
	<u>Maruleng</u>	<u>358</u>	<u>85.2%</u> <u>161/189</u>	<u>1.1%</u> <u>2/189</u>	<u>9.5%</u> <u>18/189</u>
	<u>Mopani</u>	<u>3375</u>	<u>75.6%</u>	<u>4.8%</u>	<u>6.9%</u>

- The number of new cases has increased from 3090 in 2013/2014 to 3375 in 2014/15, this still indicates at high incidence rate of 302/100 000 population in the district. The TB incidence rate is high in Greater Tzaneen. Facilities affected are as follows: Carlota clinic, Mugodeni Grace CHC, Lenyenye clinic, Dan and N'wamitwa clinic under Greater Tzaneen. TB Screening needs to be strengthened in high risk areas like farms in order to identify people with signs of TB and promote early presentation to health facilities
- Informal settlements and farms remain the major driving causes of the spread of TB in the district.
- Health promotion to be strengthened on prevention of the spread of TB focusing on informal settlements and farms. Partners like AgriAid will be involved to assist on prevention of the spread of TB on farms. Community stakeholders like traditional leaders and practitioners, faith based organizations and families of TB patients will be involved.
- MopaniDistrict TB Cure rate for 2013\14 was 79.9% and 75.6% in 2014/15, indicating a decrease of 4.3
- Our facilities has high defaulter rate e.g Mogapeng, Khujwana, Dan and Motupa clinics.
- Migration, cross boarder issues and lack of resources contributes to high defaulter rate.
- The district TB Mortality rate has decreased from 7% by 0.1% to 6.9% in 2014/15

# 11.4.2 HIV/AIDS PREVALENCE



The figure above shows that Mopani district is recording a stable prevalence in the province ranging from 24.9% in 2010, 25.2% in 2011 to 25% in 2012. It is recorded the second highest following Waterberg District.



The fugure above indicates that Greater Tzaneen recorded a high positivity rate, even though reduced significantly by 2.5 in 2013 to 8.1 in 2014. Affected facilities with positivity that is above 10%, are Motupa, Lenyenye, and Carlota in Greater Tzaneen. The high positivity rate is associated with Migration, farms, taverns shebeens and other social determinants. HCT and condom distributions services will be strengthened with partners. HTA will be identified and advocacy communication and social done.

# 12 <u>SAFETY AND SECURITY</u>

# 12.1 Legislation

- The Constitution, 1996 (act 108 of 1996)
- South African Police Services Act, 1995 (Act 68 of 1995)
- Private Security Industry Regulatory Act, 2001 (Act 56 of 2001)
- Criminal Procedure Act, 1977 (Act 51 of 1977)
- Control of Access to Public Premises and Vehicles Act, 1985 (Act 53 of 1985)
- Liquor Act, 2003 (Act 59 of 2003)

## 12.2 Safety and security facilities

South African Police Services Stations

- 1. Tzaneen SAPS
- 2. Haenetsburg SAPS
- 3. Ritavi SAPS Including Lephephane Satelite Police Station
- 4. Letsitele SAPS including Msiphana (Nwamitwa) Satelite Office
- 5. Maake SAPS
- 6. Bolobedu SAPS
- 7. Mokwakwaila SAPS

# 12.3 Shortage/ Backlogs of Safety and Security

- Establishment of Street Committees and Training of new members
- Training of Community Safety Forum by stakeholders
- Drafting of Safety and Security Plan
- Conducting Crime Prevention Programmes with the SAPS and role players in the JCPS Cluster

# 12.4 Crime categories

- Contact Crime Murder, attempted Murder, Sexual Offenses, Assault GBHB, Common Assault, Robbery Aggravating and Common robbery (with sub – categories such as what is deemed TRIO crime which is Robbery Residential and Other Premises / Business and Carjacking
- Contact Related Crime Arson, Malicious Damage to Property
- Property Related Crime Housebreaking Residential, Housebreaking Other Premises, Theft of Motor Vehicle / Cycle, Theft out of and from Motor Vehicle and Stock Theft.
- Crimes Dependent on Police Action for Detection Illegal Possession of Firearms and Ammunition, Possession of Drugs and Driving under the influence of Drugs and Alcohol
- Other Serious Crime Ordinary Theft )other theft), Fraud related (Commercial Crime) and Shoplift

## **12.5 Statistics**

Precinct: Tzaneen Province: Limpopo

Type of	2006/7	2007/8	2008/9	2009/10	2010/11	2011/12	2012/13	2013/14	20154/15	2015/16
crime	2000/7	200770	2000/2	2007/10	2010/11	2011/12	2012/15	2013/14	20104/10	2013/10
Contact crime	Contact crimes ( Crimes									
against a perso		1		1	1	1	1	1	1	
Murder	745	690	745	761	663	734	701	728	777	898
Total sexual crimes	4665	4404	4565	4807	4799	4836	4866	4423	4312	4369
Attempted murder	814	715	696	716	646	696	701	748	793	875
Assault with the intent to inflict grievous bodily harm	15635	13585	13138	13259	12869	14663	13710	12645	13511	14143
Common assault	13054	10943	9689	8871	8066	10475	9570	9044	9073	9838
Common robbery	4434	3690	3302	3255	3094	3770	3321	3202	3382	3545
Robbery with aggravating circumstances	3170	2420	2793	2951	2750	3652	3917	5163	6123	6723
	-		-		t – Relateo		-	-	-	-
Arson	653	543	551	584	539	599	649	565	585	613
Malicious damage to property	7476	6777	6456	6009	5729	6936	6647	6580	6959	7612
	•		I	Property R	elated– Re	lated crim	es	•	•	
Burglary at non - residential premises	4743	5368	6334	6227	5868	6607	6501	6992	7048	7386
Burglary at residential premises	12346	11790	12332	13936	13376	15225	14851	16477	16466	16217
Theft of motor vehicle and motorcycle	1555	1207	1074	1083	872	1013	979	977	988	1151
Theft out of or from motor vehicle	4032	3241	3013	3444	3453	4761	4634	5466	5501	5571
Stock – Theft	1594	1247	1326	1438	1520	1729	1568	1567	1666	1756
			Crime	s Detected	As A Resu	lt of Police				
Illegal possession of firearms and ammunition	1425	1427	1510	1419	1462	1455	1530	1834	1719	1773
Drug – related crime	7176	7978	8419	8926	9557	11643	12871	15032	16038	16129
Driving under the influence of alcohol or drugs	4723	6029	8917	10985	8236	7771	7603	7349	6946	6547
	05000	0.400-	00000		r serious c		0.0100	27.500	05505	22.120
All theft not mentioned elsewhere	37298	34927	32902	28289	30077	28931	26198	27699	25597	23429

Type of crime	2006/7	2007/8	2008/9	2009/10	2010/11	2011/12	2012/13	2013/14	20154/15	2015/16
Commercial	5453	5068	6438	7514	7972	8360	8616	6766	5546	6155
crime										
Shoplifting	6792	6677	7924	7987	7091	6399	6172	6260	6045	5654
			Sub	Categorie	s of Aggra	wated Rob	bery			
Carjacking	600	600	698	596	520	636	694	773	769	956
Truck Hijacking	23	28	30	57	27	29	15	31	34	54
Robbery at residential premises	345	663	1517	1606	1556	1747	1726	1924	1811	2054
Robbery at non - residential premises	240	486	849	1267	1654	2167	1940	2441	2474	2218
F				Other	crimes cat	tegories				
Culpable homicide										
Public violence										
Crime injuria										
Neglect and ill – treatment of children										
Kidnapping										

# 12.6 Safety and Security challenges internally and external

- Delays in finalising of Technical Surveillance Cameras at strategic points by Supply Chain Management Unit
- Filling of vacancies.Non filling of vacant positions of Crime Prevention Officers affect provision of services at Thusong Services.
- Lack of resources for Community Safety Forum (CSF) including mobile airtime, transport to attend meetings at different Clusters during meetings and establishment of Street Committees, and delays by the DSSL to provide Induction Workshop and Training.
- Insufficient budget for the division makes it unable to sustain Social Crime Prevention Programmes.
- Closing of Polite Satelite Stations during the weekend affect the reporting of crime by communities.

# CRIME STATISTICS FOR GREATER TZANEEN MUNICIPALITY POLICING AREA TZANEEN FOR THE PERIOD 2015/2016 AND 2016/2017

#### CONTACT CRIME

There was a decrease in Contact Crimes reported in all the Police Stations. This could be attributed to more visible policing and the partnership that the Municipality is having with the Tzaneen Cluster SAPS.

CRIMES	2015/2016	2016/2017
Murder	129	97 ( - 32)

Attempted Murder	130	106 (- 24)
Assault Grievous Bodily Harm	1883	1715 ( - 168)
Assault Common	1128	955 ( - 173)
Rape	557	497 (- 80)
Robbery Common	395	356 (- 39)
Robbery with Weapon other than firearm	298	279 ( - 19)
Sexual Offenses	56	4 (-52)
Attempted Common Robbery	6	1 ( - 5)
Attempted Rape	34	19 ( - 15)

The following Crimes were at the increase and need the Municipality to put more effort to assist the SAPS. More Crime Prevention Programmes must be conducted.

CRIMES	2015/2016	2016/2017
Robbery Aggravating TRIO Crimes i.e. Carjacking, House Robbery and Business Robbery	516	541 (+25)
Attempted Robbery	17	28 (+11)

The following Crimes occurs in the following Flashpoints. There are many bushes and so called Small Manyeleti where partners frequently visit the areas for sexual activities. Criminals identified these areas and often violently attack them.

# 1. Rape

- Ritavi SAPS: Dan Village, Lusaka, Mbambamencisi, Mokgoloboto and Khujwana.
- Maake SAPS: scattered areas and mostly in the rural areas.
- Letsitele SAPS: Nwamitwa and Shihoko villages and scattered areas.
- Tzaneen SAPS: Bolobedu South and scattered areas.

## 2. Grievous Bodily Harm (GBH) and Common Assault

- Scattered areas and caused mostly by liquor related and Domestic violence

# PROPERTY RELATED CRIMES

These Crimes decreased and the Tzaneen Cluster SAPS is congratulated for doing fine under the circumstances and making sure that the residentslive in peace

CRIMES	2015/2016	2016/2017
Attempted Theft out of Motor Vehicle	8	4 (50%)
Attempted Burglaries	11	6 (45%)
Theft out of Motor Vehicle	80	71 (11, 25%)
Burglary Houses	1651	1530 (7, 33%)
Theft out of Motor Vehicle	575	536 (6, 78%)
Stock Theft	137	134 (2,196%)

The following Crimes are at an increase.

CRIMES	2015/2016	2016/2017
Burglary Business	774	910
Attempted Theft from Motor Vehicle	4	5
Attempted Burglary Business	10	13

#### Flashpoints where these Crimes Occur

- 1. Tzaneen SAPS: Central Business Development (CBD) and Bolobedu South.
- 2. Ritavi SAPS: Nkowankowa and scattered areas.
- 3. Maake SAPS: Scattered areas.
- 4. Letsitele SAPS: Central Business Development (CBD) and at the Farms.

# MALICIOUS DAMAGE TO PROPRTY

Three Police Stations reported the following cases. Many of these cases are caused by Community Protests allegedly against the Municipality for Poor Service Delivery and Lack of provision of services in many rural areas.

- 1. Maake SAPS 181
- 2. Tzaneen SAPS 141
- 3. Letsitele SAPS 133

12.8 Disability mainstreaming on Safety and Security

- Disabled people are at greater risk of experiencing violence or hostility than the wider population. This includes violence or hostility which might be perceived as a 'hate crime'.
- Violence, in particular rape can be a daily experience in the street, at work, at home in hospitals and places of care for disabled women.
- The municipality has a responsibility together with relevant stakeholders, to initiate programmes that would respond to such challenges as mentioned.
- Safety and security policies and legislations should be in place to advocate for the safety of disabled people in communities
- Primary caregivers for disabled people should at all times ensure the safety of disabled people by always securing their homes, and facilities caring for disabled people should also strengthen their security systems

# 13 DISASTER AND RISK MANAGEMENT & FIRE AND RESCUE SERVICES

#### 13.1Status on fire and rescue

- Mopani District Municipality have full control and responsibility of Fire and Rescue Services.
- Mopani District Municipality assist the municipality in case of any incident relating to fires, both veld and structural fires.
- Assist our municipality in case of any incident relating to rescue e.g. drowning, spillage and rescuing.
- Alerting the municipality in case of veld and forest fires.
- Extinguishing unwanted fires in the municipal area of jurisdiction.
- The Municipality is a full member of Letaba Fire Protection Association.

#### 13.2 Challenges on fire and rescue

- Fire and Rescue is stationed in (Tzaneen) town of which it is impossible to reach in communities in time when there are fires.
- Under-staffed, i.e. during fire season is difficult for them to extinguish 3 or more fires at different places.

#### **13.3 Status on Disaster Management**

- Do risk identification, analyses, response with relief.
- Conduct disaster awareness in communities, schools and to EPWP's.
- Training of ward committees and councillors.
- Responding to any incidents relating to disaster.
- Inform communities of any threat that might cause a disaster,(early warning)

#### **13.4 Disaster Management Challenges**

- Late reporting of incidences during emergency.
- Late responding to incidents during emergency and during rainy season.

# 13.5 GTM Major Disaster risks:

Туре	Risk
Floods	Communities building houses within flood lines.
Fires	• Plantation, forests, grass, house and shack fires and electrical breakdowns in communities.
Severe Storms(Wind and Hail)	• Flooding, uprooting of trees, house roofs blown away, collapsing of mud houses and electrical power breakdowns in communities.
Transportation	<ul> <li>Accidents, Heavy Duty Transport, Volume of Traffic, (Lydenburg, Georges Valley, Magoebaskloof) are wind prone areas. Hazardous material spillage(Road and Rail)</li> </ul>

# 14 POST OFFICE AND TELECOMMUNICATION

# 14.1 Network infrastructure

• There are a total of 25 outlets in the Greater Tzaneen municipal jurisdiction.

# 14.2 Network challenges

- No funding
- Shareholder subsidy stopped to expand the networks
- Delayed approval processes within the organization.

# 14.3 Number of Post Offices

- 11 Fully operational Post Office's
- 14 Retail Post Office Agencies
- 1 Approved Mobile Post Office service to be introduced and in full service within the current financial year (Tzaneen Area),
- 1 proposed new Post Office in the Relela area to be established (still to be approved).

# 14.4 Post office challenges

- Poor status of Rural businesses prevent South African Post Office from embracing leasing process with Land Lord in areas where services are non-existent
- Infrastructure in not so good condition or not available
- dirt roads make accessibility difficult for Post Office vehicles
- No Telkom line facility
- Water supply is poor
- Sewer reticulation
- Eskom take long time to supply/ connect electricity to the office
- Some Post offices are situated at high risk areas creating security concerns.

#### 14.5 Post office backlogs

• For the current financial year due to the budgetary constraints, the Infrastructure Rollout programme has been put on hold until further indication from the Shareholder and the Department of Communications.

# **15. SPORTS, ARTS AND CULTURE**

# 15.1 Legislative Framework

The following acts/legislations regulate all matters relating to Sport, Arts and Culture in our country:

Legislation	Summary/Scope of Legislation
National Sport and Recreation Act no 110 of 1998	To provide for the promotion and development of sport and recreation and the co-ordination of the relationships between the Sports Commission, national and recreation federations and other agencies;
	To provide for measures aimed at correcting imbalances in sport and recreation;
	To promote equity and democracy in sport and recreation;
	To provide for dispute resolution mechanisms in sport and
	recreation;
	To empower the Minister to make regulations
	To provide for the role of municipalities on sport and recreation
National Arts Council Act no. 56 of 1997	To establish a juristic person to be known as the National Arts Council; To determine its objects, functions and method of work; To prescribe the manner in which it is to be managed and governed;
	To regulate its staff matters and financial affairs
South African Geographical Names Council Act no 118 of 1998	To establish a permanent advisory body known as the South African Geographical Names Council to advise the Minister responsible for arts and culture on the transformation and standardisation of geographical names in South Africa for official purposes;
	To determine its objects, functions and methods of work;
Cultural Promotion Amendment Act no 59 of 1998	To amend the Culture Promotion Act, 1983, so as to further regulate the powers of the Minister of Arts, Culture, Science and Technology
National Heritage Council Act no 11 of 1999	To establish a juristic person to be known as the National Heritage Council;

	To determine its objects. functions and method of work;
	To prescribe the manner in which it is to be managed and governed;
	To regulate its staff matters and financial affairs
National Heritage Resources Act No.25 of 1999	To introduce an integrated and interactive system for the management of the national heritage resources; to promote good government at all levels, and empower civil society to nurture and conserve their heritage resources so that they may be bequeathed to future generations;
	To enable the provinces to establish heritage authorities which must adopt powers to protect and manage certain categories of heritage resources;
	To provide for the protection and management of conservation- worthy places and areas by local authorities;
Cultural Institutions Act No 119 of 1998	To provide for the payment of subsidies to certain cultural institutions; To provide for the establishment of certain institutions as declared cultural institutions under the control of councils;
	To establish a National Museums Division

# 15.2 Powers and Function on Parks, Sports, Arts, Culture and Cemeteries

- The municipality has powers (Constitution of the Republic of South Africa Act no 106 of 1996), schedule 5, Part B) to establish, develop and maintains parks within its area of jurisdiction;
- In terms of the National Sport and Recreation Act no 110 of 1998, section 3 (a), a municipality may carry out sporting or recreational activities or activities relating to physical education, sport and recreation, including training programmes and development of leadership qualities.
- The municipality has got the powers (Constitution of the Republic of South Africa Act no 106 of 1996), schedule 5, Part B) to establish, develop and maintains cemeteries within its area of jurisdiction.

# 15.3 Current status

- The Sport, Arts and Culture Parks division supports the activities that are initiated by the Department of Sport Arts and Culture for district and national as per MOU signed by the GTM and the Department of Sport Arts and Culture. The division also organizes the activities such as Indigenous games, Club development, Visual and Performing Arts and SAFA activities that are done from clusters level of GTM and the Mayors Cup annually.
- The division has need for a Senior Team Leader for Area 1 to supervise Lenyenye, Julesburg, Burgersdorp sport facilities and rural areas as indicated in the organogram, currently one person is overloaded due to lack of budget for the post and is compromising service delivery.
- The sport office needs a senior sport officer
- Personnel who went on pension, died or got promotion are not replaced, but work load remains the same.
- GTM is an affiliate of the Institute of Environment and Recreation Management and South African Cemeteries Association

# **15.4 Sport and recreation facilities**

- Nkowankowa Stadium needs to be upgraded
- Nkowankowa Club House needs upgrade and furniture
- Lenyenye Stadium is upgraded
- Julesburg stadium is under upgrade thorough MIG
- Burgersdorp artificial stadium is under upgrade through MIG
- Runnymede Sport Centre is under construction
- Relela Community Hall is upgraded
- ERF 345: Indoor sport Centre is at C Section at Nkowankowa needs furniture, goal ball and para-volley poles inside
- Olympic swimming pool is operational
- Golf course is privatised
- Bowling green is also privatised
- Tennis courts at Tzaneen -part is privatised
- Community sport grounds in all Wards are graded once a year
- Lerejeni stadium
- The Greater Tzaneen Municipality participates in the SAIMSA games annually.
- The GTM has a Museum but is privatized to Curator Witt. The new Museum is needed.
- •

# 15.5 Sports, Arts and culture Challenges

- All Sport and recreation facilities have no furniture
- Lerejeni Sport centre at Rhelela needs upgrade
- Burgersdorp, Runnymede sport centre, Lenyenye stadium, Indoor Sport Centre and Julesberg have no personnel to maintain them inside and outside.
- Lenyenye upgraded stadium have no ride-on lawn mower to cut it
- Disabled persons are not catered for in our facilities
- Tennis courts and volley ball courts in Tzaneen needs upgrade
- Swimming pool have only one Life Guard
- Community grounds in all wards needs more soil and to be compacted than just grading, budget.
- Nkowankowa synthetic track needs upgrade
- Machines such as specialised grass cutting machines, field Markers are needed at all stadiums
- Sport Officers offices have no land line and it is hard to get info to the sport Council and Ward Committee members.
- Lack of swimming pools at rural
- Lack of proper Boxing facility provision
- Lack of community soccer, net ball and cricket pitched at Tzaneen
- Lack of Community halls at Lesedi lephepane side , Bulamahlo Clusters

- Nkowankowa stadium and Nkowankowa community hall ablution facilities are ever leaking, need replacement of toilet seats etc
- Lack of facility management facility Division

# HIV/AIDS and Sport and Culture

- Within sport there exists a risk of injury and subsequent bleeding. Accordingly, there is a possibility, albeit small, of risk of HIV infection during participation in certain physical activities. This is particularly true in the case of high-risk combat sports, such as boxing, wrestling, and the martial arts, where open bleeding wounds tend to occur quite often, especially during competition.
- Accordingly, all participating sportspersons, coaches, and administrators should be appropriately informed about the inherent risk that sport presents
- Sport role models have a big influence on their fans. Sport and Recreation Council should use this influence for good by letting these role models speak about HIV/AIDS at major events and to take precautionary measures in case of injury. People living with HIV should be encouraged to participate in exercises.

## Gender mainstreaming and Sport and Recreation

- Women's participation in sport has a long history. It is a history marked by division and discrimination but also one filled with major accomplishments by female athletes and important advances for gender equality and the empowerment of women and girls
- Women were often perceived as being too weak for sport, particularly endurance sports, such as marathons, weightlifting and cycling, and it was often argued in the past that sport was harmful to women's health, particularly their reproductive health
- The participation of women and girls in sport challenges gender stereotypes and discrimination, and can therefore be a vehicle to promote gender equality and the empowerment of women and girls. In particular, women in sport leadership can shape attitudes towards women's capabilities as leaders and decision-makers, especially in traditional male domains. Women's involvement in sport can make a significant contribution to public life and community development.
- Currently GTM has ladies soccer Team which was in ABSA Woman's League and recently promoted to SASOL Woman's League from Ward 6.
- There is a massive sport infrastructural development at the villages to curb the imbalances

#### **Disability mainstreaming and Sport and Recreation**

- People with disabilities experience the same need for sport, including competitive sport and recreation as their non-disabled peers Sport is generally regarded as one of the vital components in the integration of people with disabilities into society. It is also often a vital component in the successful rehabilitation of people with disabilities.
- Sports can also be used as a tool for development of personalities while at the same time integrating and encouraging social contact between people diverse abilities. Sport, leisure and other recreational activities are as important for people with disabilities as they are is the able-bodied persons.
- Again, the benefits of sport to people with disabilities are immense. It can be used as means of treatment, leisure, hobby, therapy and rehabilitation.
- Therefore, there is need for policy objective to develop and extend sporting activities for people with disabilities in both mainstream and special facilities so that they can participate in sport for both recreational and competitive purposes.
- GTM available sport facilities and facilities to be constructed need to be made disability friendly.

# CHALLENGE:

Identified team at Pharare needs coaching support who understand their needs and kind of games they can play. Currently someone needs to be capacitated.

# PARKS

# Parks Status

a) Nkowankowa Parks

- Nkowankowa has three parks spaces between houses i.e Circle at A Section, Indigenous game park and near Bombeleni Primary
- River Park is also upgraded.

# b) Tzaneen

- Mini-Tzanie
- Park at Maritz Street
- Flora Park (extension 13)
- Bird Park Sanctuary needs fencing and upgrade

#### c) Lenyenye

- One children's play park
- Site No 2061 is potential site for community park development
- Open space on the side of the Municipal offices is also potential space.

#### d) Letsitele

• Letsitele has one children's play park that needs upgrading too

# e) Haenertzburg

• Haenertsburg has a small park that needs upgrading

#### f) Rural Areas

- There is absolute lack of community parks at all 135 villages
- One (1) community park in each Ward will be an ideal, if funds becomes available

#### **16.2 Challenges facing parks**

- Parks at Nkowankowa, Lenyenye are vandalised.
- Water availability is a challenge, we not able to water
- Thugs uses the parks and brakes the gates if they locked in the evenings- reported to Police for patrol.
- Budget, personnel and equipment constraints to maintain or upgrade parks.
- Bird Park Sanctuary is utelised by taxis to wash their cars which poses danger to live water animals and neighbourhood as they fear burglary.

# • Lack of parks at rural areas

## 16.3 Developed parks and gardens which are maintained daily by contractor

1. Jetty 3 and Marits Street park	11. Four way stop, Danie Joubert	
2. Pioneer Flats	12. Sapekoe Drive	
3. Minitzani	13. Skirving	
4. Waterfall Park and First Ave	14. Central Cemetery and in front of	
5. King Edward Drive and Adams circle	15. Boxer	
6. Nkowankowa Hall and Town managers offices	16. Agatha Street Entrance of town	
7. Letsitele Gardens	17. Information Centre	
8. Cnr. Sapekoe and Plantation Street.	18 Adams farm	
9. Library and Civic Centre areas	19. Ext 13 Park	
10. Kudu Street plant boxes		

## 16.4 Challenges facing gardens

Gardens need to be redone

#### 16.5 Grass cutting at parks demarcated sites and side walks

• Is done in all proclaimed towns by municipality officials and contractors at separate routes.

#### Challenges

- Insufficient machinery and equipment. Brush and Bush cutters were procured and the appointed services providers failed to deliver the service due to underquoting in 2013. The funds were lost and the machines were never procured till today.
- Lack of grass cutting Mechanic to repair machines since he went on pension and the other got promotion more than 2 years ago.

## **Open Spaces**

- Open spaces used to be hand-slashed by contractors and other route by Municipality personnel with bush cutters.
- Insufficient machinery and equipment. Brush and Bush cutters were procured and the appointed services providers failed to deliver the service due to underquoting in 2013. The funds were lost and the machines were never procured till today.

# Challenges

- Bush clearing work is done at adhock and on quotation bases which becomes expensive. Contractor or a team needs to be appointed where constant
- GTM personnel have no bush cutters, they all broken, needs to be replaced to work on their route
- O pen spaces are infested with Invader weeds which is contrary to NEMA and they poses community to fire hazard.

# BACKLOG ON TRUCKS AND MACHINARY

- 1 X 3 Tone tipper for Parks South Area
- 3x blowers for North and South Parks regions
- 2 pole pruners for South
- 10 Brush cutters for South and North
- 10 Bush cutters for South and North
- 2 ride on wowers for Tzaneen
- 2 ride on mowers for Lenyenye and Nkowankowa stadium
- 2 Chippers to do own mulching for the gardens at North and South

# **16.6 Trees donations:**

- Trees were received from DAFF and indigenous trees were donated to schools for arbour week 2016 and fruit trees at RDP Houses at Ward 17,21,23
- Beneficiaries were work-shopped on how to plant and look after trees

## Challenges

- Lack of water to water trees at rural
- Animals are eating trees. It is encouraged that during community meetings it be a standing item to remind the community members to look after their trees and use grey water for watering.
- Dangerous trees needs to be cut and removed
- Community members cutting indigenous trees for fire wood at open spaces
- Community fear that thugs will hide

#### **17. CEMETERIES**

# **17.1 Development of new Cemeteries**

- Greater Tzaneen Municipality have 137 cemeteries
- Currently there is need for extension of full cemeteries, fencing and construction of ablution facilities.
- Nkowankowa cemetery
- Tzaneen Agatha cemetery is still under-going EIA to allow extension.
- Lenyenye cemetery land for extension, negotiations have started.
- PED is securing land to develop Regional cemeteries.
- Grave recording and booking is still done manually in registers
- GTM registered for free Cemetery Management software with RRZ Innovation

# 17.2 Challenges

- Lack of budget for cemetery extensions, fencing, construction of ablution facilities and development of new cemeteries as the community requests.
- Construction of graves inside consumes future burial space
- Lenyenye and Nkowankowa cemeteries need budget for EIA and development.
- Agatha cemetery also needs budget for development
- Insufficient implementation of burial methods to save space like stacking, cremation and recycle of the grave after 10 years
- Construction of whole body tomb stones consumes space too, enforcement of implementation of cemetery by laws is needed.
- There are volunteers which are cleaning some of the cemeteries. The plan is to have 10 volunteers in each Ward to keep CLEAN and GREEN all cemeteries in Wards. There is need for implementation of EPWP start-up budget for stipend of grave diggers and volunteers so reports can be submitted for funding.
- Budget for cemetery management soft-ware training

#### **18. LIBRARIES**

#### **18.1 Legislative Framework**

The following acts/legislations regulate matters relating to Library Services in South Africa.

Legislation	Summary/Scope of Legislation		
The National Library of South Africa	To provide for the National Library of South Africa; for		
Act no 92 of 1998	collecting, preserving, making available and promoting awareness		
	of the national documentary heritage		
South African Community Library and	To provide for the promotion and development of community		
Information Services Bill, 2010	libraries and the provision oflibrary and information services;		
	To promote co-operative governance and co-ordination of		
	responsibilities and mandates for the provision of library and		
	information services;		
	To provide measures aimed at correcting uneven and unequal		
	provision of resources for library and information services;		
	To provide for essential minimum uniform norms and standards		
	required for the rendering of library and information services;		
	To empower the Minister to make policy and regulations for		
	community libraries and library and information services.		
National Council for Library and	To establish the National Council for Library and Information		
Information Services Act, no 06 of	Services;		
2001	To provide for its objects, functions, composition, meetings,		
	committees and annual report		

# 18.2 Powers and Functions of Library Services

- Library Services is the joint responsibility of Municipal authorities and the Dept. of Sport, Arts and Culture.
- South African libraries are not mentioned in the Municipal Structures Act. Nevertheless, municipalities countrywide have entered into Service Level Agreements with their respective Provincial Library Services.
- The Greater Tzaneen Municipality is about to renew its Service Level Agreement with the Limpopo Provincial Library Services, Dept. Sports, Arts and Culture. In terms of the Service Level Agreement the municipality is responsible for all operational costs re library services. The Provincial Library Services is responsible for building new libraries and supplying furniture, equipment and reading material.
- A manual from the Limpopo Provincial Library Services is used as a policy guideline for all Community libraries in the Limpopo Province. The manual guides matters such as cataloguing, shelving, the lending function and mending of books. A copy of the manual is available in the Tzaneen Library.

• In addition, the GTM Library By-Laws detail rules and regulations specific to the GTM libraries.

#### **18.3 Status of libraries**

The Greater Tzaneen Municipality runs library services in the following areas:

- Tzaneen (Main library)
- Haenertsburg (Branch library)
- Letsitele (Branch library)
- Shiluvane Library (Branch library)
- Mulati (Branch library)

The Department of Sport, Arts and Culture have committed to building a new library for the GTM in Runnymede and have identified the site.

The MCEDP (Motupa Circuit Education Development Project) secured a commitment for a very generous donation for building a library and other educational facilities in the Moleketla Village, Motupa. A library in the Motupa circuit area will be in line with Council's planning regarding libraries as it is the Releal cluster area.

The GTM works in partnership with the MCEDP, the Rand Water Foundation, GTEDA and the DSAC to ensure the Motupa library project succeeds. The project is at an advanced planning stage.

As with new libraries built through the Conditional Grant, the GTM takes ownership and responsibility for administration, maintenance and operation only when the building is complete and has been furnished with electricity; books, equipment, furniture and a stable internet connection by the DSAC, when suitable library and cleaning staff have been appointed by the GTM and additional library staff and security officers provided by the DSAC. Thereafter it will officially open to the community.

For the library to function well and for proper control, four GTM staff members, including a librarian; two library assistants and a cleaner will be needed from 2018/2019.

GTEDA has included the Motupa Library as a project in the SDBIP, 2017/2018. As project manager GTEDA is responsible for arranging meetings between all parties; keeping minutes and distributing to all parties, facilitating all agreements between parties and generally ensuring that the project runs smoothly.

It is particularly important that GTEDA keeps all relevant departments in the GTM informed of all developments and progress regarding the Motupa Library. During the planning and building stages Town Planning, Civil Engineering and Electrical Engineering should be kept abreast and involved to ensure the best possible quality building.

- Communities from all over the Greater Tzaneen Municipality area and beyond use the Greater Tzaneen Municipal libraries. To assist the community, the GTM libraries open on Saturdays.
- The Greater Tzaneen Municipality libraries all offer full library services, including the following:
  - Access to balanced book collections
  - Lending services
  - Information services, with the emphasis on school project help
  - User education
  - Holiday programmes and book-related arts and craft events, including an annual reading competition.
  - Room to study.
  - Free public access to the Internet and free Wi-Fi
  - Assistance to schools

The high level of service should be maintained and extended, as the demand for quality library services is high.

#### **18.4 Library challenges**

- The ever increasing demand for learning material, the lack of school libraries in the area, the poor service delivery at libraries outside of the GTM area, the slow delivery of books via the Provincial Library Services and the high cost of establishing and operating new municipal libraries are the main challenges facing the GTM Library Services.
- Infrastructure of new libraries built through the Department of Sport, Arts and Culture is faulty resulting from poor workmanship. This results in huge costs to the municipality and difficulties in service delivery.
- Sporadic Internet provision at the branch libraries creates difficulties with service provision as well as communication.
- Payment for electricity at the new libraries is done by the Department of Sport, Arts and Culture. At times payment is slow resulting in the electricity being cut off and serious interruption in service delivery.
- The Department of Sport, Arts and Culture communicates very little regarding the National Library Grant to municipalities. Planning is made difficult when municipalities are not informed about what may be expected from its list of requirements.

#### **18.5 Library backlogs**

• Library services are needed within reach of all towns, villages and communities. Establishing a library in Nkowankowa and in each of the municipal clusters would be a practical way of ensuring accessible library

services to all. The Runnymede Library site has been approved at the Runnymede Training Centre. The Motupa Library in Moleketla Village, Relela Cluster area, is at an advanced planning stage.

• The estimated cost of building and furnishing a proper library with sufficient books and study space is 8 million Rand. In order to function optimally, and to open for extended library hours, including Saturdays, each library would need a staff complement of 5, including 2 librarians, 2 library assistants and at least one cleaner. Operational costs would be an estimated two million Rand per new library per year.

# **18.6 Recommendations:**

- That the Tzaneen, Letsitele, Haenertsburg, Shiluvane and Mulati libraries be maintained and improved.
- That operational cost for the Shiluvane and Mulati libraries is budgeted for.
- That the building of new libraries in Motupa and Runnymede is supported and operational costs budgeted for.
- That the establishment of school libraries be encouraged.
- That the DSAC be encouraged to establish new libraries in Nkowankowa/Lenyenye.

# 18.7 Disability mainstreaming of Library Services

- Libraries play an important role in the lives of people with disabilities as books and information empower all people equally.
- The Tzaneen, Letsitele and Haenertsburg libraries are wheelchair accessible in terms of accessing library materials and information services. The new libraries at Shiluvane and Mulati are accessible to wheel chairs and include toilets which are wheelchair accessible.
- People with disabilities are welcome to engage with the GTM Library Services as their opinion of, and suggestions for library infrastructure, collection development, programmes and facilities are highly valued and seriously considered.
- Braille publications should be made available and accessible in all municipal libraries for visually impaired people. The DSAC committed to prioritising reading material for the visually impaired in Limpopo libraries.

# 18.8 Gender mainstreaming of Library Services

• All genders are treated with equal respect and information is free to all.

# 18.9 HIV/AIDS mainstreaming of Library Services

• Authoritative books on HIV/AIDS are available in the GTM libraries

# **KPA 3: LOCAL ECONOMIC DEVELOPMENT**

#### **19. ECONOMIC ANALYSIS**

"The purpose of LED is to create an enabling environment in which local people and institutions can make realistic and practical contribution to strengthen the local economy, create more jobs, promote new enterprises, including self employment, and to improve the quality and prospects of life for all"

# **19.1 Legislative and Policy Framework**

The following acts/legislations regulate all matters relating to Economic Development in our country:

Legislation	Summary/Scope of Legislation
The Constitution of South Africa	"A Municipality must structure and manage its administration, budgeting and planning
1996, Sec 153	process to give priority to the basic needs of the community, and to promote the social
	and economic development of the community."
National Development Plan – Vision	The policy proposes for the rise in specific targets in terms of unemployment rate, labour
2030	force, the Growth Domestic Products.
New Growth Path	The new growth path is intended to address unemployment, inequality and poverty in a
	strategy that is principally reliant on creating a significant increase in the number of new
	jobs in the economy, mainly in the private sector.
	Is a broad framework that sets out a vision and identifies key areas where jobs can be created
Limpopo Employment, Growth and Development Plan (2009 – 2014)	Provides a framework for the provincial government, municipalities, the private sector and all organs of civil society to contribute toward pursuing the strategic priorities as encapsulated in the Medium Term Strategic Framework.
A Co-operative Development Policy	This policy statement deals with an important variant of economic enterprise, namely
for South Africa, 2004	co-operatives and outlines the government's approach to defining the cooperative
101 50000 1 11100, 200 1	enterprises as well as the policy instruments that will be utilized to achieve our
	objectives.
Broad-based Black Economic	To establish a legislative framework for the promotion of black economic
Empowerment Act no.53 of 2003	empowerment; to empower the Minister to issue codes of good practice and to publish
	transformation charters; to establish the Black Economic Empowerment Advisory Council
National Framework for Local	To shift towards a more strategic approach to the development of local economies and
Economic Development (LED), 2006	overcome challenges and failures in respect of instances where municipalities
- 2011	themselves try to manage litany of non-viable projects or start ups.
	To support local economies in realising their optimal potentials and making local
	communities active participants in the economy of the country.
	To elevate the importance and centrality of effectively functioning local economies in
	growing the national economy.
	To improve community access to economic initiatives, support programmes and information.
	To improve the coordination of economic development planning and implementation
	across government and between government and non-governmental actors.
Mopani District LED Strategy	The Strategy has developed seven (7) strategic thrusts for economic development in the
	District. Priority projects were identified based on job creation, skills development,

community involvement, SMME development and overall economic impact in the district.
--

#### **19.2** Powers and Functions

Whilst the Vision of the Municipality is retained as follows: 'To become the most prosperous economy in the Country where communities are integrated and have access to sustainable basic service', the 2012 - 2016 LED Strategy thus proposes five anchor projects as a basis to proceed with the relevant interventions. The five anchor projects have been selected to achieve a target of 12,500 new jobs during this five year planning period.

The National Development Plan and the New Growth Path set specific targets for the economy for 2020 such as halving unemployment rate and increasing labour force participation. The Greater Tzaneen Municipality will thus make its required contribution to the achievement of these targets.

#### LOCAL ECONOMIC PROFILE

#### **19.3 Economic Employment**

The latest labour force survey by Statistics South Africa (first quarter 2012) indicates that unemployment in Limpopo has deteriorated from 19.3% in March 2011 to 21.9% in March 2012. During this period the number of discouraged work seekers increased from 415,000 (March 2011) to 424,000 in March 2012. This is the strict definition of unemployment, which excludes discouraged work seekers. The unemployment rate will be worse if discouraged work seekers are included. Unfortunately these official statistics are not available at the district or the municipal level.

The only estimates at the municipal level that are available are from commercial statistical service providers, such as Quantec.

The table below reflects the Quantec labour force estimates for Greater Tzaneen Municipality from 2011 to 2013 in comparison to those of Mopani District

	2011	2012	2013	
Mopani District				
PT00:Total population	1141054	1141054	1141054	
Employed Formal and Informal	243516	263051	284762	
Employed Formal	156080	166376	174447	
Employed Informal	87436	96675	110315	
Unemployment rate	19,4%	19,0%	18,8%	
Labour force participation rate	41,8%	43,4%	45,6%	
Greater Tzaneen Municipality				
	2011	2012	2013	
Total population	390095	390095	390095	
Employed –Formal and Informal	81222	87241	94962	
Employed Formal	49892	52718	55570	

#### **Quantec Regional Economic Database: 2014**

Employed Informal	31330	34523	39392
Unemployment rate	21.2	21.0	20.8
Labour force participation rate	42.3	43.7	46.0

 Table 32: Labour: Mopani District and Greater Tzaneen Local Municipality

# Quantec Regional Economic Database: 2014

Economic Sector	2011	2012	2013
	1302	1400	1400
Agriculture, forestry & fishing			
	8044	7750	7857
Mining and quarrying			
	1194	1204	1216
Manufacturing			
	1405	1645	1811
Electricity, gas & water			
	723	767	813
Construction			
	4826	5351	5856
Wholesale & retail trade; catering & accommodation			
	2974	3103	3238
Transport, storage & communication			
	5395	5861	6333
Finance, insurance, real estate & business services			
	1682	1817	1929
Community, social and other personal services			
	6800	7290	8058
General Government			
	34344	36188	38512
Total	District Maria		

 Table 33: Gross Value added at basic prices, Rm Mopani District Municipality

# Sources: Quantec Regional Economic Database: 2014

Economic Sector	2011	2012	2013
	520	557	555
Agriculture, forestry & fishing			
	218	215	202
Mining and quarrying			
	461	492	478
Manufacturing			
	523	604	664
Electricity, gas & water			
	318	340	363
Construction			
	1443	1553	1667
Wholesale & retail trade; catering & accommodation			
	944	977	1011
Transport, storage & communication			
	2097	2258	2425
Finance, insurance, real estate & business services			
	578	620	653
Community, social and other personal services			

Economic Sector	2011	2012	2013
	1778	1896	2087
General Government			
	8880	9512	10105
Total			

Table 34: Gross Value added at basic prices, Rm Greater Tzaneen Local Municipality

#### 19.4 Economic Production: to be updated no latest info available

Greater Tzaneen Municipality has a large economy by Limpopo standards, with a total value of production of R7 billion in 2010 at constant 2005 prices. Finance, insurance, real estates and business services is the dominant sector, significantly influenced by the high imputed rent value of land.

#### 19.5 Employment and Unemployment statistics in proportion to Gender (2015/2016)

The graph below is a representation of employment and unemployment statistics within Greater Tzaneen Municipality in proportion to gender:

	Male	Female	Grand Total
Employed	39855	33627	73482
Unemployed	17572	24965	42537
Discouraged work-seeker	5147	8274	13421
Other not economically active	49253	64903	114156
Grand Total	111827	131769	243596

Source: Quantec Regional Economic Database:

2014

## 19.6 Employment and Unemployment statistics in proportion to Age (2013/2014)

The graph below is a representation of employment and unemployment statistics within Greater Tzaneen Municipality in proportion to gender:

	Male	Female	Grand Total
Employed	39855	33627	73482
Unemployed	17572	24965	42537
Discouraged work-seeker	5147	8274	13421
Other not economically active	49253	64903	114156
Grand Total	111827	131769	243596

Source: Quantec Regional Economic Database:

2014

# **19.6** Levels of current economic activities – dominant sectors and potential sectors

The latest labour force survey by statistics SA (first quarter 2012) indicates that unemployment in Limpopo has deteriorated from 19,3% in March 2011 to 21,9% in March 2012. During this period the number of discouraged work seekers increased from 415,000 to 424,000. Unfortunately these official statistics are not available at the District or the Municipal level.

# 19.7 Job creation initiatives by the municipality (e.g. local procurement, Extended Public Works programme – EPWP) 2015/2016

The Community Works Programme (CWP) was established in 2011 in communities which have low income or no household income at all. The programme has to create 2000 jobs with a view to expand to the entire Municipal area.

#### 19.8 Local skills base and Job market

- Skills training within GTM should be concentrated on the three priority sectors, namely agriculture, tourism and processing.
- The intention of this intervention is to improve the employability of the economically active persons within the GTM area so that these persons will qualify for the new jobs that are expected to be created through the project proposals that are contained. SETAs that are particularly relevant to GTM are Tourism and Hospitality (THETA), Primary Agriculture (PAETA), Local Government and Water (LGWSETA) and the Wholesale and Retail Education and Training Authority (WRSETA).
- A Skills Development Project Team was established comprising the relevant municipal officials with representatives from the Tzaneen Labour Centre and the Limpopo Office of the Department of Labour. This team will obtain project application forms from the SETAs that are mentioned above as a starting point to facilitate the flow of levies back to employers. Applications for taxi-driver training will also be included under the auspices of the Transport Education and Training Authority. The Skills Development Forum needs to be formalized and regular meetings need to be ensured.

#### 19.9 Numbers of jobs created in your municipality through LED initiatives in the past year (2015/2016)

LED has no direct projects funded, however projects that of local economic nature emanate from MIG and other Municipal outsourced services like in consultation.

#### **19.10** Comparative and competitive advantage of the Municipality:

- In terms of Agriculture, Greater Tzaneen Municipality generate the majority of the districts GDP which accounts for 43% followed by Letaba Municipality which contributes 23%. This is evident by the high employment sector in Greater Tzaneen as Agriculture by 40% followed by Letaba with 25%. Thus the Municipality has a competitive advantage in Agriculture within the district followed by Manufacturing which contributes 38%, 3% of the local Municipality to the district.
- The highest GDP contribution per sector in the Greater Tzaneen Municipality is Community services by 31, 7 % followed by Finance and Trade by 23, 8% and 10, and 2% respectively. Agriculture contributes only 7, 6% in the local Municipality with the least in Construction and Manufacturing by 1.7% and 3, 7 respectively. Community services, has therefore a competitive advantage in the local Municipality as compared to agriculture. The figures shows that manufacturing and Construction have a comparative advantage as sectors for economic growth within the Municipality.

#### 19.11 Sectors with local economic potential

The following are sectors which have an economic potential within our municipality:

- a) Agriculture
- b) Tourism, and
- c) Agro-Processing

#### **19.12** Opportunities for LED:

The 2012 LED strategy identified five sets of anchor projects to proceed with relevant initiatives that were previously identified and to incorporate new development imperatives. These five anchor projects are thus summarised as follows:

- Improved Municipal Service Delivery
- Community Development
- Nodal Development
- Unlocking Resource Potential
- Informal Sector Development Support

The five sets of anchor projects have been selected to achieve a target of 12,500 new jobs in the Municipality over the five year period, which translates to an average of 2,500 per year. This is also informed by the local natural resource potential and by the local development conditions. Agriculture, Tourism and Industrialization still remains the main source of economic development in Tzaneen Local Municipality.

#### **19.3 Social and Environmental Challenges**

Social	Environmental
Poverty	Climate change
HIV and AIDS	Pollution
Cultural Diversity	Illegal occupation of land
Political Climate	Veld fires
Xenophobia	Exploitation of Natural Resources
	Land Redistribution/Restitution

Table 36: Social and Environmental Challenges

## **19.4 Challenges and Constraints for LED**

- Lack of coordinated marketing strategy for the entire Municipal area
- Delayed restitution processes
- Lack of coordination of the value chain
- Business and trade needs to be diversified for retention and sustainability purposes
- Large concentrations of population settlement and purchasing power still present opportunities for more retail/shopping centres.
- Lack of incentives for private sector driven development
- Informal sector shows substantial growth which needs to be part of the organized/Formal business

# **20. TOURISM**

# 20.1 Legislative Framework

The following acts/legislations regulate all matters relating to Tourism in our country:

Legislation	Summary/Scope of Legislation
Tourism Act no 72 of 1993.	To make provision for the promotion of tourism to and in the
	Republic;
	Regulation and rationalization of the tourism industry;
	Measures aimed at the maintenance and enhancement of the
	standards of facilities and services hired out or made available to tourists;
	The co-ordination and rationalization, as far as practicable, of
	the activities of persons who are active in the tourism industry;
	with a view to the said matters to establish a board with legal
	personality which shall be competent and obliged to exercise,
	perform and carry out certain powers, functions and duties;
	To authorize the Minister to establish a grading and
	classification scheme in respect of accommodation
	establishments, the
	membership of which shall be voluntary;
	To make provision for the registration of tourist guides;
	To prohibit any person to act for gain as a
	tourist guide unless he has been registered as a tourist guide in
	terms of the Act; to authorize the Minister to make regulations
Tourism Second Amendment Act no 70	To amend the Tourism Act 1993, so as to insert certain
of 2000	definitions; to further provide for the training and registration
	of tourist guides;
	To make provision for a code of conduct and ethics for tourist
	guides;
Tourism BEE Charter	To provide for the empowerment and transformation of the
	tourism sector and its commitment to working collectively to
	ensure that the opportunities and benefits of the Tourism Sector
	are extended to black South Africans as well

#### **20.2** Powers and Functions

• The municipality has powers (Constitution of the Republic of South Africa Act no 106 of 1996), schedule 5, Part B) to manage local tourism within its area of jurisdiction.

# 20.3 Local Tourism sector

- As outlined in the Provincial Economic Strategy analysis, tourism has been identified as a sector having competitive advantage. This sector reflects strengths, unique characteristics and a potential for growth and development
- Whilst the municipal area has tremendous natural and heritage potential for development, the performance of the trade sector (wholesale, retail, catering and accommodation) has tended to show slow growth rates. There appears to be general consensus that tourism demand is well below what would be expected from an area with such outstanding natural potential.

# 20.4 Tourism Development Opportunities

The following opportunities have been identified in the revised tourism strategy:

Revive interest in agri-tourism and farm     visits	• Spearhead an official approach to the Department of Water Affairs and Forestry to create tourism zoning plans around each dam and to permit appropriate water-based activities on the dams.
Runnymede community garden tours	Tourism facilities at Ebenezer, Magoebaskloof and Tours Dams
Backpacker chalets in Haenertsburg	Debengeni Waterfall tourism plan
Adventure tourism camp at Tours dam	Special interest pamphlets
Training Centre for Culture, Nature and Adventure guides	Determine value of Tzaneen Museum
Tourism facilities at Tzaneen Dam	Determine state of Old Public Works building and tourism value
Expanded day-visitor facilities at Tzaneen     Nature Reserve	Maintenance and interpretation at all monuments
Haenertsburg Grasslands declared a site of Natural Importance	• Formal relationship between GTM and the Village Tourism Trust
Active involvement of tourism operators in the Tourism Development Agencies	Create 'route forums'
Acceptable tourism branding for the GTM destination	• More effective liaison with neighbouring destinations
• A Marketing Plan and a strategic marketing alliance at a regional or district level	The Introduction of Tourism Awareness programmes at local schools

The revised tourism strategy is based on the following broad opportunities:

- Agri-tourism opportunities
- Adventure and sports tourism opportunities
- Nature-based tourism opportunities
- Cultural heritage tourism opportunities
- Events and Routes opportunities
- General organizational and marketing requirements

# **21. AGRICULTURE**

#### 21.1 Status Agriculture

- Agriculture constitutes the main source of employment of the majority of our poor people in our municipality
- The area has a dual agricultural economy, with both well-developed commercial farming and more subsistencebased production in the deep rural areas.
- It has fertile land, access to labour, local farming expertise and a sub-tropical climate, which favours the primary production of various agricultural products.

• Currently a lot of fresh produce from our area is still being sent to Johannesburg only to be sold back in processed form back to large chain stores in and around Tzaneen.

# 21.2 Agricultural Programmes

The following programmes forms the basis of agricultural development in the municipality:

- Livestock improvement, processing and support
- Forestry development and processing
- Agriculture diversification

# 21.3 SWOT Analysis of Local Agriculture

STRENGTHS	WEAKNESSES
Transport is accessible	Uncoordinated agricultural production
• Plenty of retail outlets (fresh produce)	High costs of commercial transport
• There is plenty of agricultural water	• Inconsistent markets make farmers to switch to other
• Availability of farm inputs within reasonable	enterprises that may seem convenient
distance	• Poor irrigation infrastructure e.g. service roads,
Abundance of unskilled labour	fences
• Availability of farm service e.g. ploughing,	• Not sufficient CASP funding only a few benefiting
harvesting, pruning	<ul> <li>Poor/lack of technical or management skills</li> </ul>
• There is fertile land and favourable climate	• LRAD – long processes of acquiring land
• Emerging farmers are getting well institutionalized	• Expensive skilled labour (few experienced but
• Vibrant hawkers market serves as good local	expensive to keep)
distributor	• Poor access of information (farmers don't know how
	to tap into governments opportunities
	• High costs of farms service/lack of access to services
	(related to lack of finance)
	<ul> <li>Tenure – PTO only conducive for cash crops or other short term production</li> </ul>
	<ul> <li>High competition with commercial farmers (there is</li> </ul>
	a wrong perception on quality of products that
	commercial farmers' product is always good)
	<ul> <li>Agents at the fresh produce market don't represent</li> </ul>
	the emerging farmers needs
	• No access to export market (Global Gap & HACCP
	are not easy to meet)
	• Lack of fresh produce market (wholesale)
	• Lack of insurance brokers that look into black farmer
	needs (all insurance packages are not affordable)
	• Lack of skilled labour
	• Poor technical advice (no specialists) extension
	officers lack knowledge that is specific to some
	commodities
	• Finance –lack of collaterals and black listing being
	the main problems
	• Lack of capital for irrigation pipes to draw water
	from source to farms
	Poor access to water rights
	Pack house prerequisites and standards very difficult     for block formage
	for black farmers
	• Processors only buy from contracted producers if
OPPORTUNITIES	supply is too high THREATS
OLIONIUNILLES	THALAIS

<ul> <li>There's still room for processors (during, canning, etc.) as existing firm sometimes to absorb everything available</li> <li>Establishment for a fresh Produce Market</li> <li>Black empowerment agents</li> <li>Export market growing with lots of opportunities but needs government intervention</li> <li>Establishment of specialized transport service specific for emerging farmer needs</li> <li>Start Agri-BEE focused farm service companies</li> <li>PPP opportunities for retailers and wholesalers</li> <li>Export BEE company</li> </ul>	<ul> <li>Barriers to entry into export market e.g. certification (Global GAP)</li> <li>Certification need to have a national policy and governing body – Organic Product</li> <li>Crime – theft of electric cables, transformers and crop vandalization of farm houses</li> </ul>
--	---

# 21.4Formal and Informal Business

- The municipality must stimulate economic activity through business support and retention, mobilising support of organised business structures, promotion of local buying and improvement of business services, new business development and promotion, skills development, retail trade promotion and informal sector development to assist emerging businesspersons to engage meaningfully in the mainstream economy of GTM.
- The following programmes form the basis for support and development of the formal and informal business in the area:
  - Business retention and attraction, Skills development, Retail trade promotion and informal sector development and Land claims and infrastructure development and support

# 21.5 Gender mainstreaming in Local Economic Development

- Successful gender mainstreaming in local economic development processes brings about fundamental changes in power relations between women and men.
- From the very start of the LED process, when consensus is being built around an LED strategy and the first activities are being planned, special care must be taken to ensure that women and men are given equal opportunities to be directly involved in the LED strategy formulation process, and have opportunities to express their needs and opinions concerning the development of their locality.
- Desired outcomes of LED interventions on gender-sensitive enterprise development initiatives are
  - Improved productivity of women-owned or operated enterprises;
  - Greater opportunities for women to venture into high-return business fields;
  - Higher self-confidence among women entrepreneurs as they, respectively, become knowledgeable about their options and their rights as workers and entrepreneurs;
  - Greater access of women micro entrepreneurs to higher credit levels and technical support, allowing them to move to less crowded business fields

#### 21.6 Disability mainstreaming in Local Economic Development

- Local government sphere bears responsibility for facilitating and ensuring that the progressive achievements of government on disability issues are incorporated into all municipal and local economic development initiatives.
- The LED Strategy should be able to clearly articulate the participation and support of disabled persons in the local economy

# 22. EXPANDED PUBLIC WORKS PROGRAMME

#### a) Background

The expanded Public works programme (EPWP) is South African Government initiated programme aimed at creating 4.5 million work opportunities by 2014. The programme is implemented by all spheres of Government, across four (4) defined sectors, namely the infrastructure, social, Non-state and Environmental and culture sector. The National EPWP framework provides that local government develop an EPWP policy that is embedded within the integrated development plan, the policy is expected to promote EPWP principles and the restructuring of local

government activities to facilitate and create greater employment opportunities per unit of expenditure .it further provides that EPWP projects and programmes must be identified within each department ,which can be implemented using labour – intensive or community based services delivery method.

#### b) Objectives of the Expanded Public Works Programme

The expanded public works programme is about the reorientation of the line function budgets so that expenditure by government results in increased employment opportunities and training particularly for unemployed and unskilled labour. The following main objectives of the programme, inter alia, to create an enable environment to: Create employment opportunities for unemployed within local communities through the implementation plan which collectively cuts across the different sectors.

Develop SMME's to execute EPWP work by facilitating the transfer of technical managerial and financial skills through relevant SETA & DOL courses, in properly structured learnerships programmes. Out of total annual budget spent, maximise the percentage retained within local communities in form of wages, promote the procurement of goods and services from local manufacturers, suppliers and service providers.

Develop skills within communities through EPWP training by accredited training providers aimed at the developing sustainable skills and capacity within communities. Using clearly defined key performance indicators –monitor, evaluate and report all EPWP initiatives, including those implemented using provincial and National government budgets.

#### c) EPWP Phase II Targets for Greater Tzaneen Municipality

As per the Municipal Protocol agreement entered between the National Minister of Public works, the Mayor and also the annual contract signed by the Municipal Manger. The set targets for 2013/2014 financial year is 1291 work opportunities (WO) and 445 full time equivalents (FTE's).

Department	Annual target	First quarter	Second quarter	Third quarter	Fourth quarter
Electrical Engineering Services	206	52	102	154	206
Engineering Services	917	229	58	687	916
	168	42	84	126	168
Community Services					

The targets are distributed within the services delivery department and the targets read thus;

#### D) Source of funding

The Department of Public has introduced an integrated EPWP conditional grant and the 2013/2014 financial year allocation is R 1 712 000

- Municipal infrastructure grant (MIG)
- Neighbourhood development Grant (NDPG)
- Operational and capital budget
- Equitable share

# 23. GREATER TZANEEN ECONOMIC DEVELOPMENT AGENCY

#### **Status on GTEDA**

## **23.1 Introduction**

GTEDA is a municipal entity of the Greater Tzaneen Municipality (GTM). The existence of GTEDA is as a result of an initiative between GTM and the Industrial Development Corporation (IDC). A Memorandum of Understanding between GTM and GTEDA was entered into in November 2006. The GTEDA is now 100% owned by the municipality.

This is a mechanism used by municipality to assist in driving economic development and ensure job creation through investment attraction. As such, it is an organ of state and has to comply with legislature framework to ensure accountability, transparency and consultative processes, similar to requirements that apply to a municipality. Though this is a municipal entity, it has been registered as a company per Company's Act.

# 23.2 Legislative Mandate

Being a Municipal Entity of the Greater Tzaneen Municipality (GTM) established with the main aim of implementing economic development within the GTM area, the Greater Tzaneen Economic Development Agency (GTEDA) therefore derives its legislative mandate first and foremost from Chapter 10 of the *Municipal Finance Management Act*, 2006 (Act No. 53 of 2006) and its Regulations read with Chapter 8A of the *Municipal Systems Act*, 2000 (Act No 32 of 2000) and its Regulations. GTEDA also ensures compliance, to an extent applicable, to all other relevant legislation governing local government.

#### 23.3 SWOT Analysis

In reviewing the SWOT Analysis, it was found to be highly defensive, given the position GTEDA is in. The Agency is highly internalized and does not aggressively chase or cultivate opportunities they are exposed to from the outside. All the four quadrants were thoroughly assessed and realigned to guide the SWOT in the right direction. Elements that focused internally were allocated to such, so were elements focusing externally;

Strength (Internal):	Weakness (Internal):
<ul> <li>A fully fledged and active Board</li> <li>Internal policies, processes and procedures are in place</li> <li>Committed and dedicated personnel</li> <li>Prudent financial management (Unqualified audit opinion)</li> <li>Strategically positioned for potential economic growth</li> <li>Availability of archive material for exploitation</li> </ul>	<ul> <li>Insufficient human resources capacity to deliver on the core business</li> <li>Limited financial resources</li> <li>Inadequate operational office space</li> <li>Lack of asset base</li> <li>Misaligned communication mechanisms between GTEDA and GTM</li> <li>Misunderstanding of the character and role of GTEDA as an Agency</li> <li>Lack of access to key economic data about Tzaneen to inform strategic decisions</li> </ul>
Opportunity (External):	Threats (External):

•	Growing the GTEDA brand	٠	Inadequate communication with key
•	Growing our asset base		stakeholders
•	Potential strategic partnerships with developmental financing	•	Lack of adequate access to strategic data
	institutions like IDC, SEDA, NDA etc.	٠	Unstable environmental, social,
•	A huge natural and cultural resource		political and economic conditions
	base that can be exploited in Tourism,		
	Agriculture, Heritage etc.		
•	Solid Council support		
•	Potential partnerships with private		
	venture capitalists and donors		
•	Government commitment as an enabler		
	for development		
•	Mopani District municipalities provide for		
	essential links with strategic opportunities		
	to benefit GTEDA		
•	MSCOA implementation		

# 2.3.4. ISSUES/ NEEDS:

The following elements and partnerships need to be in place to support some of the rainmaking efforts:

- Engagement of the Tourism Enterprise Partnership to support and develop tourism products in the area.
- Understanding of SA Tourism involvement in the area (directly/indirectly)
- Development of a brand communication strategy and related elements for investment and promotions.
- Development of an investment incentive strategy.
- Development of a Local Economic Development (LED) strategy.
- Employment of transaction advisory services to unlock developmental funding e.g. with the DBSA, developmental funding institutions, venture capitalists etc.
- GTEDA to re-visit all archived economic material and researched data e.g. the Urban-Econ Study on Retail Centres Development.
- Employment of an internal research analyst for data interpretation and simplification.

## 2.3.4. HUMAN RESPOURCE AND REMUNERATION:

## 2.3.4.1. CURRENT CHALLENGES

- The current staffing levels result in less than adequate performance of the organisation in certain areas.
- Therefore there is a need for innovative thinking on resourcing the organisation to meet changing demands on it.
- The organisation does not have as much communication and connection as is desirable with its stakeholders or customer base.
- The structure does not provide for prospects of career growth and mobility.

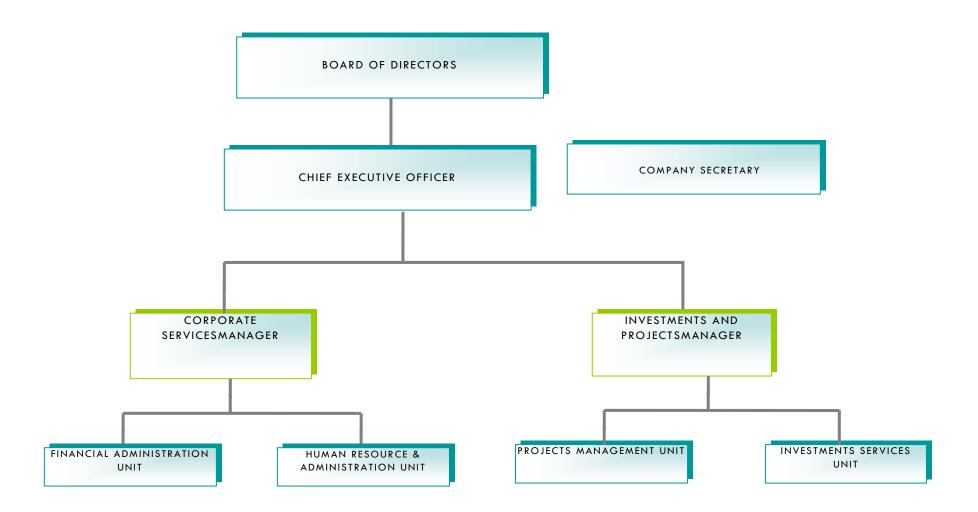
## 2.3.4.2. ORGANISATIONAL STRUCTURE:

The Organisational Structure was reviewed during the Financial Year 2016/17 to address the above challenges and to generally accord with the mandate of the organisation and its strategy.

A staff complement of Nineteen (19) was approved.

The Financial Administration and Human Resource Administration functions are performed under the guidance of the Corporate Services Manager and supported by Eight (8) Officials.

The Project Management and Investments functions are performed under the guidance of the Projects and Investments Manager, supported by Nine (9) Officials.



# 2.3.4.3. BACKLOGS

• Implementation of the reviewed Structure.

# 2.3.4.4. RISKS IDENTIFICATION AND MITIGATION MEASURES

Risk Description		Root Cause	Consequences	Mitigation Measures	
3.	Inadequate human capital/capacity	Insufficient funding and non- compliance with Basic Conditions of Employment Act (BCEA)	Failure to deliver on the set objectives	Source additional funding to implement the adoptedOrganisational structure	
4.	Inability to retain key staff members	Insufficient funds to cater for basic staff benefits i.e. pension fund and medical aid	Resignation of key staff members and low staff morale.	Develop and approve staff benefits package and source additional funding to implement the benefits	
5.	Low staff morale Psychosocial hazards	Work related stress leading to low morale	Ineffective staff leading to poor performance	Introduce Employees Health and Wellness programme	

## KPA 4: GOOD GOVERNANCE AND PUBLIC PARTICIPATION

## 24. PUBLIC PARTICIPATION

## 24.1 Legislative Framework for Traditional Leaders

The following acts/legislations regulate all matters relating to Traditional Authorities in our country:

Legislation	Summary/Scope of Legislation
National House of Traditional Leaders	To provide for the establishment of the National House of
Act no 22 of 2009	Traditional Leaders;
	To determine the powers, duties and responsibilities of the House;
	To provide for support to the House by government;
	To provide for the relationship between the House and the
	provincial houses;
	To provide for the accountability of the House
Traditional Leadership and Governance	To provide for the recognition of traditional communities;
Framework Amendment Act No. 41 of	To provide for the establishment and recognition of traditional
2003	councils;
	To provide a statutory framework for leadership positions within
	the institution for traditional leadership, the recognition of
	traditional leaders and the removal from office of traditional
	leaders;
	To provide for houses of traditional leaders;
	To provide for the functions and roles of traditional leaders;
	To provide for dispute resolution and the establishment of the
	Commission on Traditional Leadership Disputes and Claims;
	To provide for a code of conduct;
	To provide for amendments to the Remuneration of Public Office
	Bearers Act, 1998;

## 24.2 Relationship with Traditional Authorities

The Municipality has a good relationship with the Traditional Authorities. They participate in all programmes of the Municipality starting from council to the ward committee. In ward committee Traditional Authorities participate by delegating once to represent the house of Traditional Authorities.

The following are Traditional Authorities within our area of jurisdiction:

- 1. Modjadji Traditional Authority
- 2. Bahlabine Traditional Authority
- 3. Bakgakga Traditional Authority
- 4. Valoyi Traditional Authority
- 5. Nkuna Traditional Authority
- 6. Nyavana Traditional Authority
- 7. Mmamabolo Traditional Authority

Council resolved that Land, Housing and Disaster portfolio must be headed by the representative from the traditional authorities specifically a headman top ten committee.

#### 24.3 Community Development Workers

There are CDW's who assist the municipality working on the ground. Currently there are 26 CDW's with a vacancy of 9.

### 24.4 Ward Committees

- The ward committee as components of local government in deepening democracy in our communities, work closely with CDF and CDW. There are no challenges with ward committee. There are 35 Ward Committees composed of 10 members per ward including the Ward Councillor who chairs the committee. Ward 15 did not conclude its Ward committee establishment.
- The ward has been clustered into four and political head are being assigned to support with political activities.

#### 24.5 Non governmental and Community based Organisations,

The municipality involves Community Bases Organizations (CBO's), Non-Governmental Organizations and Business sector within our IDP and Budget processes. We have a database of all these stakeholders which is updated every financial year. They are invited and participate in our IDP Representative Forums.

### 24.6 Availability and Functionality of MPAC

The Municipal Public Accounts Committee was established by Council on the 29<sup>th</sup> of August 2016. The committee is guided by the Annual work plan that is approved by Council annually. The committee hold its meetings according to the approved annual plan and as and when necessary the committee hold special meeting in order to meet its mandate. The following members were appointed as members serving only in MPAC.

- 1. Cllr Derrick Giyani Mkhabela (Chairperson)
- 2. Cllr Josephine Mokgolobotho
- 3. Cllr Irene Rapatsa
- 4. Cllr Dumisani Malemela
- 5. Cllr Thomas Mushwana
- 6. Cllr MaleselaMafokwane
- 7. Cllr Edward Ngobeni
- 8. Cllr SolomonMohonone
- 9. Cllr Given Maunatlala

The Chairperson of the Committee is appointed on a full-time basis. The committee report to Council quarterly or as and when the terms of their duties dictates. Also the committee hold strategic session once yearly and the District wide session which is convened by the district once every year. The committee hold Public hearing on the oversight report during the month of March each year which must be held across the municipal clusters rotationally and quarterly engagements with the executives. The Committee is allocated its own budget of R400 000, 00. The position of MPAC Researcher has been filled.

## Challenges

- 1. Non adherence of time frames by management in responding to MPAC questions
- 2. Slow implementation of Council resolutions
- 3. Not All Reports which are supposed to be submitted to MPAC as per the approved MPAC Terms of reference are being Submitted.
- 4. Lack of understanding of the role and responsibility of MPAC by the executive.
- 5. Lack of sufficient funds to execute the oversight duties by the committee. As well as funds to effectively implement the annual work plan and to participate in the intergovernmental relations.

## 4.8 Communication challenges within the municipality

- Poor Internal communication
- Ineffective Customer Care Management System
- Poor inter-governmental relations
- Inadequate outreach programmes to marginalized sectors of our community and lack of Civic education, insufficient information provision to the community, Low public participation in municipal programmes and projects
- Negative Media coverage
- Ineffective Website Content Management and social media
- Inadequate Marketing of GTM
- Financial Resources
- Poor reach to the marginalized sectors of our community

## 25. YOUTH AND CHILDREN ANALYSIS

Youth and children (aged 0-35 years) constitute the highest population in the municipality 74% (Statics SA 2001). In terms of GTM SDF population projection, in 2008 youth comprised of 397 227 of the total population of 536 793. According to Stats SA 2011, youth (14-35 years) comprises of 40% (or 156 900) of the total population of 390 095. It also represents the most vulnerable sector of society. There is also a worrying trend of orphan headed families (280: SSA 2011). These people are at their early stage of development and have lot of needs.

## 25.1 Needs and Challenges of the Youth and Children:

Needs	Challenges
Bursaries	• Crime
• Learnerships	• Unemployment
Indoor Sports complex	High mortality rate
Job creation projects	HIV/Aids
• Regular grading of existing sports field	High School drop-outs
Youth Information centre	Tertiary education funding
Rehabilitation centre	Teenage Pregnancy
• Orphaned and Vulnerable children facility	Alcohol & substance abuse
(Drop-In-Centres)	
Community libraries	Child abuse
Swimming pools	child-headed households
Recreational parks	• Bullying at schools.
• Victim empowerment programmes and centres	
Juvenile delinquents centres	
• Girl- child support programme.	• Lack of career guidance from grade 9.
• Orphanage grants.	

#### 25.3 The needs and challenges of disabled persons

Needs	Challenges
Automated wheel chairs.	1. Accessibility public infrastructure & transport
Manual wheel chairs.	2. Inaccessible municipal buildings
• Disability friendly RDP houses (e.g. with toilets inside).	3. Access to social grants.
Disability sports & sports facilities.	• Accessibility & Availability of Assistive devices.
• Water.	Abuse & Neglect
• Learnership for blind people.	Inequity
Disability Awareness Campaigns	
• Braille & sign language interpretation in public	Stigmatization
events.	• Shortage of special schools for particular special needs
Assistive devices	
• Job opportunities in a conducive environment for disabled people	
Conducive primary health care centres	

## 26. WOMEN AND THE AGED ANALYSIS

Women constitute 53% according to SSA 2011 (54% SSA 2001) of the total population in GTM. There are 52 052 female headed families. The sizable number of elder people is women as their lifespan is longer than that of males. Women are directly affected by patriarchy. They suffer because of their gender, their skin colour as well as their social standing.

The recent introduction of the Women Ministry and policies criminalizing abuse of older persons is assisting a great deal in South Africa.

The municipality has established and launched the Men's Forum and the Gender Forum. The older person's forum is also supported in their programmes. There is apparently 634 families headed by older persons above 90 years (SSA 2011) NGO's & CBO's in the database which focuses on gender and older person's sector stands at 26.

Needs	Challenges
Community poverty alleviation projects	Neglect & Abuse
Jobs	Vulnerability to Chronic disease
Women sports development	Inequality & patriarchy
Family support programmes	Sexism
Old age facilities	Lack of capacity building initiatives
Community poverty alleviation projects	Safety & Protection
Jobs	• Illiteracy
Women empowerment programme.	•

26.1 Needs and challenges of women and the aged

## 26.2 Gender Equity

Greater Tzaneen Municipality has an established Gender unit whose responsibility is to coordinate and advice Council on gender related matters. Generally we are doing well in redressing the issues of gender equity in the municipality. However, the municipality is still to develop a Gender Equity Plan that will ensure that we are able to monitor and measure our work towards redressing the gender imbalances in the workplace. There is a draft gender policy which is in place and awaiting council adoption

### 26.3 Gender equality promoted for access to economic opportunities

The Greater Tzaneen Municipality in response to MDG 3 is participating in various economic opportunities, which seek to emancipate women. The municipality promotes the gender equity through various economic opportunities for women by putting recourses into poor women's hands while promoting gender equality in the households. This is also attained through partnership with civil societies and sector departments.

### 26.4 HIV/ Aids mainstreaming

All focus groups are either affected or infected by the pandemic of HIV/AIDS. The youth, children, disabled and women are more vulnerable to HIV/AIDS. Many families are headed by children orphaned due to HIV/AIDS. The elderly are bound to fend for the orphans left by their parents due to HIV/AIDS. High rapes targeting women and disabled women is a serious concern.

To assist in curbing perpetuation of the situation requires much effort from society, government and private sector. Public health education targeting these vulnerable groups must be continued. The security justice cluster must be able to prosecute and correct perpetrators of crime. The social security programmes must be systematic and must be channelled to alleviate the situation. Economic programmes must be targeted to these focus groups. Encourage the community to avoid Stigma and Discrimination to the people living with HIV.

## **27. DISABILITY**

- This sector of the society is even more vulnerable. The challenge is that this problem is genetic which means a disabled person may bear offspring who are also disabled. This limits the chances of the families in terms of socio-economic growth. Given the disability prevalence of 5% of the total population of 390 092 in GTM, the intervention in terms of mainstreaming becomes more than important.
- Currently there is Yingisani and Letaba special schools situated next to Letaba hospital and Shilubane hospital user group who caters for the disability.
- The municipality has launched the Local Disability Council to advocate & lobby issues of disability. This population has been neglected in the planning processes in the past. The Council assist in raising issues in all forums within the municipality.

#### 27.1 Status on Disability

In terms of the StatsSA Community Survey, 2007, (Table 10, Disability Prevalence) there are 349 085 people in Greater Tzaneen Municipality. Out of this population 14 879 people are living with disabilities. This means there is 4.26% of people living with disabilities.

There are various types of disabilities and the summary below gives indication per type.

Disability type	Population of Persons living with disabilities
Sight	3128
Hearing	1349
Communication	781
Physical	5304
Intellectual	1447
Emotional	2254
Multiple	616
TOTAL	14 879

### 27.2 Disability challenges

- Inaccessibility to public infrastructure & transport
- Inaccessible municipal buildings
- Access to social grants.
- Accessibility & Availability of Assistive devices.
- Abuse & Neglect by families, relatives and strangers
- Inequity in the society
- Lower or inacess to general education facilities
- Stigmatisation & segregation by people
- Inaccessible labour markets
- Access to sign language interpreters at public facilities
- Non existence of Braille laboratory and materials
- Poor education on prevention of HIV, TB, and STIs.
- Discrimination on information giving about sexual activities.
- Less opportunities for the economic empowerment

### 28. INTERNAL AUDIT

### 28.1 Legislative Framework for Audit

The following acts/legislations regulate all matters relating to Audit in our country:

Legislation	Summary/Scope of Legislation	
Public Audit no 25 of 2004	To give effect to the provisions of the Constitution establishing	
	and assigning functions to an Auditor-General;	
	To provide for the auditing of institutions in the public sector	
	To provide for accountability arrangements of the Auditor-	
	General;	
Local Government : Municipal Finance	Section 165 provides for the establishment of an Internal Audit	
Management Act no 56 of 2003	unit and its functions	

### **28.2 Main functions**

- The main responsibility of the division is to give assurance to management in relation to the effectiveness of internal controls as well as compliance to legislation requirements.
- Annually we source information from the risk register to develop our annual plan and quarterly we submit our reports to the Audit Committee which must report to Council as it is required in terms of section 166 of the Municipal Finance Management Act.

#### **28.3 Internal Audit Challenges**

- Staff shortage the jurisdiction of the municipality has increased as well as its personnel, the activities of the municipality have also increased and with the present staff it is impossible to cover all the municipal high risk areas.
- Office space is a challenge to our division.
- Lack of cooperation by management

## **28.4 Intervention needed**

- Provision of additional offices
- Additional staff
- Intervention by the Audit Committee and the Accounting Officer

### 28.5 Internal Audit Projects completed

- Occupational Health and Safety
- Environmental Health
- Legal Management
- Contract Management
- Unauthorized, Irregular, Fruitless and Wasteful Expenditure
- Fleet Management
- Overtime Management
- Human Resources Management
- Supply Chain Management
- Expenditure Management
- Safety, Security and Access Control
- Disaster Management
- Land Management
- Revenue Management

## 28.6 Corruption

• No tangible evidence of corruption.

## 29 RISK MANAGEMENT

### 29.1 Status on Risk Management

In terms of Section 62 of MFMA, Accounting Officer must maintain an effective, efficient and transparent systems of financial, risk management and internal control. The municipality is continuously conducting risk assessments in terms of Public Sector Risk Management Framework ensuring that all objectives as set out in the IDP are achieved. Risk Management Unit has been established within the office of the Municipal Manager. Risk management strategy, policies and plans are in place and implemented. The risk management committee has been established, chaired by independent person, to monitor the implementation of risk mitigation strategies employed by the municipal departments on a quarterly basis. Risk Management and Anti-Corruption Committees has been established, chaired by independent person, to monitor and investigate fraud and corruption cases of the municipality. Both Risk and Anti-corruption committees meet once a quarter.

## 29.2 GTM Strategic risks identified

- Increasing/abnormal power outages
- Failure to recover Systems data
- Abuse of overtime/Excessive overtime worked
- Unauthorised, Irregular, Fruitless and Wasteful Expenditure (UIF)
- Non-alignment of IDP, Budget & SDBIP
- Inadequate maintenance of infrastructure
- Non-compliance with MISS (minimum information security standards) and prescripts in term of security, that is, improper handling, storage and/or transmission of information
- Poor contract management

#### 29.3 Risk Management Challenges

- The unit is not capacitated
- Non-implementation of Internal controls
- No tools of trade
- Lack of office space
- Insufficient budget

### **29.4 Anti-Corruption**

## 1. INTRODUCTION

This Anti – Corruption Strategy and Whistle Blowing Policies are instituted for the Greater Tzaneen Municipality in order to give effect to the expressed commitment of Council to address issues of fraud and corruption in an integrated manner and to promote good governance and accountability.

### 16 Anti-Corruption Strategy

The strategy is intended to set down the stance for GTM to fraud and corruption and to reinforce existing systems of controls, policies and procedures aimed at deterring, preventing, detecting and reducing the impact of fraud and corruption.

The anti-corruption strategy of GTM express zero tolerance to fraud and corruption. Fraud and corruption will be investigated and followed up by the application of all remedies available within the full extent of law and implementation of appropriate prevention and detection controls.

### 15.1. Responsibility in terms of anti-corruption strategy

The Accounting Officer is responsible for developing and implementing the strategy. It is the responsibility of all employees and Councillors of the Municipality to report all incidents of fraud or corruption, or any other dishonest activities of a similar nature. Any fraudulent or corrupt behaviour must be reported immediately. All reports received will be acted upon, will be treated with the requisite confidentiality and will not be disclosed or discussed with parties other than those charged with investigation into such reports. All Directors and managers are responsible for the detection, prevention and investigation of fraud and corruption or any dishonest activities of a similar nature, within their areas of responsibility.

### a. Investigation

In the case where there are fraudulent and corrupt activities; investigations must be initiated. Anonymous reports may warrant a preliminary investigations before any decision to implement an independent investigation is taken. Investigations will be undertaken by appropriate experienced officials. All investigations performed and evidence obtained will be in accordance with acceptable practices and legal requirements. Any investigations initiated must be concluded by issuing a report by the person appointed to conduct such investigations. Reports will be disseminated to Accounting Officer so as to have access in order to implement whatever action deemed appropriate as a result of investigation.

### b. Whistle Blowing

In order to comply with Protected Disclosure (PDA) Act No 26 of 2000 GTM has developed a *Whistle Blowing* Policy in 2015 in order to encourage and enable the employees to raise their concerns to the municipality rather than blowing the whistle through inappropriate channels. The policy guides and advise the employees on how to take the matter further if they are dissatisfied and also reassure employees that they will be protected from victimisation for blowing the whistle in good faith.

#### i. Who can raise a concern?

- a) Any person who has a reasonable belief that there is corruption or misconduct relating to any of the protected matters may raise a concern;
  - (i) Concerns must be raised in good faith without malice and not for personal gain and the reporter must reasonably believe that the information disclosed, and any allegations contained in it, deserves to be investigated.
  - (ii) The issues raised may relate to a manager, another staff member, a group of staff, individual's own section or a different section/division of the municipality or its agency. The perpetrator could be an outsider, an employee, a manager, a customer or an ex-employee of the municipality. An employee may even be aware of the system or a procedure in use, which may cause transgression of legal obligations. For minor issues (e.g. personal use of stationery, tissue paper etc.) employees should report to the immediate manager or supervisor.
- b) Councillors;
- c) Members of the public.

#### How do you make a disclosure in case of any fraudulent activity?

If an employee decides to "blow the whistle" on criminal conduct or malpractice in the workplace, he or she may disclose that information to:

Premier Office Hotline: 0800864729

CoGHSTA Hotline: 0800687432

National anti-corruption/Presidential Hotline: 17737

Fax no: 0865469085

Greater Tzaneen Municipality Offices, 1st Floor, Office no 109A

Written disclosures may be submitted to P.O. Box 24, Tzaneen, 0850

Personal Disclosures by employees to their supervisors or managers

# **KPA 5: FINANCIAL VIABILITY**

# **17 FINANCE STATUS**

## **30.1. Legislative Framework**

The following acts/legislations regulate all matters relating to Finances in our country:

Legislation	Summary/Scope of Legislation
Local Government: Municipal Finance Management Act no 56 of 2003	To secure sound and sustainable management of the financial affairs of municipalities and other institutions in the local sphere of government; to establish treasury norms and standards for the local sphere of government;
Local Government: Municipal Property Rates Act no 6 of 2004	To regulate the power of a municipality to impose rates on property; To exclude certain properties from rating in the national interest; To make provision for municipalities to implement a transparent and fair system of exemptions, reductions and rebates through their rating policies
	To make provision for fair and equitable valuation methods of properties;
	To make provision for an objections and appeals process;
	To amend the Local Government: Municipal Systems Act, 2000, soas to make further provision for the serving of documents by municipalities
Division of Revenue Act	To provide for the equitable division of revenue raised nationally among the national, provincial and local spheres of government for each financial year and the responsibilities of all three spheres pursuant to such division
Treasury Regulations	To regulate the management of finances and other related matters

## **30.2** Overview of Budget funding

## **30.2.1 Fiscal Overview**

- To comply with relevant legislation, the MTREF is drafted annually.
- Greater Tzaneen Municipality continues to display a relative sound financial profile which is mainly attributes to:
  - Balanced budget based on realistically anticipated revenue.
  - Expenditure kept within the limits of the approved budget.
- Cash flow problems are experienced from time to time due to the seasonal electricity tariff of ESKOM.
- Non-payment of accounts by parastatals such as Mopani District Municipality;
- Overspending on Legal fees.

- Overspending on some Capital projects.
- Projects brought forward
- Projects implemented a year prior to its implementation date.
- The implementation of the MFMA required a reform in financial planning within Municipality's. The focus
  has therefore shifted from the Municipal Manager and Chief Financial Officer to all senior managers who are
  responsible for managing the respective votes or departments of the Municipality, and to whom powers and
  duties for this purpose have been delegated. Top Management must also assist the Accounting Officer in
  managing and co-ordinating the financial administration of the Municipality.
- During the performance management process Greater Tzaneen Municipality identified the following objectives to comply with the requirements of the Constitution:
  - Apply innovative systems to retain existing customers;
  - Promote community based problem solving;
  - Improve service delivery in a sustainable manner;
  - Enhance economic development through funding and partnerships;
  - Optimally leverage capital investment and utilization; and
  - Increase financial viability
- The 5 year financial plan therefore focuses on the improvement of service delivery and the addressing of the physical infrastructure backlog's facing Greater Tzaneen Municipality.

### **30.3** Evidence of billing system

Greater Tzaneen Municipality does monthly charges for rates, electricity, water, sewer, refuse and other charges based on approved tariffs and actual usage to owner and consumer accounts through the Promis debtors and financial system. We distribute monthly more or less 22 000 account statements. Stand data, meter data, valuation of property, and property zoning are some of the information available on the debtors system.

- Promise billing system supported by Fujitsu is used
- Billing is done monthly using the actual consumption readings for water and electricity to determine the charges as per approved rates
- Property rates are charged monthly based on the value of the property.

#### **30.4 Revenue Management and credit control**

- Credit control and debt collection policy apply
- Service provider (Physon Business Systems) assists with credit control

## **30.5 Indication of National and Provincial allocations**

The grant allocations as published in the 2016/2017Division of Revenue Bill are summarized as follows:

Allocation	<u>2018/2019</u>	2019/2020	2020/2021
Equitable Share	R336 443 000	R353 706 000	not yet available
Municipal Infrastructure Grant	R101 580 000	R107 529 000	not yet available
Financial Man Grant	R 2 145 000	R 2 145 000	not yet available

INEP (Electricity) R 15 000 000 R 20 000 000 not yet available

### Take note of the following indirect Grants which have been allocated to Greater Tzaneen Municipality.

<u>GRANT</u>	<u>2018/2019</u>	2019/2020	2020/2021
INEP	R 53 020 000	R 56 095 000	Not yet available

These are indirect Grants which mean that the money will not be transferred to Council, but projects to the Value of the mentioned amounts will be executed in our area of jurisdiction.

### **30.6 Auditor – Generals findings**

Greater Tzaneen Municipality received an Unqualified Audit opinion for the 2015/2016 financial year. The challenge to the current Council is that the status of the audit opinion must be kept in the next five years. The change in top Management, Municipal Manager and all Directors however may impact negatively on this achievement.

### **30.7 Expenditure Management**

The application of sound Financial Management principles for the municipality's financial plan is essential to ensure that the municipality remains financially viable and that services are provided sustainably, economically and equitably to all communities with emphasis on long term sustainability.

Expenditure management is one of the management tools used to ensure long-term sustainability, apart from the normal day to day expenditure activities which include.

- Compliance with supply chain management policy and principles
- Compliance with requirements of the following policies
  - Budget implementation and management policy
  - Cash management policy
  - Virement policy
  - Borrowing policy
  - Funding and reserve policy
  - Policy dealing with infrastructure, Investment and capital projects

Cost containment measures as approved on 23 October 2013 by cabinet and reviewed on an annual basis have been discussed and following focus areas receive special attention

- Consultancy fees
- No credit cards
- Travel and related cost
- Advertising
- Catering and events cost
- Cost for accommodations

### **30.8 Rates Policy**

- Approved rates policy apply
- Municipal Property Rate Act apply
- The above policies are reviewed annually with the Budget.

### **30.9 Greater Tzaneen Indigent Support Policy**

## 1. PURPOSE

The purpose of this policy is to establish a registration mechanism and to ensure that registered indigent households have access to basic municipal services and that provision is made for financial and service delivery assistance to them.

## 2. PRINCIPLES

- 3.1 Indigent debtors must have access to basic services in terms of the South African Constitution; those services delivered by this municipality which are regarded as being basic to the indigent are included in this policy.
- 3.2 The criteria for the identification of indigent households must be clear and transparent
- 3.3 Indigent debtors are mostly not able to fully meet their obligations for services consumed and property taxes on their monthly accounts; hence this policy must provide guidelines on affordability of tariffs for property tax and municipal services for indigent debtors.
- 3.4 The historic arrears of newly registered indigents must be dealt with according to guidelines set in this policy.
- 3.5 Consumption of metered services by indigent debtors must be maintained at lowered levels to increase affordability of charges on their municipal accounts; hence this policy must give guidance on technical aspects for the delivery of such services.
- 3.6 The municipality shall maintain a register of all indigent households residing within its area of jurisdiction.
- 3.7 The municipality shall within its financial and administrative capability render basic services to the indigent households.
- 3.8 The following values in this policy will be included into the compilation and approval by the council of its annual budget:
  - The gross household income threshold to qualify for indigent support
  - Tariffs and rebates applicable to indigents
  - The monthly quotas of free basic metered services to be provided to the indigent in Kiloliter and kilowatt-hours.
  - The property rates exemption level.
  - The free basic services on refuse removal and sanitation.

### Indigent

Indigent means those residents with South African citizenship each representing one residential unit/family who are extremely poor, whose households are unemployed, who are state pensioners or disabled and receiving a state grant, who are single parents in receipt of a child grant and who are, due to a number of economic or social factors, unable to pay for municipal services. Only residential debtors who permanently live within the municipal area of jurisdiction can be registered as being indigent.

## 3. REGISTRATION CRITERIA

Residential households registered as indigent if the applicant for registration meets all of the following criteria:

- 3.1 The property must be a residential property ; and the applicant , or combination of applicants must be
  - (a) The registered owner of the residential property ; or
  - (b) An occupier of a child- headed household where the residential property is registered in the name of the deceased parent or deceased parents; or
  - (c) A purchaser of a residential property from any of the spheres of government on a delayed transfer basis; or
  - (d) the party to whom the residential property is awarded in the event of a divorce; or
  - (e) Where a deceased estate has not been wound up;
    - (i) in the case of a deceased estate, in whose name the residential property is registered, any heir to whom the registered property has been bequeathed; or
    - (ii) a surviving spouse , where the surviving spouse was married in community of property to the deceased, and where the residential property is registered in both spouse's names, and the surviving spouse is the sole heir; or
    - (iii) a surviving spouse , who was married in community of property to the deceased, together with any other heirs , if any, where the residential property is registered in the name of that deceased ; or
    - (iv) in the case where a portion of a residential property is registered in the name of the deceased estate, the surviving registered owners together with the heirs to the deceased estate, or
  - (f) in the event of the residential property being registered in the name of a trust,

(aa) the beneficiaries , for the meantime, of a testamentary trust established in terms of the Administration of Estates Act , 66 of 1965; or

(bb) the trustees together with any beneficiaries, for the meantime , of a trust established in the terms of the Trust Property Control Act , 57 of 1988; or

- (g) a usufructuary(somebody who is entitled by usufruct to the use of somebody else's property)
- (h) or habitation where such usufruct(the legal right to use and enjoy the advantages or profits of another person's property) or habitatio; or
- (i) where there is more than one person residing at the residential property who meet any of the criteria set out in this sub-item then they must jointly make application in terms of this item;
- 3.2 Thetotal gross monthly income of all the members of the applicant's household does not exceed the sum of two old age state grants, unless the approved annual budget of the Council specifically states a different amount, then that amount.
- 3.3 the applicant as well as any other member of the household may not be the registered owner of more than one immovable property nationally and internationally; and

- 3.4 Be a full time occupant of the residential property or where the registered owner is unable to occupy the property due to no fault of such registered owner, the spouse or minor children may satisfy the occupancy requirement; and
- 3.5 The applicant must be a South African citizen and must be the occupier, owner or tenant as defined in this policy and must be resident on the property referred to on the application form. Applicants residing in formal areas with municipal accounts, must present the municipal account as proof of residence
- 3.6 In cases of child headed households, the applicant for registration may either be a guardian adult older than eighteen (18) years not residing on the property or an orphaned minor residing on the property. The person applying on behalf of a child headed household must certify that only orphaned children reside at that property.

### 8. SOCIAL PACKAGE

### 8.1 **Property Tax**

The municipality may rebate 100% for registered indigents for as long as they remain registered.

## 8.2 Free basic services

Indigent households will receive a pre determined quantity of electricity, water, sewerage and refuse removal free of charge on a monthly basis. The free monthly quantities will be determined and stated in the approved annual budget of the council.

## 8.3 Arrears of indigent household – new applications

Pending the outcome of the application for indigent status, credit control and debt collection actions to recover the total outstanding amount will be suspended as at date of receipt of application. All future new monthly levies after this suspension must be paid every month to ensure that the arrear debt does not increase on such an account, the usage must also be monitored closely. After the evaluation and assessment of applications have been completed the total outstanding amount will then be written off as a once off for all **new** successful applicants.

### 8.4 **Benefit to child headed households**

As almost every child headed household has a zero base income, they will be referred to social workers to be linked to social, economic and educational initiatives.

### 8.5 Rental arrears of Indigent Households

The rental arrears of new successful indigent applicant which is a residential tenant with a legal lease agreement with the municipality will also be written off. The monthly rent levy will then be reviewed to the lowest of either 25% of the family income or the full cost recovery rental of that specific housing scheme

### 30.10 Banking and investment Policy

Adequate provision has been made by way of external investments to ensure that cash is available on the maturity date of external sinking fund loans. Short-term Investment income on the other hand is utilized to fund the operational budget.

### **30.11 Supply Chain Management**

### **30.12.1 Legislative framework**

The supply chain management unit is a regulated and supporting division that ensure that all procurements in their variety are within the same regulations/legislations that govern it. Amongst other many legislations that are available to Supply Chain Management Unit below are some:

- The constitution of RSA
- The Public Finance Management Act
- Municipal Finance Management Act
- Broad-Based Black Economic Empowerment Act
- Preferential Procurement Policy Framework Act
- Procurement Regulations
- And others

#### **30.10.2 Supply Chain policies**

The Supply Chain Management Unit is further regulated by the Supply chain management policy that is derived from the Treasury SCM policy model and customized to the needs of Greater Tzaneen Municipality. This policy after being customized it is tabled at Council to be approved and be implemented as a working tool for the Unit. There are Treasury practice notes and circulars that strengthen the implementation of the supply chain policy.

## **30.10.3 Supply Chain Committees**

The approved policy by Council determines the committees and their quorums. According to our policy there are three bid committee structures that are legitimate. And those committees are:

- The Bid Specification Committee
- The Bid Evaluation Committee
- The Bid Adjudication Committee

It should further be noted that all these committee are well functioning as it is required by the law.

### **30.11 Tariffs and Charges book**

Council is permitted to levy rates, fees and charges in accordance with the Local Government Municipal Property Rates Act, the Local Government: Municipal Systems Act, Act 32 of 2000, Section 75A and the Municipal Finance Management Act, no. 56 of 2003, 17 (a)(ii).

### **30.12 Inventory**

- 1. Purchase of inventory done according to Supply Chain management policy and procedures.
- 2. Issue of inventory only on receipt of issue document signed by the manager
- 3. Supplier and early settlement discount negotiated to secure lower prices.
- 4. Spot checks or inventory done on a daily basis
- 5. Verification of inventory done on a daily basis

- 6. To improve the inventory turnaround time
- 7. Identification of absolute inventory to be sold on the annual auction.

### **30.13** Assets management

The service provider who is willing to spend enough time at GTM particularly during the year end was appointed to ensure that the asset register is GRAP compliant. This was done to the extent that the AG did not report any qualification on assets during the 2014/ 2015 and 2015/2016 financial years.

The improvements done on an annual basis includes:

- The impairment was done by firstly addressing the prior year issues
- Depreciation well calculated
- Assets take on date corrected
- Fair value cost on properties adjusted in line with recent valuation roll
- Adjusting the transfers in and out on properties
- Classification of properties accordingly
- The general ledger balanced to the asset register

The results of assets verification are reported to council with suggestions such as recommendations for disposal of assets and further investigations on the missing assets.

All the required assets notes are disclosed on the Annual Financial Statements and the asset register is balancing with the general ledger

## **30.14 Financial Challenges**

The challenges facing Greater Tzaneen Municipality are, inter alia, the following:

- Debt collection and Credit control
- The levying of property rates with emphasis on sub-divisions and consolidations
- Recovering of all Greater Tzaneen Municipality income with emphasis on land sales
- Manage procurement of GTM
- Management of Expenditure

## KPA 6: MUNICIPAL TRANSFORMATION AND ORGANISATIONAL DEVELOPMENT

## **29. Introduction**

• The aim of the institutional analysis is to ensure that municipal development strategies take existing institutional capacities into consideration and that institutional weaknesses are addressed.

## **31.1 Legislative and Policy Framework**

- The MEC for Local Government in the Limpopo Province has by notice in the Provincial Gazette established the Greater Tzaneen Municipality. (Provincial Gazette No 28 of 1 October 2000). This area consists of the former Tzaneen Transitional Local Council, Letsitele / Gravelotte and Haenertsburg Rural Local Councils and a vast area under control of the former Northern District Council. Staff, equipment, assets and liabilities of the latter administrative units were transferred to the newly established Municipality. A new institutional framework was created and arrangements made accordingly based on the obligation of co-operative governance in terms of the Local Government Municipal Systems Act, 2000.
- Cognizance is continuously taken of the array of statutes that have an impact on human resources, administration, financial and related issues as well as various collective agreements, policies and practices.
- Council committed itself to providing the following free basic services to indigent people:
  - Water;
  - Sanitation;
  - Electricity; and
  - Waste Removal

## **31.2** Type of Municipality

The Greater Tzaneen Municipality is a Category B Municipality which operates on the Executive Committee System contemplated in section 2 (a) of the Northern Province: Determination of Types of Municipality Act, 2000 (Act no 4 of 2000).

## **31.3 Powers and Function**

The Greater Tzaneen Municipality has the following powers and functions assigned to it in terms of section 84 (2) of the Local Government Municipal Structures Act, 1998 (Act No 117 of 1998):

POWERS AND FUNCTIONS					
a)	The provision and maintenance of child care	p)	Control of public nuisances.		
	facilities.	q)	Control of undertakings that sell liquor		
b)	Development of local tourism.		to the public.		
c)	Municipal planning.	r)	Ensure the provision of facilities for		
d)	Municipal public transport.		the accommodation, care and burial of		
e)	Municipal public works relating to the		animals.		
	municipality's functions.	s)	Fencing and fences.		
f)	Administer trading regulations.	t)	Licensing of dogs.		
g)	Administer billboards and display of	u)	Licensing and control of undertakings		
	advertisements in public areas.		that sell food to the public.		
h)	Administer cemeteries, funeral parlours and	v)	Administer and maintenance of local		
	crematoria.		amenities.		
i)	Cleansing	w)	Development and maintenance of		
j)	Administer pounds		local sport facilities.		
k)	Development and maintenance of public	x)	Develop and administer markets.		
	places	y)	Development and maintenance of		
1)	Refuse removal, refuse dumps disposal.		municipal parks and recreation.		
m)	Administer street trading	z)	Regulate noise pollution		
		aa)	Receipt and allocation of grants made		
			to the municipality.		

n)	The imposition and collection of taxes and surcharges on fees as related to the municipality's functions.	bb)
o)	Imposition and collection of other taxes, levies and duties as related to municipality's	
	functions	

Table?: Powers and Functions

A municipality as provided for in section 11 of the Local Government Municipal Systems Act, 2000, exercises its legislative or executive authority by:

- Developing and adopting policies, plans strategies and programmes, including setting targets for delivery.
- Promoting and undertaking development.
- Establishing and maintaining an administration.
- Administering and regulating its internal affairs and the Local Government affairs of the community.
- Implementing applicable national and provincial legislation and its by-laws.
- Providing municipal services to the community, or appointing appropriate service providers in accordance with the criteria and processes set out in section 78 of the Systems Act.
- Monitoring and, where appropriate, regulating municipal services where those services are provided by service providers other than the municipality.
- Preparing, approving and implementing its budgets.
- Imposing and recovering rates, taxes, levies, duties, services fees and surcharges on fees, including setting and implementing tariffs, rates and taxes and debt collection policies.
- Monitoring the impact and effectiveness of any services, policies, programmes or plans.
- Establishing and implementing performance management systems.
- Promoting a safe and healthy environment.
- Passing by-laws and taking decisions on any of the above-mentioned matters.
- Doing anything else within its legislative and executive competence.

## **31.4 Approved organisational structure**

Comprehensive Organisational Design investigation was conducted by Corporate Services in 2017 to ensure an Organisational Structure that is aligned to the powers and functions to be executed by the Greater Tzaneen Municipality.

The overall approval of the Council Organisational Structure was approved by Council on 12 May 2017, Council Resolution A43 (E/C 2017 05 09; C 2017 05 12).

The review of the current approved organizational structure was greatly influenced by the need to:

- Comply with Municipal Systems Act, 32 of 2000;
- Best satisfy the Integrated Development Plan;
- Reduce organizational structure by abolishing vacant and non-critical positions;
- Align and integrate all functions to ensure optimal service delivery, equity, efficiency and accountability; and
- Align and integrate service delivery imperatives with appropriate human resource capacity accordingly.

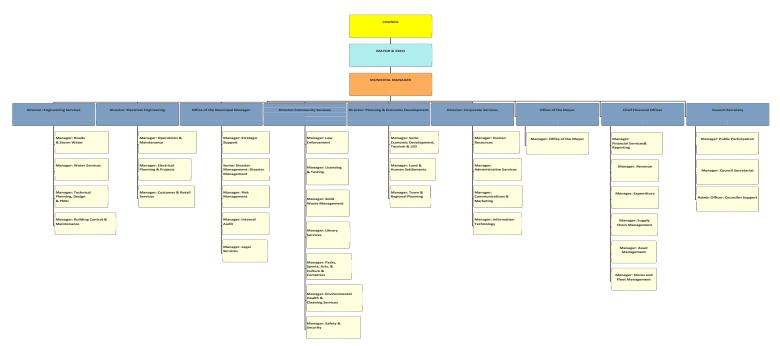
#### 31.5 Organogram alignment to the Powers and Function

A department for the Office of the Speaker is now in place to maintain and enhance sound governance. It would strengthen the role of the legislative arm of council in its oversight responsibilities. It provides space for free and frank debates in council. It strengthens the oversight of the section 79 portfolio and standing committees of council as per New Governance Model Framework (Separation of Powers).

Department of Electrical Engineering proposed renaming of divisions and retained three divisions; Operations & Maintenance, Engineering Planning & Projects and Customer & Retail Services. The proposed renaming of divisions was to streamline the department and avoid duplication of functions. Operations & Maintenance will be focusing on core electricity services, Engineering Planning & Projects will focus on all engineering, designs and projects related to the distribution of network; and Customer & Retail Services will focus on non-core electricity services.

The Municipality is currently in the process of evaluating all jobs on TASK Job Evaluation system to align grading levels with the functions of the Municipality.

#### GREATER TZANEEN MUNICIPALITY: TOP ORGANISATIONAL STRUCTURE 2018/19



### **31.6 Employment Equity**

The revised Employment Equity Plan (2014 - 2018) for Greater Tzaneen Municipality awaits approval by Council. The Plan was implemented with effect from the  $01^{st}$  April 2015 and, inter alia, deals with identified employment barriers as well as targets to achieve demographic representation.

During June 2006, the Employment Equity Plan and targets was revised and new targets were set for demographic, gender as well as disability representation for the period 2006 to 2011. The EE Plan has already been circulated for consultation, presented to Management. The outstanding phase is the presentation of this Plan to the Councillors for their consideration and approval for the period 2014 - 2018.

An Employment Equity Consultative Forum (EECF) was established and trained with the purpose of consulting on employment barriers and making recommendations on solutions to Council and to oversee the execution of the project. This Forum was reconstituted several times since inception due to the lapse of office of the democratic elected occupational level representatives for the designated and non designated groups. Newly appointed members of this forum have been trained based on their roles and responsibilities to the EECF by the Provincial Department of Labour

	Male		Female		Totals	
	Race	Total	Race	Total	Total	%
Demographics	African	380	African	225	605	92.3
Demographics	Coloured	0	Coloured	1	1	0.2
	Indian	1	Indian	2	3	0.5
	White	21	White	25	46	7.0
Gender		404	249		658	100
Disability		14 (2	2.1%)			

As on 15 March 2017, the Employment Equity representation was as follows:

Table : Employment Equity representation

#### **31.7 Employment Equity Representation**

- Attraction and appointment of designated groups has to be prioritized during the recruitment stage for equal representation in all occupational levels or categories.
- Employment Equity targets (2%) for disability as set by Cabinet was achieved by the council. The current status is 2.1% which constitute of 14 disabled employees.
- The Council is working on achieving the set target by cabinet of 50% for women on Senior Management Services.
- The Council current workforce comprises of 141 youthful officials which constitute 21% of the overall workforce.
- The Employment Equity Consultative Forum developed its own constitution for effective implementation of Employment Equity matters within the Council.

### **31.8 Employment equity challenges**

- Accessibility of offices for disabled personnel or citizens should be addressed
- Lack of management support with regard to addressing the barriers raised by the Employment Equity Consultative Forum on EE matters.
- Lack of allocated funds or budget for Employment Equity Programmes. For example, Casual day and International disability day celebration.

• Compliance to the Act has to be strengthened in order to avoid fines sanctioned by the Department of Labour.

## **31.9 Skills needs of the Municipality**

The skills audit project is currently being captured with the assistance of COGHSTA Limpopo. The results will not change until the final report is summited with skills gaps and personal development plan to assist with skill development.

### 31.10 Skills needs within Municipality

The Report on the Skills Audit for Greater Tzaneen Municipality shows the following:

- 18% of the staff has no schooling (illiterate).
- 46% has below Gr 9 school level.
- 52% of all employees hold a NQF 4 (Gr 12 or equivalent) or higher qualifications.

The training needs ranges from the most basic training, such as:

- Functional literacy;
- Basic maintenance skills;
- Specialized functional training;
- Post graduate level training; and
- Details of the training needs for each individual are covered in the Annual Training Plan.

The following 15 high priority training needs as per the skills audit results were identified:

- Advanced computer MS Word, Power Point, Excel
- Interpersonal Skills
- Electrical
- In-service staff supervision
- Promis
- Management Skills
- Supervisory Management Skills
- Project Management
- Communication Skills
- Artisan
- Water Quality Management Supervisory and Management
- Garden maintenance
- Welding
- Trade Test
- Driver

### **31.11** Comprehensive Skills Audit

No Skills Audit conducted since 2011 to date ,the tender to appoint a Service Provider was advertised and closed, the budgeted amount for Skills Audit was R200 000.00, however all the bidders quoted above threshold. The deadline to have concluded the Skills Audit Project was 31 December 2013. A deviation to deviate the normal Supply Chain Procurement Processes was disapproved.

## 31.12 Institutional Capacity (Vacancy rate)

DEPARTMENT	POSITIONS APPROVED	POSITIONS FILLED	POSITIONS VACANT	VACANCY RATE
Office of the Mayor	11	4	7	63.6%
Office of Municipal Manager	26	12	14	53.8%
Planning and Economic Development	33	20	13	39.3%
Office of Chief Financial Officer	77	46	31	40.2%
Corporate Services	72	52	20	27.7%
Engineering Services	601	153	448	74.5%
Community Services	436	259	177	40.5%
Electrical Engineering	186	102	84	45.1%
TOTAL	1442	648	794	55%

Table : Institutional Capacity

## 32. Administration and Record Management Service

## 32.1.1Function

• To render committee services to the Council and its committees by providing meeting support services, compilation of agendas and minute-taking, also to render office auxiliary services such as safe-keeping of information, archiving-, messenger-, typing-, and switchboard services.

### 32.1.2 Committee Management

### a) Challenges

- Lack of buy-in of Management on the use of the Electronic Committee/Records Management System (Collaborator).
- Management unable to track progress on the workflow of Council Items and daily incoming correspondence due to lack of knowledge on the use of the system.
- Printing of bulk agendas of Council and other committees results in wastage of paper and time consuming, official claims on overtime and complaints from Councillors on the late delivery of agendas.

#### b) Strategies

- Management to develop an interest on the use of the electronic system and all receive training/re-training on the use of the system.
- Provision be made for the purchase of laptops for all councillors to receive notices, agendas and minutes of Council and committees on line that will result in a saving on printing and overtime in the long run
- Arrangement of basic computer training for all councillors to use the laptops.

#### **32.1.3 Switchboard Services**

### a) Challenges

\* The telecommunication system is outdated and no longer user friendly to clients.

### **b**) Strategies

- Revamp the whole telecommunication system and extend to the Call Centre system.
- All frontline officers to be trained on the telephone etiquette to improve on the handling of telephone customers.
- Extend the switchboard office to accommodate better the physically impaired switchboard operator.

#### **32.1.4 Records Management**

### a) Challenges

- The inevitable land developments in the area of Tzaneen results in the increase of stand files to be opened and more information to be safely kept at records.
- Records not effectively managed due to the lack of sufficient office space.

#### b) Strategies

Develop a plan for the establishment of a new Records office that will accommodate extra filing cabinets, archive room and extra space for personnel

## 12. INFORMATION TECHNOLOGY

#### 12.1 Background

- **12.1.1** In the 2010/2011 Financial year Council acquired a Unix server that hosts the following systems:
  - **12.1.1.1 ProMIS** Financial system used by the Finance department for revenue, budget, expenditure, and etc.
  - 12.1.1.2 Payday Payroll system used by HR and Salaries Units.
- **12.1.2** In the 2011/12 financial year the Council acquired IT Infrastructure through a tender process from EOH. The following equipment were supplied during the implementation of IT Infrastructure:

12.1.2.1 1x Rack, 3x Servers and 1x Storage;

- **12.1.2.2** 1x Firewall, 1x Proxy, 7x Switches, and 2x Routers;
- 12.1.2.3 150x Desktop computers;
- **12.1.3** The Rural Broadband project which is currently covering all the satellite offices including Thusong Centres was also implemented parallel with the IT infrastructure.
- **12.1.4** In the 2013/14 financial year Council approved the Paperless Council Meeting Initiative which was implemented in the 4<sup>th</sup> quarter of the 2014/15 financial.
- **12.1.5** The Mimecast unified email management system was acquired due to challenges with receiving and sending emails to external stockholders following power outages between February and May 2015 and insufficient server storage.
- **12.1.6** The IT infrastructure, Unix Server and the Broadband equipment were covered by warranties which have now lapsed or expired.

#### 12.2 Challenges

- 12.2.1 Adherence and Conformance to Council approved ICT Policies;
- 12.2.2 Adopting of the Municipal Corporate Governance of Information and Communication Technology Policy (MCGICTP);
- **12.2.3** Support of the IT Steering Committee;
- **12.2.4** Implementation of the Disaster Recovery Plan;
- **12.2.5** Support of the Information Technology Division within the Municipality resulting in ICT services outages which affect service delivery;
- **12.2.6** Obsolete ICT Infrastructure including and not limited to servers and storage facilities;
- 12.2.7 Licensing of Council used software affected by budget allocation.
- 12.2.8 First Line Support and maintenance conducted by external service providers on critical systems without involvement of IT Division.
- 12.2.9 Monitoring of activities performed by the service providers on systems that are not managed by IT Division.
- 12.2.10 Training of IT Staff to manage and administer technologies used in the Municipality.

#### 12.3 Risks

Risks that can affect the smooth running of IT Services in the Municipality are and not limited to:

- 12.3.1 Adoption, Approval, Adherence and Conformance to: ICT policies, prescribed guidelines, best practices and other related legislations governing ICT operations in the Municipality;
- 12.3.2 **Old IT Hardware (Obsolete)**: Delays in hardware upgrades will leave the Municipality with hardware infrastructure that is more likely to fail, resulting in data loss or downtime which is the current state.
- 12.3.3 Unlicensed Software and Cybersecurity Threats: There is a close and consistent correlation between the use of unlicensed software and malware as well as security threats, which may expose the entire IT Infrastructure Network to exploitation.
- 12.3.4 **Untrained IT Officials:** Make mistakes, resulting in high costs and loss of revenue. More time (and therefore money) and effort is spent when employees aren't fully or properly trained to perform their tasks or to fulfil their responsibilities and therefore takes them longer to do the work.
- 12.3.5 **Third-party Service Providers:** The third-parties service providers typically use remote access tools to connect to the Municipality's network, but don't always follow security best practices and policies approved by the Council. They usually use the same default password to remotely connect to all of their clients. If a hacker guesses that password, he immediately has a foothold into all the systems connected to the IT Infrastructure Network.
- 12.3.6 **Careless or Uninformed Employees**: employees who are not trained in security best practices and have weak passwords, visit unauthorized websites and/or click on links in suspicious emails or open email attachments pose an enormous security threat to the Municipality's systems and data.

#### 12.4 Proposed Solutions

- 12.4.1 The Municipality should Adopt, Approve, Adhere and Conform to ICT policies, prescribed guidelines, best practices and other related legislations governing ICT operations in the Municipality;
- 12.4.2 That the annual capital budget allocation be made available to cover replacement of ICT equipment, maintenance and support warranties where necessary;

- 12.4.3 Annual Capital budget allocation to be used to procure desktop, laptops, servers and other related needs to avoid the current situation where the municipality can't make provision of trade tools to its employees;
- 12.4.4 That laptops, desktops, tablets and printers be leased to avoid insurance costs, maintenance and support costs and timeous delivery or replacement of damaged or equipment to be repaired or maintained;
- 12.4.5 That maintenance and management of ICT infrastructure requires expertise and skills, hence investment on capacitating IT Officials is eminent taking into cognizance the rapid changes in technology that is used by the Municipality to avoid using Third-party IT Service providers.
- 12.4.6 Furthermore, that IT equipment refresh be considered every five years to ensure that the IT operations and services do not affect service delivery

# FINAL DRAFT SWOT ANALYSIS

<u>STRENGTHS</u>	WEAKNESSES
<ol> <li>Increased electricity capacity support development</li> <li>Competent Staff</li> <li>Services provided in formal towns</li> <li>Available GTM owned industrial sites</li> <li>Quality water offered in our area of distribution</li> </ol>	<ol> <li>Inadequate security measures on ICT infrastructure.</li> <li>Lack of Business Continuity Plan/</li> <li>Lack of consequence management.</li> <li>Non adherence to IDP/PMS/Budget processes and frameworks.</li> <li>Inadequate Public participation processes/Community Feedback.</li> <li>Poor Information management</li> <li>Ageing infrastructure.</li> <li>Inability of GTEDA to facilitate sustainable economic activities within industrial sectors</li> </ol>
<u>OPPORTUNITIES</u>	THREATS
<ol> <li>Support of sector departments.</li> <li>Public Private Partnerships.</li> <li>Raising of Tzaneen dam wall.</li> <li>Construction of N'wamitwa dam.</li> <li>Attractive tourism environment.</li> <li>Good arable land and favourable climate</li> </ol>	<ol> <li>Inadequate supply of bulk water.</li> <li>Unregulated development of State land under control of Traditional leadership.</li> <li>Service Delivery protests.</li> <li>Non-implementation of projects by Sector departments.</li> <li>Vandalism and theft of Infrastructure.</li> <li>Non availability of portable water supply.</li> <li>Lack of sanitation in rural areas.</li> </ol>

32. Institutional SWOT Analysis

# COMMUNITY NEEDS ANALYSIS AND PRIORITIES FOR 2017/2018 REVIEW

# **KEY PERFORMAMCE AREA 1: SPATIAL RATIONALE**

## **1.1 DERMACATION OS SITES**

Responsible Dept./Organ of state/State owned	Provincial Department of Cooperative Governance, Human
Enterprise	Settlements and Traditional Affairs/MDM and GTM

Ward no	Location	Needs
01	Ga-Patamedi and Senopelwa	Finalize sites demarcation process
02	Mawa Block 8, 9 & 12	Demarcation of sites
04	Rikhotso, Xihoko, Mookgo block 6 and 7	Demarcation of new sites
05	Nkambako, Malubane and Mugwazeni	Demarcation of sites
06	Runnymede and residential and business sites	Demarcation of sites
09	Sebabane	Demarcation of sites
13	Mbekwani	Demarcation of sites
16	Khujwana	Demarcation of sites
22	Mshenguville	Demarcation of sites
23	Mariveni C	Demarcation of sites
24	Zangoma, Sasekani Mohlaba and Petanenge	Formalization of sites
25	Mafarana, sites for residential and cattle camps	Demarcation of sites
	Letsitele/Mafarana/Harmony junction	
26	Rhulani	Demarcation of sites
27	Khayalami extension, <b>Sonkwane ext</b> , <b>Shiluvane West, Ghana, Matshelaphata</b>	Demarcation of sites
28	Gavaza and Burgersdorp new settlement	Demarcation of sites
31		Demarcation of sites
34	Topanama	Demarcation of sites

## **KEY PERFORMAMCE AREA 2: BASIC SERVICES AND INFRASTRUCTURE DEVELOPMENT**

	WATER		
2.1.1 ARI	EAS WITH NO WATER		
Ward	Location		
01	Moloko village, Patamedi village, Senakwe (Mokwakwaila side), Maunatlala, Senopelwa zone 2 and extension, Mantswa and Pelana extensions		
02	Mawa Block 8, Mawa 12 and Mokhwati, Legwareng		
03	Ga-Wally and Radoo		
04	Xihoko, Rikhotso (Ga-Maake new ext), Mookgo 6, Mookgo 7		
05	Musiphane, Mackery and Akanani and Mugwazeni		
06	Joppie and Mavele		
07	Mohlakong and Botludi, Mothomeng, Madumane, Matarapane, Seopeng and Morutji		
08	Relela, Sethone, Semarela, Mphatasediba, Ramphelo and Setheeng		
09	Sebabane, Thako, Mopye, Kgwekgwe, Masebutse, Moleketla and Khekhwenya		
10	Marirone, Kubjana and Motupa		
11	Thapane, Bokhuta, Fobeni, Leokwe, Lerejeni and Mapitlula		
12	Khubu, Nwajaheni, Rwanda, Lwandlamuni, Malovisi, Shongani and Mchengeye		
13	Mandlakazi, Mbhekwani, Tarentaal farm and Mieliekloof farm		
14	Politsi Citrus and Maribethema		
16	Lephepane and Khujwana		
17	Mokgoloboto		
18	Khujwana		
19	Section A & B		
22	Mafarana, Mshenguville and Khopo		
23	Tshamahansi		
24	Mohlaba, Petanenge and Sasekani		
25	Sedan, Bonn, Ntsako, Mafarana, Mulati/ Berlin		
26	Nsolani, Nyanyukani, Rhulani, Hovheni and Bordeaux, Julesburg, Hweetse, Masoma		
27	Serututung, Malekeke, Part of Shiluvana/Ezekhaya, Mineview, Khayalami and Shoromone		
28	Burgersdorp and Gabaza, New Phepene, Pharare, Sethabaneng		
29	Burgersdorp, Pulaneng, Mothadarreng, Sunnyside and Myakayaka and Matshelapata		
30	Tickyline (Ramalema), Tickyline (New Rita), Marumofase and Nabane		
31	Extension 3, 4, 5, Kuwait 1 and 2 (Household meter connection)		
32	Mhlava Cross, Moime, Wisani and Shikwambana, Mokomotsi		
33	Serare, Dipatjeng, Ga – Matlala, Mamogola, Mogabe, Tsidinko, Mmasetlate, Ga-Ramoraga, Mmaphala, Rakoma and Mothopong		
34	Rasebalane, Lephepane, Khopo, Topanama and Thabine		
	st of the villages in wards have access to water but there is still a need to address challenges such as the		

NB: The rest of the villages in wards have access to water but there is still a need to address challenges such as the following:

## Boreholes

- ✓ Repair of boreholes
- ✓ Electrification of boreholes
- $\checkmark$  Change of diesel pumps to electricity
- Appointment of boreholes machines operators
   Provision of extra boreholes
- Provision of extra boreholes
   Need for transformers
- Provision of jojo tanks
- ✓ Water tankers
- Pressure pump & submersible punps

# Water pipeline

- ✓ Extension of pipelines to new settlements
- ✓ Provision of bulk water supply
- ✓ Provision of household connections
- ✓ Provision of street pipes/taps
- ✓ Deal with illegal connections

## Water schemes

	$\checkmark$ All water schemes to be upgraded
	✓ Thapane water scheme
Reservoirs	✓ Pyapyamela and Runnymede
	✓ Tours & Thabina
✓ Upgrade reservoirs	
	Cattle dam
Water reticulation	
	✓ Mookgo Block 6 & 7,
✓ Senopelwa, Mantswa, Pelana and Senakwe	✓ Block 9 & 12
extension along the main line	✓ Nyagelani
✓ Moleketla, Kgwekgwe and Thako	✓ Ward 25
	Dams
Water purification Plant in Mariveni (furrows)	
Household taps (Ward 13)	✓ Miragoma river
	✓ Madibogong
Stand pipes (Ward 33)	✓ Nyagelani
Water authority status	
water authority status	
Package Plant	
Ŭ	
Between Mopye & Setoni	
Between Kgwekgwe & Thako	

# SANITATION

- Sewege connection Kuwait 1 & 2 and Lenyenye Ext 3 & 4.
- Sewege connections Nkowakowa A (Old 4 roomed houses)
- Sewerage or drainage in ward 34
- ✤ Maintenance of sewerage and drainage for sceptic tanks in Haenertzburg
- Toilets in graveyards Senopelwa, Pelana, Sonkwane
- VIP toilets for the disabled in Ward 5
- Toilets for ward 27, Moime, Mohlaba Cross
- Sewerage and drainage of sceptic tank at Haenertzburg

## 2.2 ROADS

## 2.2.1DISTRICT AND LOCAL ROADS

## 2.2.1.1 PRIORITIZED LINK ROADS

No	Cluster	Road number	Description	Length Km
1	Runnymede	D 3249	Risaba – Musiphana	8
2	Lesedi	D3873	Lephephane – Vumeni	7
3	Bulamahlo	D3876	Tickyline - Lenyenye via Marumofase	6.3
4	Runnymede		Xihoko - Block 5 - Block 6 - Block 7 - Thapane	
5	Runnymede	D3247/D3246	Mamitwa-Babanana-Joppie-Xihoko	16.1
6	Relela		Motupa - Marirone - Mapitlula - Thapane	
7	Lesedi	D3762	Lenyenye - Moime - Khujwana	6.1

### 2.2.1.2 LIST OF ROADS

No	Cluster	Road number	Description	Length Km
1	Bulamahlo	D 3779/3890	Tickyline-Dr CN Phatudi -Via new Phephepne-Nsolani –	13.2
			Mogapeng	
2	Relela	D 3237	Madumane – Morapalala	6.33
3	Runnymede	D3248	Mamitwa – Mandlakazi road	10,8
4	Relela	D3198	Pelana-Lapaside via Mabjepelong and Mookgo bock 6 villages (Miragoma road )	40.12
5	Runnymede	D3256/D3186	Rikhotso via Xihoko to Mookgo Block 6 and 7 road	
6	Lesedi		Ramalema - Bahlabine Brickyard	
7	Bulamahlo	D3775	Mhangweni – Mafarana	4.4
8	Relela		Relela Bus stop - Setheeng - Semarela road	
9	Runnymede	D3187	Lekwareng-Mawa	6
10	Bulamahlo	D3766/3767	Sedan	6.3
11	Relela	D3215	Morapalala-Moogo 6	7
12	Lesedi		Risiva Bus stop - Dr Nhlangwana road	
13	Bulamahlo	D3876	Tickyline to Lenyenye via Marumofase - Nabane	6.3
14	Relela	D3199	Block 6 - Matshwi/Senakwe	12.7
15	Runnymede	D3253	Xihoko-Xirulurulu	3
16	Lesedi		Mariveni chicken farm - Shipungu - Uhuru - Zanghoma	
17	Bulamahlo		R36 Pulaneng - Mutatareng - Myakayaka- Serututung via Makhubidung - Shoromong	9
18	Relela	D1350	Thapane	10.6
19	Runnymede	D3191/D3150	Runnymede - Pjapjamela - Madumane	
20	Lesedi		Letaba Cross - Chakaza bar launch	1
21	Bulamahlo	D3772	Rhulani (Julesburg) -Bordeaux	5.8
22	Runnymede		Khesethwane - Mokwakwaila	40
23	Runnymede		Rikhotso - Mookgo - Mawa block 8 (old Kamela road)	
24	Lesedi		Nkomanini road	
25	Bulamahlo		Makhubidung -Shiluvana Library - Shiluvana Hospital	
26	Relela		Relela bus stop -Lerejene main road-Ramoshaba - Mailula - Bus stop- Mabje a Kgoro state of arts- Flying birds - Shubrey shop-Ngobeni - Mampeule	
27	Runnymede	D3252	Goshele - Nyagelane	8.7

28	Lesedi		Mogabe / Tsidinko road	
29	Bulamahlo	D3894	Mokgapeng-Solani	4.4
30	Relela		Mopye to Sethone road	
31	Runnymede	D3202	Ramachinyadi-Mokgwathi	12.5
32	Lesedi		Lephephane bridge - Mangena cattle dipping (Sand seal	
			road)	
33	Bulamahlo		Serare road	
34	Relela		Mokhwathi to Lekgwareng road	
35	Runnymede	D3201	Wale - Ramotshinyadi	4
36	Lesedi	D3984	D3766-Mariveni	2
37	Bulamahlo	D3897	Julesberg-Agric (Mashiloane via Hweetse to Rhulani	6.3
38	Relela		Mawa Block 9 - Taulong - Mokgwathi	
39	Runnymede	D3200	Hlohlokwe-Mawa 8	9.8
40	Lesedi	D4139	Ramodike dam-Maake	6
41	Bulamahlo	D3891	New-Phepeng-D3770	2
42	Relela	03071	Ramalepe Resturant -Bennett Malatji-Semarela High	
72	Releta		School-Makhudu tuck shop -Play ground-Joho tanks -ZCC	
			church-Mongone wa Paane -Morontololo Mahash-	
			Matikase- Mapiti Malatjie- Moyophokene-Mashala-	
			Ramalepe resturant- Seepe tarven -Malapane -Setheene	
43	Runnymede		Khubu to Rwanda	
44	Relela		Mawa bock 8 to Ga - Patamedi	
45	Runnymede		Rikhotso -Xihoko -Mookgo Block 6 and 7 road	
43	Relela	D1402	Politsi road	2
47		D1402		2
48	Runnymede Relela		Mawa Block 9 to Buqa	
			Mopye-Sethone road	
50	Runnymede		Makhefora road	
51	Relela		Thako -Sefolwe road	
52	Runnymede		Mawa Bock 12 – Mookgo	
53	Relela		Mabake -Sebabane road	
54	Relela		Sefoto-Kelekeshe road	
55	Relela		Bophesese road	
56	Relela		Sebeka road	
57	Relela		Jokong road-Khekhwenya to Masebutse	
58	Relela		Plant -Mpathasediba -Molelene-Madiba-Selepe- Crech -	
			Letsie	
59	Relela		Morapalala-Buqa	
60	Relela		Matipane main street	
61	Lesedi		Mokgoloboto main raod	
62	Bulamahlo		Zwane junction to Hweetse	
63	Bulamahlo		Julesburg Health Centre, Kom Kyk to R36	
64	Lesedi		Shikwambana to Wisani	
65	Lesedi		Lenyenye to Moime	
66	Bulamahlo		Internal streets at Extension 3/4/5 and Kuwait 1 and 2	
67	Relela		Pilusa to Mopye cemetery	
68	Relela		Makapane to Makhubje crech	
69	Relela		Rabothatha-Khoza-Kgwekgwe	
70	Relela		Fourways-Mokgomola-Kgwekgwe	
70	Relela		Thabo Spaza-Mokgomola-Kgwekgwe	
72	Lesedi		Lenyenye Etx 3 & 4 and Kuwait 1 & 2	
72	Relela		Morapalala- Mabjepeleong,-Mapitlula-Moloko-Patamedi to	
15	Kelela		Block 6	
74	L and 4:			
74	Lesedi		Pheying in Lephepane to Letsitle Valley	
75	Lesedi		Mmatap Café to Leseka Primary school	
76	Bulamahlo		Tickyline glass work	
77	Runnymede		Mokgwathi to Dzumeri	
78	Relela		Mabapa-Rametse-Maseding	

79	Relela	Makhubidu-Jokong	
80	Relela	Lelope-Moshakgathengpeng	
81	Relela	Selokela-Tipeng-Modise-Mmileng	
82	Relela	Khethapoye Primary school-Selowa	
83	Relela	Khethapoye Bus stop-Mphirilele-Ramatapa-Lekota- Mosa	
84	Relela	Masenamela-Sefolwe	
85	Relela	Makete-Headman Kgatle	
86	Relela	Maphosho-Makole	
87	Relela	Sehlwana-Raolane-Maluleke	
88	Relela	Netshikudini-Ramahlo-Bababalela-Rametse	
89	Relela	Motsai-Mohale sefoto	

# 2.2.2LOCAL ROADS TO SCHOOLS

No	Ward	Name of School	No	Ward	Name of School
110	No	rune of School	110	No	Tunic of School
	110			140	
1	17	Sebone Primary School	60	33	Modupi school
2	11	Maloti High School	61	22	Malabusane school
3	34	Thabeni Primary School	62	22	Shibodze shool
4	20	Banana School	63	24	Mohlaba school
5	20	Magoza School	64	24	Tingetsi school
6	20	Mavumbha School	65	24	Mapulane school
7	34	Serurubele High School	66	24	Nwahungani school
8	34	Lephephane Primary School	67	27	Khataza school
9	34	Maje primary School	68	27	Mokwane school
10	34	Mogape Primary school	69	27	Shiluvane school
11	29	Mabushe High School	70	30	Marumofase school
12	29	Semana High School	71	30	Nabane school
13	01	Mothabane School	72	26	Allegraine School
14	01	Malilopa School	73	26	Bordeaux School
15	01	Morwasehla School	74	09	Kgwekgwe H School
16	07	Majeke School	75	13	Favasi School
17	07	Modipe School	76	26	Mamosala School
18	07	Bothudi Primary School	77	26	Phyuphyani School
19	08	Sethone Primary School	78	26	Bordeaux School
20	08	Semarela High School	79	25	Jacob Magamana High School
21	08	Mabjeakgoro school	80	25	Professor High School
22	09	Mopje High School	81	25	Mbangwa Primary School
23	03	Mmakobo School	82	25	Nyantshiri Primary School
24	03	Mbogotwane School	83	25	Jack Mashaba High School
25	03	Maphoto School	84	25	Mlunghisi High School
26	03	Mdingazi Secondary School	85	25	Scotch Mabhoko SS School
27	03	Mhlavazi School	86	28	Phephene School
28	04	Ngwamgololo School	87	28	Mulati School
29	04	Mmamuding School	88	28	Timangeni Primary School
30	04	Mpapalati school	89	10	Pholoahlaba School
31	04	Gwambeni school	90	23	Tito Mboweni School
32	09	Tlhapedi Primary School	91	23	Mariveni School
33	05	Malubane Primary School	92	33	Bessie Maake H School
34	05	Akanani School	93	33	Thabina School
35	05	Nkambako School	94	30	Mabushe High School
36	06	Runnymede School	96	30	Mmapai Primary School
37	06	Mavele School	97	30	Marumofase Full Service School
38	06	Masekwana School	<b>98</b>	30	Nelson Ramodike High School

10	Pholoahlaba
11	Ngwana Masedi School
11	Mahoti School
11	Boke School
23	Shipungu School
03	Makobo School
13	Mpenyisi Primary School
02	Khesethwane School
09	Sefolwe P school
09	Kelekeshe School
09	Thako school
10	Mokudupischool
11	Sara school
11	Railelaschool
12	Lwandlamunischool
12	Shongani school
12	Hlengeti school
18	Matimu school
16	Shikhathi school
16	Khujwana Primary school
16	Leseka Primary school
	$ \begin{array}{c} 11\\ 11\\ 11\\ 11\\ 23\\ 03\\ 13\\ 02\\ 09\\ 09\\ 09\\ 09\\ 10\\ 11\\ 11\\ 12\\ 12\\ 12\\ 12\\ 18\\ 16\\ 16\\ 16\\ \end{array} $

99	30	Montsheng Primary School
100	08	Mmatokane Secondary School
101	08	Mabjeakgoro school of Arts
102	05	Mugwazeni Secondary School
103	16	Shikathi Primary School
104	11	Thapane Primary School
105	29	Tinghwazi Primary School
106	19	St George school
107	1	Paving to all schools
108	2	Mohale Primary school
109	2	Masefora Primary School
110	2	Mokgwathi Primary School
111	2	Mawa Primary School
112	2	Vallmbrosa Primary School
113	2	Lekgwareng Primary School
114	2	Mayarapane High School
115	2	Hesethwane High School
116	2	Mashooro High School
117		
118		
119		

## 2.2.3LOCAL ROADS TO CLINICS

No	Ward	Name of Clinic/Health
	No	Centre
1	20	Dan village Clinic
2	32	Maake Clinic
3	28	Burgersdorp Clinic
4	01	Morapalala Clinic
5	03	Mmadumane Clinic
6	03	Relela Clinic
7	10	Motupa Clinic
8	13	Mphenyisi Clinic

No	Ward No	Name of Clinic/Health Centre
9	13	Mbhekwane Clinic
10	34	Lesedi Clinic
11	34	Mogoboya Clinic
12	23	Mariveni Clinic
13	32	Moime
14	28	Charlote clinic (Burgersdorp)
15	22	Jamela clinic (Mafarana)
16	28	Carlota Clinic

# 2.2.4LOCAL ROADS TO GRAVEYARDS

No	Ward No	Name of	No	Ward	Name of Graveyard/Village
		Graveyard/Village		No	
		v o			
1	27	Matengteng graveyard	27	06	Runnymede
2	34	Khujwana	28	06	Mavele
3	32	Moime graveyard	29	06	Pjapjamela
4	02	Mookgo Block 12	30	12	Rwanda
5	02	Mokgwathi graveyard	31	12	Mamitwa
6	01	Senopelwa	32	27	Makhubedung
7	01	Matipane	33	27	Mpotle graveyard
8	01	Senakwe	34	27	Mogapene
9	07	Morotjie	35	27	Hezekhaya graveyard
10	07	Mothomeng	36	26	Rhulani
11	07	Bothudi	37	26	Hovheni
12	11	Foveni	38	09	Jokong
13	11	Mapitula	39	09	Setoni
14	11	Bokhuta	40	26	Masoma bus stop to graveyard
15	10	Kobjana	41	26	Masoma graveyard
16	10	Marirone	42	26	Nsolani
17	08	Semarela	43	26	Hweetse
18	08	Relela	44	25	Sedan, Ntsako, Mafarana, Mulati and
					Berlyn,Bonn
19	09	Mopje	45	28	Gavaza
20	09	Thako	46	28	New Phepene
20	09	Sefolwe	47	33	Ga-Matlala
22	03	Wally	48	30	Ramalema
23	03	Radoo	49	30	New Rita
24	04	Xihoko	50	30	Nabane
25	05	Mackery	51	09	Kgwekgwe
26	05	Maweni	52	11	Thapane
27	05	Nkambako	53	11	Babanana
28	06	Runnymede	54	11	Lwandlamuni
		· ·	55	19	Exit road from Nkowakowa
					graveyard
		•			

## 2.2.5 MAIN ROADS USED BY TAXIS AND BUSES

No	Ward No	Road	No	Ward No	Road
1	10	Motupa Mareroni	9	24	Petanenge
2	04	Merekoma	10	07	Mothomeng
3	05	Mackery to Malubane	11	05	Relela bus stop to Leretjeni
4	27	Mogapeng	12	12	Khubu to lwandlamuni
5	06	Mavele	13	12	Babanana to Musiphani
6	06	Jopie	14	12	Mamitwa to Deerpark
7	06	Runnymede	15	12	Mamitwa to Nyakelani
8	26	Shilubane	16	1	Pelana and Mantswa

# 2.2.6 LOW LEVEL BRIDGES

No	Ward no	Location
1	01	Between Senopelwa and Mponeng,
1	01	between Senopelwa and Mipoheng,
		between Pelana and Senakwe and
		between Patamedi and Mawa
		Khehlakone river (Morapalala)
2	02	Mawa block 12, Legwareng and
-	02	Mokhwati Block 11 and 9 cemetery
		roads
3	03	Ga-Wally
		Radoo visiting point
4	04	Rikhotso, Mookgo block 7 and
		Xihoko
5	05	Maweni to Akanani, Akanani to
		Mugwazeni and Musiphane East to
		Hetiseka
6	08	Relela, Semarela, Sethong, Mphata
		Sediba and Ramphelo
7	09	Moleketla, Thako, and Jokong,
		Khetoni, Sebabane and Mopye
8	10	Marirone, Khubyana and Motupa
9	11	Leokwe to Babanana, Thapane to
		Fobeni, Fobeni to Lerejeni, Bokhuta
		to Lerejeni and Mapitlula to Reilela
		School
10	12	Khubu and Lwandlamuni
		Khalanga Cultural village
11	13	Mandlakazi, Mbhekwana, Tarentaal
		farm and Mieliekloof farm
	16	Lephephane
12		

No	Ward	Location
	no	
14	18	Dan, Lusaka, Nkomanini and Khujwana
15	20	Dan (near Paypoint)
16	22	Khopo
17	23	Mariveni B (Manocha street)
18	24	Majomela section, Thokwe, Risenga section, Sasekani, Zanghoma and Muhlava
19	25	Sedan, Bonn, Ntsako and Mulati/Berlin
20	26	Masoma cemetery road
21	27	Next to Bokgakga High School and Sonkwane
22	28	New Phepheni/Madawa and Pharare Sethabaneng Pharare via Sethabaneng to Mokgapeng clinic
23	31	Ithuseng street and Kuwait
24	33	Matlala cemetery
25	34	Topanama, Khopo, Lephepane, Rasebalana and Thabine

		Shikhati P School, ZCC Curch road,	26	31	Ithuseng street and Kuwait
		Near Makamu, Near Sephusephu (	27	6	Road to graveyard at Joppie
		masethane) Matapa Café Lephepane, Magoro Hilda, Leseka P School	28	19	Between busaf and nkowakowa (upgrade)
13	17	Mokgoloboto (near Seboni School)			

### 2.2.7HIGH LEVEL BRIDGES

Ward no	Location
01	Katapi River (main street)
04	Rikhotso Leratlou river (old Kamela road)
08	Between Semarela and Setheeng,
	Between Semarela and Ga-Machubeni
09	Kgwekgwe
13	Tarentaal farm
16	Lephephane
17	Mokgolobotho Cemetery site near Neave Tavern,
	Sebone Primary School
	Dan Extention
24	Thabina river between Zangoma and Petanenge villages
29	Pulaneng
33	Mogabe
30	Nabane to Tickyline
14	Maribethema next to school

### 2.2.8 OVERHEAD BRIDGE

Ward no	Location
04	Xihoko
14	Maribethema
17	Mokgolobotho on R36
19	Nkowankowa, Bankuna street
24	Sasekani to Mhlaba Cross
25	Mafarana Bus stop
26	Ofcalaco road
27	Makhubidung – Bokgaga High school
28	Burgersdorp(Chukumetani) R36
30	Nivana
27	Bokgaga High school acess

# 2.2.9 ROAD TRAFFIC LIGHTS

No	Location
1	Nkowankowa 4 way stop
2	R36 Maake plaza turn off Rita/Tickyline
3	R71 turn off Bolobedu/Deerpark
4	Linyenye T-Junction
5	Tarentaalrand

_

# ROAD TRAFFIC CYCLE

No	
1	Haenertzburg food zone

Location

## 2.2.11 SPEEDHUMPS

No	Ward No	Location	How many	No	Ward No	Location	How many
1	1	Senakwe Primary School	1	68	16	Tzaneen - Magnolia street	1
2	2	Mokgwathi David Chisa Nyama	2	69	31	Lenyenye - Main street	4
3	4	Rikhotso - on the main internal street	1	70	31	Lenyenye - Lenyenye str	3
4	4	Rikhotso- next to Rikhotso graveyard	3	71	31	Lenyenye -Kgahara street	1
5	4	Xihoko - next to Muweru Gwambeni taxi rank	2	72	31	Lenyenye - Lesedi street	3
6	4	Xihoko - next to M.W Mathebula creche	2	73	31	Lenyenye - Ithuseng street	4
7	4	Mookgo - next to Makgope Primary school	2	74	31	Lenyenye - Phuseng street	1
8	4	Xihoko - next to nhlayiseko early childhood creche	2	75	31	Lenyenye - Roman street	1
9	4	Moogo block 6 from Mayimele to Nyavana Tribal	2	76	31	Lenyenye - Mankweng street	1
10	6	New Road		77	31	Lenyenye - Tshukudu street	1
11	6	Runnymede- Next to Berffay Bus stop	2	78	32	Moime - next to Mommy	
12	6	Runnymede - Next to	2	79	32	Moime - next to Makwela shop	
13		Mackery store		80	32	Moime - next to Matlala	
14	6	Runnymede next to Xibukulani h. School	2	81	32	Mhlava cross - at the curve	
15	6	Runnymede next to Nghazana P. School	2	82	32	Mhlava cross - Malatjie before corner	4
16	7	Morutji next to Bus stop	2	83	32	Mhlava cross- After corner (Mnisi)	2
17	8	Relela next to bus stop	2	84	32	Mhlava cross - Hlomani	2
18	8	Sethong next to Bus stop	2	85	32	Mhlava cross - AFM	2

19	9	Moleketla next to Moleketla	2
		Primary School	
20	9	Mopye next to Mabake quarters	2
21	9	Mopje - next to Mishack Pilusa	1
22	9	Mpoje - next to Ndhuna Rabothata	2
23	9	Moleketla - next to Mokgomola never	1
24	9	Moleketla - next to Masilo Maloko	2
25	9	Moleketla Motsheneng next to mokhithi	2
26	10	Motupa- Moyafalo- Kubjana & Motupa- Marirone	4
27	10	Motupa next to Denise shop	4
28	10	motupa next to Mohlahleo Machava	2
29	12	Mamitwa Headkrall- Mspiphana	3
30	14	Tzaneen - Douglas street	2
31	14	Tzaneen - Agatha street next to Moslim Church	1
32	14	Tzaneen - Douglas street	1
33	14	Tzaneen - Aqualaan street	1
34	14	Tzaneen - Voortrekker street	1
35	14	Tzaneen- Sees Street	1
36	15	Tzaneen Circle drive	2
37	15	Tzaneen Aqua park next to Valencia	2
38	16	Tzaneen - Alwyn street	2
39	16	Tzaneen - Cycad street	1
40	16	Tzaneen - Heide street	1
41	16	Tzaneen - Lobelid street	1
42	16	Tzaneen - Clivia Street	3
43	16	Tzaneen - Magnolia street	1
44	16	Tzaneen - Lupine street	1
45	16	Tzaneen - Krisant street	1

86	32	Mhlava cross - Joseph	1
		Maenetja Primary school	
87	32	Wisani - Corner to Mathlari	1
88	32	Wisani - corner curve to moime	1
89	32	Wisani - stop sign four way to moime	1
90	32	Wisani - Khumalo	1
91	32	Wisani - curve near graveyard	1
92	32	Moime - clinic	1
93	32	Moime next to Sekgaba high school	1
94	32	Moime next to Ramodike Bottlestore	1
95	34	Rakoma next to Mafutsane H.school and Thabine primary school	1
96	34	Rasebalane	1
97	34	Thabine	1
98	34	Khopo	2
99	34	Topanama	5
100	17	Nkowankowa Section A (Malwandla, Cheyeza, Tirhani & Langutelani)	2
101	26	Nyanyukani next to Mashele cafe	9
102	26	Julesburg Health Centre	7
103	26	Julesburg Sport Facility	7
104	28	Burgersdorp	
105	33	Mmaphala Bus stop	
106	33	Mothopong Bus stop and Modupi Primary School	
107	33	Ga Ramoraga Bus stop	
108	33	Itsosheng Day Care Centre	
109	33	Ga-Mawasha Bus stop	
110	33	Collen's Market	
111	33	Ga -Boki	
112	33	Headkraal ZCC	

46	16	Tzaneen - Jasmyn street	1	113	33	Ga Maake Kgoshing	
47	16	Tzaneen - Salie street	1	114	33	Mothodumela P School	
48	16	Tzaneen - Vygie street	1	115	33	Leolo Creche	
49	16	Tzaneen - Loreta farm school	2	116	33	Ga Makgoba's Spaza	
50	16	Tzaneen - Road to railway	2	117	33	Lebaleng Creche	
51	19	Nkowankowa - Rhandzanani	3	118	33	Ga Judas Rakgoale	
52	19	Nkowankowa – Hitsakile	3	119	33	Thipene (next to Ga Matlala)	
53	19	Nkowankowa - Ritavi street	2	120	33	Sepeke and Serare Schools	
54	19	Nkowankowa - Hoxani street	2	121	30	Glasswork Shop	
55	19	Nkowankowa - Ntwanano street	2	122	30	St Engenas ZCC Church	
56	19	Nkowankowa - Nkateko street	2	123	08	Semarela villlage	
57	19	Nkowankowa - Hitekani street	1	124	34	Khujwana	
58	19	Nkowankowa - Sasavona street	3	125	34	Lephepane	
59	19	Nkowankowa next to Letaba hospital	4	126	1	Mantshwe village	
60	19	Nkowankowa next to Meridian College	2	127	16	Khujwane and Lephepane	
61	20	New Dan Tar Road	2	128	30	Glasswork and Ga-Manyama	
62	20	Sunnyside Dr CN Phatudi Hospital	6	129	15	Claude Wheatly street-van Velden Hospital	
63	31	Lenyenye - Sedikodiko street	4	130	15	Circle drive opposite Rotary House	1
64	31	Lenyenye Khutso street	1	131	19	Banana	
65	31	Lenyenye - Boiketso street	1	132	19	Hlekani	
66	31	Lenyenye - Budutung street	1	133	19	Chivirikani	
67	31	Lenyenye - Dirapeng street	2	134	26	Hoveni	
				135	29	Turnoff to Semana	
				136	29	Myakayaka to Carlote clinic	
				137	27	Ward 27	
				137	21	Near Joe N'wa-Madleke	

		IN PROGRESS 2016/17		
No	Ward	Name of Village	No. of Units	Implementing Agent & Financial year
	4		10	· ·
$\frac{1}{2}$	1 34 & 33	Mabyepilong Thabina Valley (Thabina-74, Mothopong/Garakoma-	19	
2	54 & 55	169, Ramoraga-83, GaMmaphala-113)	439	
3	4 & 3	Xihoko (Rhobeni site-370, Nduna Bvuma-70, Radoo- 67)	507	
4	25& 26	Private Farm-2, Julesburg/Rhulani-57, Nsolani-5, Hovheni-28, Bordeaux-59	151	
5	16 & 34	Mahlogwe-166, Lephepane-(17), Rasebalane-30	213	
6	24	Petanenge-71, Mohlaba Headkraal-30, Sasekani-101	202	
7	28 & 29	Burgersdorp - 457, Burgersdorp - 56	513	
8	12	Shongani -75, Shirilele- 105, and Mchengeye- 150	330	
9	25	Sedan - 50, Ntsako - 90, Mulati –80, Berlyn-60	72	
<u>10</u> 11	23 1	Shipungu - 50, Mariveni (Babana Section) – 200 Senopelwa, Mantswa, Pelana (and new stands) and Senakwe	250 228	
12	22 & 25	Lefara - 25, Khopo - 55, Mshenguville - 77, Mafarana (New Canada) – 52	207	
13	3	Ramotshinyadi	200	
14	27	KhayalamC - 120, Legobareng – 15, Shiluvane Ext-15	150	
15	33	Leolo/Lebaleng - 24, Serare/Mogabe/Tshidinko - 79	103	
16	26	Nyanyukani - 20, Masoma - 20, Hweetsi -50	90	
17	20	Rhulani (Magoza), Lusaka and Dan	78	
		TOTAL A		
1	20	PRIORITY LIST 2017/18	4.9	
$\frac{1}{2}$	28 14	Gabaza Canners Settlement - 13, Citrus Settlement - 24	48 37	
3	29	Pulaneng	20	
4	9	Jokong	12	
5	32	Wisani/Shikwambana	15	
6	24	Muhlava extension, Petanenge extension and Sasekani extension	516	
7	16	Matlowe	160	
8	32	Motseteng	150	
9	17	Mokgolobotho	25	
		TOTAL B		

2 3 FI FCTRICITY

		ENSION ELECTRIFICATION BACKLOG 2017 - NOT PROIRITISEI	·
1	1	Patamedi-21, Senopelwa-5, Moloko-14, Pelana- 4	
2	4	Xihoko-48, Mookgo Block7-16	
3	5	Mackery Ext.ension 7-68, Malubana-5, Musiphani-20	
4	6	Mavele(Nduna Nwaho Rhwani)	2
5	8	Relela-41, Sethone-32, Semarela-35, Ramphel - 11, Setheeni- 6, Mphatasediba-1	1
6	9	Mopye-36, Moleketla-6, Jokong-56,Thako-9, Kgwekgwe-22	1
7	10	Marirone-45,Motupa-29, Kubjana-7	
8	13	Mandlhakazi Marikani Extensioin2 -134, Mbhekwana, (Masavana Extension-28, Makhanya Extension-25)	1
9	16	Khujwana(Ntwanano)-125	1
10	18	Dan-31, Nkomanini-30	
11	23	MariveniC-123, Zanghoma-13	1
12	24	Zanghoma-13, Sasekani-16, Petanenge(Risenga-39, Majomela/Thogwe-51	1
13	25	Ntsako-109, Mulati-114, Mafarana-6, Sedan-6, Bonn-29	2
14	27	Mogapeng(Mmaphut-16, Ntswelemotse-16), Ga- Gana-10, Mine View-22, Marobela Farm-2	
15	28	New Phepene-29, Burgersdorp-19,Matlawa-78, Gavaza-16	1
16	29	Burgersdorp-25	1
17	30	Ramalema-22, New Rita-22, Nabane- 22,Marumofase-22	
18	31	Lenyenye	
19	32	Moime-10, Mohlava Cross-48, Shikwambana-62	1
20	33	Bokgaga(Mmapudi)-22, Leolo-29, Motseteng(Maele)-77	1
21	35	Mogabe(Tshidinko)-77	
		TOTAL	25

# 2.3.2 PART 2 - CONSOLIDATED TOTAL BACKLOG ELECTRIFICATION PRIORITY LIST 2013

No	Ward	Name of Village	No. of Units
		None	
		TOTAL	
		NEW REQUESTS	
1	23	Mariveni Extension C	200
2	6	Mavele	35

## 2.3.3 STRATEGIC LIGHTS

No	Ward no	Cluster	Location	Project
1	18	Lesedi	Dan main entrance	Strategic Lights
2	08	Relela	Relela taxi rank	Strategic Lights
3	22	Bulamahlo	Maake Plaza R26 Road	Strategic Lights
4	05	Runnymede	Mackery Bus Stop	Strategic Lights
5	20	Lesedi	Chakaza Bar Launch	Strategic Lights
6	07	Relela	Moruji Bus Stop	Strategic Lights
7	26	Bulamahlo	Julesburg Health Centre	Strategic Lights
8	6	Runnymede	Badfack	Strategic Light
9	20	Lesedi	Dan (Nkanyini)	Strategic Lights
10	09	Relela	Moleketla	Strategic Lights
11	26	Bulamahlo	Solani Bus Stop	Strategic Lights
12	06	Runnymede	Nkuna Cafe	Strategic Lights
13		Lesedi	Next to Maakane Crech	Strategic Lights
14	03	Relela	Makoti Shopping Centre	Strategic Lights
15	29	Bulamahlo	Sunnyside Y Junction	Strategic Lights
16	13	Runnymede	Mandlakazi Bus Stop	Strategic Lights
17	18	Lesedi	R36 Khujwana junction	Strategic Lights
18	28	Bulamahlo	Pharare Bus Stop	Strategic Lights
19	06	Runnymede	Joppie Bus Stop	Strategic Lights
20	26	Bulamahlo	Tours Clinic	Strategic Lights
21	01	Relela	Mini market	Strategic Lights
22			Phalaborweni Shopping Centre	Strategic Lights
23			Senopelwa Clinic	Strategic Lights
24			Mohalenyana cross	Strategic Lights
25			Senakwe Mambazo site	Strategic Lights
26			Manunatlala	Strategic Lights
27			Moloko	Strategic Lights
28			Patamedi	Strategic Lights
29			Morapalala	Strategic Lights
30	28	Bulamahlo	New Phepene	Strategic Lights
31	28	Bulamahlo	Burgersdorp to Julesburg Busstop	Strategic Lights
32	33	Bulamahlo	Ga -Mawasha	Strategic Lights
33	33	Bulamahlo	Collen's Market	Strategic Lights
34	33	Bulamahlo	Maake Headkraal	Strategic Lights
35	33	Bulamahlo	Mogabe Tsidinko	Strategic Lights
36	09	Relela	Моруе	Strategic Lights

37	09	Relela	Thako	Strategic Lights
38	09	Relela	Sethone	Strategic Lights
39	09	Relela	Kgwekgwe	Strategic Lights
40	09	Relela	Sebabane	Strategic Lights
41	09	Relela	Jokong	Strategic Lights
42	09	Relela	Sefolwe	Strategic Lights
43	09	Relela	Masebutse	Strategic Lights
44	04	Runnymede	Chisanyama 4 way Shihoko	Strategic Lights
45	04	Runnymede	Dynamic sports ground-Rikhotso	Strategic Lights
46	04	Runnymede	Block 6 Mashatole café	Strategic Lights
47	04	Runnymede	Block 7 Mathipa Busstop	Strategic Lights
48	05	Runnymede	Mugwazeni busstop	Strategic Lights
49	05	Runnymede	Maluvane graveyard	Strategic Lights
50	05	Runnymede	Musiphane next to satellite	Strategic Lights
			Hetiseka	
51		Lesedi	Khujwane and Lephepane	Strategic Lights
52	26	Bulamahlo	Nsolani, Nyanyukani and	Strategic Lights
			Hovheni	
53	28	Bulamahlo	Madawa and Phepeni	Strategic Lights
54	25	Bulamahlo	Sedan, Bonn, Ntsako, Mafarana	Strategic Lights
			and Mulati cross/Berlyn,	
			Headman Machana	
55	24	Lesedi	Petanenge- bridge	Strategic Lights
56	27	Bulamahlo	Mogapeng clinic, Shilubane	Strategic lights
			Health centre, Shilubane library,	
			Pheretla to Kings 2	
57	3	Runnymede	Radoo crossing (Mashabela), ga-	Apollo lights
			Wally(Seshabela) and Madabeni	
	_	D 1 1	Brick yard	
58	7	Relela	Madumane & Mothomeng	Apollo Lights
89	26	Bulamahlo	Main Busstop	Apollo Lights
90	31	Bulamahlo	Main streets	Apollo lights
91	32	Bulamahlo	Matlhari High, Sefateng cross,	Apollo lights
			Shikwambana next to R36,	
92	02	Dunnanada	Mokonyane	Strate aig lights
92	02	Runnymede	Mawa Block next to graveyard	Strategic lights
02	16	Bulamahlo	and Mangena Brick yard	Stratagia lighta
93 94	16	Duramanio	Haenertzburg intersection and other areas	Strategic lights Apollo lights
94			Medipark Extension	Apolio lights
			wiedipark Extension	

# 2.4 HOUSING PRIORITIZATION

2014/15 FINANCIAL YEAR						
Runnymede	Lesedi	Relela	Bulamahlo			
Ward 06	Ward 34	Ward 7	Ward 33			
Runnymede, Pyapyamela and Joppie	Ward 20	Ward 10	Ward 28			
Ward 05	Ward 16		Ward 30			
Musiphana, Mugwazeni and Mackery						
	2015/16 FINANCIAL '	YEAR				

Runnymede	Lesedi	Relela	Bulamahlo		
Ward 04	Ward 32	Ward 08	Ward 27		
Rikhotso, Xihoko, Block 6 & 7	Ward 19	Ward 09	Ward 29		
	Ward 17	Ward 11	Ward 24		
Ward 03	Ward 31		Ward 25		
	Ward 21				
Ramotshinyadi, Wally and Radoo	Ward 18				
	Ward 23				
20	2016/17 FINANCIAL YEAR				
Runnymede	Lesedi	Relela	Bulamahlo		
Ward 13	Ward 34	Ward 07	Ward 22		
Mbhekwana, Mandlakazi and Rwanda	Ward 20	Ward 08	Ward 24		
	Ward 16	Ward 09	Ward 25		
Ward 02	Ward 32	Ward 10	Ward 25		
Mawa, Legwareng and Mokgwathi	Ward 19	Ward 11	Ward 26		
Wawa, Legwareng and Wokgwath	Ward 17		Ward 27		
	Ward 31		Ward 28		
Word 12	— Ward 21		Ward 29		
Ward 12	Ward 18		Ward 30		
N'wajaheni and Lwandlamuni			Ward 33		

## 2.5 EDUCATION

## 2.5.1 NEEDS FOR NEW SCHOOLS

Ward no	Location	Name of School	Needs
01	Mantswa	No Primary school	New Primary School
	Senakwe	No school	New School at Mokwakwaila
02	Mawa	Mawa primary school	Re – building of school
	Mawa Block 9	No High School	New High School
	Mashooro	No High School	New High School
	Mokgwathi Block 10	Vallambrosa Primary	New Primary School
	Legwareng Block G	Matarapane High School	New High School
	Mawa Block 9	Mawa Block 9	New Library
03	Ramotshinyadi	No Lower Primary School	New Lower Primary School
	Ga-Wally	No Lower Primary	New Lower Primary
04	Rikhotso	Mbhomani High School	New High School
05	Mugwazeni	No Primary School	New Primary School
07	Moruji		New Admin Block
	Madumane		New Admin Block
08	Semarela	No Pre-School and creche	New Pre-School and creche
	Relela	Relela disabled school	Relela disabled school
	Setheng, Ramphelo and Mphata Sediba	No Primary School and creche	New Primary School and creche
09	Khebabane	No Primary/High School	New Primary and High School
	Thako	No crèche	New Creche
	Moleketla	No crèche	New Creche
	Mobye	No Disability School	New Disability School
	Kgwekgwe	No crèche	New Creche
	Sefolwe	No crèche	New Creche
	Jokong	No Primary/High School	New Primary & High School

		No Pre-School	New Pre-School
10	Marirone	No High School	New High School
	Khubyana	No Pre-School	New Pre-School
	Motupa	No Pre-School	New Pre-School
11	Bokhuta	No Primary School	New Primary School
	Babanana	No High School	New High School
12	Lwandlamuni	No Primary School	New Primary School
	Nwajaheni	Crèche	Cheche
	Mchengeye	No Lower Primary School	New Lower Primary School
13	Mieliekloof	No Educational Institution	New Creche, Primary and High School
14	Maribethema	No Educational Institution	New High School
15	Talana	No Educational Institution	New Creche, Primary and High School
16	Lephepane		New High School
	Flora Park	No High School	New High School
17	Dan Extension 1 and 2	No Primary/High School	New Primary and High School
	Mokgoloboto	No Primary/High School	New Primary and High School
18	Nkomanini	No Primary School	New Primary School
	Khujwana	No Primary School (Between Matimu Primary and Chicken Farm)	New Primary School
	Mohlaba Cross JB	No High School	New High School
19	Nkowankowa B	Primary school	New Primary school
21	Nkowankowa C	No High school	New High School
	Nkowankowa D	No Primary School	New Primary School
22	Mshenguville	No Primary/High School	New Primary and High School
24	Sasekani	Mpumulana High School	New Admin Block
	Zangoma Village	No High school	High School
25	Bonn		Need for a Comprehensive School
	Sedan	Mbetana Primary School	New Admin Block
		No school	New Comprehensive High School
26	Nsolani	No Primary School	New Primary School
	Hweetse	No Primary School	New Primary School
		Dumela High School	Demolishing and building
27	Shoromong	No Educational Institution	New Creche
	Mineview/Hospital view	No Primary School	New Primary School
	Sonkoane	No Primary School and crèche	New Primary School and creche
28	New Phephene/Madawa	Lebitso High and Phepheni Primary School	New Ablution blocks
	Pharare Sethabaneni	No Junior Secondary School	New Junior Secondary School
		No Senior Primary	New Senior Primary School
		No Creche	New Creche
		Maponya Primary School	Construction of a new School
		Phepene Primary School and Madawa	Ablution block
	Burgersdorp	Timangeni	Ablution block
29	Pulaneng	No Primary/High School	New Primary and High School
	Myakayaka	No High School	New High School
32	Mokomotji	No High School	New High School
34	Longvalley (Khopo)	No Primary School	New Primary School
	Topanama, Thabine, Lephepane, Rasebalane,	No Drop in Centre	New Drop in Centre
	Khopo and Longvalley		
	Rasebalane and Topanama	No crèche	New crèche

2.5.2 NEEI	OS FOR EXTRA CLASSE	ROOM BLOCKS/RENOVATIONS	
Ward no		Name of School	Needs
01	Senopelwa	Motlobong Combined School	Toilets
	Pelana	Mabyepilong School	Extra classrooms
	Senakwe	Morwasethla Secondary School	Admin Block
02	Lekgwareng	Matarapane High School	Renovations and extra classes
	Mokgwathi Block 10	Vallambrosa Primary School	Renovations
	Mawa Block 8	Mawa Primary School	Renovations
	Legwareng	Legwareng Primary	Extra classrooms
	Mawa	Khesethwane	Admin, hall and extra classes
03	Radoo	Ndzungulwane School	Extra classrooms
		Mapheto Secondary School	Extra classrooms
	Ga-Wally	Makobo High School	Extra classrooms
		Ooghoek Primary School	Extra classrooms
	Ramotshinyadi	Ramotshinyadi Secondary School	Exra classrooms
04	Xihoko	Mhlavasi Primary School	Extra classrooms and Admin Block
		Gwambeni High School	Extra classrooms and Admin Block
		Mdingazi Secondary School	Admin block and renovation
		Mpapalati Primary School	Admin Block
	Mookgo Block 7	Molokwane Primary School	Extra classrooms and Admin Block
		Mamoding High School	Extra classrooms and Admin Block
	Mookgo Block 6	Makgope Primary School	New Classrooms and Admin Block
		Mookgo High School	Extra classrooms and Admin Block
	Rikhotso	Nwamungololo Primary School	Admin Block
05	Mugwazeni	No primary school	New Primary School
06	Runnymede	Runnymede Primary School	New School
	Runnymede, Joppie, Mavele	All schools	Renovations
07	Modipe	Modipe School	Renovations
09		Primary schools: Khethapoye,	Extra clessrooms
		Malemela, Thlapedi, sefolwe. Mopje Secondary School and Keleleshe High school	
		Moleketla Primary	Admin block
10	Marirone	Mokutupe Primary School	Renovations
11	Lerejeni	Mapula Primary School	Extra Classrooms
	Fobeni	Sarah Primary School	Renovation
	Thapane	Thapane Primary School	Renovation and admin
	Leretjeni	No disability school	New Special school
	Mapitlula	Mapitlula school	Mobile classrooms
12	Nhlengeleti	Nhlengeleti School	3 Blocks of classrooms, 1 Admin
			Block and 1 Computer Lab
	Nwajaheni	Nwajaheni	4 Blocks of classrooms, 1 Admin Block, Toilets for foundation phase learners
	Shongani		Extra classrooms
13	Mandlakazi	Favazi and Tsakani Primary	New School
	Tarentaal	Tarentaal	Pre school, Higher Primary and
			Secondary school
15	Tzaneen	Manorvlei Primary School	8 Extra Classroom
16	Lephepane	Graighead Primary School	Extra classrooms
	Khujwana	Khujwana Combined School	Extra classrooms
	Khujwana	Shikhati Primary School	Extra Classrooms
17	Dan	Charles Mathonsi	Renovation

18	JB	Magreth Shiluvana Primary School		Extra classrooms
	Khujwana	Matimu High School		Extra classrooms and renovations
19	Nkowankowa	Progress High School		Renovations
		DZJ Mthebule		Extra classrooms
20	Dan	Magoza Secondary Sch	nool	Extra classrooms and Admin block
21	Nkowankowa	Bombeleni Primary		Need for renovation and Science
				Laboratory
		Masungulo Primary Sc	hool	Extra Classrooms and Science
				Laboratory
				Need for renovation
23	Mariveni	Shipungu High School		Extra classrooms and admin block
		Zivuko High School	~	Extra classrooms and admin block
		Tito Mboweni Primary		Admin block
24	Petanenge	Petanenge High School		Extra classrooms
	Zangoma	Totwana Primary school		Extra Class rooms
	Sasekane	Mpumulana High Scho	ol	Admin Block
	Sasekani	Tinghitsi Primary		Extra classrooms and admin block
25	Bonn	Professor High School		Toilets
		Mbangwa Primary		Extra classrooms and renovation
	Nte 1	Jacob Magamana		Extra classrooms and renovation
	Ntsako	Nyatshiri Primary		Extra classrooms and renovation
	Mulati/ Berlin	Jack Mashaba		Extra class rooms
		Mulungisi P school Scotch Mabhoko Sec S	-11	Extra Class rooms and renovations
26	Rhulani		chool	Extra classrooms and renovation Renovation
20	Nyanyukani	Dumela High School Bordeaux Primary Sch	0.01	Renovations
	Bordeaux	Allegraine	001	Extra classrooms
27	Mogapene	Mmalahla Primary Sch	ool	Extra Classrooms
27	New Phephene	Lebitso High School	1001	Renovations and classrooms
20	Pharare	Phepheni Primary Scho	01	Extra classrooms
29	Mohlatlareng	Semana Primary Schoo		Renovations
2)	Tinghwazi	Tinghwazi school	/1	Renovations
30	Tickyline – Ramalema	Mabushe High School		Extra classrooms
50	Tickyline – New Rita	Montsheng Primary Sc	hool	Extra classrooms
	Nabane	Nelson Ramodike Prin		Extra classrooms
	Marumofase	Marumofase Primary S	•	Extra classrooms
31	Lenyenye	Ramalema school		Renovations
-	Lenyenye	Pusela High School		Learners furniture
33	Mosiye	Serare Junior Secondar	y School	Renovation of classroom block
34	Mogoboya	Mogoboya Primary Sci		Extra classrooms
		2.6 HEAL	TH	
Ward no	Village		Health Fa	cility Needs
01	Ga-Patamedi, Moloko ar	nd Patamedi	New Clini	
	Senakwe			ital and EMS
	Senopelwa			of the clinic
	Maunatlala		New Clinic	
02	Lekgwareng		New Clinic	
	Mokgwathi clinic			ings and consulting rooms
	Mawa Block 12		New Clini	
03	Ramotshinyadi			of the Health Centre
	Radoo		New Clini	
04	Rikhotso		New Clini	
	Mookgo Block 7 (betwee	en Xihoko and Block 7)	New Clini	с
05	Nkambako		New Clini	c
06	Joppie, Runnymede and	Pyapyamela	Mobile Cl	inics

07	Mohlakong	New Clinic
07	Seopeng	New Clinic
	Matarapane	New Clinic
	Botludi	Mobile Clinic
	Mothomeng	Mobile Clinic
	Morwatshelha	New Clinic
08	Semarela	New clinic
09	Khebabane	Mobile Clinic
0,	Khetoni	New Clinic
	Mobye	Mobile Clinic
	Kgwekgwe	Mobile Clinic
	Thako	Mobile Clinic
	Moleketla	New Hospital
	Sefolwe	Mobile Clinic
	Jokong	Mobile Clinic
10	Marirone	New Clinic (Must operate 24 hrs) and Mobile clinic
10	Khubyana	Mobile clinic
	Motupa	New Health Centre
11	Thapane	New Clinic
11	Fobeni	New Clinic
	Lerejeni	New Clinic
	Bokhuta	New Clinic
	Mapitlula	New Clinic
	Leokwe	New Clinic
		New Clinic
10	Babanana Mandlakazi	New Health Centre
13		
	Mbhekwana	New Clinic
	Tarentaal farm	New Clinic
14	Mieliekloof farm	New Clinic
14	Maribethema, Politsi Citrus, and Noordewenke	Mobile Clinic and new clinic
15	Talana	New Clinic
16	Lephephane	New Clinic
17	Dan	New Health Centre
	Dan extension 1 and 2	New Clinic
	Mokgoloboto	New Health Centre
	Nkowankowa A	New Clinic
18	Nkomanini	New Clinic
	Mohlaba cross JB	New Clinic
19	Nkowankowa	Health Centre to be upgraded
20	Dan	Health Centre to be upgraded
21	Nkowankowa B	New Clinic
	Nkowankowa C	New Clinic
	Nkowankowa D	New Clinic
24	Petanenge	New Clinic
	Sasekani	New Clinic
	Muhlaba	Health centre and should operate 24hrs
25	Sedan	Visiting Point
	Bonn	Visiting Point
	Ntsako	Visiting Point
	Mulati	Visiting Point
	Mafarana	Health center
26	Hovheni	Visiting Point rescucitation
	Nsolani	Visiting Point rescucitation
	Hweetsi	New Clinic
	Julesburg	New Health Centre
28	Gabaza	New Clinic
28		

	Pharare Sethabaneni	New Clinic	
29	Tickyline	New Clinic	
30	Tickyline – Ramalema	New Clinic	
31	Lenyenye	New Health Centre	
32	Mokomotsi	New Clinic	
	Mohlaba cross	New Clinc	
34	Topanama	New clinic	
	Khopo	Extension of Lesedi clinic into a Health Centre	
	Khopo	Rehabilitation centre/ Traumer centre	
	2.7 SAFETY AN	DSECURITY	
Ward no	Village	Safety and Security Needs	
01	Senopelwa	New Police Station	
01	Ga-Patamedi	New Satelite Police Station	
	Morapalala	New Satelite Police Station	
02	Mohwati	New Police Station/Satelite	
02	Ga-Wally	New Satelite Police Station	
03	Rikhotso	New Satelite Police Station	
νŦ	Mookgo block 6 and 7	New Satelite Police Station	
07	Botludi	New Satelite Police Station	
07	Mothomeng	New Satelite Police Station	
	Madumane	New Satelite Police Station	
	Morwatshehla	New Satelite Police Station	
08	Relela	Upgrading of existing Satelite Police Station	
	Sefolwe	New Police Station/Satelite	
09	Mokaba	New Police Station/Satelite	
11			
11	The whole ward	New Police Station/Satelite	
13	Mandlakazi New Satelite Police Station		
	Mbhekwana	New Satelite Police Station	
	Tarentaal farm	New Satelite Police Station	
14	Mieliekloof	New Satelite Police Station	
14	Maribethema	Mobile Police Station	
16	Lephephane	New Satelite Police Station	
	Khujwana	New Satelite Police Station	
17	Dan extension 1 and 2	New Satelite Police Station	
10	Mokgoloboto	New Satelite Police Station and Visible policing	
18	Lusaka, Nkomanini, Mohlaba cross and	New Satelite Police Station	
• -	Khujwana		
21	Nkowankowa B	New Satelite Police Station	
	Nkowankowa D	New Satelite Police Station	
23	Mariveni	Satelite Police Station	
		Patrol at all Tarven	
24	Mohlaba	New Satelite Police Station at Muhlaba Head kraal	
	Petanenge	New Satelite Police Station at Muhlaba Head kraal	
	Sasekani	New Satelite Police Station at Muhlaba Head kraal	
	Zanghoma	New Satelite Police Station at Muhlaba Head kraal	
25	Sedan	New Satelite Police Station	
26	Julesburg	Satelite Police Station (24 hours)	
27	Shiluvana	New Satelite Police Station	
28	Pharare Sethabaneni, Gavaza, Julesburg and	New Satelite Police Station	
	burgersdorp		
29	Sunnyside	New Satelite Police Station	
32	Moime/Mohlava Cross and Mokomotsi	New Satelite Police Station	
34	Khopo	New Police Station	

	2.8 SPORT AND RECRE	ATION
Ward no	Location	Needs
01	Senakwe	New Sport and Recreational Facility
	All villages	Recreational facilities
	Morapalala	Community Hall
02	All villages	Grading of sport grounds
	Mawa Block 8	Community Hall
	Mokhwati	Library
03	Ramotshinyadi, Radoo and Ga-Wally	Community Hall
04	Rikhotso, Xihoko, Block 6 and 7	New Sport and Recreational Facilities
	Xihoko	Renovation of the old Xihoko Show Ground
05	Musiphana, Mugwazeni, Maweni, Malubana and	Grading of sport grounds
	Mackery	
	Mackery	New community sports ground
06	Runnymede	New Library
07	Moruji, Matarapane, Seopeng, Madumane and	New Sport and Recreational Facilities
	Morwatsehla	
	Botludi and Mothomeng	New Libraries
08	Relela, Semarela	New Library
09	Khebabane, Khetoni, Mobye, Kgwekgwe, Thako,	New Sport and Recreational Facilities
	Moleketla, Sefolwe and Jokoni	
10	All villages	Grading of Sports ground
11	Leokwe	New Sport and Recreational Facility
	Lerejeng	Upgrading of Leretjene sports field
12	Khubu, Rwanda, Malovisi, Nwajaheni, Mchengele,	One New Library
12	Shongani and Lwandlamuni	
13	Mandlakazi	Need for fencing and grassing
	Mbhekwana Tarentaal farm	Grading of sport ground
		Grading of sport ground
15	Mieliekloof Tzaneen	Grading of sport ground
15	Talana	Renovation of the Swimming Pool           New Sport and Recreational Facility
	Tzaneen	Construction of a Modern Museum
16	Flora Park	Upgrading of the Park
10		New Community Hall
	Lephephane	New Community Hall
	Khujwana	New Community Hall
17	Dan, Dan ext 2, Mokgoloboto and Nkowankowa	New Sport and Recreational Facilities
17	section A	New Sport and Recreational Facilities
18	Dan, Lusaka, Nkomanini, Mohlaba cross and	Upgrading of sports grounds
10	Khujwana	opgrading of sports grounds
	Khujwana and JB	New Community Hall
19	Nkowankowa	Upgrading of the Community Hall
19	Nkowankowa	Library
20	Dan	Upgrading of the sport ground
20	Dall	New Community Hall
21	Nkowankowa B	Upgrade Sport Field next to Sewer Plant
21	Nkowankowa D	Upgrade of Sport Field next to Bewer Fiant
	Nkowankowa D	New Sport and Recreational Facility
	Letaba Landgoed	Upgrade Sport Facility
	Nkowankowa Park near Mabhodlela and Mangatlo	Sports facilities
	store	Sports fuentites
23	Mariveni	Upgrading of sports ground
45		Tennis court and Netball grounds
24	Mohlaba	New Stadium and Library
24	Sasekani	Community Hall
	Jasukalli	

	Zanghoma	Community Hall, Library, New Sport and recreation facilities
	Petanenge	
25	Sedan, Bonn, Ntsako, Mafarana and Mulati/Berlin	New Sport and Recreational Facilities Grading of sport grounds
26	Hovheni, Nsolani, Nyanyukani, Hweetsi, Bordeaux and Masoma/Mashiloane	New Sport and Recreational Facilities
	Rhulani,	Upgrading of the sport facility and chairs, library and computer centre
	Rhulani	Upgrade of existing Sport and Recreationa Facility
27	Makhubidung	Sport and Recreational Facility
	Mokgapeng	Community Hall and support for marathon
28	Gavaza	Rehabilitation of Gavaza Show Ground
		Upgrading of soccer grounds
	Burgersdorp, Pharare and New Phephene	New Community Hall
	Pharare- Sethabaneng	New Sport and Recreational Facilities
		Upgrading of soccer grounds
29	Myakayaka, Burgersdorp, Pulaneng, Tickyline,	Upgrading of sports grounds
	Sharpville and Mohlatlareng	
30	Ramalema Cosmos, New Rita Pld Birds and Nabane	Upgrading of sports grounds
	Kazoro	
31	Lenyenye	Upgrading of Lenyenye stadium
		Rehabilitation of the old sewer into a sport
		facility
32	Moime/Mohlava Cross/Mokomotsi	Upgrading of sport grounds and
		Recreational Facilities
	Mokomotsi	Community Hall
33	All villages	Grading of sports field
34	Khopo and Thabine.	Sports center (Upgrading of existing sports
		grounds) and stadium
	Topanama, Khopo, Lephepane, Rasebalane, Thabine	Grading of sport grounds

	2.9 PARKS AND CEMETERIES		
Ward	Location	Needs	
no			
01	Senakwe Cemetery	Extension	
	Senakwe, Maunatlala, Moloko, Patamedi and Morapalala	Cemetery sanitation and water	
02	Mawa Block 12	Cemetery extension and grading of all	
		cemmetry parking	
03	Ga-Wally	New cemetery and Fencing of old graveyard	
	Ramotshinyadi, Ga-Wally and Radoo	New Parks	
04	Rikhotso, Xihoko, Mookgo block 6 and 7	New Parks	
05	Maweni and Malubana	Extension and Fencing of cemeteries	
06	New Canada	New Cemetery	
	Mavele	Extension of cemetery	
07	Mothomeng	Extension of cemetery	
	Madumane	Extension of cemetery	
09	Mopje, Moleketla, Jokong, Setoni, Sefolwe	Fencing graveyard	

	Moleketla and Mopye	Cemetery extension
10	Marirone, Motupa and Kubjana	Fencing of cemeteries
11	Thapane	Fencing of cemetery
	Babanana	Extension of cemetery
	Bokhutla	New graveyard
12	N'wamitwa	Extension of Mchengeye
13	Mandlakazi	New Park and cemetery extension
	Tarentaal	New cemetery
14	Maribethema	Need for a Tlb
16	Khujwana and Lephephane	Fencing for graveyards
17	Dan extension	New cemetery
18	Dan, Lusaka, Nkomanini, Mohlaba cross and Khujwana	New Parks
19	Nkowankowa	New Cemetery
20	Dan	New park
21	Nkowankowa B, C and D	New parks
22	Rita	New cemetery
23	Mariveni	Cleaning of graveyard
	Letsitele	Park
24	Mohlaba/Sasekani and Zanghoma	Cemetery bush clearing and water
25	Mafarana	Extension of graveyard
	Ntsako, Mulati/ Berlin and Sedan	Toilets at graveyard
26	Masoma	Fencing of the cemetery
	All villages	Clearing for parking in all cemeteries
27	Mogapene	Gate and toilets
	Makhubedung	Gate and toilets
28	Gavaza and New Phephene	New Parks
29	Harmony, Malesa, Phokongwane and Semana	Cemetries
31	Lenyenye	- Cemetery toilets and fencing of new and old
		- Lenyenye Main Entrance
		-Maintenance of parks and facilities
33	Mothopong	Fencing for new cemetery
34	Thabina and khopo	Maintenance of Parks
	Phoshoko and Maphoofolo	New Cemetery
16	Florah Park	Conversion of park to Sports Complex

2.10 POST OFFICE			
Ward no	Location	Needs	
01	Ga-Patamedi	Construction of a Post Office	
02	Mawa Block 12	Construction of a Post Office	
03	Ramotshinyadi	Construction of a Post Office	
06	Runnymede	Construction of a Post Office	
13	Mandlakazi	Construction of a Post Office	
16	Khujwana	Construction of a Post Office	
25	Mafarana	Construction of a Post Office	
26	Julesburg, Rhulani	Construction of a Post Office	
28	Burgersdorp	Construction of a Post Office	
33	Maake Headkrall	Construction of a Post Office	
	2.11 THUSONG CENTRE		
Ward no	Location	Needs	
02	Mawa Block 8	New Thusong Centre	
19	Nkowakowa Satelite offices	Thusong services	

Julesburg

26

Thusong centre

# KEY PERFORMANCE AREA 3: LOCAL ECONOMIC DEVELOPMENT

## 3.1 NEW SHOPPING COMPLEX

	Cluster			Need	
Relela		Site to be identified	ed		
Runnymede		Nwamitwa Shopp	bing Centre		
Runnymede	2			8 and Legwareng	
Lesedi				bing Centre, Ntsako showground	
	3.2 SUPPO	RT FOR LOCAL	<b>ECONOMIC DE</b>		
Ward no	Location	Needs			
01	Molototsi	Agriculture al	ong Molototsi river	, Chicken farming, Brick making,	
		sewing.	-		
	Pelana	New LED pro	jets (Sewing and b	rickmaking)	
09	Moleketla and Mopye	Market stalls			
05	Nkambako	EPWP for per	sons living with dis	sabilities	
07	Mothomeng Poultry	Poultry project	Poultry project		
	project				
11	Thapane	New Poultry I	New Poultry Farm		
Fobeni New Chicken Farm					
	Lerejeni	eni Stock Farming			
25	Tshamahansi	Open Land for	Open Land for LED		
26	Nsolani	Agricultural se			
	Hweetse	Agricultural se	chemes		
	Julesburg	Irrigation sche	Irrigation scheme and fencing		
28	Gavaza	Catlle Dam			
27	All villages	EPWP	EPWP		
34		Saw mill			
OFFICES F	OR TRADITIONAL LEA	ADERS			
Ward No		Location		Needs	1
-					1

Ward No	Location	Needs
01	Moloko, Patamedi, Senakwe	Offices
	(Mokwakwaila side), Mauantlala,	
	Mantswa and Pelane	
02	Mawa Block 8, Mokgwathi and	Offices
	Legwareng	

### **COMMUNITY HALLS**

Ward No	Location	Needs
05	Nkambako	New community hall
23	Mariveni	New community hall/pension point
26	Julesburg	Build satellite offices
16	Flora Park	New Community hall
14	Maribethema	New community hall

### IDP 2016/17 COMMUNITY ISSUES RAISED DURING THE IDP/BUDGET/ PMS PUBLIC PARTICIPATION

WARD	ISSUES
1	Grading of sports field
	Grading of internal streets
	Water reticulation at Moloko
	Maintenance of Miragoma bridge on road from Matipane

	Additional Borehole installation at Block 5 (Matsheduni) and Morapalala
	Apollo lights at Mantswa new village and Morapalala
	<ul> <li>Calverts in Pelana and Mantswa and Morapalala (Khehlakoni river)</li> <li>RDP houses in Pelana and Mantswa</li> </ul>
	New primary school     Stratagia lights in Palana and Mantawa
	Strategic lights in Pelana and Mantswa     Snood humans
	<ul> <li>Speed humps</li> <li>Water in new stands in Pelana and Mantswa</li> </ul>
	<ul> <li>Bridge at Katapi river</li> <li>Toilets at Pelana</li> </ul>
	Speed humps at Senakwe school
	<ul> <li>Cemetry toilets at Moloko</li> <li>Ublocked houses at Moloko</li> </ul>
	State of the Art school in Block 5
	Pipe to Morapalala ZCC
2	Sports and recreational facilities
2	Brigdes MawaBlock 9 (Mmakefora road) and Block 12
	Speed humps internal streets
	Mawa block 12 boreholes
	Resevoir at Mokgwathi village
	Refurbishment of Miragoma bridges
	Animal damsIn all villages
	Water reticulation     Dulk water surply at Molebusthi
	Bulk water supply at Mokhwathi     Evanging of electrification peopled at Mokewathi Block 10
	Extension of electrification needed at Mokgwathi Block 10
	Graving of internal streets to Traditional Authorities     EDWD projects for designated groups
	EPWP projects for designated groups     A palla lights At K heasthmana willogs
3	Apollo lightsAt Khesethwane village
5	• Upgrading of Wally to Ramotshinyadi and Xihoko via Joppie, Babanana-N'wamitwa connector road.
	<ul> <li>Water at Ramotshinyadi, Wally and Radoo</li> </ul>
	<ul> <li>Apollo light at Mokgwathi and Ramotshinyadi</li> </ul>
	<ul> <li>Paving of internal streets</li> </ul>
4	<ul> <li>Addition of DOC at Molokwane, Xirhulurhulu and Gwambeni schools</li> </ul>
-	<ul> <li>Regravelling of Rikhotso via Xihoko to Mookgo Block 6 to Morapalala road</li> </ul>
	<ul> <li>Emergency RDP house for orphans</li> </ul>
5	None, confirmed previous inputs
6	
	<ul> <li>Operationalisation of dysfunctional boreholes</li> <li>Water supply at N'waHorwhani new extension, Halahala, Goxela, New Canada and Mukhosani</li> </ul>
	<ul> <li>Water suppry at N warror what new extension, Halanata, Goxeta, New Canada and Mukhosam</li> <li>Installation of 4 boreholes</li> </ul>
	<ul> <li>Instantion of 4 borenoies</li> <li>Morutsi-Mavele unfinished road</li> </ul>
	<ul> <li>Interanal streets maintenance and opening at new extensions</li> <li>Low lavel bridges at New Canada part Vessela, Daniel Mathebula and Mkhawani area</li> </ul>
	<ul> <li>Low level bridges at New Canada next Vasasele, Daniel Mathebula and Mkhawani area</li> <li>Apollo lights at New Canada, N'waKhada and N'waHoryhani</li> </ul>
	<ul> <li>Apollo lights at New Canada, N'waKhada and N'waHorwhani</li> <li>Vagatation under power lines</li> </ul>
	Vegetation under power lines     DP houses VIP Toilets
9	RDP housesVIP Toilets     Word 0 willoges
7	Water pipelines from Ebenezar to Ward 9 villages
	Reservior at Makaba, Kgwekgwe and Sefolwe     Lich rate of arime at Malakatla, Manua, Kgwakgwa, Thaka, & Jakang
	High rate of crime at Moleketla, Mopye, Kgwekgwe, Thako & Jokong
	Kwanda project     New array do at Karalana, Theles, Jalana and Malakatla
	New grounds at Kgwekgwe, Thako, Jokong and Moleketla
	Renovations at Kelekeshe High School

	• Extra class rooms at Malemela and Sefolwe
	<ul> <li>New class rooms oin Khetapoye primary schools</li> </ul>
	<ul> <li>Mobile classes at Mopye high school</li> </ul>
	<ul> <li>Maintenance of roads</li> </ul>
	<ul> <li>Unfinished roads from Mopye-Sebabane-Setoni</li> </ul>
	<ul> <li>Apollo lights</li> </ul>
	<ul> <li>RDP houses</li> </ul>
10	EPWP projects
10	Illegal connections of water pipes
	• Youth unemployment
	Apollo lights installation at Kubjana hot spots
	Construction of Shopping complex at Mokete
	Ward information centre
	• Shelters for bus stop
	• Youth Talent support
	Installation of pipeline from Tzaneen dam to Thapane dam
13	Upgrading of road D3248 road
	Construction Mandlakazi Clinic
	<ul> <li>Extension of graveyard at Mandlakazi and Mbhekwani new extensions</li> </ul>
	Electricity at Mandlakazi new extensions
	Regravelling of Main internal road at Mandlakazi
	Renovation of Favasi primary school
	Construction of sports and recreation centre and community hall
	Boreholes for areas without access to water
16	Repairs of roads
	Regraveling of roads to the cemetery
	Visible policing in Haenertzburg area
	Maintenance equipment for parks
	Computers at Haenertzburg libraries
	Municipal account Internet link
	<ul> <li>Renovations and repairs at the community centre</li> </ul>
	•
17	Low level bridge at Nceve street in Mokgolobotho
	Upgrading of visiting point in Mokgolobotho
	Construction of the Reservoir in Mokgolobotho
	RDP Houses in Mokgolobotho and Nkowakowa section A
	VIP toilets in Mokgolobotho
	Apollo lights
	• Tarring of Dan ext 2 main road
	<ul> <li>Primary and secondary school</li> </ul>
	<ul> <li>Clinic at Dan extension 2</li> </ul>
	Community Hall
	Business sites
	<ul> <li>Apollo and Street lights</li> </ul>
	<ul> <li>Renovation of Nkowakowa primary school</li> </ul>
	<ul> <li>Maintenance of parks</li> </ul>
19	Conversion of Nkowakowa offices into library
17	<ul> <li>Maintenance and security at parks in Nkowakowa</li> </ul>
	<ul> <li>Maintenance of street lights and community hall</li> <li>Equipment for Nikowakowa indeer sports centre</li> </ul>
	<ul> <li>Equipment for Nkowakowa indoor sports centre</li> <li>Traffia lights at DCO four you store</li> </ul>
	Traffic lights at DCO four way stop
	Land for RDP houses
	Nkowakowa DOC entrance road
	Repairing of internal streets at Hani, Rhandzanani and Kulani streets (Nkowakowa)
	Upgrading to tar or paving at Khodesa street

	Potholes at Teba street
21	<ul> <li>Addition of Cricket pitch and in the Nkowakowa Indoor sports centre</li> </ul>
	<ul> <li>Completeion of first busstop at Nkowakowa-Mariveni road</li> </ul>
	Completion of Nkowakowa sewer
	<ul> <li>Speed humps in section C</li> </ul>
22	Mhangweni to Mafarana road
	<ul> <li>Renovation of Mhangweni Training Centre</li> </ul>
	<ul> <li>RDP Houses</li> </ul>
	<ul> <li>Refurbishment of boreholes</li> </ul>
	<ul> <li>Food parcels</li> </ul>
	Maintenance of the Alternative Roads     Ameintment of nump operators on permanent basis
	Appointment of pump operators on permanent basis
	Upgrading of B. Mkhabela secondary school
	Road signs
	Post electrification at new settlements
	Borehole drilling at Mhangweni Primary school
25	Street lights
25	Water, Boreholes & Diesel Pumps
	Construction of VIP toilets
	Electricity Vending machine
	Apollo lights
	Water and Roads in new extensions
	RDP Houses
	Waste management Drop off centres
	Construction of Bonn Comprehensive school & renovations in Professor High School
	• Shortage of staff in the clinic to operate 24 hours
	• Old age centre
	• Mafarana – Mulati road to support the library
	Uneven entrance in homes and churches
26	Roads
	Construction of road on Rhulani village
	• Internal streets
	Education
	Renovation of Dumela High
27	Road from Pulaneng, Myakayaka via Kings to Shoromone
	• Maintenace of boreholes and reserviors, Burgersdorp old mine and pipeline valves and reticulation at
	Shiluvane reserviors
	Installation of borehole at Mmalekeke and water tankers
	• Fixing cables for pumps next to Switcher Rakgoale to the reservior.
	Overhead bridge at Masehlane to Bokgaga high school
	• Satellite office next to the library
	• Street lights at strategic areas, Mogapeng, Sonkwane, Shoromone, Shilubane, Mmalekeke,
	Makhubidung, CN Hospital, Matselapa and Mineview.
	RDP houses and sanitation
	Lower primary school at Mineview and Sonkwane
	• Ward 27/Bulamahlo marathon to be budgeted
	• Formalisation of sites at Sonkwane, Kayalami, Ghana farm, Matshelapata and Burgersdorp extentsions
	<ul> <li>Conversion of Bokgaga high school old ladies hostel to TSC</li> </ul>
	<ul> <li>Fencing at Sonkwane cemetery and toilets</li> </ul>
	<ul> <li>EPWP and youth project support</li> </ul>
	<ul> <li>Road from ZCC hospital view via Pharare, Mogapeng to Solane</li> </ul>
	<ul> <li>Speed humps and pedestrian crossing at Khayalami, Mmale HP school, Matsehelapata Judas tuckshop</li> </ul>
	and Kings 2
	Street naming and sign boards

	Patching of Tours and R36 roads to Tours dam
	Revitalising of Tours Co-op & Reamogeleng project and Burgersdorp mine
	Maintenance and beautification of Bokgaga High School
	Marobane Primary school and ablution blocks
	Ablution blocks Marobane primary school
	Community hall at Mogapene and recreation centre at Makhubidung
	Maintenance of internal streets
	• Regravelling of street from shiluvane health centre via Shiluvabe west farm to Mpotle cemetery, From
	Bokgaga High school corner to Shiluvane primary via library and form tar road Butterfly ground to
	Legobareng cemetery.
28	Upgrading of CN Phatudi road via New Phephene to Mokgapeng clinic to tar
	Closing of Dongas at New Phepene
	Regravelling of main streets at Pharare, Sethabaneng and new Phepene and Gabaza
	Regravelling of internal streets leading to Timangeni school at Burgersdorp
	Culverts at Burgersdorp
	Speed humps at Burgersdorp
	Boreholes installation at Gabaza and water tanks at Burgersdorp and Gabaza
	VIP toiltes
	Electricity at extensions
	Strategic lights at New Phepene and Pharare
	• 400 houses
	Fencing of cemeteries at Gabaza and Madawa and new Phepene
	Allocation of dumping site at Phepene, Pharare, Burgersdorp and Gabaza
29	Draft accepted and endorsed the community needs as raised previously
32	Job opportunities
	Local economic development
	• RDP houses
	• Toilets
	Renovations of Sekaba High school
	Borehole at Ramodike bar lounge
	Internal streets
	• Library
	Community Hall
	Clinic at Mohlaba cross and Special school
	Maintenance of roads at Moime
	Sports and recreation facilities
	Drop off centres
	Upgrading from gravel to tar: Lydenburg road to graveyard
34	Speed humps
	• Regravelling of internal streets, crèches, clinics, churches, cemeteries, and Thusong service centre
	• Low level bridge at Mokhapa, Mogabe, Matapa, Leseka, Ramoshaba, Mahlogwe, Serurubele and
	Topanama
	• Upgrading of Marakeng to Lephepane to Craighead and ga Makhokho from gravel to tar
	Renovations on rebuilding of Mogobya school, Mokhapa and Thabeng primary school
	• Financial assistance for OVC
	Construction Lephepane admin block
	Ablution facilities at Mahlane and Ramoba schools
	• Drop off centres
	• Shopping centre
	• Saw mills
	Co-operative, CWP and agricultural support
	• Water
	Police station
	Library
	Community hall and Sports and recreation facilities
	Clinic

#### IDP 2017/18 COMMUNITY ISSUES RAISED DURING THE IDP/BUDGET/ PMS PUBLIC PARTICIPATION

WARD	Date	COMMUNITY NEEDS/ISSUES RAISED	Number Attended
1	23-04-2017	<ul> <li>Demarcation of sites at Mantswa, Pelana, Senakwe, Maunatlala, Moloko &amp; Morapalala villages</li> <li>Local roads to graveyards at Moloko, Maunatlala, Patamedi, and Morapalala cemeteries</li> <li>Cemetry fecncing at Pelana, Moloko, Patamedi, Maunatlala, Morapalala and Senopelwa</li> <li>You employment in all villages which includes co-operative support</li> <li>Funding of existing co-operatives at Maunatlala Drop-In- Centre and Senakwe Brickyard</li> <li>Upgrading of Pelwana reserviour (Next to Mosibihla café).</li> <li>New reserviour at Senopelwa mountain along tar road</li> <li>VIP toiltes in all villages</li> <li>New Admin block at Mabjepilong Primary School</li> <li>VIP toilets for persons living with disabilities</li> </ul>	
2	23-04-2017	Education     State of art school     Renovations of Admin blocks and air     conditioners     Computer laboratories	84
		<ul> <li>Library in Mawa block 8 and 12</li> <li>New secondary school in Mawa Block 9</li> <li>Health</li> <li>New Clinic in Legwareng</li> <li>Upgrading of Mokgwathi clinic to health care centre</li> </ul>	
		<ul> <li>New clinic at Mawa Block 12</li> <li>Road and transport <ul> <li>Mawa Block 9- Upgrading Taulume to Mokgwathi</li> <li>Upgrading of Mokgwathi to Lekgwareng</li> <li>Maintenance of Mawa Block 9 bridge(urgent)</li> <li>Roads to graveyards in Mokgwathi Block 11, Mawa Block 9, Legwareng, Mawa Block 8</li> </ul> </li> </ul>	
		<ul> <li>and Mawa Block 12</li> <li>Parking         <ul> <li>Mawa Block 9 – Legwareng, Mokgwathi Block 11, Mawa Block 8 and 12</li> <li>Road Traffic light</li> </ul> </li> </ul>	
		<ul> <li>Mokgwathi four way</li> <li>Speed humps</li> <li>All villages except Mawa Block 9</li> <li>Electricity</li> </ul>	
		<ul> <li>Legwareng village extensions</li> <li>Mokgwathi Block 10 and 11</li> <li>Strategic lights</li> </ul>	
		<ul> <li>All villages</li> <li>Safety and Security <ul> <li>Satellite police station at Mokgwathi</li> </ul> </li> <li>Water &amp; Sanitation</li> </ul>	

		<ul> <li>Bulk water supply to Legwareng village</li> </ul>	
		<ul> <li>Bulk water supply to Legwareng vinage</li> <li>-Sanitation facilities in all villages</li> </ul>	
		Housing	
		<ul> <li>Need RDP houses in all villages</li> </ul>	
		• LED	
		<ul> <li>Need of shopping centre in Mokgwathi</li> </ul>	
		<ul> <li>Dipping tank for cattle at Legwareng</li> </ul>	
		<ul> <li>Cattle dam in Mawa Block 9 and 12</li> </ul>	
		Special Programmes	
		<ul> <li>Youth Information centre</li> </ul>	
		<ul> <li>Disability friendly VIP toilets</li> </ul>	
3	30-04-2017	• Radoo	70
		• Erection 2 Apollo lights next to visiting point and	
		graveyards	
		<ul> <li>Energising of existing apollo lights</li> <li>Access toad to Mapheto school and low level bridge</li> </ul>	
		<ul> <li>Access toad to Mapheto school and low level bridge to Ndzungulwane lower primary school</li> </ul>	
		<ul> <li>Bridges at Mhani Xikweni streets</li> </ul>	
		<ul> <li>9 classrooms at Radoo village</li> </ul>	
		<ul> <li>RDP houses for the destitute</li> </ul>	
		<ul> <li>Community halls in all the villages</li> </ul>	
		• Fencing and security at boreholes	
		• Cattle water dam	
		• Ga- Wally	
		• New Apollo light next to Morwatshehla Moshate	
		Ramotshinyadi	
		<ul> <li>Apollo lights at Boreholes</li> </ul>	
		<ul> <li>Electrification of new stands</li> </ul>	
		<ul> <li>Access road next to ZCC from Papala-Malapane Peter</li> </ul>	
		from Modika to periodic river cross to new stands	
		• Bridges from the borehole to the Ramotshinyadi grave	
		yards	
		• Tar road from Ramotshinyadi via Makobe high (ga-	
		wally)	
4	20.04.2015	Health awareness on Waste disposal	1.(1
4	30-04-2017	• Satellite police station at Rikhotso, Block 6 and 7	161
		Clinic at Rikhotso village	
		• Water taps at Xihoko Matshila pata	
		Community hall	
		Apollo lights	
		Kamela road linking Ward 4 and Mawa	
		Renovation of Makgope Primary School	
		Connection of Nkambako water pipeline to Rikhotso reservoir	
		• Youth Empowerment for small micro and medium enterprises	
		• Water supply at Rikhotso new stands	
		• Bridge at Block 7	
		Repair of Rikhotso to Xihoko bridge	
5	20.04.2015	Water pipeline to feed reservoir at Block 6	1(0
5	30-04-2017	• High rate of crime in the area.	160
		• Internal streets at Mackery to be graveyard	
		• All streets to be cleared in all villages	
		• A need for speed humps	
		Tarred road from Risaba to Musiphani	
		• Need supply of water through taps at Musiphani	
		• Install Apollo lights at Ralph bus stop and another one at the	
		centre of both bus stops	

	<ul> <li>More boreholes needed in Mothomeng.</li> <li>Equip the boreholes in Mothomeng.</li> <li>Water tankers should supply water regurlaly whilst</li> </ul>	
	• Borehole needed in Botludi village	
7	Cleaning and Fencing of Joppie Cemetery.     RDP houses     Water	
	<ul><li>Community hall</li><li>Regravelling of roads</li></ul>	
	needs for Street lights.	
	P School, Shongani, Hlemulani restaurant, Mogoboya, Taxi rank	
	<ul> <li>All public areas like taverns, dollar chivirikani, crèche, Mavhavaza</li> </ul>	
	<ul> <li>Joppie Agricultural project</li> </ul>	
	<ul> <li>Apono rights</li> <li>Mkhosana road needs to be tarred</li> </ul>	
	<ul><li>Poultry farming</li><li>Apollo lights</li></ul>	
	Brickyard     Boultry forming	
	Sewing project	
	• LED old age center needed	
	Electricity at Mavele New stand	
	<ul> <li>A need for a low level bridge due to a river</li> </ul>	
	<ul> <li>Request for a waste bin</li> </ul>	
	<ul> <li>Electricity at New Canada and Internal street</li> </ul>	
	<ul> <li>Ritavi Water Scheme not supplying water in all the villages</li> </ul>	
	<ul><li>Cattle Dam at Joppie</li><li>There is a Dam in Runnymede no water</li></ul>	
	<ul> <li>D3131 Runnymede to Pjapjamela</li> <li>Cattle Dam at Joppia</li> </ul>	
	Connector road Mavele to Banabana     D2121 D monored to Discissional	
	Reservoir at Mkhosana	
	• Blue moon road to Joppie need re –gravelling	
	• A need for water at a new settlement along Murutjie road	
	• Joppie main road not maintained taxi drivers refuses to drive in	
	<ul> <li>Provide water tankers while awaiting for pipe lines</li> </ul>	
	<ul> <li>Waited for streets light for decades now</li> </ul>	
	school kids	
	<ul><li>bridge</li><li>Blue moon road crossing to Ngwazana school needs a bridge for</li></ul>	
	A bridge needed from Nduna Malatjie to Vasasele school needs a     bridge	
	• From Nduna halala to graveyard needs a low level bridge	
6	Low level bridge from Nduna Halahala road to Muritjie	
	Low level bridge at Mugwazeni and clearing of bushes	
	• Request for clearing of bush at Malubana next to the main road	
	awaiting for RAL to respond	
	<ul> <li>Grading of Risaba to Musiphani road continuously while</li> </ul>	
	<ul> <li>A fleed for Library</li> <li>Allocation of farms amongst the beneficiaries</li> </ul>	
	<ul> <li>Local business people to be empowered</li> <li>A need for Library</li> </ul>	
	<ul> <li>Mayors bursary should benefit 5 pupils per wards</li> <li>Local business people to be empowered</li> </ul>	
	<ul> <li>Job opportunities</li> <li>Manage human should have fit 5 musile negative.</li> </ul>	
	• A need for shopping complex	
	• Sports grounds to be gravelled all the time	
	<ul> <li>Low level bridge at Hetiseka street</li> </ul>	

	-			
			• There is need for a sports complex which should be	
			priotised in coming financial year.	
		•	Roads & Transport	
			• Paving of roads to schools, traditional authority and health	
			facilities.	
			• Paving of road from Morutji to Kheopeng should be	
			priotised.	
			• Paving or tarring of road from Madumane to Morapalala.	
			<ul> <li>Road maintenance should be priotised</li> </ul>	
			<ul> <li>Parking bays are needed in town as there is a lot of</li> </ul>	
			congestion	
			<ul> <li>Provide adequate transport to town</li> </ul>	
		•	Electricity	
			• Apollo lights at Mothomeng	
			• Electrification of extension	
		•	Health	
			<ul> <li>Clinics should operate 24 hours</li> </ul>	
			<ul> <li>Employ more nurses at the clinics</li> </ul>	
		•	LED	
			<ul> <li>Provide training and finance for small business</li> </ul>	
			development	
			<ul> <li>Create employment opportunities for youth</li> </ul>	
8	23-04-2017	•	Roads	72
			<ul> <li>From Relea bus stop to graveyard via Semarela</li> </ul>	
			reservoir	
			<ul> <li>Relela bus stop to Fobeni tar road</li> </ul>	
			<ul> <li>Sethong bus stop via Mosate street to graveyard</li> </ul>	
		•	Low level bridges	
			<ul> <li>Sangoma street to Sethong Primary School</li> </ul>	
			<ul> <li>Relela bus stop to Gideon Street</li> </ul>	
			<ul> <li>Mphatasediba to Setheeni</li> </ul>	
			<ul> <li>Shapri to Relela Primary School</li> </ul>	
			<ul> <li>Ramalepe to Seepe tavern</li> </ul>	
			<ul> <li>Mashapu to Monareng</li> </ul>	
			<ul> <li>Semarela Secondary School to Botludi</li> </ul>	
			<ul> <li>Sepeilana to Eric Mafumara</li> </ul>	
			<ul> <li>Septematic to Entermatumata</li> <li>Seetheeni to Semarela sports ground</li> </ul>	
		•	Water-	
			<ul> <li>Relela two big reservoirs and water reticulation</li> </ul>	
			<ul> <li>One big reservoir at Sethong Mountain and water</li> </ul>	
			reticulation	
			• Two new borehole at Mmabanyana	
		•	Apollo lights	
			• Relela $(4)$	
			<ul> <li>Sethong (2)</li> </ul>	
			• Semarela (3)	
			<ul> <li>Setheeni Mphatasediba &amp; Ramaphelo (2)</li> </ul>	
9		•	Paving of Thako Sefolwe to Kherobeni road link to Greater Letaba	108
			municipality	
		•	Paving of Mopye to Sebabane Section to Makaba road link to	
			Greater Letaba municipality	
		•	Sefoto road maintenance	
		•	Maintenance of potholes from Kelekeshe High school	
		•	Storm water control at Pilusa	
		•	Road from Mabake to Headman Rabothata	
		•	Stone pitching at the sides of the road to Mopye village	
		•	Water pipes at Sakuneka	
		•	Bridge next to Moleketla Primary school	
	1 · · · · · · · · · · · · · · · · · · ·		DIAGO HOAT IU MUUKKUIA I IIIIAI Y SUIUUI	1

		•	Setone low level bridge	
			-	
		•	Bridge next to Ramoho	
		•	Donga prevention next to Star at Boima to Bophesese	
		•	Gabion next to Masia	
		•	EPWP projects	
		•	Kgwegwe community sports ground	
		•	Grading of roads to graveyards	
		•	Demarcation of sites at Thako & Jokong villages	
		•	Installation of steel pipeline from main pipeline at Motupa to	
			Mopye & Kgwegwe Reservoir	
		•	Raising of Thapane plant pipeline from Tzaneen dam	
		•	Water pipeline from Politsi & Modubung dam	
		•	Sanitation projects	
		•	Street lights next to each borehole	
		•	Apollo lights in all villages	
		•	Security guards at boreholes	
		•	RDP and emergency houses	
		•	Mobile clinic	
		•	New clinic at Moleketla	
		•	Classrooms at Mopye high School	
10	10-04-2017	•	Tarred road from Motupa to Marirone and Kubjana to Marirone	109
		•	Paving of streets	
		•	Apollo lights at Kubjana and Marirone	
		•	New or extension of cemetery at Kubjana village	
		•	Grading of Mohlatlego Machaba sports ground	
			Raising of Pholoahlaba Primary school	
		•	Raising of Filoloainaba Filinary school	
		•	Kubjana village	
			• Paving of road to graveyard	
			<ul> <li>3 Apollo lights</li> </ul>	
			• Running water	
			• Library	
		•	Motupa village	
			• Running water	
			• Paving of streets zone 2 and 3	
			• Apollo lights	
			• Graveyard side	
			• Speed humps at Moyafalo enterprises	
		•	Maririone village	
			• Tarring of Marirone main road	
			• Paving of streets	
			• 2 Apollo lights	
			<ul> <li>Running water</li> </ul>	
			• Sports centre	
			<ul> <li>Paving road to graveyard</li> </ul>	
11		•	Water	
			<ul> <li>Energize or electrify boreholes at Babanana</li> </ul>	
			<ul> <li>Repair pipelines damaged during road construction</li> </ul>	
			<ul> <li>Iron/ metal pipes must be used during reticulation</li> </ul>	
			<ul> <li>Refurbishment/ upgrade of Thapane water scheme</li> </ul>	
			• Bokhuta village must be priotised in terms of water supply	
		•	Sports	
			<ul> <li>Complete Leretjeng sports ground</li> </ul>	
			• Provide ablution facilities at sports ground	
			• Construction a sports complex for Relela cluster	
		•	Roads & Transport	
			<ul> <li>Maintenance of Thapane to Morutji road</li> </ul>	
L	1	1	······································	1

	1		1
		<ul> <li>Paving of internal streets should be included the next financial year 2017/2018</li> </ul>	
		<ul> <li>Low-level bridge at Babanana</li> </ul>	
		<ul> <li>Paving of roads to school should be priotised.</li> </ul>	
		<ul> <li>Provide road signs and sign indicating villages</li> </ul>	
		<ul> <li>Paving of road from Babanana to Goshele</li> </ul>	
		<ul> <li>Regravelling of damaged roads</li> </ul>	
		• Tarring or paving of road from Relela bustop to Peta	
		Teanet café	
		Education	
		• Mapitula school need renovation	
		• Build ablution facilities in all schools	
		• Sarah primary school needs admin block and ablution	
		facilities	
		• Electricity	
		<ul> <li>Apollo lights in all villages and at the Thapane water</li> </ul>	
		scheme	
		<ul> <li>Finish the outstanding 7 projects which were not</li> </ul>	
		completed.	
		• Post connections in new stands	
		• Health	
		• Clinics must be built in the ward	
		• Construct pay points in all the villages	
		• LED • Build Information centre in the ward	
		<ul> <li>Land &amp; Housing         <ul> <li>Municipality should demarcate sites at Thapane</li> </ul> </li> </ul>	
		<ul> <li>Demarcation of business sites at Leokwe.</li> </ul>	
		<ul> <li>Fencing of graveyards in the ward must be prioritised in</li> </ul>	
		the coming financial year	
13	27-04-2017	Shopping complex to be constructed at Mandlakazi	187
_		<ul> <li>Construction of clinic at Mandlakazi as a matter of emergency</li> </ul>	
		Need for Apollo lights	
		• Request for Reservoirs to be cleaned so that they can supply	
		water	
		• Fencing and grassing	
		• Opening of the new pay point	
		Boreholes at Mandlakazi	
14		• Low Level Bridge at letaba River Estate, Extension93 Tzaneen	
16	08-04-2017	Housing	98- Khujwana
		<ul> <li>700 RDP houses for all villages</li> </ul>	
	-Khujwana	Roads & Transport	16-
		<ul> <li>Paving of streets at Serurubele to Topanama</li> </ul>	Haenertzburg
	12-04-2017	<ul> <li>Resurfacing of the roads to the cemetery and</li> </ul>	
		to the Municipal dumping side in	
	Haenertzburg	Haenertzburg.	
		<ul> <li>Paving of streets to Khujwana graveyard(+/-</li> </ul>	
		2kms) in the <b>2017/18 fy</b>	
		<ul> <li>Paving of Graveyard parking at Khujwana</li> <li>(+/ 800 gravers meters)</li> </ul>	
		(+/-800 square meters)	
		<ul> <li>Paving of Khujwana primary school street</li> </ul>	
		<ul><li>(+/-2km)</li><li>Storm water control at D3762 in Khujwana</li></ul>	
		<ul> <li>Storm water control at D5/62 in Knujwana</li> <li>Pedestrian crossing bridge from Khujwana</li> </ul>	
		• Pedestrian crossing bridge from Knujwana village crossing to Letsitele river	
L		vinage crossing to Letsitete fiver	

	1		
		<ul> <li>Low level bridge at Masethane near Khujwana graveyard, Makamu and Sephusephu</li> <li>Household stands numbering in Khujwana village</li> <li>Upgrading of gravel to tar of road D3762 from Lenyenye-Moime-Khujwana</li> <li>Fencing of Khujwana graveyard (+/-1600m and new gate</li> <li>Fencing of Topanama graveyard</li> <li>New shopping complex between Khumbula and Magangana</li> <li>Apollo lights in Khujwana(4) and Topanama(2)</li> <li>Street lights in Khujwana to Lenyenye road</li> <li>Health &amp; Welfare         <ul> <li>New clinic at Middlekop</li> <li>Repair of the second water storage tank for the village</li> <li>Upgrading of the electricity infrastructure in Haenertzburg</li> <li>Maintenance of the Community Centre and library</li> <li>Replacement of the broken streets lights</li> </ul> </li> </ul>	
17	07-05-2017	Schools at Mokgolobotho extension 2	67
		Cleaning of Nkowakowa cemeteries	
		• Access roads from Nkowakowa section A to section B	
		• Quality bridge at TEBA	
		• New Street lights at Dan extension	
		Apollo lights at GDC refurbish     Mointempres of street lights	
		<ul><li>Maintenance of street lights</li><li>New residential sites</li></ul>	
		<ul> <li>Bush clearing at Park next to BUSAF road St George and</li> </ul>	
		Meridian schools	
		• Upgrading of stadiums and installation of swimming pools	
18		Nkomaneng	
		Watar	
		• Water • Revitalisation of the pipe line which supply water	
		within 15 stand pipes start Mlamblo joining	
		Shingange families crossing from Nkowankowa	
		D(Mbamba) to Mayimele Spaza	
		<ul> <li>Additional stand pipe that must installed at Lassie Spaza and Sesana Street</li> </ul>	
		Housing	
		• The target is 300 families	
		Sanitation	
		• The fast tracking of the finalization of the sewer	
		system that has been installed at Dan village and facilitate the operation of the sewer system (Mopani)	
		Roads	
		<ul> <li>Upgrading from gravel to tar from Mlambo to Testing Ground</li> </ul>	
		Grading of access roads	
		<ul> <li>Entrance from easy driving school connecting</li> </ul>	
		<ul><li>Marceds</li><li>Lindiwe shebeen crossing Litsitele river down to</li></ul>	
		<ul> <li>Lindiwe shebeen crossing Litsitele river down to Marito school school</li> </ul>	
		<ul> <li>Access road from bright Morning star School connect</li> </ul>	
		Lusaka tar road	
		Bridges	

		<ul> <li>Low level bridge site Bright Morning star school</li> </ul>	
		<ul> <li>Dan leads to Hosana Graveyards</li> </ul>	
19	26-04-2017	<ul> <li>Six Apollo lights in all sections</li> <li>PVC pipes due to the recent leakage of Steal pipes</li> <li>The road from Nkowankowa to Busan need to be repaired/paved</li> <li>Need of pavement on the roads</li> <li>Maintenance of internal street</li> <li>Renovation of toilets at grave yard</li> <li>Renovation and alterations of Banking Hostel to training centre</li> <li>Gymnasium</li> <li>Swimming pools</li> <li>Replacement of the park with dwelling houses</li> <li>Renovations of Nkowakowa stadium and community hall</li> <li>RDP houses and Libraries</li> <li>Tar road /pavement at Hani and Codesa street</li> <li>Library- Municipality can turn the old building at town manager's office at Nkowankowa offices to be library</li> <li>Pavement at all internal streets</li> <li>Additions of Apollo lights</li> <li>Bridge at Industrial side</li> <li>24 hour water reticulation</li> <li>Swimming pool</li> </ul>	196
		• Utilization of open space for building of decent RDP houses	
		<ul><li>like Seshego on the road to Benfarm</li><li>Cancellation of all debts an start fresh with revenue generation</li></ul>	
20		<ul> <li>Auditoruim in Magoza Primary School</li> <li>Extra 8 apollo lights</li> <li>Youth centre</li> <li>Sewer</li> <li>Internal Street</li> <li>Road from Magoza to main road to be tarred</li> </ul>	
29		<ul> <li>They need youth sport facilities and programmes</li> <li>Myakayaka, Tikyline and Pulaneng - are in need of schools, access road and bridges, gravel of roads, water and toilets</li> <li>Pulaneng needs small bridges</li> <li>Bulk water &amp; reticulation</li> <li>Grading of streets</li> <li>Myakayaka- there are tanks that are empty and not working</li> <li>They don't want graveling, they need pavement</li> <li>People who monitor the opening of water in the ward they need payment (salary)</li> <li>50% of 12 million for bridges to help the road next to Napscom</li> </ul>	
30	30-04-2017	<ul> <li>Paving of all roads to schools</li> <li>Calvert on road to Motsheng primary school</li> <li>Pavement of all roads to graveyards</li> <li>Water reticulation on pipelines from Thabina and Tours dams</li> <li>Additional borehole at Tickline Ramalema/Headman Malesa</li> <li>Sports field at Nabane village</li> <li>3 Apollo lights</li> <li>Job creation projects</li> </ul>	123

32	30-04-2017	Water in all villages connected to households	62
		Paving of Access road to all graveyards	
		Paving of roads to schools	
		Community library	
		Community hall	
		• Gymnasium	
		Regravelling and additions of sports fields	
		Bridge next to Moime Primary schools	
		• Electricity to the extension of Ventor park village.	
		Drainage and storm water control in all roads	
		School at Ventor park	
		Crèche at Ventor Park	
		Apollo lights in all villages	
		Regravelling of internal streets	
		• Paving of Mateteng & Ramokako road and Shikwambana bus stop	
		Primary school at Wisani New stands	
		Bridge at Mokonyane	
		Clinic at Mohlaba cross	
		Graveyard at Vento Park	
		• Upgrading from gravel to tar at Sure road to Lydenburg	
		<ul> <li>Fencing of graveyards</li> </ul>	
		• RDP houses	
		• Job creations	
		Sanitation facilities	
		Electricity vending machine	
		Donga management at Sekaba bridge to Moime clinic	
33	23-04-2017	Low level bridges at Gamatlala	75
		Depatjeng Electricity	
		Paving of Roads to Mafutsane, Lekgolo, Maake Primary,	
		Mogoboya Primary, Ramoba High, Thabina Primary and Modupi	
		Primary schools	
		Internal streets	
		Sports ground	
		Blocked toilets	
		• Fencing of graveyard in Moime, Rakoma, Ga-Sape, Leolo,	
		Bokgaga, Mmaphala and Mothopong	
		Paving of Moime clinic and Mogoboya clinic	
		Paving of Bathabina Traditional office	
		Maintenance of Moime tar road	
		• Speed humps at Leolo tar road and within all villages	
		Calves	
		Bus stop shades	
		Apollo lights next to schools and crèche	
		Disability centre is needed at Leased cluster	
		• Street lights in all villages	
		Regravelling of access roads to all graveyards	
		Community Hall	
		RDP houses at Mphame village	
		• Low level bridge between Ramoba and Leolo village, bridge between Batlhabine clinic and Madikizela extension	
		Clearing of ground and access road next to Bakgaga Tribal office	
			1
		• Water at Tsidinko. Madipudi and resuscitation of dam and reservoir	
		······································	
		Stretching/Widening of Mathale village main road	
		• Stretching/Widening of Mathale village main road	

<b></b>	
	• Library
	<ul> <li>Provision of security guards at cemeteries</li> </ul>
	Road signs in all villages
	Maintenance of Mmaphala road
	Rain harvesting materials
	Street names
24	Palisade Fencing are needed on the road to ZCC`
34	• Education
	Relocation of Craighead School
	<ul> <li>Renovation of classes at Mokhapa High School</li> </ul>
	<ul> <li>Admin block, extra classes and shelter for</li> </ul>
	feeding scheme at Leseka Primary School
	<ul> <li>Admin block, Renovation of classes and Ablution</li> </ul>
	block at Mohalane High School
	<ul> <li>Drop off centre at Maje Primary School</li> </ul>
	<ul> <li>New Primary School at Longvalley Civic</li> </ul>
	• Health
	<ul> <li>24 hours services of Lephepane clinic</li> </ul>
	<ul> <li>Renovations for clinic and Nurses houses</li> </ul>
	<ul> <li>Upgrading of clinic to Health Centre</li> </ul>
	<ul> <li>Mobile clinic at Mahlogwe village</li> </ul>
	5 5
	<ul> <li>Road and transport</li> <li>Paying of roads to clinic and schools gravevards</li> </ul>
	r uting of rouge to ennie and sensors, grute jurds
	and Thusong centres
	<ul> <li>Paving of sand sealed road form Lephepane</li> </ul>
	bridge to cattle dip site
	<ul> <li>Paving of road from Ntshaintshai, Mamojele to</li> </ul>
	Matapa cemetery road
	<ul> <li>Paving of Mmarakeng, matapa, leseka school to</li> </ul>
	cemetery road
	<ul> <li>Paving of Matapa to Craighead school</li> </ul>
	<ul> <li>Gravelling of internal streets in all villages</li> </ul>
	Strategic lights at:
	<ul> <li>Lesedi Thusong centre</li> </ul>
	<ul> <li>Matapa café</li> </ul>
	<ul> <li>Leseka Primary school</li> </ul>
	<ul> <li>Mmarakeng</li> </ul>
	<ul> <li>Ga-Makhora</li> </ul>
	<ul> <li>All schools</li> <li>Khopho Cattle dip</li> </ul>
	Khopho Cattle dip
	• Electricity
	<ul> <li>Ga-Mantshi extension</li> </ul>
	Civic Extension
	Water & Sanitation
	<ul> <li>Maintenance of Mahlogwe water reticulation</li> </ul>
	pipes
	<ul> <li>Maintenance of boreholes</li> </ul>
	<ul> <li>Toilets in all villages</li> </ul>
	• Housing
	<ul> <li>600 RDP houses and 100 emergency houses</li> </ul>
	Thusong Centre/Multi-Purpose centres
	<ul> <li>Community hall, Sports facility, Disaster centre,</li> <li>Library and past office Multipurpose carrying</li> </ul>
	Library and post office Multipurpose service
	centre
	• Graveyards
	<ul> <li>Extension of FNB cemetery</li> </ul>
	<ul> <li>Paving of Maphoofolo cemetery road and fencing</li> </ul>
	and toilets
•	

	<ul> <li>Paving of Phoshoko cemetery road and fencing, toilets and low level bridge</li> <li>Paving of Longvalley cemetery road</li> <li>Paving of Mantsi cemetery road</li> <li>Mmatseu cemetery road paving, toilets, low level bridge and fencing</li> <li>Leseka cemetery road paving, toilets, low level bridge and fencing</li> <li>Mamokutupu cemetery road paving, toilets, low level bridge and fencing</li> <li>Mamokutupu cemetery road paving, toilets, low level bridge and fencing</li> <li>Mmanakana cemetery road paving, toilets, low level bridge and fencing</li> <li>Mmanakana cemetery road paving, toilets, low level bridge and fencing</li> <li>Mamatladi cemetery road paving, toilets, low level bridge and fencing</li> <li>Ramatladi cemetery road paving, toilets, low level bridge and fencing</li> <li>Makakeng cemetery road paving, toilets, low level bridge and fencing</li> <li>Makakeng cemetery road paving, toilets, low level bridge and fencing</li> <li>Makakeng cemetery road paving, toilets, low level bridge and fencing</li> <li>Makakeng cemetery road paving, toilets, low level bridge and fencing</li> <li>Makakeng cemetery road paving, toilets, low level bridge and fencing</li> <li>Makakeng cemetery road paving, toilets, low level bridge and fencing</li> <li>Makakeng cemetery road paving, toilets, low level bridge and fencing</li> </ul>
35 01-05-2017	<ul> <li>GTM must take the water authority</li> <li>In need of clinic</li> <li>Mokhomotsi,sunnyside,bridges and mafahla cafe need Apollo lights</li> <li>Hospital view needs water</li> <li>In need of Stand for Economic development and entertainment</li> <li>They need bridge next to Ramalema driving school</li> <li>In need of tar road from Sunnyside to Mokomotsi</li> <li>In need of Borehole and reservoir in Semana school</li> <li>In need of Borehole and reservoir in Semana school</li> <li>In need of electricity next to masters</li> <li>Signage</li> <li>Need tar road in Mokhomotsi</li> <li>Need tar road in Mokhomotsi</li> <li>Need tar road in Semana</li> <li>Waste Bins to be allocated in ward 35</li> <li>Allocation of speed humps</li> <li>Community hall next to maake clinic</li> <li>Close the potholes</li> <li>Job opportunities</li> <li>Maake primary school need renovation</li> <li>RDP houses are needed</li> <li>Uncompleted RDP</li> <li>Road at induna Maenetja need to be fixed ( when is raining kids are not going to school )</li> </ul>

WARD	Date	COMMUNITY NEEDS/ISSUES RAISED
1		Support for NGO's and co-operatives
5		<ul> <li>Community Hall</li> <li>Pedestrian crossing at Manyunyu and Vhulakanjhani</li> <li>Upgrading of Musiphane to Risaba road (8km D-road)</li> </ul>
6		Morutsi to Mavele Bermuda road must be completed

7	Paving of Relela roads to headmen, schools, graveyards and clinics
	Security services in Relela clinic and community hall
	Maintenance and repairs of Road to Mopye
	<ul> <li>Sports facilities and equipments at Madumane sports ground</li> </ul>
	• Support to Environmental projects (Waste Management projects)
	Disaster management services phone availability
	Indigenous games equipment for Relela cluster.
8	• Give community a chance to input on the innovation programmes as a core value
	of GTM
	Financial aid for the students must prioritize poor families
	Apollo lights at Kgwegwe
	Support for elderly women sports in Relela
	Youth Development
9	Ambulances & Firebrigade services for Relela cluster
	Land & water for Agricultural activities
	• Expansion & upgrades of water catchments
	Upgrading of Relela road
	Completion of Leretjeng stadium
	Upgrading of Relela Satelite police station
	Urgent attention for malaria control
	• Lease payments for ESKOM Land
	• 12 km road have falling rocks
	Construction of Pedestrian crossing to schools
	Provision and monitoring of water tanks
	• Paving of road to lapeng
	• Water
	• Additional RDP houses (only 7 built so far)
	Upgrading of road that connector the GLM and GT
	Apollo lights
	• Constructed dam which was never used.
28	Upgrading of streets to graveyards & schools
-	
33	• Establishment of People's forum to liase with communities for waste water
	management
	Convening of report back meetings
	• Water shortage in ward 34 & 35
L	

# **Submission of needs by Transport Forum**

# 12 March 2018, Council Chamber

- a. Cars blocking buses at the rank- need policing
- b. One way at NTK blocked by cars- need policing
- c. Pothole in the bus rank- maintenance
- d. Parking area for buses-need to be submitted as IDP, place and budget,
- e. Temporary permits to be increased from 3 to 6 months-to be referred to the dept. of transport
- f. Nkowakowa taxi rank-Apollo lights-
- g. Car wash bay
- h. Structure that is leaking (drainage system)
- i. Letsitele taxi rank structure for shades
- j. Letsitele honey sucker to be done during the night
- k. Letsitele-Xipungu-Zangoma-Rita road upgrading of road to tar (taxi turn at Zangoma)
- I. Maintenance of Zangoma Gundulashu tar road for portfolio's
- m. Nkowakowa Section C taxi rank-paving do not drain water.
- n. Parking bays at Pick n Pay taxi rank
- o. Potholes in the road of the taxi
- p. Parking bays at Pick n Pay rank (Open palisade phase or redraw the arrows)
- q. Environmental impact on the bush mechanics
- r. Constitute committee on Motupa/BUTA conflict.
- s. Taxi rank at Ramotshinyadi, Morutsi, Thapane, Mothomeng and Relela
- t. Extension of shades at Tzaneen taxi rank.
- u. Grading of roads through villages e.g. Thapane, Mawa etc
- v. Deerpark traffic congestion R71
- w. Entrance and exit for Johannesburg taxi rank- barrier in beween
- x. Health workshops with food hawkers

# **SECTION C:** STRATEGIES

# PHASE

#### 1. Development of the Strategic Blue Print

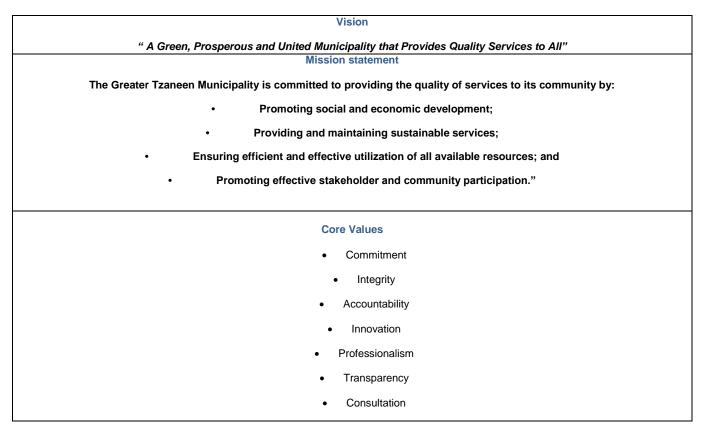
The process embarked upon in the development of the Strategic Blueprint comprised the following four steps:

- b. Definition and alignment of the local to district municipalities Vision, Mission and Values.
- c. Definition of the Key Strategic Thrusts
- d. Development and Alignment of strategies into Five (5) Year IDP 2018-2023 and the Vision
- e. Common Ground on strategic Priorities

#### (iii) Vision, Mission and Values

An interactive process was adopted into ensuring alignment of the Greater Tzaneen Municipality Vision, Mission and Values of the Mopani District Municipality as included below:

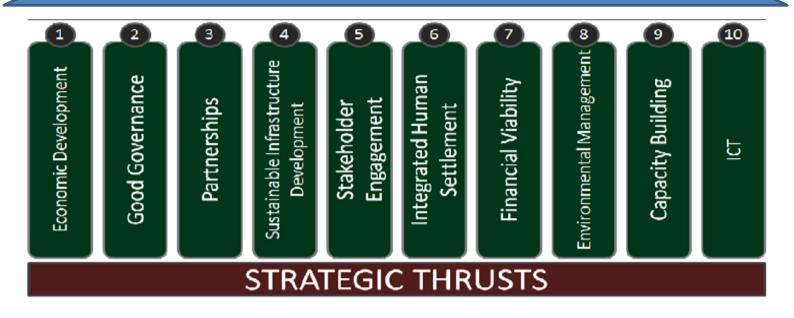
The Vision, Mission and Values for Greater Tzaneen Municipality were reviewed during the IDP Strategic Planning Session held on the 1<sup>st</sup> -3<sup>rd</sup> of November 2017. The alignment is done to reflect the triple challenges of Inequality, Unemployment and Poverty in terms of the National Development Plan and priorities as identified in the Limpopo Development Plan.

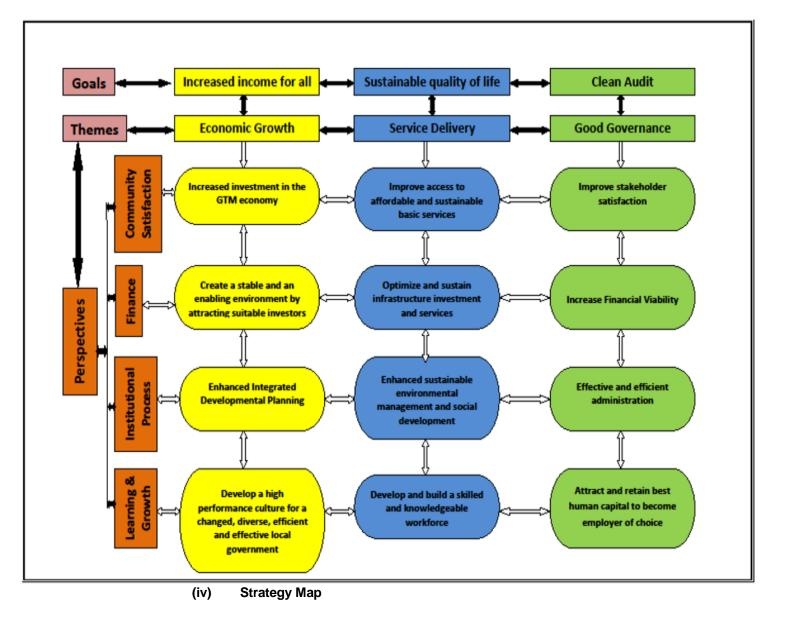


#### 3. Key Strategic Thrusts

Following the definition and alignment of the Vision, the municipality revised Vision 2030 to focus on the vision as growth and development strategy for Greater Tzaneen Municipality. The October 2012 strategic workshop identified themes which were consolidated into 10 Strategic Thrusts that will hold the Municipality together as it aims to achieve the Vision and Mission. See below the thematic diagram that depicts the Strategic Thrusts:

<u>Vision</u> "A Green Prosperous United Municipality That Provides Quality Services To All<u>Mission :</u>The Greater Tzaneen Municipality is committed to providing the quality of services to its community by:\_Promoting social and economic development;\_Providing and maintaining sustainable services; Ensuring efficient and effective utilization of all available resources; and





	nent of National, Provincia			
NDP Strategic	COGHSTA OUTCOME	Limpopo	Back to Basics	GTM Strategic Objectives
Objectives	9	Development Plan		
Strategic Priority 1: Creating Jobs and livelihoods	Output 3 Implementation of Community Works Programme	Ensure more inclusive economic growth, decent work and sustainable livelihoods		Increased investment in the GTM economy
Strategic Priority 2: Expanding Infrastructure	Output 1 Implement a differentiated approach to municipal financing planning and support Output 2 Improve access to Basic services	Economic and social infrastructure	Infrastructure Services	Optimize and sustain Infrastructure investment and services Improve access to affordable and sustainable basic services
Strategic Priority 3: Transitioning to a low carbon economy		Sustainable resources management and use		Enhance sustainable environmental and social development
Strategic Priority 4: Transforming Urban and Rural spaces	Output 4 Action supportive of human settlement outcomes	Rural development, food security and land reform		Enhanced Integrated Developmental Planning
Strategic Priority 5: Improving education and training		Access to quality education		Improved access to affordable and s ustainable basic services. Enhance sustainable environmental and social development.
Strategic Priority 6: Providing quality health care	Output 2 Improve access to Basic services	Improved health care		Improve access to affordable and sustainable basic services Develop and build a knowledgeable workforce
Strategic Priority 7: Building a capable state	Output 5 Deepen democracy thorough a refined Ward Committee model Output 1 Implement a differentiated approach to municipal financing planning and support	A developmental state including improvement of public services	Institutional capacity Good governance	Effective and Efficient organization Develop and build a knowledgeable work force Attract and retain best human capital to become employer of choice
Strategic Priority 8: Fighting corruption and enhancing accountability	Output 7 Single window of co- ordination	Fighting crime and corruption	Financial management Good governance	Effective and efficient administration
Strategic Priority 9: Transforming society and uniting the nations	Output 6 Administrative and financial capability	Cohesive and sustainable communities	Public Participation	Improve access to affordable and sustainable basic services

### 5. Alignment of National, Provincial & Local Strategic Objectives and Back To Basics

#### 6. The Strategy Map and the Balance Scorecard

The balanced scorecard is a <u>strategic planning and management system</u> that is used extensively in government worldwide to align business activities to the Vision and Strategy of the organization, improve internal and external

communications, and monitor organizational performance against strategic goals. It was originated by Drs. Robert Kaplan (Harvard Business School) and David Norton as a performance measurement framework that added strategic non-financial performance measures to traditional financial metrics to give managers and executives a more 'balanced' view of organizational performance.

The balanced scorecard has evolved from its early use as a simple performance measurement framework to a full strategic planning and management system. The "new" balanced scorecard transforms an organization's strategic plan from an attractive but passive document into the "marching orders" for the organization on a daily basis. It provides a framework that not only provides performance measurements, but helps planners identify what should be done and measured.

#### 6.1 Balance Scorecard Perspective

The balanced scorecard suggests that we view the organization from four perspectives, and to develop metrics, collect data and analyze it relative to each of these perspectives:

- Learning and growth
- Institutional processes
- Financial perspective
- Community satisfaction

**6.2 Alignment of perspectives and Strategic Objectives.** Using the Balance Scorecard methodology, the following strategic objectives were developed in order to respond to the perspectives as outlined above:

Perspectives	Strategic Objectives
Community Satisfaction	Improved stakeholder satisfaction
	<ul> <li>Improve access to affordable and</li> </ul>
	sustainable basic services
	<ul> <li>Increased investment in the GTM economy</li> </ul>
Financial Perspective	Increase financial viability
	Optimize and sustain infrastructure
	investment and services
	Create a stable and an enabling
	environment by attracting suitable investors
Institutional Processes	Enhance Integrated Developmental
	Planning
	Enhance sustainable environmental
	management and social services
	Effective and efficient administration
Learning and Growth	Develop and build skilled and
	knowledgeable workforce
	Develop a high performance culture for a
	changed, diverse, efficient and effective
	local government
	Attract and retain best human capital to
	become employer of choice

#### 7. Results, Indicators and Projects

The strategic objectives represent the strategy of the municipality, but it is critical for Council to be able to measure whether any progress is made towards the attainment thereof. This measurement of the strategic objectives can be seen in the Strategic Scorecard depicted below, but the strategy can be measured against the results that will indicate whether Council has achieved the intent of the specified objectives. On the strategic level specific Strategic Key Performance Indicators will further provide Council with the ability to measure how effectively it has implemented the strategy of Greater Tzaneen Municipality. The targets developed for the next five years resulted in the identification of Strategic projects that will enable Greater Tzaneen Municipality to focus on the attainment of these targets. The details of these results, indicators and targets can be seen in the table below the Strategic Scorecard.

Key	Strategic	Objective	KPI	KPI	Baseline	Targets					Strategic Projects							
Performa nce Area	objectives	Results	Owner		(2017/18)	2018/19 Year 1	2019/2 0 Year 2	2020/21 Year 3	2021/22 Year 4	2022/23 Year 5								
Econom ic Growth	Increased Investment in the GTM Economy	Job opportunities for the people	PED	# of jobs created through municipal LED initiatives and capital projects	7583	7600	7800	8000	8000	10000	Job creation (LED)							
									# of job created opportunities through CWP	2200	2200	2200	2200	2200	2200	Community Works Programme		
								# of       4       5         cooperatives       established       and still         functional in       wards where       the CWP is         implemented       implemented       implemented		7	8	8	10	Cooperative establishment				
									# Local Tourism Association Meetings	4	4	4	4	4	4	Stakeholder relations		
																	# of job created through agricultural programmes (CPA)	397
								# LED Forum meetings	4	4	4	4	4	4	Stakeholder relations			
													# of tourism SMME'S exposed to the market	40	50	50	50	50
			Meetings held with informal traders	4	12	12	12	12	12	Informal Sector Support								

# of SD capital Investm							Spatial Rationale
projects	ented						
# of Zor Restruc						1	Town Planning
Develop t of LUN						1	Town Planning
# of SPLUM Tribuna sittings		1	1	1	1	1	Town Planning
Rand V sourced GTEDA GTM	for	R8250 000	R9075 000	R9983 000	R10981 000		Agency Support
GTED # of SM A capacita through GTEDA	ated	35	35	35	35	35	SMME's capacity building
ES #of jobs opportu created through municip EPWP projects (FTE)	351 nities al	389	389	389	389	389	EPWP

Key	Strategic	Objective	KPI	KPI	Baseline						Strategic Projects
Performa nce Area	objectives	Results	Owner		(2017/18)	2018/19 Year 1	2019/2 0 Year 2	2020/21 Year 3	2021/22 Year 4	2022/23 Year 5	
Econom ic Growth	Create a stable and enabling	A stable and an enabling environment	PED	# Agricultural EXPO	1	1	1	1	1	1	SMME development
Growin	environme nt by attracting suitable investors	for investors		# of hectares of land parcels acquired for development	6.5	7	7	7	7	7	Land acquired
	investors		GTED A	# of committed investors attracted through GTEDA	3	3	3	3	3	3	Investment attraction
	Enhanced Integrated Developme		MM	# of IDP steering committee meeting held	8	6	6	6	6	6	IDP
	nt Planning			# of IDP Rep Forum meetings held	5	5	5	5	5	5	IDP
				Draft IDP approved by Council by 31 March	1	1	1	1	1	1	IDP
				Final IDP approved by Council by 31 May Annually and submitted to COGHSTA MEC and Treasury	1	1	1	1	1	1	IDP

				% of capital budget spent on projects prioritised in the IDP for specific year	100%	100%	100%	100%	100%	100%	Budget Management
Key Performa	Strategic objectives	Objective Results	KPI Owner	KPI	Baseline (2017/18)			Targe	ts		Strategic Projects
nce Area	objectives	Results	Owner		(2017/10)	2018/19 Year 1	2019/2 0 Year 2	2020/21 Year 3	2021/22 Year 4	2022/23 Year 5	
Econom ic Growth	nth high performance performanc driven and e culture effective local	ММ	# of performance assessment s for section 56/57	0	2	2	2	2	2	Performance reporting	
	for a changed, diverse, efficient and effective local governmen t	government		# Senior managers (MM & Directors) with signed performance agreement within by 30 June	3	7	7	7	7	7	Performance reporting
Service Delivery	ivery sustainable sustainable environme environmenta ntal l manageme management nt and and social	CS	% of households with access to basic level of solid waste removal	44537	56517	69559	82601	95643	108687	Waste management	
	social developme nt	development		R-value spent on waste managemen t	85 100 000	138 000 000	147000 000	1580000 00	169000000	180 000 000	Waste management

8. Strategic Balance Scorecard

			# of Rural Waste Service Areas serviced (waste managemen t)	40	45	50	55	60	66	Waste management services
Improve access to sustainab and affordable basic services	le and affordable	CS	# of Environment al Contraventio ns pre- compliance and compliance notices issued.	112	101	101	101	101	871	Environmental Health services
		CFO	Total number of registered indigents households who receive free basic water and sanitation (in GTM service	1380	1525	1525	1525	1525	1525	Free Basic services provision

Key Performa	Strategic objectives	Objective Results	KPI Owner	KPI	Baseline (2017/18)			Targe	ts		Strategic Projects
nce Area	objectives	Results	Owner		(2017/10)	2018/19 Year 1	2019/2 0 Year 2	2020/21 Year 3	2021/22 Year 4	2022/23 Year 5	
Service Delivery	Improve access to sustainable and affordable basic services	Access to sustainable and affordable services	CFO	% of households earning less than R1100 served with free basic waste removal (registered as indigents)	7%	10%	15%	20%	20%	20%	Waste management
				% of households earning less than R1100 served with free basic electricity (registered as indigents	100% (36732)	100% (36732)	100% (36732)	100% (36732)	100% (36732)	100% (36732)	Free Basic services provision
				R-Value of Free Basic Electricity households	4 200 000	4 400 00	4 600 00	4 800 00	5 000 000	5000 000	Free Basic services provision
			ММ	Integrated Infrastructur e Maintenance master plan Developed	0	1					Infrastructure Maintenance
			ES	Km of roads tarred	8	8	8	12.3	15	15	Upgrading of road network
				# of contraventio n notices issued to decrease	50	40	30	20	15	15	Building services

ММ	non- compliance to building regulations Acquired Water Services Authority Status	0	1					Water Services
EED	Acquired electricity distribution license (Nkowakowa and Lenyenye)	0	1					Electricity
ESD	% of availability of Fleet.	100%	100%	100%	100%	100%	100%	Fleet Management
ESD	Water Demand Managemen t Strategy for the 5 serviced towns developed (Tzaneen, Haenertzbur g, Nkowakowa, Lenyenye	0	1					Water Services

			CS	and Letsitele) Traffic fine collection rate [(Rand value received for fines/ R value of fines issued as (%)]	70%	70%	70%	70%	70%	70%	Traffic fine collection
	Optimize and sustain infrastructu re investment and services	Increased lifespan of municipal assets and well maintained infrastructure	EE	% of electricity loss	21%	16%	14%	12%	12%	12%	Optimising Electricity network
Key Performa nce Area	Strategic objectives	Objective Results	KPI Owner	KPI	Baseline (2017/18)	2018/19 Year 1	2019/2 0 Year 2	Targe 2020/21 Year 3	ts 2021/22 Year 4	2022/23 Year 5	Strategic Projects
Service Delivery	Optimize and sustain infrastructu re investment and services	Increased lifespan of municipal assets and well maintained infrastructure	CFO	% spent on maintenance of electricity network infrastructur e as a % of asset value	2.7%	2.8%	3.0%	3.2%	3.2%	3.2%	Asset management
	Services	mnastructure		R-value spent on maintenance of electricity infrastructur e	51 083 568	53 790 8 75	56 910 875	60 211 705	60 211 705	60 211 705	Electricity infrastructure maintenance

		R-value spent on maintenance of municipal building infrastructur e as % of asset value	4%	5%	6%	6%	6%	6%	Asset management
		R-value spent on maintenance of roads infrastructur e as a % of asset value	6%	8%	10%	10%	10%	10%	Asset management
		R-value spent on maintenance of fleet assets as a % asset value	10%	15%	20%	20%	20%	20%	Asset management
	CFO	Capital Budgeting Model Developed	New	1					Asset Management
	EE	Kilometre of overhead lines rebuilt	3	3	3	3	3	3	Electricity Infrastructure maintenance
		Total (kwh) of electricity loss	42 540 860	37 814 098	33 087 335	28 360 573	28 360 573	28 360 573	Billing and metering audit
		Kilometre of electrical underground High Tension (11kv) cable replaced	1	1	1,5	1, 5	1, 5	1	Electricity network upgrade

Key Performa	Strategic objectives	Objective Results	KPI Owner	KPI	Baseline (2017/18)			Targe	ets		Strategic Projects
nce Area						2018/19 Year 1	2019/2 0 Year 2	2020/21 Year 3	2021/22 Year 4	2022/23 Year 5	
Service Delivery	Enhanced sustainable environment al	Enhanced sustainable environmental management	ММ	# of disaster awareness campaign conducted at schools	9	9	9	9	9	9	Disaster Management
	managemen t and social development	and social development		Annual disaster managemen t report submitted to council by 31 August	1	1	1	1	1	1	Disaster Management
				Submission of the annual disaster managemen t report to the Mopani District by 30 September	1	1	1	1	1	1	Disaster Management
				% of disaster incidences responded to within 72 hours	100%	100%	100%	100%	100%	100%	Disaster Management
			CORP	# of jobs created by Municipal capital projects for women	473	596	655	655	655	655	Job creation
				# of jobs created by Municipal capital projects for	17	22	24	24	24	24	Job creation

				people with disabilities # of jobs created by Municipal capital projects for youth	473	596	655	655	655	655	Job creation
			CS	% compliance to the environment legislation check list	90%	92%	95%	95%	95%	95%	Environmental Management
				% of water samples that comply with SANS 10241	85%	85%	85%	85%	85%	85%	Environmental Management
Key Performa nce Area	Strategic objectives	Objective Results	KPI Owner	KPI	Baseline (2017/18)	2018/19 Year 1	2019/2 0 Year 2	Targe 2020/21 Year 3	ts 2021/22 Year 4	2022/23 Year 5	Strategic Projects
Service Delivery	Optimize and sustain infrastructu re	Increased lifespan of municipal assets and	CS	# of cemeteries developed or extended	1	1	1	1	1	1	Cemetery development
	and sustain	lifespan of	CS	cemeteries developed or extended # of Urban Waste Service Areas serviced (waste managemen t)	5	5	5	5	5	5	Waste management services
	and sustain infrastructu re investment and	lifespan of municipal assets and well maintained	CS	cemeteries developed or extended # of Urban Waste Service Areas serviced (waste managemen			1				Waste management

				issued and collected Percentage compliance with ENATIS legislative requirement	100%	100%	100%	100%	100%	100%	Licensing and registration services
Good Govern ance	Develop and build a skilled knowledgea ble	Skilled and knowledgeable workforce	CORP	Work Place Skills Plan submitted to LGSETA by 30 April	1	1	1	1	1	1	Capacity Building
	workforce			# of senior managers complying with the minimum competency levels	7	7	7	7	7	7	Capacity Building
				Skills Audit finalised by 31 December	1	0	1	0	1	0	Capacity Building

Key	Strategic	Objective	KPI	KPI	Baseline			Targe	ts		Strategic Projects
Performa nce Area	objectives	Results	Owner		(2017/18)	2018/19 Year 1	2019/2 0 Year 2	2020/21 Year 3	2021/22 Year 4	2022/23 Year 5	
Good Govern ance	Improved Stakeholder s satisfaction	Well informed and participating communities	CORP	# of statutory provisions for website contents complied with (as contained in section 75(a- l) of the MFMA) within 5 working days	12	12	12	12	12	12	Website content management
				#monthly ward committee meetings	420	420	420	420	420	420	Public Participation
				# of newsletters produced	4	4	4	4	4	4	Media Relations
				# of media briefings arranged	4	4	4	4	4	4	Media relations
				# of Mayoral imbizo's organized	16	16	16	16	16	16	Community participation
				#of fully functional ward committees	35	35	35	35	35	35	Public Participation
				# of summarised quarterly ward reports submitted to Council	4	4	4	4	4	4	Public Participation

Кеу	Strategic	Objective	KPI	KPI	Baseline			Targe	ts		Strategic Projects								
Performa nce Area	objectives	Results	Owner		(2017/18)	2018/19 Year 1	2019/2 0 Year 2	2020/21 Year 3	2021/22 Year 4	2022/23 Year 5									
Good Govern	Increase Financial viability	Increased Financial Resources	CFO	# of households billed	25 500	26 000	26 500	27 000	27 500	27 500	Revenue Enhancement								
ance	Vicionity			Draft budget submitted to Council by the 31 March annually	1	1	1	1	1	1	Budget Management								
				Annual budget submitted to Council by the 31 May	1	1	1	1	1	1	Budget Management								
				Annual adjustment budget approved by 28 February	1	1	1	1	1	1	Budget Management								
				# of section 71 report submitted to NT and PT no later than 10 working days after the end of the month	12	12	12	12	12	12	Financial Reporting								
												Cost coverage	1.6	1.6	1.6	1.6	1.6	1.6	Expenditure Management
				Debt coverage	18.3	18.3	18.3	18.3	18.3	18.3	Debt Management								
				% outstanding service	39.4%	39.4%	39.4%	39.4%	38.2%	38.2%	Debt Management								

				debtors to revenue % of Capital budget spent	100%	100%	100%	100%	100%	100%	Budget management
				Annual Asset verification report concluded by 30 June	1	1	1	1	1	1	Asset Management
				# of Indigent households registered on Indigent Register.	36732	36732	36732	36732	36732	36732	Indigent Management
7Key Performa nce Area	Strategic objectives	Objective Results	KPI Owner	KPI	Baseline (2017/18)	2018/19	2019/2	Targe 2020/21	2021/22	2022/23	Strategic Projects
						Voor 1		Voor 2	Voor /	Voor 5	
						Year 1	0 Year 2	Year 3	Year 4	Year 5	
Good Govern ance	Increase Financial viability	Increased Financial Resources	CFO	Annual financial statements to AG,PT and NT by 31 August annually	1	<b>Year 1</b>	0 Year 2 1	Year 3	1	1	Operation Clean audit
Govern	Financial	Financial	CFO	financial statements to AG,PT and NT by 31 August	1 20%		-				Operation Clean audit

			% operational budget spent	100%	100%	100%	100%	100%	100%	Budget Management
			% of Finance Managemen t Grant Spent	100%	100%	100%	100%	100%	100%	Grant Management
			% of Municipal budget spent	100%	100%	100%	100%	100%	100%	Budget Management
			# of finance related policies reviewed annually	17	17	17	17	17	17	Operation clean audit
			% creditors paid within 30 days	100%	100%	100%	100%	100%	100%	Operation Clean audit
			# of SCM reports submitted to national treasury	12	12	12	12	12	12	Supply Chain Management
			% of MIG funding spent	100%	100%	100%	100%	100%	100%	MIG funding spent
	-	ММ	% Equitable share received	100%	100%	100%	100%	100%	100%	Equitable share received Revenue Management

### 3. GOOD GOVERNANCE & PUBLIC PARTICIPATION

Program me	Strategic CHALLENG ES	SHORT TERM STRATEGI ES (1-2 YRS) (How do we address the challenge)	MEDIUM TERM STRATEGIE S (2-3 YRS)	LONG TERM STRATEGI ES (5-YRS OR MORE)	Strategic KPI (How do we measure success?)
Administrati on	Lack of Accountability & Consequence management.	Development and implementatio n of consequence management guideline/polic y by December 2017.	Implementation and monitoring of policy.	Continuous implementatio n, monitoring and evaluation.	Developed Consequence management policy.
Internal Audit	Unaudited and delayed performance Reporting.	Implementatio n of consequence management.	Continuous implementation of consequence management.	Continuous implementatio n of consequence management.	Audited Performance Reports submitted to Council quarterly.
Human Resources	Labour relations management (Address disparities, discipline & morale issues).	Develop Intervention plan for Labour Relations matters. Enforcement of discipline.	Implement Intervention plan for Labour Relations matters. Continuous enforcement of discipline.	Implement Intervention plan for Labour Relations matters. Continuous enforcement of discipline.	#Team building programmes implemented

	Strategic	SHORT	MEDIUM	LONG	Strategic
	CHALLENG	TERM	TERM	TERM	KPI
	ES	STRATEGI	STRATEGIE	STRATEGI	(How do
		FS	S	ES	we
		(1-2 YRS)	(2-3 YRS)	(5-YRS OR	measure
		(How do we	(,	MORE)	success?)
		address the		in or (L)	0000000.7
		challenge)			
Public	Uncoordinated	Implementatio	Review	Monitoring	# of imbizo's
Participation	& Ineffective	n of ward	monitoring and	and	organised
	Public	operational	of the plan.	evaluation of	# of fully
	Participation	plan.		the plan.	functional
	(community				ward committees
	feedback and				# of
	reporting to				Summarized
	Council).				quarterly
					Ward
					Committee reports.
Special	Mainstreaming	Develop the	Implement and	Review,	Special
Programme	of cross-cutting	integrated	monitor and	continuous	programmes
s	issues (HIV/	process	evaluate the	monitoring	reports on
	Youth, gender,	plan/strategy	plan/strategy	and	Mainstreame
	disability,			evaluation the	d
	elderly & children, OHS			plan/strategy	programmes submitted to
	& EAP)				Council
					Quarterly
Human	High Vacancy	Conduct Work	Filling of critical	Filling of	# of critical
Resource	Rates	Study and review	positions (MM,CFO,	critical positions	positions filled
Manageme nt		organogram.	Engineer, Town	(MM,CFO,	(MM,CFO,
		organogram	Planner,	Engineer,	Engineer,
			Communication	Town	Town
			s and CORP)	Planner,	Planner,
				Communicati	Communicati
				ons and CORP)	ons and CORP)
	Illiteracy in the	Implement	Implement	Implement	% of illiterate
	lower staff	Adult Basic	Adult Basic	Adult Basic	officials
	levels	Education	Education and	Education	enrolled to
		and Training	Training	and Training	Adult Basic
		programme and	programme and Recognition of	programme and	Education and Training
		Recognition	Prior Learning	Recognition	Programme
		of Prior	5	of Prior	and
		Learning		Learning	Recognition
					of Prior
	Non-	Conduct OHS	Continuous	Continuous	Learning. # of OHS Act
	compliance to	risk	OHS Act	OHS Act	assessment
	OHS Act	assessment	assessment	assessment	conducted.
		Provision of	and monitoring	and	
		necessary		monitoring	
		resources			

Information	Excessive overtime Obsolete ICT	Review and Implement Overtime policy and relevant legislation Procurement	Implement Overtime policy and relevant legislation Considerations	Implement Overtime policy and relevant legislation Cloud	% of expenditure on overtime reduced #. of
Technology	Infrastructure including and not limited to servers and storage facilities	of Network Appliances, Desktops, Laptops and servers	to procure hybrid solutions, leasing of desktops and Laptops	solutions and Leasing of ICT Infrastructure Monitoring/ Evaluation	obsolete equipment refurbished and replaced
Administrati on & Council Support	Lack of adherence to record management practises	Conduct Record Management Workshops to conscientise staff members on record management.	Conduct Record Management Workshops to conscientise staff members on record management.	Conduct Record Management Workshops to conscientise staff members on record management.	# of Record Management workshops conducted
	Poor Customer Care Management	Develop customer engagement guidelines Provide training on customer care	Develop and implement a customer care management system	Continuous training on customer care for employees.	# of Customer care guideline developed. # of employees trained on customer care.
	Poor Corporate Image	Conduct Workshop, Conscietise employees and councillors on factors which negatively impact Council's corporate image. Implement measures to promote good corporate image. Promote and monitor the use of corporate identity	Conduct Review and Implementa tion of the communica tion strategy	Conduct Implementatio n, monitoring and evaluation of communicatin g strategy.	# of awareness workshops on corporate image conducted.
Internal audit	Lack of audit software	Prioritize the procurement of the software	Implementation of software	Continuous implementatio n	Audit software procured

#### 4. HEALTH & SOCIAL SERVICES

Programmes	Strategic Challenge	SHORT TERM STRATEGI ES (0-2 YRS) (How do we address the challenge)	MEDIUM TERM STRATEGIES (2-3 YRS)	LONG TERM STRATEGIES (3-10YRS)	Strategic KPI (How do we measure success?)
Sport, Arts & Culture	Poorly maintaine d infrastruct ure	Developme nt of Facilities manageme nt strategy and implementat ion Plan	Community awareness to encourage public to protect public facilities	Encourage Public Private partnerships in the development & maintenance of sports facilities.	Facilities Manageme nt Strategy Developed
Waste Minimisati on	Insufficie nt investme nt in maintaini ng the fleet, increasin g human resource capacity and expandin g services to rural areas	Source funding for the review of the Integrated Waste Manageme nt Plan	Encourage recycling service providers to enter into service level agreements with community waste collectors.	Develop a funding module for rural waste collection	Integrated Waste Manageme nt Plan revised by 2019.
Environme ntal Health Managem ent	Increase in pollution incidents (air, water & solid waste)	Develop an integrated Environmen tal Manageme nt Strategy and implementat ion plan	Conduct pollution awareness amongst contravening industries/busine sses	Assist industries/busine sses to develop pollution control plans	# of incidences of environmen tal contraventi ons
Safety & Security	Safety & Security Develo		Develop strategy to address the major security risks	Regularly assess efficiency of security measures to protect Council assets	% downtime on security infrastructu re (moprhy access, cameras, security doors)

#### 5. FINANCIAL VIABILITY

Programme	Strategic CHALLENGES	SHORT TERM STRATEGIES (1-2 YRS) (How do we address the challenge)	MEDIUM TERM STRATEGIES (2-3 YRS)	LONG TERM STRATEGIES (5-YRS OR MORE)	Strategic KPI (How do we measure success?)
Asset Management	Absence of internal asset management capacity	Capacitate Internal Asset Management Division	Revise Asset Management policy		# of audit queries on asset management
Budget Management	Non-adherence to the IDP/budget process plans resulting in last minute budget inputs	Manage the non- attendance of Directors in IDP & Budget meetings	Operations and Maintenance budget for service departments to be subjected to prioritisation	Alignment of Operational budget to the IDP	Approval of a fully aligned IDP & Budget by 31 May annually
Revenue Management	Insufficient debt collection & limited revenue base	Development of a Revenue enhancement strategy	Conduct data cleansing on accounts for Nkowankowa & Lenyenye	Securing service licenses for electricity in Nkowankowa & Lenyenye	% of billed revenue collected
Expenditure Management	Unplanned expenditure resulting in over- expenditure	Monitor adherence to the cost containment measures, reporting contraventions to Council monthly	Avoid the roll- over of capital projects that are not cash backed.	Promote performance based budgeting	Cost coverage ratio
Supply chain Management	Non-adherence to the Supply Chain Management Policy	Conduct training on Supply Chain Management policy for all divisions	Implement consequence management to recover Irregular & fruitless expenditure due to non- compliance to GTM policies	Develop a comprehensive plan that covers all the municipal procurement needs above R30 000	% of bids awarded within 90 days of advertisement

## **SECTION D:** PROJECT PHASE

## **PROPOSED CAPITAL PROJECTS**

#### **KEY PERFOMANCE AREA: SPATIAL RATIONALE**

**PRIORITY ISSUE:** SPATIAL DEVELOPMENT

**STRATEGIC OBJECTIVE**: ENHANCED INTEGRATED DEVELOPMENT PLANNING

STRATEGY/ INTERVENTION: BY REVIEWING THE SDF AND IDP

**OUTCOME: INTEGRATED SPATIAL PLANNING AND DEVELOPMENT** 

Project	Project Name and	Project	Project Dura	ition	Total	I Five (5) Year Budget					Source	Implemen
No.	Location	Description	Date: Start	Date: Finish	budget	2018/19	2019/20	2020/21	2021/22	2022/23	of Funding	ting Agent
							Г				I unung	Ауст
						-						
PED-1	Purchase of land for Regional Cemetery at Relela Cluster Bolobedu South	Purchase of land for Regional Cemetery at Relela Cluster Bolobedu	01/07/2021	30/06/2023	27 000 000				12 000 000	15 000 000	Own	GTM
PED-2	Purchase of land for Regional Cemetery at Runnymede Cluster, N'wamitwa&Xihoko	Purchase of land for Regional Cemetery at Runnymede Cluster, N'wamitwa&Xiho ko	01/07/2021	30/06/2023	18 000 000				R15000 000	3 000 000	Own	GTM

Project	Project Name and	Project	Project Duration		Total		Fiv	e (5) Year Bi	udget		Source	Implemen
No.	Location	Description	Date: Start	Date:	budget	2018/19	2019/20	2020/21	2021/22	2022/23	of	ting
				Finish LOCAL EC			T				Funding	Agent
							-					
PED-3	Purchase of land for Regional Cemetery Dusseldorp	Purchase of land for Regional Cemetery Dusseldorp	01/07/2021	30/07/2023	3 000 000				3 000 000		Own	GTM
PED-4	Talana Hostel-Fencing, Township establshmnet, Redevelopment of the hostel into Community Residential Units	Fencing, Township establshmnet, Redevelopment of the hostel into Community Residential Units	01/07/2021	30/06/2023	R3000 000				3 000 000		Own	GTM
PED-5	Township Establishment: Portion292 & 293 Pusela Farm, Portion 9, 37 & 38 Hamawasha	Township Establishment: Portion292 & 293 Pusela Farm, Portion 9, 37 & 38 Hamawasha	01/07/2021	30/06/2023	40 000 000				1500 000	2500 000	Own	GTM
PED-6	Revitalization of Nkowankowa Hostel 1628	Revitalization of Nkowankowa Hostel 1628	01/07/2021	30/06/2023	12 000 000				6000 000	6000 000	Own	GTM
PED-7	Land Acquisition for future development (Yamona, Ledzee, Politsi Ext 1 & Le Dauphine Farms)	Land Acquisition for future development (Yamona, Ledzee, Politsi Ext 1 & Le Dauphine Farms)	01/07/2021	30/06/2022	R22 000 000				2000 000	20 000 000	Own	GTM

Project	Project Name and	Project	Project Dura	ation	Total		Five (5) Year Budget				Source	Implemen
No.	Location	Description	Date: Start	Date: Finish	budget	2018/19	2019/20	2020/21	2021/22	2022/23	of Funding	ting Agent
				LOCAL EC	ONOMIC DE	VELOPMEN	T		•			
PED-8	Tzaneen and Ebenhezer Development	Rehabilitation and Improvement of the dams	01/07/2021	30/06/2023	25 000 000				5000 000	20 000 000	OWN	GTM
PED-9	Transfer of State Land to GTM: Haenertsburg, Lenyenye Ext 3,4,5 & 6 and Portion 149 Puse	Transfer of State Land to GTM: Haenertsburg, Lenyenye Ext 3,4,5 & 6 and Portion 149 Pusela	01/07/2019	30/06/2023	R2000 000				15 000 000	5 000 000	OWN	GTM
PED10	Township establishment of portion 2 of Novengela	Township establishment of portion 2 of Novengela	01/07/2018	30/06/2019	1000 000				1000 000		OWN	GTM

#### KEY PERFOMANCE AREA: BASIC SERVICE DELIVERY AND INFRASTRUCTURE DEVELOPMENT

**PRIORITY ISSUE:** DELIVERY OF BASIC SERVICES

STRATEGIC OBJECTIVE: IMPROVED ACCESS TO AFFORDABLE AND SUSTAINABLE BASIC SERVICES

STRATEGY/ INTERVENTION: BY PROVIDING AFFORDABLE AND SUSTAINABLE BASIC SERVICES

**OUTCOME:** DELIVERY OF BASIC SERVICES TO THE PEOPLE

Project	Project Name and	Project	Project Dura	ation	Total		Fiv	e (5) Year Bu	udget		Source	Implement
No.	Location	Description	Date: Start	Date: Finish	budget	2018/19	2019/20	2020/21	2021/22	2022/23	of Funding	ing Agent
				ROAD	S AND STOP	RMWATER						
ESD-11	Mopye High School Access Road: Phase 1 of 3 and 2 of 3	Mopye High School Access Road: Phase 1 of 2	01/07/2018	30/06/2020		<u>R8 500</u> 000	<u>R3 354</u> <u>286</u>	R1 745 714			MIG	GTM
ESD-12	Paving of Nelson Ramodike High Access road to school phase 1 of 2 and phase 2 of 3 and 3 of 3	Paving of Nelson Ramodike High Access road to school	01/07/2018	30/06/2020		<u>R4 445</u> 037.99	<u>R14 306</u> <u>062</u>	R100775 00			MIG	GTM
ESD-13	Tarring of Nkowankowa B Streets	Upgrading gravel road to tar	01/07/2021	30/06/2022	<u>25 452</u> <u>650</u>				<u>25 452</u> <u>650</u>		MIG	GTM
ESD-14	Moruji to Matshwi/Kheshokolwe road from gravel to tar Phase 5 of 5	Upgrading of gravel road to tar	01/07/2018	30/06/2019	<u>R59 544</u> <u>706</u> R4 744 614	<u>R32 689</u> 259					<u>MIG</u> Own	GTM
ESD-15	Tarring Nkowankowa A Codesa and Hani Street Phase 1 of 2 and 2 of 2	Upgrading of gravel road to tar	01/07/2018	30/06/2020	<u>R12 212</u> 232	<u>R11 000</u> 232	R2 212 000				MIG	GTM
ESD-16	Internal Streets Paving	Internal Streets Paving	01/07/2021	30/06/2022	<u>R7 005</u> <u>088</u>				<u>R7 005</u> <u>088</u>		MIG	GTM
ESD-17	Paving of Topanama Access Road to Serurubele School	Paving of Topanama Access Road to Serurubele School	01/07/2020	30/06/2021	<u>R10 752</u> 000			<u>R10 752</u> 000			MIG	GTM
ESD-18	Paving of Marirone to Kubjana Street Paving	Paving of Marirone to Kubjana Street Paving	01/07/2020	30/06/2021	<u>R20 247</u> <u>900</u>			<u>R13 502</u> 289.70	<u>R12 307</u> <u>119.30</u>		MIG	GTM

ESD-19	Paving of Thapane Street	Paving of Thapane Street	01/07/2021	30/06/2022	<u>R17 200</u> 000				<u>R17 200</u> 000	MIG	GTM
ESD-20	Mulati Access road Paving Phase 1 of 3 and 2 of 3	Mulati Access road Paving Phase 1 of 3 and 2 of 3	01/07/2018	30/06/2020		<u>R5 253</u> 000	<u>R29 224</u> <u>193.20</u>	<u>R2 727</u> 000		MIG	GTM
ESD-21	Paving of Thapane Cross, Mandlakazi to N'wamitwa Phase 1 of 2	Upgrading gravel road to paved road	01/07/2019	30/06/2020	<u>R17 095</u> <u>668.60</u>		<u>R13 759</u> <u>513.40</u>	R9 626 282.30		MIG	GTM
ESD-22	Tickline to Makhwibidung Storm Water Management	Storm Water management	01/07/2018	30/06/2019	R3 500 000	R3 500 000				Own	GTM
ESD-23	Mmatapa to Leseka Primary School road	Upgrading gravel road to tar road	01/07/2021	30/06/2022	<u>R10 000</u> 000				<u>R10 000</u> 000	MIG	GTM
ESD-24	Dr. CN Phatudi to Pharare Access road regravelling and storm water control	Storm Water management and major regravelling	01/07/2021	30/06/2022	R26 500 000				<u>R26 500</u> 000	MIG	GTM
ESD-25	Lenyenye Street paving	Upgrading gravel road to paved road	01/07/2021	30/06/2022	<u>R6 300</u> 000				<u>R6 300</u> <u>000</u>	<u>MIG</u>	GTM
ESD-26	Upgrading of Access Road Mbambamencisi:Phase 1 of 3 and 2 of 3	Upgrading of Access Road Mbambamencisi: Phase 1 of 3	01/07/2018	30/06/2022		<u>R6 768</u> <u>065.51</u>	<u>R2000</u> 000		R13 500 000	MIG	GTM
ESD-27	Paving of Lenyenye Graveyard street	Paving of Lenyenye Graveyard street	01/07/2021	30/06/2022	<u>R3 947</u> <u>440</u>				<u>R3 947</u> <u>440</u>	<u>MIG</u>	GTM
ESD-28	Upgrading of Khujwana to Lenyenye Access Road Phase 1 of 3 and 2 of 3	Upgrading of Khujwana to Lenyenye Access Road Phase 1 of 3 and 2 of 3	01/07/2018	30/06/2020		<u>R5 253</u> 000	<u>R17 730</u> <u>728</u>	R12 959 000		MIG	GTM

# **ROADS AND STORM WATER**

# **HIGH & LOW LEVEL BRIDGES**

Project	Project Name	Project	Project	Duration	Total		<b>Five</b> (5)	Year Budget			Source	Implemen
No.	and Location	Description	Date: Start	Date: Finish	budget	2018/19	2019/20	2020/21	2021/22	2022/23	of Funding	ting Agent
ESD-29	Low Level bridge at Agatha cemetery	Construction of low level bridge	01/07/2018	30/06/2019	R3 488 768.25	R3 488 768.25					Loan	GTM
ESD-30	Mawa B12 low level bridge	Construction of low level bridge	01/07/2018	30/06/2019	R3 100 234	R3 100 234					MIG	GTM
ESD-31	Maweni low level bridge	Construction of low level bridge	01/07/2021	30/06/2022	<u>R5 000</u> <u>000</u>				<u>R5 000 000</u>		MIG	GTM
ESD-32	Construction of Pedestrian Crossing bridges	Construction of Pedestrian bridges	01/07/2021	30/06/2022	<u>R12 000</u> 000				<u>R12 000</u> 000		MIG	GTM

					ROADS A	ND STORM WA	TER			
ESD- 33	Refurbishment of Tzaneen Airfield Runway	Refurbishment of Tzaneen Airfield Runway	01-06- 2021	30-06-2022	R11 500 000			R11 500 000	Loan	GTM
ESD- 34	Construction of storm water drainage systems.	Construction of stone pitching, concrete drift, v-drains and installation of storm water pipes.	01-07- 2021	30-06-2022	R3 000 000			R3 000 000	Own	GTM

]	ESD-	Construction	Construction	01-07-	30-06-2022	R3 000		R3 000 000	Own	GTM
	35	of speed	of speed	2021		000				
		humps	humps							1

				ROAD	S AND STORM WATER PLANT			
ESD-36	1x Bulldozer	Purchase of Bulldozer	01-06-2020	30-06-2021	R 2 200 000	R 2 200 000	Own	GTM
ESD-37	1 x Lowbed	Purchase of Lowbed	01-06-2020	30-06-2021	R 2 300 000	R 2 300 000	Own	GTM
ESD-38	Purchasing of tar cutting machines and small compactors	Purchasing of tar cutting machines and small compactors	01-07-2018	30-06-2019	R200 000	R200 000	Own	GTM
ESD-39	Replacement of earthmoving equipment	4x TLB, 2x graders G140. Dumper tractor for sewer plant	01/07/2020	30/06/2021	13000 000	13000 000	OWN	GTM
ESD-40	New generator for georges valley	standby generator for the pump	01/07/2020	30/06/2021	300 000	300 000	OWN	GTM

### APOLLO LIGHTS

EED-41	New entrance R36 streetlights	New entrance R36 streetlights	01-07-2020	30-06-2021	R1 100 000		R1 100 000		Loan	GTM
550.40			04.07.0000	00.00.0004	D500.000		DECOCOCO		MIC	OTM
EED-42	Entrance streetlights R71	Entrance streetlights R71	01-07-2020	30-06-2021	R532 000		R532000		MIG	GTM
EED-43	R71 Deerpark Traffic circle lights SANRAL	R71 Deerpark Traffic circle lightsSANRAL	01-07-2020	30-06-2021	R1 600 000		R1 600 000		MIG	GTM

EED-44	Apollo Lights Dan Village	Install Apollo lights	01-07-2020	30-06-2021	R1 100 000		R1 100 000		MIG	GTM
EED-45	Apollo Lights Nkowankowa	Install Apollo lights	01-07-2020	30-06-2021	R1 100 000		R1 100 000		MIG	GTM
EED-46	Apollo lights at Petanenge	Install Apollo lights	01-07-2020	30-06-2021	R1 100 000		R1 100 000		MIG	GTM
EED-47	Zanghoma/Mariveni Apollo lights at Mariveni	Install Apollo lights	01-07-2020	30-06-2021	R1 100 000		R1 100 000		MIG	GTM
EED-48	Apollo lights at Moime and Shikwambana	Install Apollo lights	01-07-2020	30-06-2021	R 1 100 000		R 1 100 000		MIG	GTM
EED-49	Apollo lights at Lusaka	Install Apollo lights	01-07-2020	30-06-2021	R 1 100 000		R 1 100 000		MIG	GTM
EED-50	Apollo lights at Sethong	Install Apollo lights	01-07-2020	30-06-2021	R 1 100 000		R 1 100 000		MIG	GTM
EED-51	Apollo lights at Moleketla	Install Apollo lights	01-07-2020	30-06-2021	R 1 100 000		R 1 100 000		MIG	GTM
EED-52	Apollo lights at Xihoko	Install Apollo lights	01-07-2020	30-06-2021	R 1 100 000		R 1 100 000		MIG	GTM
EED-53	Apollo lights at Mandlakazi	Install Apollo lights	01-07-2020	30-06-2021	R 1 100 000		R 1 100 000		MIG	GTM
EED-54	Apollo Lights Burgersdorp	Install Apollo I	01-07-2020	30-06-2021	R 1 100 000		R 1 100 000		MIG	GTM
EED-55	Area Lighting at Tarentaal rand Crossing	Area Lighting at Tarentaal rand Crossing	01-07-2020	30-06-2021	R 300 000		R 300 000		MIG	GTM
EED-56	Area Lighting at R36 Kujwana turn off	Area Lighting at R36 Kujwana turn off	01-07-2020	30-06-2021	R 300 000		R 300 000		MIG	GTM

Project	Project Name and	Project	Project Dura	tion	Total		Five (5	i) Year Budge	t		Total	Impl.
No.	Location	Description	Date: Start	Date: Finish	budget	2018/19	2019/20	2020/21	2021/22	2022/23	budget	Agent
				EXTENSION	I AND REFU	RBISHMENT (	OF BUILDING	5				
ESD-57	Upgrading of old fire station building and civic centre	Alteration to old fire building to create more office and changing of new roof to civic centre building, installation of a lift and new roof for the community services offices including creation of additional parking space		30/06/2019	12 506 765	12 506 765					Loan	GTM
ESD-58	Refurbishment of Tzaneen testing grounds	New ablution facility 4X male and female toilet. Painting of existing wall and replacing tiles	01/07/2018	30/06/2019	R1500 000						OWN	GTM
ESD-59	Refurbishment of Nkowankowa testing grounds	Painting inside, floor tiles and plumbing	01/07/2020	30/06/2021	R1500 000				R1500 000		OWN	GTM
ESD-60	Additional toilet block and change rooms in parks	New ablution block and change rooms	01/07/2020	30/06/2021	R1500 000				R1500 000		OWN	GTM
ESD-61	Shiluvane and mulati library	Carports and Guardroom and painting ,tiling and repairs to leaking roo	01/07/2020	30/06/2021	R500 000				R500 000		OWN	GTM

ESD-62	Refurbishment of public toilets in Tzaneen	New floor tiles, painting, security, gates	01/07/2020	30/06/2021			700 000	OWN	GTM
ESD-63	Refurbishment of public toilets in Nkowa nkowa	New floor tiles ,painting, security, gates	01/07/2020	30/06/2021			200 000	OWN	GTM
ESD-64	Refurbishment of pubic, toilets in Letsitele	New floor tiles ,painting, security, gates	01/07/2020	30/06/2021			200 000	OWN	GTM
ESD-65	Refurbishment of community services offices in Tzaneen	New roofing, painting inside and outside	01/07/2020	30/06/2021			1500 000	OWN	GTM
ESD-66	Refurbishment of Nkowa nkowa testing ground	New ablution facility 4X male and female toilet .Painting of existing wall and replacing tiles	01/07/2018	30/06/2019	1500 000		1500 000	OWN	GTM
ESD-67	New toilet block in Sanlam centre	New ablution block	01/07/2020	30/06/2021	2500 000		2500 000	OWN	GTM
ESD-68	New sleeping quarters at Tzaneen dam	Sleeping quarters and new kitchen	01/07/2021	30/06/2022	2000 000		2000 000	OWN	GTM
ESD-69	New sleeping quarters for electrical		01/07/2021	30/06/2022	2000 000		2000 000	OWN	GTM
ESD-70	New sleeping quarters at Georges valley treatment plant	Sleeping quarters and new kitchen	01/07/2021	30/06/2022	2000 000		2000 000	OWN	GTM

ESD-71	New sleeping quarters at Nkowa nkowa plumbers workshop	Sleeping quarters and new kitchen	01/07/2021	30/06/2022	2000 000			2000 000		DWN	GTM
ESD-72	New sleeping quarters at Tzaneen plumbers workshop	Sleeping quarters and new kitchen	01/07/2021	30/06/2022	2000 000			2000 000	(	OWN	GTM
ESD-73	New sleeping quarters at Letsitele water treatment works	Sleeping quarters and new kitchen	01/07/2021	30/06/2022	3000 000			3000 000	(	DWN	GTM
ESD-74	Airfield fencing	New concrete palisade fencing	01/07/2021	30/06/2022				3000 000	(	OWN	GTM
ESD-75	Refurbishment of mechanical workshop	Painting of the entire workshop, revamping for heavy vehicles and paving road to workshop	01/07/2021	30/06/2022				1000 000		DWN	GTM
ESD-76	Purchase of Capital Tools	mechanical tools for the workshop	01/07/2020	30/06/2021					(	OWN	GTM
ESD-77	Replacement of vehicles	3x solid waste trucks. 15x LDV 4x4 electrical. 4x Tata tipper trucks replacement for roads	01/07/2018	30/06/2019	13 000 000	13 000 000				.oan	GTM
ESD-78	Upgrading of the chlorine dosage rooms for all water treatment plant	extracor fans for chlorine and sensors for chlorine	01/07/2020	30/06/2021				300 000	(	OWN	GTM

ESD-79	Upgrading of the chlorine dosage rooms for all water treatment plant	New installation extracor fans for chlorine and sensors for chlorine	01/07/2020	30/06/2021			300 000	OWN	GTM
ESD-80	Fencing of cemetery Lesedi Regional Cemetry (Lenyenye)	Fencing with cement palisade	01/07/2018	01/06/2019	1000 000			OWN	GTM
ESD-81	Ablution block with change room at Lesedi Regional Cemetery ( Lenyenye)	Construction of ablution facility at cemetery between Lesedi Regional cemetery(Lenye nye)	01/07/2018	01/06/2019	1.200 000			OWN	GTM
ESD-82	Store room with guard house at Lesedi Regional cemetery ( Lenyenye)	Construction of Storeroom with ablution at Lesedi Regional cemetery( Lenyenye)	01/07/2018	01/06/2019	800 000			OWN	GTM
ESD-83	Environmental Impact Study at Lesedi Regional Cemetery ( Lenyenye	Conducting Environmental impact study and monitoring construction of the cemetery	01/07/2018	01/06/2019	400000				
ESD-84	Earthworks at Lesedi Regional cemetery ( Lenyenye)	Mass excavation to remove unsuitable material & replacing it with suitable material from commercial sources including	01/07/2019	01/06/2020	TBD			OWN	GTM

ESD-85	Fence Nkowankowa	compaction. conducting full Environmental Impact study	01/07/2018	01/06/2019	1000 000				OWN	GTM
	cemetery extension	Fencing of Nkowankowa cemetery extension								
ESD-86	Construct ablution with change room at Nkowankowa cemetery	Construction of ablution facility with change room	01/07/2018	01/06/2019	1.200 000				OWN	GTM
ESD-87	Earthworks with full Environmental Impact Assessment study and designs at Nkowankowa cemetery	Mass excavation to remove unsuitable material& conducting Environmental Impact study	01/07/2018	01/06/2019	TBD				OWN	GTM
ESD-88	Fence Agatha cemetery extension at Tzaneen	Fencing Agatha cemetery extension	01/07/2018	01/06/2019	1000 000				OWN	GTM
ESD-89	Earthworks with road construction at Tzaneen	Mass excavation to remove unsuitable material	01/07/2018	01/06/2019	TBD			TBD	OWN	GTM
ESD-90	Guardroom at Nkowa nkowa testing ground	Construction of new guard house	01/07/2021	30/06/2022	500 000			500 000		
ESD-91	Guardroom at Tzaneen testing ground	Construction of new guard house	01/07/2021	30/06/2022	500 000			500 000		

ESD-92	Clear view fencing at Nkowa nkowa cemetery	Construction pf new clear view fencing	01/07/2021	30/06/2022	1 800 000			1 8	300 000		
ESD-93	Clear view fencing at Tzaneen cemetry	Construction pf new clear view fencing	01/07/2021	30/06/2022	1 600 000			16	800 000		
ESD-94	Archive storage at Tzaneen testing ground	Construction of new archive storage	01/07/2021	30/06/2022	3 000 000			3 (	000 000		
ESD-95	Heanertzburg library sleeping quarters		01/07/2021	01/07/20223	TBD						
ESD-96	Construction of ablution facility at Tzaneen	Construction of ablution facility	01/07/2018	01/06/2019	800 000					OWN	GTM
ESD-97	Grass cutting machines at Nkowankowa, Lenyenye and Tzaneen	Purchase grass cutting machines	01/07/2018	01/06/2019	300 000	300 000				Loan	GTM
ESD-98	Furniture for sport and recreation facilities at Julesberg, Burgersdorp, Runnymede, Lenyenye, Nkowankowa	Purchasing furniture for sport & recreation facilities	01/07/2018	01/06/2019	300 000					OWN	GTM
ESD-99	Additions to existing Tzaneen stores including fencing	Extending the existing stores including fencing	01/07/2019	01/06/2020	750 000		750 000			Loan	GTM

					PUBL	IC TRA	NSPORT							
ESD- 100	Upgrading of Nkowankowa C Ta Rank	Taxi Rank	wa C		<u>818</u>						<u>R21 341</u> 818		MIG	GTM
ESD- 101	New Lenyenye Ta Rank	ixi Constructic taxi rank	on of 01/07/2	018 30/06/2	019 <u>R7 5</u> <u>322</u> .		<u>R3 584 0</u> R3 993 234.60		<u>R6 963</u> 067.40				MIG OWN	GTM
				ROAD	S REFURB	ISHM	ENT AND	RENI	EWAL					
Project No.	Project Name and Location	Project Description	Project Date: Start	Duration Date: Finish	Total budget	201	8/19	I 2019		Year Budget 2020/21	2021/22	2022/23	Source of Funding	Implem enting Agent
ESD- 102	Maintenance of Tzaneen internal streets (Danie Joubert - 1km, Pusela to Van Velden to Billy Maritz - 1.3km, 1 <sup>st</sup> Avenue - 0.8km, 3 <sup>rd</sup> Avenue to Hospital to 2 <sup>nd</sup> Avenue - 0.9km, Boundary Street – 1km)	Patchwork Fog Spray Slurry Seal	01/07/2018	30/06/2019	R6 627 807.94		627 7.94						Loan	GTM
ESD- 103	Maintenance of Nkowankowa internal streets (Bankuna road	Patchwork Fog Spray Slurry Seal	01/07/2018	30/06/2019	R6 627 807.94		627 7.94						Loan	GTM

	to Tambo to Maxakeni-5km)									
ESD- 104	Maintenance of Lenyenye internal Streets (Main street to industrial to stadium to Ithuseng to main via Police station – 5km)	Patchwork Fog Spray Slurry Seal	01/07/2018	30/06/2019	R6 627 807.94	R6 627 807.94			Loan	GTM
ESD- 105	Maintenance of Letsitele internal Streets (Voster – 0.4km, Eerste – 0.3km, Oosthuizen – 0.6km, Main CBD – 0.7km)	Patchwork Fog Spray Slurry Seal	01/07/2018	30/06/2019	R2 651 123.18	R2 651 123.18			Loan	GTM
ESD- 106	Rehabilitation of Haenertsburg Cementry road	Rehabilitation	01/07/2018	30/06/2019	R3 976 684.76	R3 976 684.76			Loan	GTM

## ELECTRICITY UPGRADE AND MAINTAINANCE

EED- 107	New Electricity Connections (Consumer Contribution)	New Electricity Connections (Consumer Contribution)	01-07- 2018	30-06-2023	R77 691 330	R15 000 000	R15 000 000	R15 000 000	R15 000 000	R15000000	Own	GTM
EED- 108	Renewal R and M on prepaid meters at Tzaneen, Letsitele and Politsi	Renewal R and M on pre-paid meters	01-07- 2018	30-06-2023	R2 400 000	R 300 000	R 300 000	R300 000	R300 000	R1 200 000	Own	GTM
EED- 109	Miniature substation Urban distribution networks as	Miniature substation Urban distribution	01-07- 2018	30-06-2023	R4 500 000	R1000 000	R1000 000	R1 000 000	R1 000 000	R1 000 000	Own	GTM

	directed by (NERSA + (Item B53 6/14)	networks as directed by (NERSA + (Item B53 6/14)										
EED- 110	Replacing 11kv cables due to required increase in capacity	Replacing 11kv cables due to required increase in capacity	01-07- 2018	30-06-2023	R4 750 000	R1000 000	R1000 000	R1 000 000	R1 000 000	R1 000 000	Own	GTM
EED- 111	Substation Tripping Batteries (Item B53 6/14)	Purchase of substation tripping batteries	01-07- 2018	30-06-2023	R590 0000	1000 000	R150 000	R100 000	R90 000	R 150 000	Own	GTM
EED- 112	Provision of Capital Tools (Town)	Provision of Capital tools	01-07- 2018	30-06-2023	R 650 000	R200 000	R100 000	R150 000	R150 000	R150 000	Own	GTM
EED- 113	Provision of Capital tools (outlying)	Provision of capital tools	01-07- 2018	30-06-2023	R 650 000	R150 000	R100 000	R150 000	R150 000	R150 000	Own	GTM
EED- 114	Replacement of Existing Air Conditioners in Municipal Buildings	Replacement of existing air- conditioners	01-07- 2018	30-06-2023	R600 000	R150 000	R0.00	R150 000	R150 000	R150 000	Own	GTM
EED- 115	Rebuilding of Lines- Green frog- Haenertsburg (12km)	Rebuilding of lines	01-07- 2018	30-06-2023	R4 900 000	1 200 000	R1 200 000	R1 000 000	R1 000 000	R500 000	Own	GTM
EED- 116	Rebuilding of lines Gravelotte – De Neck (15 km)	Rebuilding of lines	01-07- 2018	30-06-2023	R4 500 000	R500 000	R1 500 000	R500 000	R500 000	R500 000	Own	GTM
EED- 117	Rebuilding of 33 KV lines – Lalapanzi – Waterbok (2 km)	Rebuilding of lines	01-07- 2018	30-06-2023	R 3 100 000	R1 000 000	R500 000	R500 000	R500 000	R1 000 000	Own	GTM

EED- 118	Rebuilding of Mashutti 11kv line (4km)	Rebuilding of lines	01-07- 2018	30-06-2023	R2 400 000	R500 000	R500 000	R500 000	R500 000	R500 000	Own	GTM
EED- 119	Rebuilding of Deeside 11kv line	Rebuilding of lines	01-07- 2018	30-06-2023	R2 884 000	R500 000	R600 000	R600 000	R600 000	R500 000	Own	GTM
EED- 120	Rebuilding of Yarmona/Shivula ri 11kv line (4km)	Rebuilding of lines	01-07- 2018	30-06-2023	R2 884 000	R500 000	R600 000	R600 000	R600 000	R500 000	Own	GTM
EED- 121	Rebuilding of Ledzee 11kv line from LZ44 to Vandergrey Farm (3,5km)	Rebuilding of lines	01-07- 2018	30-06-2023	R2 700 000	R500 000	R1500 000	R600 000	R600 000	R500 000	Own	GTM
EED- 122	Rebuilding of lines – Letsitele Valley substation – Bosbou and all T offs (22 km)	Rebuilding of lines	01-07- 2018	30-06-2023	R4 000 000	R1 000 000	R500 000	R1 000 000	R1 000 000	R1 000 000	Own	GTM
Proje ct	Project Name	Project	Project Dura	ation	Total		Five (5) Y	ear Budget			Source	Imple
	and Location	Description			budget			-			of	menti
No.	and Location		Date: Start	Date: Finish		2018/19	2019/20	2020/21	2021/22	2022/23		
	Rebuilding of Lushof South 11kv lines			Date:		<b>2018/19</b> R500 000		2020/21 R500 000	<b>2021/22</b> R500 000	<b>2022/23</b> R500 000	of	menti ng
No. EED-	Rebuilding of Lushof South	Description Rebuilding of	Date: Start	Date: Finish	budget		2019/20				of Funding	menti ng Agen t

EED- 126	Rebuilding of Haenertsburg 11kv lines	Rebuilding of lines	01-07-2018	30-06-2023	R5 000 000	R1 000 000	R1000 000	R1000 000	R1000 000	R1 000 000	Own	GTM
EED- 127	Rebuilding of Campsies Glen 11kv lines	Rebuilding of lines	01-07-2018	30-06-2023	R5 000 000	R1 000 000	R1000 000	R1000 000	R1000 000	R1 000 000	Own	GTM
EED- 128	Rebuilding of Politsi Valley 11kv lines	Rebuilding of lines	01-07-2018	30-06-2023	R5 000 000	R1000 000	R1000 000	R1000 000	R1000 000	R1 000 000	Own	GTM
EED- 129	Rebuilding of CP Minnaar 11kv lines	Rebuilding of lines	01-07-2018	30-06-2023	R2 500 000	500 000	R500 000	R500 000	R500 000	R500 000	Own	GTM
EED- 130	Rebuilding of Waterbok 11kv lines	Rebuilding of lines	01-07-2018	30-06-2023	R2 000 000		R1000 000		R1000 000	R0-00	Own	GTM
EED- 131	Rebuilding of Mieliekloof / Deerpark 11kv lines	Rebuilding of lines	01-07-2018	30-06-2023	R2 000 000		R500 000	R500 000	R500 000	R0-00	Own	GTM
EED- 132	Rebuilding of Letaba Feeder 33KV line	Upgrading substation	01-07-2018	30-06-2023	R4 500 000	1000 000	R750 000	R1 000 000	R1000 000	R1000 000	Own	GTM
Proje ct	Project Name and Location	Project Description	Project Dura	ation	Total budget		Five (5) Y	ear Budget			Source of	Imple menti
No.			Date: Start	Date: Finish		2018/19	2019/20	2020/21	2021/22	2022/23	Funding	ng Agen t
EED- 133	Upgrading of Waterbok 33/11KV Substation	Increasing capacity on the Waterbok 33/11KV Substation: Extension of the plinth, new	01-07- 2018	30-06-2023	R1000 000	1000 000				R0-00	Own	GTM

Proje ct No.	Project Name and Location	Project Description	Project Du	ration	Total budget						Source of Funding	Imple menti ng
EED- 136	Replace 2 x 20 MVA 66/11 kV ( Linked to Revenue on New Electricity Connections	Replace 2x10 MVA 66/11 kV transformers with 2 x 20MVA new transformers with new panels and cabling	01-07- 2018	30-06-2023	R22 350 000	R9 000 000	R2 350 000	R5 000 000	R5 000 000	R5 000 000	Loan	GTM
EED- 135	Houtbosdorp11K V Ring	Construction of a new 11KV line to form a Ring feed	01-07- 2018	30-06-2023	R1500 000					R0-00	Own	GTM
EED- 134	Upgrading of Blacknoll 33/11KV Substation	fencing, provision for a 2nd 2MVA transformer, new busbars, etc Increasing capacity on the Blacknoll 33/11KV Substation: Extension of the plinth, new fencing, provision for a 2nd 2MVA transformer, new busbars, etc	01-07- 2018	30-06-2023	R1000 000	R1000 000				R0-00	Loan	GTM

												Agen t
			Date: Start	Date: Finish		2018/19	2019/20	2020/21	2021/22	2022/23		
EED- 137	Substation Fencing	Replaced damaged fencing in substations	01-07- 2018	30-06-2023	R2 500 000	R500 000	R500 000	R500 000	R500 000	R500 000	Own	GTM
EED- 138	Replacing of old SS1 electrical substation circuit breakers with compact switchgear	Replacing of old SS1 electrical substation circuit breakers with compact switchgear, installation of a 11KV minisub	01-07- 2018	30-06-2019	R6 000 000	R4 000 000				R0-00	Loan	GTM
EED- 139	Replace 11 kV and 33 kV Auto reclosers per annum (Item B53 6/14)	Replace 11 kV and 33 kV Auto reclosers per annum (Item B53 6/14)	01-07- 2018	30-06-2023	R7 500 000	R1 500 000	Own	GTM				
EED- 140	Building of new 4 MVA, 33/11 kV Substation at Agatha	Building of new substation	01-07- 2018	30-06-2020	1500 000	1500 000				R0-00	Own	GTM
EED- 141	Refurbishment of the Ebenhezer 33kV Feeder	Refurbishment of the Ebenhezer 33kV Feeder	01-07- 2018	30-06-2023	R5 000 000	R1000 000	R1000 000	R1 000 000	R1 000 000	R1 000 000	Own	GTM
EED- 142	Install 33kV voltage regulator on the 33kV Haenertsburg ring	Install 33kV voltage regulator on the 33kV Haenertsburg ring	01-07- 2018	30-06-2020	R2 000 000	2000 000	R2 000 000			R0-00	Own	GTM

EED- 143	Rebuild 66 kV wooden line from Tzaneen to Tarentaalrand	Rebuild 66 kV wooden line from Tzaneen to Tarentaalrand	01-07- 2019	30-06-2020	R9 900 000	R2 000 000	R2 900 000	R2 000 000	R2 000 000	R3 000 000	Own	GTM
-------------	--	--	----------------	------------	------------	------------	------------	------------	------------	------------	-----	-----

			UPGRADE	& MAINTENA	NCE OF SPO	RTS AND RECI	REATIONAL	FACILITIES				
Project	Project Name	Project	Project Dura	ation	Total		Five (5)	) Year Budget			Source	Impleme
No.	and Location	Description	Date: Start	Date: Finish	budget	2018/19	2019/20	2020/21	2021/22	2022/23	of Funding	nting Agent
ESD-144	Lenyenye stadium upgrade phase 2	Lenyenye stadium upgrade phase 2	01/07/2020	30/06/2021	<u>R14 207</u> <u>714</u>			R13 007 714 R1 200 000			MIG Own	GTM
ESD-145	Upgrading Juliesburg Sports Ground Phase 1 of 2 and 2 of 2	Upgrading Juliesburg Sports Ground	01/07/2018	30/06/2020	R7 106 334	R7 106 334					MIG	GTM

#### KEY PERFOMANCE AREA: LOCAL ECONOMIC DEVELOPMENT

PRIORITY ISSUE: INCREASED ECONOMIC ACTIVITY

STRATEGIC OBJECTIVE: CREATE A STABLE AND AN ENABLING ENVIRONMENT BY ATTRACTING SUITABLE INVESTORS

STRATEGY/INTERVENTION; BY PROVIDING A CONDUCIVE ENVIRONMENT FOR INCREASED ECONOMIC ACTIVITY

**OUTCOME:** INCREASED EMPLOYMENT

GTEDA

Project No.	Project Name and	Project Description	Project	Duration	Total budget		Five (5) Yea	r Budget			Source of	Imple menti
	Location		Date: Start	Date: Finish		2018/19	2019/20	2020/21	2021/22	2022/23	Funding	ng Agent
GTEDA- 146	Purchase of Mscoa printers and programmes	Office IT and support equipment	01-07- 2018	30-06- 2019	R235 000	R235 000					Own	GTM

## KEY PERFOMANCE AREA: GOOD GOVERNANCE AND PUBLIC PARTICIPATION

PRIORITY ISSUE: GOOD GOVERNANCE

STRATEGIC OBJECTIVE: EFFECTIVE AND EFFECIENT ADMINISTRATION

#### STRATEGY/INTERVENTION: BY ESURING EFFECTIVE ADMINISTRATION

OUTCOME: GOOD GOVERNANCE

Project No	Project Name and location	Project Description	Project Durat	ion	Total Budget		Five	(5) year Budge	et		Source of Funding	Imple menti
		Decemption	Date: Start	Date: Finish		2018/19	2019/20	2020/21	2021/22	2022/23	- r analing	ng Agent
	INTERNAL AUDIT											
MM-147	Purchase of Risk Management Software	Purchase of Risk Management Software	01/07/2020	30/06/2021	R600 000			R600 000			Own	GTM

#### **PRIORITY ISSUE**: EFFECTIVE ADMINISTRATIVE

## STRATEGIC OBJECTIVE: EEFECTIVE AND EFFICIENT ADMINISTRATION

## STRATEGY/INTERVENTION: BY ENSURING AN EFFECTIVE IT SYSTEM

## **OUTCOME: EFFECTIVE ADMINISTRATION**

Project No	Project Name and location	Project Description	Project Durat	tion	Total Budget		Fiv	/e (5) year Budg	jet		Source	Implemen ting
110		Docomption	Date: Start	Date: Finish	Duugot	2018/19	2019/20	2020/21	2021/22	2022/23	Funding	Agent
					INFORMAT	ION TECHNOL	OGY					
CORP- 148	Procurement of Internet Services	Procurement of Internet Services	01/07/2021	30/06/2022	R240 000				R240 000		Finance Lease	GTM
CORP - 149	Leasing of Franking Machine for 36 months	Leasing of Franking Machine for 36 months	01/07/2021	30/06/2022	R35 000				R35 000		Finance Lease	GTM

Project No	Project Name and location	Project Description	Project Durat	ion	Total Budget		Fi	ve (5) year Budg	get		Source of	Implemen ting
	and location	Description	Date: Start	Date: Finish		2018/19	2019/20	2020/21	2021/22	2022/23	Funding	Agent
				-		ON TECHNOL	OGY					-
CORP - 150	Procurement & Installation of additional network ports	Procurement & Installation of additional network ports	01/07/2021	30/06/2022	R300 000				R300 000		Finance Lease	GTM
CORP - 151	Leasing of Desktops and Laptops& Councillors tablets	Leasing of Desktops and Laptops& Councillors tablets	01/07/2018	30/06/2019	R2 200 000	R2 200 000					Finance Lease	GTM
CORP - 152	Leasing Of Managed Printing Services	Leasing Of Managed Printing Services	01/07/2021	30/06/2022	R1000 000				R1000 000		Own	GTM
CORP - 153	Procurement of Network switches, Routers and Firewall and installation	Procurement of Network switches, Routers and Firewall and installation	01/07/2018	30/06/2019	R1 200 000	R1 200 000					Finance Lease	GTM
CORP - 154	Procurement of Servers and Installation	Procurement of Servers and Installation	01/07/2018	30/06/2019	R1600 000	R1600 000					Finance Lease	GTM
CORP - 155	Procurement of broadband network to other Satellite Offices	Procurement of broadband network to other Satellite Offices	01/07/2021	30/06/2022	R1000 000				R1000 000		Own	GTM

Project No	Project Name and location	Project Description	Project Dura	tion	Total Budget		F	ive (5) year Buc	lget		Source of Funding	Imple menti
		Description	Date: Start	Date: Finish		2018/19	2019/20	2020/21	2021/22	2022/23		ng Agent
					FURNITURE A	AND EQUIPME	INTS					
EED- 156	Purchase office furniture and equipment for the Electrical Engineering department	Purchase office furniture and equipment for the Electrical Engineering department	01/07/2018	30/06/2019	R 100 000	R 100 000					Own	GTM
ESD- 157	Purchase office furniture and equipment for the Engineering Services department	Purchase office furniture and equipment for the Engineering Services department	01/07/2018	30/06/2019	R 100 000	R 100 000					Own	GTM
ММ- 158	Purchase office furniture and equipment for Office of the Municipal Manager	Purchase office furniture and equipment for Office of the Municipal Manager	01/07/2018	30/06/2019	R 100 000	R 100 000					Own	GTM
CORP- 159	Purchase office furniture and equipment for the Corporate Services Department	Purchase office furniture and equipment for the Corporate Services Department	01/07/2018	30/06/2019	R 100 000	R 100 000					Own	GTM
CFO- 160	Purchase office furniture and equipment for the Budget & Treasury Department	Purchase office furniture and equipment for the Budget & Treasury Department	01/07/2018	30/06/2019	R 100 000	R 100 000					Own	GTM

PED-	Purchase office	Purchase office	01/07/2018	30/06/2019	R 100 000	R 100 000			Own	GTM
161	furniture and	furniture and								
	equipment for	equipment for								
	the Planning &	the Planning &								
	Economic	Economic								
	Department	Department								
CSD-	Purchase office	Purchase office	01/07/2018	30/06/2019	R 100 000	R 100 000			Own	GTM
162	furniture and	furniture and								
	equipment for	equipment for								
	the Community	the Community								
	Services	Services								
	Department	Department								

#### **OPERATIONAL PROJECTS**

#### **KEY PERFORMANCE AREA: SPATIAL RATIONALE**

PRIORITY ISSUE: SPATIAL DEVELOPMENT

STRATEGIC OBJECTIVE: ENHANCED INTEGRATED DEVELOPMENT PLANNING

STRATEGY/INTERVENTION: BY REVIEWING THE SDF AND IDP

OUTCOME: INTEGRATED SPATIAL PLANNING AND DEVELOPMENT

Т	Project Name and location	Project Description	Project Dura	ation	Total Budget		Five	(5) year Bud	get		Source of	Implem enting
		Decomption	Date: Start	Date: Finish	got	2018/19	2019/20	2020/21	2021/22	2022/23	Funding	Agent
					TOWN P	LANNING						
PED- 163	Formulation of land use scheme for gtm area as per SPLUMA	Development of a policy document to regulate land development	01/07/2018	30/06/2019	R2500 00	R1000 000					Own	GTM
					HUMAN SE	TTLEMENT						
PED- 164	Review of Municipal Housing Sector Plan	Review of Municipal Housing Sector Plan	01/07/2018	30/06/2019	R1200 000	R1200 000					Own	GTM
				LOC	CAL ECONOM		IENT					1
PED- 165	Agricultural Expo	Hosting the Annual Agricultural Expo	01/07/2018	30/06/2022	R5000 000	R1000 000	R1000 000	R1000 000	R1000 000		Own	GTM

PED- 166	Incentive Policy	Implimentation of the Incentive Policy	01/07/2018	30/06/2022	R10 000 000	R2000 000	R2000 000	R2000 000	R2000 000	Own	GTM
PED- 167	LED Strategy- Implimentation of Projects	Implimentation of the LED strategy	01/07/2018	30/06/2022	R12500 000	R2500 000	R2500 000	R2500 000	R2500 000	Own	GTM

#### KEY PERFORMANCE AREA: BASIC SERVICE DELIVERY AND INFRASTRUCTURE DEVELOPMENT

**PRIORITY ISSUE:** DELIVERY OF BASIC SERVICES

STRATEGIC OBJECTIVE: IMPROVED ACCES TO AFFORDABLE AND SUSTAINEBLE BASIC SERVICES

**STRATEGY/INTERVENTION**: BY PROVIDING AFFORDABLE AND SUSTAINABLE BASIC SERVICES

OUTCOME: DELIVERY OF BASIC SERVICES TO THE PEOPLE

# HOUSEHOLD ELECTRICITY

Project No	Project Name	Project Description	Project Duration	on	Total Budget		ł	Five (5) year Bu	dget		Source of Funding	Imple mentin
	and location		Date: Start	Date: Finish		2018/19	2019/20	2020/21	2022/2023	2023/2024		g Agent
EED- 168	Electrific ation of Shongani Phase 2	Electrification of Shongani Phase 2	01-07-2018	30-06-2019	R1,881,000.00	R1,881,000.00					INEP	ESKO M
EED- 169	Electrific ation of Burgersd orp Phase 2	Electrification of Burgersdorp Phase 2	01-07-2018	30-06-2019	R285,000.00	R285,000.00					INEP	ESKO M
EED- 170	Electrific ation of Motseten	Electrification of Motseteng/Ma ele/Moime	01-07-2018	30-06-2019	R4,125,000.00	R4,125,000.00					INEP	GTM

	g/Maele/ Moime								
EED- 171	Electrific ation of Mokgolo boto	Electrification of Mokgoloboto	01-07-2018	30-06-2019	R1,995,000.00	R1,995,000.00		INEP	ESKO M
EED- 172	Electrific ation of Mariveni C	Electrification of MariveniC	01-07-2018	30-06-2019	R2,029,500.00	R2,029,500.00		INEP	GTM
EED- 173	Electrific ation of Zanghom a	Electrification of Zanghoma	01-07-2018	30-06-2019	R214,500.00	R214,500.00		INEP	GTM
EED- 174	Electrific ation of Lenyeny e	Electrification of Lenyenye	01-07-2018	30-06-2019	R1,402,500.00	R1,402,500.00		INEP	GTM
EED- 175	Electrific ation of Mandlha kazi Marikani Extensio n2	Electrification of Mandlhakazi Marikani Extension2	01-07-2018	30-06-2019	R2,268,000.00	R2,268,000.00		INEP	GTM
EED- 176	Electrific ation of Mbhekwa na	Electrification of Mbhekwana	01-07-2018	30-06-2019	R874,500.00	R874,500.00		INEP	GTM
EED- 177	Electrific ation of Relela	Electrification of Relela	01-07-2018	30-06-2019	R676,500.00	R676,500.00		INEP	GTM
EED- 178	Electrific ation of Jokong/ Moleket Ia	Electrification of Jokong/Molek etla	01-07-2018	30-06-2019	R786,600.00	R786,600.00		INEP	ESKO M
EED- 179	Electrific ation of Semarela	Electrification of Semarela/Rha pelo/Sethone.	01-07-2018	30-06-2019	R649,800.00	R649,800.00		INEP	ESKO M

	/Rhapelo/ Sethone.									
EED- 180	Electrific ationatio n of Setheeni	Electrificationa tion of Setheeni	01-07-2018	30-06-2019	R528,000.00	R528,000.00			INEP	GTM
EED- 181	Electrific ation of Mogapen g(mmaph ut)	Electrification of Mogapeng(m maphuti)	01-07-2018	30-06-2019	R1,191,300.00	R1,191,300.00			INEP	ESKO M
EED- 182	Electrific ation of Mackery Extensio n 7	Electrification of Mackery Extension 7	01-07-2018	30-06-2019	R1,122,000.00	R1,122,000.00			INEP	GTM
EED- 183	Electrific ation of Nabane	Electrification of Nabane	01-07-2018	30-06-2019	R363,000.00	R363,000.00			INEP	GTM
EED- 184	Electrific ation of Marumof ase	Electrification of Marumofase	01-07-2018	30-06-2019	R363.000.00	R363.000.00			INEP	GTM
EED- 185	Electrific ation of New Phepene	Electrification of New Phepene	01-07-2018	30-06-2019	R478,500.00	R478,500.00			INEP	GTM
EED- 186	Electrific ation of Motlawa	Electrification of Motlawa	01-07-2018	30-06-2019	R1,287,000.00	R1,287,000.00			INEP	GTM
EED- 187	Electrific ation of Gavaza	Electrification of Gavaza	01-07-2018	30-06-2019	R264,000.00	R264,000.00			INEP	GTM

## **PRIORITY ISSUE:** DELEVERY OF BASIC SERVICES

STRATEGIC OBJECTIVE: IMPROVED ACCES TO AFFORDABLE AND SUSTAINEBLE BASIC SERVICES STRATEGY/INTERVENTION: BY PROVIDING AFFORDABLE AND SUSTAINABLE BASIC SERVICES OUTCOME: DELIVERY OF BASIC SERVICES TO THE PEOPLE

Projec t No.	Project Name + location	Project descripti	Project	<u>Duration</u>			<u>_Fiv</u>	<u>e (5) Year Bu</u>	<u>dget</u>		<u>Source</u> <u>of</u> Funding	Implem entation
		<u>on</u>	<u>Start</u> <u>dates</u>	End dates	<u>Total</u> <u>Budget</u>	<u>Opex</u> <u>2018/201</u> <u>9</u>	<u>Opex</u> 2019/2020	<u>Opex</u> 2020/2021	<u>Opex</u> 2021/2022	<u>Opex</u> 2022/2023	runung	<u>Agent</u>
					WASTE M	ANAGEMEN	<u>IT</u>					
CSD- 188	Urban Waste Management @ Tzaneen; Letsitele & Haenertsburg	GTM Kerbside collection s	01/07/201 8	01/07/202 3	R 204 520 850.00	R 33 500 000.00	R 36 850 000.00	R 40 535 000.00	R 44 588 500.00	R 49 047 350.00	G.T.M.	GTM
CSD- 189	Urban Waste Management @ Tzaneen; Letsitele & Haenertsburg	GTM Litterpicki ng	01/07/201 8	01/07/202 3	R 97 681 600.00	R 16 000 000.00	R 17 600 000.00	R 19 360 000.00	R 21 296 000.00	R 23 425 600.00	G.T.M.	GTM
CSD- 190	Public Toilet Management @ Tzaneen; Haenertsburg; Nkowankowa & Letsitele	GTM Cleansin g of Toilet- blocks	01/07/201 8	01/07/202 3	R 54 945 900.00	R 9 000 000.00	R 9 900 000.00	R 10 890 000.00	R 11 979 000.00	R 13 176 900.00	G.T.M.	GTM
CSD- 191	Enforcement Management @ Tzaneen; Haenertsburg; Lenyenye; Nkowankowa & Letsitele	GTM Law- enforcem ent	01/07/201 8	01/07/202 3	R 5 105 100.00	R -	R 1 100 000.00	R 1 210 000.00	R 1 331 000.00	R 1 464 100.00	G.T.M.	GTM
CSD- 192	Waste Minimization @ Tzaneen; Nkowankowa; Lenyenye; Letsitele & Haenertsburg	GTM Recycling at source	01/07/201 8	01/07/202 3	R 3 052 550.00	R 500 000.00	R 550 000.00	R 605 000.00	R 665 500.00	R 732 050.00	G.T.M.	GTM
CSD- 193	Bulk Waste Management @ 5 x Suburbs	MSP Bulk Waste collection s	01/07/201 8	01/07/202 3	R 36 756 720.00	R -	R 7 920 000.00	R 8 712 000.00	R 9 583 200.00	R 10 541 520.00	G.T.M.	GTM

CSD- 194	Urban Waste Management @ Nkowankowa	MSP Kerbside collection s	01/07/201 8	01/07/202 3	R 32 385 350.83	R 5 304 638.88	R 5 835 102.77	R 6 418 613.04	R 7 060 474.35	R 7 766 521.78	G.T.M.	GTM
CSD- 195	Urban Waste Management @ Lenyenye	MSP Kerbside collection s	01/07/201 8	01/07/202 3	R 26 818 264.47	R 4 392 764.16	R 4 832 040.58	R 5 315 244.63	R 5 846 769.10	R 6 431 446.01	G.T.M.	GTM
CSD- 196	Urban Waste Management @ Tzaneen + Rural North	MSP Litterpicki ng	01/07/201 8	01/07/202 3	R 43 177 913.88	R 7 072 433.52	R 7 779 676.87	R 8 557 644.56	R 9 413 409.02	R 10 354 749.92	G.T.M.	GTM
CSD- 197	Urban Waste Management @ Nkowankowa	MSP Litterpicki ng	01/07/201 8	01/07/202 3	R 22 009 023.48	R 3 605 022.60	R 3 965 524.86	R 4 362 077.35	R 4 798 285.08	R 5 278 113.59	G.T.M.	GTM
CSD- 198	Rural Waste Management @ Rural W.S.A.`s (Waste Service Areas)	MSP Bulk Waste collection s	01/07/201 8	01/07/202 3	R 33 578 049.76	R 5 499 999.96	R 6 049 999.96	R 6 654 999.95	R 7 320 499.95	R 8 052 549.94	G.T.M.	GTM
CSD- 199	Rural Waste Management @ 66 x W.S.A.`s (Waste Service Areas)	EPWP Kerbside collection s	01/07/201 8	01/07/202 3	R 56 716 379.00	R 9 290 000.00	R 10 219 000.00	R 11 240 900.00	R 12 364 990.00	R 13 601 489.00	G.T.M. = (R4,390 ,000) E.P.W.P .= (R4,900 ,000)	GTM
CSD- 200	Rural Waste Management @ 66 x W.S.A.`s (Waste Service Areas)	EPWP Awarene ss & Educatio n	01/07/201 8	01/07/202 3	R 3 724 111.00	R 610 000.00	R 671 000.00	R 738 100.00	R 811 910.00	R 893 101.00	G.T.M. = (R610,0 00)	GTM
CSD- 201	Disposal Management @ Tzaneen Landfill- site	MSP Landfill operation s	01/07/201 8	01/07/202 3	R 60 421 442.09	R 9 896 880.00	R 10 886 568.00	R 11 975 224.80	R 13 172 747.28	R 14 490 022.01	G.T.M.	GTM

CSD- 202	Disposal Management @ Tzaneen Landfill- site	MSP GRAP-19 Audit	01/07/201 8	01/07/202 3	R 2 442 040.00	R 400 000.00	R 440 000.00	R 484 000.00	R 532 400.00	R 585 640.00	G.T.M.	GTM
CSD- 203	Public Toilet Management @ Lenyenye	MSP Cleansin g of Toilet- blocks	01/07/201 8	01/07/202 3	R 3 052 550.00	R 500 000.00	R 550 000.00	R 605 000.00	R 665 500.00	R 732 050.00	G.T.M.	GTM

## PRIORITY ISSUE: ENVIRONMENTAL MANAGEMENT SERVICES

### STRATEGIC OBJECTIVE:

# STRATEGY/INTERVANTION:

# OUTCOME:

Project No	Project Name and Location	Project Description	Project Dura	tion	Total Budget	Five (5) Ye	ear Budget				Source of Funding	Implemen ting
			Date Start	Date Finish		2018/19	2019/20	2020/21	2021/22	2022/23		Agency
CSD- 204	Development and implimentation of water quality monitoring schedule and mapping of water sampling points	Development and implimentation of water quality monitoring schedule and mapping of water sampling points	01/07/2018	30/06/2019	R138 000	R72 000					Own	GTM

CSD- 205	Evaluation of formal food hygiene premises	Evaluation of formal food hygiene premises	01/07/2018	30/06/2019	R100 000	R50 000			Own	GTM
CSD- 206	Implementation of Integrated Vector Control Plan	Implementation of Integrated Vector Control Plan	01/07/2018	30/06/2019	R250 000	13 000			Own	GTM
CSD- 207	Develop themes for awareness campaigns & host workshops	Develop themes for awareness campaigns & host workshops	01/07/2018	30/06/2019	R155 400	R 81 400			Own	GTM
CSD- 208	Environmental Compliance Monitoring& Enforcement and Development &Implimentation of Environmental Framework	Environmental Compliance Monitoring& Enforcement and Development &Implimentation of Environmental Framework	01/07/2018	30/06/2019	R1 500 000	R800 000			Own	GTM
CSD- 209	Facilities cleaning: Procurement of Appropriate Cleaning Materials	Facilities cleaning: Procurement of Appropriate Cleaning Materials	01/07/2018	30/06/2019	R260 000	R140 000			Own	GTM

#### PRIORITY ISSUE: LIBRARY SERVICES

STRATEGIC OBJECTIVE: ENHANCED SUSTAINABLE ENVIRONMENTAL MANAGEMENT AND SOCIAL DEVELOPMENT

**STRATEGY/INTERVANTION:** EFFECTIVE, ACCESSIBLE LIBRARY SERVICES

OUTCOME: ENHANCED EDUCATION AND IMPROVED QUALITY OF LIFE

Project No	Project Name and Location	Project Description	Project Dura	tion	Total Budget	Five (5) Ye	ear Budget				Source of Funding	Implemen ting
			Date Start	Date Finish	•	2018/19	2019/20	2020/21	2021/22	2022/23		Agency
CSD- 210	Library development and reading promotion (Existing libraries)	Accurate information services, continuous user education, free Internet provision, prompt lending services and balanced collection development	01/07/2018	30/06/2023	R85,303,3 41 (Over 5 years with 5,6% increase p/a)	R12,861, 206	R13,697,1 85	R14,587, 502	R15,535, 689	R16,545,5 09	Own	GTM
CSD- 211	Library development and reading promotion (New libraries: Motupa) Library built through donation/partner ships	Accurate information services, continuous user education, free Internet provision, prompt lending services and balanced collection development (Estmated date of opening: 1 January 2019)	01/01/ 2019	30/06/2023	R8,787,24 4 (Over 5 years with 5,6% increase p/a)	R1,543,3 44	R1,643,66 1	R1,750,4 99	R1,864,2 81	R1,985,45 9	Own	GTM
CSD- 212	Library development and reading promotion (New libraries: Runnymede) Library built through DSAC	Accurate information services, continuous user education, free Internet provision, prompt lending services and balanced collection development	01/01/2020	30/06/2023	R5,600,23 9 (Over 3 years with 5,6% increase p/a)			R1,750,4 99	R1,864,2 81	R1,985,45 9	Own	GTM
CSD- 213	Annual library competition, creative holiday	Annual library competition, creative holiday	01/07/2018	30/06/2023	R78.828 (Over 5 years with	R13,845	R14,745	R15,703	R16,724	R17,811	Own	GTM

programmes and book- related arts and culture events	programmes and book-related arts and culture events arranged and held	5,6% increase p/a)				
arranged and held						

# PRIORITY ISSUE: PARKS, SPORTS, ARTS & CULTURE

# STRATEGIC OBJECTIVE:

# STRATEGY/INTERVANTION:

## OUTCOME:

Project No	Project Name and Location	Project Description	Project Duration		Total Budget	Five (5) Ye	ear Budget				Source of Funding	Impleme nting
			Date Start	Date Finish		2018/19	2019/20	2020/21	2021/22	2022/23		Agency
CSD- 214	Garden Maintenance- Maintenance of developed parks and gardens	Maintenance of developed parks and gardens	01/07/2018	30/06/2019	R5000 000	R5000 000					Own	GTM
CSD- 215	Slashing- Clearing of invader weeds, shrubs and wild grass	Clearing of invader weeds, shrubs and wild grass	01/07/2018	30/06/2019	R500 000	R500 000					Own	GTM
CSD- 216	Cultural activities- Organising Mayors Cup	Cultural activities- Organising Mayors Cup	01/07/2018	30/06/2019	R700 000	R350 000					Own	GTM
CSD- 217	Cemetry Maintenance- Slashing of cemetery yards and parking area, trees planting and	Slashing of cemetery yards and parking area, trees planting and pruning, record keeping	01/07/2018	30/06/2019	R1 220 000	R720 000						

	pruning, record keeping.								
CSD- 218	Lenyenye Old Cemetry- Relocation of old fence to close in, all graves buried outside the fence	Relocation of old fence to close in, all graves buried outside the fence	01/07/2018	30/06/2019	R1700 000	R1700 000		Own	GTM
CSD- 219	Community grounds maintenance	Grading, compaction, levelling of sport fields	01/07/2018	30/06/2019	R150 000	R150 000		Own	GTM
CSD- 220	Internal Sports Activities	Coordinate participation in various sporting codes	01/07/2018	30/06/2019	R5000 000	R5000 000		Own	GTM
CSD- 221	Coordination of District, Provincial and National Sports Arts and Culture	Coordinate sports activities, indigenous games, Maphungubye activities as well as local national, provincial and district sports, arts and culture activities	01/07/2018	30/06/2019	R100 000	R100 000		Own	GTM
CSD- 223	Grass Cutting, Tree felling and Garden Maintenance at Haenertzburg	Grass Cutting, Tree felling and Garden Maintenance at Haenertzburg	01/07/2018	30/06/2019	R540 000	R280 000		Own	GTM
CSD- 224	Garden Maintenance of developed parks and gardens park 944-2065	Garden Maintenance of developed parks and gardens park 944-2065	01/07/2018	30/06/2019	R50 000			Own	GTM
CSD- 225	Sports Upgrade: Compaction and levelling with good soil of	Sports Upgrade: Compaction and levelling with good	01/07/2018	30/06/2019				Own	GTM

basic sports	soil of basic sports					
grounds	grounds					

#### KEY PERFORMANCE AREA: LOCAL ECONOMIC DEVELOPMENT

PRIORITY ISSUE: INCREASED ECONOMIC ACTIVITY

STRATEGIC/INTERVENTION: CREATE A STABLE AND AN ENABLING ENVIRONMENT BY ATTRACTING SUITABLE INVESTORS

STRATEGY/INTERVENTION: BY PROVIDING A CONDUCIVE ENVIRONMENT FOR INCREASED ECONOMIC ACTIVITY

**OUTCOME:** INCREASED EMPLOYMENT

Project No	Project Name and Location	Project Description	Project Dura	tion	Total Budget	Five (5) Ye	ear Budget					Implementi ng Agency
			Date Start	Date Finish		2018/19	2019/20	2020/21	2021/22	2022/23		
PED- 226	SMME support	Support for SMME's within GreaterTzaneen Municipality	01/07/2018	30/06/2019	R450 000	R450 000					Own	GTM

GTEDA

Proje ct No	Project Name and Location	Project Description			Total Budget	Five (5) Ye	ar Budget				Source of Funding	Implemen ting
			Date Start	Date Finish		2018/19	2019/20	2020/21	2021/22	2022/2 3		Agency
GTE DA- 227	Support SMME in accessing investment capital	Assist SMME in accessing investment in the identified projects	01/07/2018	30/06/2019	R290 000	R290 000					GTEDA	GTEDA
GTE DA- 228	Training of 15 SMMEs in generic business management	Training of 15 SMMEs in generic business management and in the focus areas.	01/07/2018	30/06/2019	R100 000	R100 000					GTEDA	GTEDA
GTE DA- 229	Entrepreneurshi p career guidance and mentorship	Entrepreneurship career guidance and mentorship	01/07/2018	30/06/2019	R50 000	R50 000					GTEDA	GTEDA
GTE DA- 230	SMME Incubation	SMME Incubation	01/07/2018	30/06/2019	R30 000	R30 000					GTEDA	GTEDA

GTE DA- 231	Community radio station (GTFM) Strategic Support	Community radio station (GTFM) Strategic Support	01/07/2018	30/06/2019	R70 000	R70 000			GTEDA	GTEDA
GTE DA- 232	Property Development proposal	Proposal on Property development	01/07/2018	30/06/2019	R40 000	R40 000			GTEDA	GTEDA
GTE DA- 233	Tzaneen Dam Resort facilitation	Facilitation of establishment of Resort project in Jetty 3	01/07/2018	30/06/2019	R30 000	R30 000			GTEDA	GTEDA
GTE DA- 234	Library Project support in Khwekhwe High school	Support the establishment of Library at Khwekhwe High School	01/07/2018	30/06/2019	R10 000	R10 000			GTEDA	GTEDA
GTE DA- 235	Nkowakowa Industrial Project	Coordiantion of Entrepreneurs to the Nkowakowa Industrial Project	01/07/2018	30/06/2019	R10 000	R10 000			GTEDA	GTEDA

### PRIORITY ISSUE: EFFECTIVE ADMINISTRATIVE

STRATEGIC OBJECTIVE: EEFECTIVE AND EFFICIENT ADMINISTRATION

STRATEGY/INTERVENTION: BY ENSURING AN EFFECTIVE IT SYSTEM

OUTCOME: EFFECTIVE ADMINISTRATION

Project No	Project Name and location	Project Description	Project Durati	ion	Total Budget		Five	(5) year Budg	jet		Source of	Implemen ting
			Date: Start	Date: Finish		2018/19	2019/20	2020/21	2021/22	2022/23	Funding	Agent

				INTEG	RATED DEVEL	OPMENT PL	ANNING					
MM-234	IDP Strategic Planning Session	Convene the IDP Strategic Planning Workshop to review the strategic intent of Council	01/07/2018	30/06/2023	R2400 000	R500 000	R500 000	R500 000	R500 000	R500 000	Own	GTM
MM-235	IDP/Budget Lekgotla	Convene the IDP/Budget Lekgotla	01/07/2018	30/06/2023	R 1000 000	R 200 000	R 200 000	R 200 000	R 200 000	R200 000	Own	GTM
MM-236	IDP Training	Convene the IDP Training for Management and Councillors	01/07/2018	30/06/2023	R400 000	R 80 000	R 80 000	R 80 000	R 80 000	R80 000	Own	GTM
MM-237	IDP Representative forums	Convene the Representative Forums	01/07/2018	30/06/2023	R1 410 000	R270 000	R270 000	R270 000	R300 000	R300 000	Own	GTM

					LEGA	L SERVICES						
CORP - 238	Contracted Services for Legal services	Contracted Services for Legal services	01/07/2018	30/06/2023	R4 500 000	R14 000 000	R9000 000	R9000 000	R9000 000		Own	GTM
					INTE	RNAL AUDIT						
MM-239	Contracted Services for Special Audits	Contracted Services for Special Audits	01/07/2018	30/06/2023	R600 000	R150 000	R150 000	R150 000	R150 000		Own	GTM
MM -240	Purchase of Audit software	Purchase of Audit software	01/07/2018	30/06/2023	R600 000	R300 000	R100 000	R100 000	R100 000		Own	GTM
			1	•	RISK MANA	GEMENT SER	VICES		•	•		<b>I</b>
MM-241	Appointment of Risk Committee Chairperson	Appointment of Risk Committee Chairperson	01/07/2018	30/06/2023	R100 000	R100 000	R100 000	R100 000	R100 000	R100 000	Own	GTM

### KEY PERFOMANCE AREA: FINANCIAL VIABILITY AND MANAGEMENT

PRIORITY ISSUE: FINANCIAL VIABILITY

STRTEGIC OBJECTIVE: INCREASED FINANCIAL VIABILITY

STRATEGY/INTERVENTION: BY ENSURING IMPLEMENTATION OF EFFECTIVE FINANCIAL MANAGEMENT

OUTCOME: INCREASED FINANCIAL VIABILITY

Proje ct No	Project Name and Location	Project Description	Project Durati	on	Total Budget	Five (5) Ye	ear Budget				Source of Funding	Implemen ting
			Date Start	Date Finish		2018/19	2019/20	2020/21	2021/22	2022/2 3		Agency
				ASSETS MAN	NAGEMEN	T SERVICES	6					
CFO- 242	Contracted services-meter reading Services	Contracted Services for meter reading services	01/07/2018	30/06/2019	R1 659 813	R1 659 813					Own	GTM
CFO- 243	Contracted services- Valuation Roll	Contracted Services for Valuation Roll	01/07/2018	30/06/2019	R2000 000	R2000 000					Own	GTM

CFO- 244	Contracted services-Credit Control	Contracted Services for Credit Control	01/07/2018	30/06/2019	R3 100 000	R3 100 000			Own	GTM
CFO- 245	Consultants– MsCoa	Consultants –MsCoa implementation	01/07/2018	30/06/2019	R3 200 000	R3 200 000			Own	GTM
CFO- 246	Consultants– Assets management	Consultants – Assets management	01/07/2018	30/06/2019	R2 831 000	R2 831 000			Own	GTM
CFO- 247	Consultants– Annual Financial Statements	Consultants –Annual Financial Statements	01/07/2018	30/06/2019	R500 000	R500 000			Own	GTM

#### KEY PERFOMANCE AREA: MUNICIPAL TRANSFORMATION AND ORGANIZATIONAL DEVELOPMENT

PRIORITY ISSUE: EFFECTIVE ORGANISATIONAL PERFOMANCE

STRATEGIC OBJECTIVE: DEVELOPING A HIGH PERFOMANCE CULTURE FOR A CHANGED, DEVERSE, EFFICIENT AND EFFECTIVE LOCAL GOVERNENT

**STRATEGY/INTERVENTION**: BY INSTALLING AN ELECTRONIC ERFPMANCE MONITORING SYSTEM

**OUTCOME: EFFECTIVE ORGANISATION PERFOMANCE** 

Proje ct No	Project Name and Location	Project Description	Project Durati	ion	Total Budget	Five (5) Ye	ear Budget				Source of Funding	Implemen ting
			Date Start	Date Finish		2018/19	2019/20	2020/21	2021/22	2022/2 3		Agency
	1		ľ	PERFORMANCE	MANAGEN	IENT SYST	EMS		•		•	

MM - 247	Electro Perforn Monitor system	mance ring	Purchase of E Performance system		01/07/2018	30/06/2023	R1250 000	R250 000	R250 000	R250 000	R250 000	R250 000	Own	GTM
						SPE	ECIAL PROG	GRAMMES						
					(YOUTH, (	GENDER, DISAB	ILITY, ELDI	ERLY, CHILD	REN AN	D HIV/AIDS	)			
CORP-	248	Annual Assemb		Organize t events	he 01-07- 2018	30/06/202	3 R32 75	4 R1685	4				Own	GTM
CORP-	249	Disabilit	y Council	Organize t events	he 01-07- 2018	30/06/202	3 R17 46	8 R8988					Own	GTM
CORP-	250		l Disability elebration	Organize t events	he 01-07- 2018	30/06/202	3 R17 46	8 R8988					Own	GTM
CORP-	251	National Celebra	l Youth Month tion	Organize t events	he 01-07- 2018	30/06/202	3 R32 75	4 16854					Own	GTM
CORP-	252	Youth S Session		Organize t events	he 01-07- 2018	30/06/202	3 R21 83	6 11 236					Own	GTM
CORP-	253	Youth E Summit	ntrepreneurs	Organize t events	he 01-07- 2018	30/06/202	3 R35 01	9 R11 66	0 123	359			Own	GTM
CORP-	254	Quarter plenary	ly Youth	Organize t events	he 01-07- 2018	30/06/202	3 R33 10	9 R11 02	24 R11	685			Own	GTM
CORP-	255	Children	i's parliament	Organize t events	he 01-07- 2018	30/06/202	3 R19 10	1 R6 360	R67	741			Own	GTM

CORP-2	256	Woman's Month Celebrations	Organize the events	ne 01-07- 2018	30/06/2023	8 R63 672	R21 200	00 R22 47	72			Own	GTM	
CORP-2	257	Men's Forum& Gender Forum	Organize the events	ne 01-07- 2018	30/06/2023	3 R40 358	R15 038	88 R13 02	20			Own	GTM	
CORP-2	258	SAWID&YoungSAWID	Organize the events	ne 01-07- 2018	30/06/2023	3 R82 773	R27 560	60 R29 21	13			Own	GTM	
CORP-2	259	16 days of Activism against woman and children	Organize the events	ne 01-07- 2018	30/06/2023	3 R47 754	R15 900	00 R16 85	54			Own	GTM	
CORP-2	260	Gender Based violence Capacity Building Workshop	e Organize the events	ne 01-07- 2018	30/06/2023	3 R31 836	R10 600	00 R 11 2	36			Own	GTM	
CORP-2	261	World Aids Day	Organize the events	ne 01-07- 2018	30/06/2023	8 R120 873	3 R41 686	86 R44 18	37			Own	GTM	
CORP-	262	HIV/AIDS	Create awareness of HIV/AIDS	on 01-07- 2018	30/06/2023	3 R79 590	R26 500	00 R28 09	90			Own	GTM	
CORP-2	263	Condom Day	Organize the events	ne 01-07- 2018	30/06/2023	3 R72 298	R23 300	00 R24 69	98			Own	GTM	
		<u></u>		1	L	_ L			I	I	<b>I</b>	J	1	
					OCCUPATIONA	AL HEALTH	& SAFETY							
COR P- 264	Organiz Women celebrat	n's month month celebra	ration for	01/07/2018		R145 F 000	R30 000	R30 000	R30 000	R30 000	R30 000	Own	GTM	-

COR P- 265	women employees Men's Heath Awareness	Men's Heath Awareness	01/07/2018	30/06/2023	R145 000	R30 000	R30 000	R30 000	R30 000	R30 000	Own	GTM
COR P- 266	Employee Assistance: Risk Assessment	Employee Assistance: Risk Assessment	01/07/2018	30/06/2019	R360 000	R360 000					Own	GTM
				HUMAN RES	OURCE MA	NAGEMEN	г					
COR P- 267	Traning Employees on Microsoft Office Word , Excel.	Traning Employees on Microsoft Office Word , Excel.	01/07/2018	30/06/2023	R1 269 225	R1 269 225					Own	GTM
COR P- 268	Traning Employees on COBIT (Control Objectives for Information Related Technologies)	Traning Employees on COBIT (Control Objectives for Information Related Technologies)	01/07/2018	30/06/2023	R1 269 225	R1 269 225					Own	GTM
COR P- 269	Traning Employees on ISO 27002 (Information Security Standard)	Traning Employees on ISO 27002 (Information Security Standard)	01/07/2018	30/06/2023	R1 269 225	R1 269 225					Own	GTM

COR P- 270	Traning Employees on ISO 38500 (Corporate Governance of ICT)	Traning Employees on ISO 38500 (Corporate Governance of ICT)	01/07/2018	30/06/2023	R1 269 225	R1 269 225			Own	GTM
COR P- 271	Traning Employees on CISA (Certified Information Systems Auditor)	Traning Employees on CISA (Certified Information Systems Auditor)	01/07/2018	30/06/2023	R1 345 378	R1 345 378			Own	GTM
COR P- 272	Truck Mounted Crane Training	Truck Mounted Crane Training	01/07/2018	30/06/2023	R1 345 378	R1 345 378			Own	GTM
COR P- 273	Traning Employees on Microsoft Office PowerPoint	Traning Employees on Microsoft Office PowerPoint	01/07/2018	30/06/2023	R1 269 225	R1 269 225			Own	GTM
COR P- 274	ORG-PLUS ( a sytem used in Organisational Structure) Training	ORG-PLUS ( a sytem used in Organisational Structure) Training	01/07/2018	30/06/2023	R1 269 225	R1 269 225			Own	GTM
COR P- 275	Operating Regulations for High Voltage System (ORHVS) Training	Operating Regulations for High Voltage System (ORHVS) Training	01/07/2018	30/06/2023	R1 269 225	R1 269 225			Own	GTM

COR P- 276	Tools and techniques for internal auditor block 1	Tools and techniques for internal auditor block 1	01/07/2018	30/06/2023	R1 269 225	R1 269 225			Own	GTM
COR P- 277	Training Employees on Municipal Finance Management Act (MFMA)	Training Employees on Municipal Finance Management Act (MFMA)	01/07/2018	30/06/2023	R1 269 225	R1 269 225			Own	GTM

#### MOPANI/SECTOR DEPARTMENT PROJECTS

### MOPANI DISTRICT MUNICIPALITY

Proje ct No	Project Name and Location	Project Description	Project Duratio	n	Total Budget	Five (5) Ye	ear Budget				Source of Funding	Implemen ting
			Date Start	Date Finish		2018/19	2019/20	2020/21	2021/22	2022/2 3		Agency
MD M- 278	Jopie Mawa Ramotshinyadi	Construction of bulk water supply & reticulation	01/07/2018	30/06/2020		167 992 563	77 537 492				MIG	MDM
MD M- 279	Tours water scheme: bulk lines refurbishment & reticulation (Mogapeng)	Bulk lines refurbishment & reticulation	01/07/2018	30/06/2019	35 536 052	35 536 052					MIG	MDM
MD M- 280	Thapane regional water scheme, upgrading & extension	Thapane regional water scheme, upgrading & extension	01/07/2018	30/06/2019	108 735 284	108 735 284					MIG	MDM
MD M- 290	Refurbishment of Thabina water works	Refurbishment of Thabina water works	01/07/2019	30/06/2020	9 500 000		9 500 000				WSIG	MDM

MD M- 291	Refurbishment of Khopo booster pump station	Refurbishment of Khopo booster pump station	01/07/2019	30/06/2020	12 000 000	12 000 000			MIG	MDM
MD M- 292	Conduct feasibility study & implement Nkowankowa sewage system	Conduct feasibility study & implement Nkowankowa sewage system	01/07/2019	30/06/2020	47 000 000	47 000 000			MIG	MDM
MD M- 293	Upgrading of Nkambako water works	Upgrading of Nkambako water works	01/07/2020	30/06/2023	60 000 000			60 000 000	MIG	MDM
MD M- 294	Construction of 1 Operator house at Lenyenye sewage plant	Construction of 1 Operator house at Lenyenye sewage plant	01/07/2019	30/06/2020	400 000	400 000			WSIG	MDM
MD M- 295	Tours water reticulation	Tours water reticulation	01/07/2022	30/06/2023	7 200 000			7 200 000	MIG	MDM
MD M- 296	Lephepane water scheme	Lephepane water scheme	01/07/2022	30/06/2023	500 000			500 000	MIG	MDM
MD M- 297	Thabina bulk water pipeline	Thabina bulk water pipeline	01/07/2021	30/06/2022	35 000 000		35 000 000		MIG	MDM

MD	Nkowankowa	Nkowankowa water	01/07/2020	30/06/2023	17 000		5 000 000	12 000	MIG	MDM
M-	water works upgrade	works upgrade			000			000		
298										

### LEDET

Proje ct No	Project Name and Location	Project Description	Project Durati	on	Total Budget	Five (5) Ye	ear Budget				Source of Funding	Implemen ting
			Date Start	Date Finish		2018/19	2019/20	2020/21	2021/22	2022/2 3		Agency
LED ET- 299	Installation of acoustic pannel in royal khalanga lodge	Installation of acoustic pannel in royal khalanga lodge	01/04/2018	31/03/2019	159 600	159 600					LEDET	LEDET
LED ET- 300	Development of Shopping Center in Nkowankowa Section B	Development of Shopping Center in Nkowankowa Section B	01/04/2018	31/03/2019	7,000,0 00	7,000,00 0					LEDET	LEDET
LED ET- 301	Servicing and development of Dan extension in Tzaneen	Servicing and development of Dan extension in Tzaneen	01/04/2018	31/03/2019	90,000, 000	90,000,0 00					LEDET	LEDET

# DEPARTMENT OF SPORTS, ARTS & CLUTURE/RAND WATER FOUNDATION

Project No	Project Name and Location	Project Description	Project Duration		Total Budget	Five (5) Year Budget					Source of Funding	Impleme nting
			Date Start	Date Finish		2018/19	2019/20	2020/21	2021/22	2022/23		Agency
RWF30 2	Construction of Library and Ecducational Centre at Motupa, Moleketla village	New Library Construction at Motupa, Moleketla village	01/06/ 2017	30/06/2019	21 000 000	21 000 000					RWF	RWF
DSAC- 302	Construction of Runnymede Library at Runnymede TSC (Phase 1)	Construction of Runnymede Library at Runnymede TSC (Phase 1)	01/04/2018	30/03/2021	15 000 000	8 300 750	6 699 250				DSAC	DSAC

# SECTION E: INTEGRATION PHASE

# **PHASE 4: SECTOR PLANS**

### **OVERVIEW OF SECTOR PLANS**

NB: Please note that the plans below are a summary of Sector Plans of which details documents are in a separate annexure.

SECTOR PLAN	ADOPTION DATE	DATE LAST REVIEWED
	SPATIAL RATIOANLE	

1. Spatial Development Framework	2016/17	2016/17
BASIC SERVICE DELIVERY	AND INFRAST	RUCTURE DEVELOPMENT
	I	
2. Energy Master Plan		2016/17
3. Integrated Waste Management Plan	2003	2016
4. Integrated Transport Plan	2016/17	2016/17
5. Housing Chapter Plan	2015/16	2016 Jan
6. Environment Management Plan		
7. Disaster Risk Management Plan	2012	2015/16
8. HIV/AIDS Plan	2003/2004	2016/17
LOCAL ECO	NOMIC DEVEL	OPMENT
9. Local Economic Development Strategy		2016/17
GOOD GOVERNANCE	E AND PUBLIC H	PARTICIPATION
10. Public Participation strategy	2011	2011/12
11. Communication Strategy		2014/15
12. Anti-Corruption Strategy	2014/15	2016/17
13. Whistle Blowing Policy	2016/17	
FINANCIAL VIABILI	TY AND MANA	GEMENT
14. Revenue Enhancement Strategy		2016/17
15. Five Year Financial Plan		2016/17
16. Capital Investment Framework		2016/17
MUNICIPAL TRANSF	ORMATIOBN A	ND ORGANIZATIONAL
DEVELOPMENT		
17. Municipal Institutional Plan		2016/17
18. Work Place Skill Plan	2016/17	2016/17
19. Employment Equity Plan	2016/17	2016/17
20. Personnel Provisioning Policy	2016/17	2016/17
21. Integrated Performance monitoring and		2016/17
Evaluation Framework		

#### **KPA 1: SPATIAL RATIONALE**

#### 1. SPATIAL DEVELOPMENT FRAMEWORK

The Presidency has assented to new Planning Legislation referred to as <u>"SPATIAL PLANNING AND LAND</u> <u>USE MANAGEMENT ACT, No. 16 of 2013</u>", on 5<sup>th</sup> August 2013 (from herewith referred to as "SPLUMA").

The objective of the legislation is:

"To provide a framework for spatial planning and land use management in the Republic; to specify the relationship between the spatial planning and the land use management system and other kinds of planning; to provide for the inclusive, developmental, equitable and efficient spatial planning at the different spheres of government; to provide a framework for the monitoring, coordination and review of the spatial planning and land use management system; to provide a framework for policies, principles, norms and standards for spatial development planning and land use management; to address past spatial and regulatory imbalances; to promote greater consistency and uniformity in the application procedures and decision-making by authorities responsible for land use decisions and development applications; to provide for the establishment, functions and operations of Municipal Planning Tribunals; to provide for the facilitation and enforcement of land use and development measures; and to provide for matters connected therewith".

Clearly from the objectives elaborated in the preceding paragraph, it is evident that the legislation seeks to address the historical imbalances in areas *of racial inequality, segregation and unsustainable settlement patterns*.

Although the Regulations of the very Act are not yet promulgated, it is imperative to start planning towards the objectives of the legislation as alluded into.

Therefore Greater Tzaneen Municipality in its endeavour to address the critical aspects of forward planning has in the current financial year of 2016/2017 embarked on a process to review its Spatial Development Framework of 2009, to comply with chapter 4 of **SPLUMA**. The review must be conducted in terms of **SPLUMA** Guidelines with amongst others, seek to address critical aspects of Land Development in Traditional Authorities' areas of jurisdiction, formulation of uniform Land use management systems, provisions of Bulk Infrastructure, Nodal Development and the establishment of Tribunals, etc.

The Guidelines also provide for establishment of a "Spatial Development Forum", which primary objective is to ensure comprehensive participation of all stakeholders in Land Development matters.

#### SPATIAL DEVELOPMENT FRAMEWORK

#### 1. GENERAL BACKGROUND

A Spatial development Framework is a key component to the successful completion and implementation of an Integrated Development Plan (IDP). The purpose of a Spatial Development Framework (SDF) is to provide guidance in respect of decision-making and action towards the establishment of an appropriate land use management system.

The formulation of the SDF gives effect to further compliance with the Municipal Systems Act 2002 and the Municipal Performance Management Regulations. The Land Use Bill also stipulates that each municipality shall formulate and implement a Spatial Development Framework. The abbreviated Framework presented below represents a very concise extract of the Greater Tzaneen Spatial Development Framework.

#### 2. SPATIAL OBJECTIVES AND STRATEGIES

#### **2.1 OBJECTIVES**

The Greater Municipality will pursue the following objectives to achieve the desired form of the municipality.

- Objective 1: The sustainable utilization of all land within the municipal area to its fullest potential and benefit.
- Objective 2: The restriction of wastage of land through urban sprawl, degradation of the natural environment and/ or sterilization of resources
- Objective 3: The concentration of development to derive social and economic benefits for the community.
- Objective 4: The Utilization of existing development and infrastructure capacity.
- Objective 5: The promotion of good internal and external accessibility through the optimal use of existing resources
- Objective 6: The support of economic growth through the judicious exploitation of natural and artificial resources
- Objective 7: The promotion of orderly development through timeous preparation and planning.
- Objective 8: The manipulation of development to achieve a hierarchal settlement development pattern.
- Objective 9: The promotion of land restitution and reform to achieve equitable access to land and security of tenure.

#### 2.2 STRATEGIES

The achievement of the Spatial Objectives of the GTM revolves around

- Support of natural/inherent potential
- Anticipation of growth and timeouts action, and
- Manipulation and intervention.
- •

#### The strategies to achieve the listed objectives are presented below:

- Strategy A: Determine utilization potential of all land limit development to best usage through policy and /or statutory plan
- Strategy B: Adopt applicable minimum standard as policy
- Strategy C: Enforce and/or support enforcement of legislation regulating environmental and resource conservation
- Strategy D: Manipulate placement of social and economic facilities and opportunities both directly and indirectly at places with inherent development potential.
- Strategy E: Determine surplus infrastructural capacity areas and plan to optimize utilization.
- Strategy F: Place development at and in proximity to existing arterial routes.

Strategy G:	Support economic growth opportunities by creating the spatial and infrastructural framework for economic and commercial.
Strategy H:	Anticipate growth and plan ahead, both spatially and physically.
Strategy I:	Concentrate municipal development in the identified development potential areas.
Strategy J:	Institute a formalization program to systematically formalize settlements to effect tenure.
Stratagy V.	Support Judicious land raform initiativas

Strategy K: Support Judicious land reform initiatives.

#### Alignment of National, Provincial, District & Local Spatial Development Frameworks

Local SDF	District	Provincial	National
Economic sector tourism and agriculture as a key sector by the local SDF	Tourism and agriculture are also supported by the district through programs such as Tea estate	Tourism and agriculture is identified as a key growth sector in provincial perspective policy document	National Economic policy place Limpopo as tourist and agriculture destination. Tourism and agriculture
Identified conservation area supported by the provincial perspective	The District SDF noted similar conservation areas to that of Tzaneen SDF	The provincial perspective is in support of both District and Local SDF	The national legislation on environmental matters serves as guide
Nodal Areas identified in the local SDF are to be intensified through high identified and infrastructure provisioning	District SDF enforce same nodal policies and plans through provision of bulk infrastructure and public transport provisioning	Capital investment in housing provision and infrastructure subsidy programs within the Nodal area as identified by the local and District SDF's	Capital investment in infrastructure development, construction of dams and upgrading of energy provision infrastructure
Rural development	District Capital Investment aligned to		Presidential project in rural upliftment and poverty reduction
Land claim and restoration		Provincial Enforcement through the process of land claims and farm rehabilitations schemes	Land restitution legislation
Land allocation to public facilities such as schools, clinics etc	District support by bulk infrastructure provision	Budget allocation for public amenities coordinated through IDP consultations	Budget allocations informed by provincial submission
Public transport facilities through IDP process	The District provide Public transport guided by the Local SDF and IDP including air transport	Upgrading program of most Provincial Roads	Key Transport legislation and government program on transport logistic and planning for Limpopo

# KPA 2: BASIC SERVICES DELIVERY AND INFRASTRUCTURE PLANNING

# 2. ENERGY MASTER PLAN

# 2.1 EXECUTIVE SUMMARY

The tangible and phenomenal developer interest for growth and expansion in Tzaneen coupled with the unfortunate occurrence of our predecessors to insufficiently financially invest in the maintenance and distribution

system has placed Tzaneen in a crisis situation. Fortunately we are now busy with phase 3 of our capacity project in Tzaneen which comprises a 66Kv double circuit overhead line. 66/11KV substation (Western Sub), 11KV substation (Church) and a cable ring around town. In the rural areas we have upgraded the Letsitele substation by installing 2x66/33KV 10MVA transformers. These projects have ensured sufficient capacity to cater for predicted growth over the short term.

This report details the more pertinent and urgent issues to be addressed in order for Tzaneen to not only maintain its current good status as preferred development area, but to also ensure that the Greater Tzaneen Municipality is able to cope with a high project growth. It should be noted that details and costs mentioned in the report may vary slightly once planning and implementation phases are initiated.

As food of thought and for the sake of adding some perspective, it needs to be noted that the Tzaneen electrical distribution system is not only one of the most expensive (2500 square kilometers) in the country, but our electrical loading compares to that of Polokwane. The maximum demand metered for Tzaneen during the year of 2015 was 120 MVA, whilst Polokwane is slightly more than that. Comparing the electrical budget of the two electrical departments will indicate the severe and unrealistic financial challenges faced by the Greater Tzaneen Municipality and will clarify how the Electrical Department found itself in this crisis

Serious financial intervention into the electrical infrastructure is required to ensure that the Tzaneen area retains its position as preferred and prime development area

The funding allocated will not only resolve the crisis facing Tzaneen community and Electrical Department, it will also place us in an ideal position to meet the future demands of the Developers whom are flocking to Tzaneen because of the beauty of the area, the friendliest of our people, the strength of our Municipality and the drive and drive of its officials to excel.

The current replacement value (Determined by a recent ring fencing exercise by outside Consultant) of the Electrical Department and related equipment is around R1, 4 billion, and even at the minimum NERSA or EDI reinvestment benchmarks it is obvious that the upliftment of the Electrical Infrastructure is well beyond the financial capability of the Council with external intervention being the only way forward

It needs to be noted that as far as personnel capacity, drive, commitment and passion is concerned, the GTM has overflowing dedication despite the Electrical Department being seriously understaffed (Also contained in the Consultants report)

Funding to unlock the full potential of the area and its people is essential to the success story is Tzaneen

#### 3. INTEGRATED WASTE MANAGEMENT PLAN

### A. STRATEGIC OBJECTIVES

#### 1) WASTE MINIMIZATION

- a) Recycling programme
- b) Composing programme
- c) Re-use programme
- d) Rural Waste management programme

#### 2) COLLECTION AND TRANSPORTATION

- a) Kerbside collection programme
- b) Bulk waste collections programme
- c) Health Care Waste removals programme
- d) Hazardous Waste removal-facilitation programme
- e) Litter picking programme
- f) Transport procurement programme by E.S.D.

#### 3) DISPOSAL AND TREATMENT

- a) Licensed Landfill-site operations programme
- b) Treatment facilitation programme
- c) Drop-of-Centre (D.o.C.) management programme

#### 4) POLLUTION CONTROL

- a) Public Toilet cleansing programme
- b) Law Enforcement programme
- c) Awareness & Education programme

### 5) MANAGEMENT, ADMINISTRATION & LOGISTICS

- a) I.C.T. needsprogramme
- b) G.I.S. needsprogramme
- c) W.I.S. needsprogramme
- d) I.W.M.P. review & merger with I.D.P.programme
- e) Budget planningprogramme
- f) Infrastructure analyses egg. Vehicles, offices, stationery etc.programme
- g) H.R. needsprogramme
- h) Public communication via waste calendarsprogramme

### B. SCOPE OF THE PLAN

- 1) AIM
  - a) The aim is to develop, implement and maintain an Integrated Waste Management System
  - b) The Integrated Waste Management System must contribute to sustainable development and measurable quality of life for all communities
  - c) To direct all resources for effective and efficient linkages between the following viz:
    - i) Waste Minimization
      - (1) Source reduction
      - (2) Source separation
      - (3) Source recycling
      - (4) Composting practices
    - ii) Collection & transportation
      - (1) Recycling at source
      - (2) Storage at source
      - (3) Collection of waste

- (4) Appropriate transportation to treatment/disposal facilities
- iii) Treatment & disposal
  - (1) Treatment practices (Incineration)
  - (2) Disposal practices (Land filling)
- iv) Pollution control
  - (1) Enforcement mechanisms
  - (2) Awareness strategies
  - (3) Public toilet management

### 2) GOALS

i)

- a) The International context:-
  - The Greater Tzaneen Municipality I.W.M.P. forms part of:-
  - (1) The strategic goals of the Rio declaration
  - (2) The Agenda 21 principles
  - (3) 19 other International agreements
- b) The National context:
  - i) The Bill of Rights (Section 24) of the National Constitution provides as follows:-"Everyone has the right to an environment that is not harmful to their health or well-being"
  - The Environmental Management: Waste Act (No 59 of 2008):- "to protect the environment for the benefits of future and present generations through legislative and other measures to prevent pollution and ecological degradation promote conservation to secure sustainable development"
  - iii) The Tzaneen Integrated Waste Management System must give effect to these requirements of the legal frame work
- 3) KEY ISSUES:
  - a) The Integrated Waste Management System recognizes the following key issues viz:
    - i) Reduce (e.g. reject over packaged and/or disposable products, use both sides of a piece of paper)
    - ii) Re-use (e.g. choose products in returnable containers and/or use containers yourself)
    - iii) Recycle (e.g. choose recycled and/or recyclable packaging and make sure that as much of your waste as possible (paper, plastics, glass, metal and organic material) enters the recycling loop
    - iv) Recover (e.g. the energy value of a resource can be recovered from waste during incineration)
    - v) Landfill (only after the preceding strategies have been followed should the remaining, much reduced, waste be buried in the ground)
    - vi) Personnel:- of utmost importance is the recognition of human-capital in the approach towards integrated waste management

### 4) BASIC PRINCIPLES:-

- a) The Integrated Waste Management System is built around the following principles of viz:
  - i) Polluter pays:-Those responsible for environmental damage must pay the repair costs both to the environment and human health, and the cost of preventive measures to reduce or prevent further pollution and environmental damage
  - ii) Duty of care:-Anyone who generates, transports or disposes of waste is responsible for that waste and should take care that it is dealt with legally and safely
  - iii) Precautionary principle:-If unsure of the nature of the waste, assume the worst case (e.g. whether or not waste is hazardous, assume that it is hazardous)
  - iv) Hierarchical approach: All possible waste utilization and/or reduction options (reduce, re-use, recycle etc.) should be pursued before waste is disposed of in a landfill site
  - v) Best Practical Environmental Option (BPEO):-Waste disposal options that are best for the environment (in both the short and the long term) should be chosen. "Practical" implies that the cost of the chosen method must be acceptable
  - vi) Public Participation:-Public participation is essential and should be facilitated throughout the process
  - vii) Education:-Finally, any integrated waste management process should have a strong educational component

- viii) Integrated Waste Management Hierarchy
  - (1) Waste Minimization programmes
  - (2) Collection & Transportation programmes
  - (3) Treatment & Disposal programmes
  - (4) Pollution Control programmes
  - (5) Waste Management,-Administration & Logistics

### 5) INTEGRATED PLANNING

- a) Waste management at the Greater Tzaneen Municipality is a integrated operation and all the Departments and Divisions must be responsible for the development of action plans (outcome based) to compliment the strategic key focus areas per Department / Division
- b) Internal Role-players
  - i) To ensure a integrated approach in achieving a clean & healthy environment the INTERNAL roleplayers as depicted must form part of the holistic waste-management approach
  - ii) Key Focus Areas are of utmost importance to achieve the aims of legal environmental considerations
- c) Roles & Responsibilities of Internal role-players to manage as follows viz:-

#### i) Waste Management

- (1) Waste Minimization
- (2) Collection & Transportation
- (3) Treatment & Disposal
- (4) Pollution control
- (5) Waste Management,-Administration & Logistics
- ii) Environmental & Parks Management
  - (1) Air-Water & Surface
  - (2) Food Safety
  - (3) Industrial Hygiene
  - (4) Education
  - (5) I.E.M.P.
  - (6) Clean/green & alien plants
- iii) Disaster Management
  - (1) Incidents
  - (2) Environmental degradation
  - (3) I.D.M.P.
  - (4) Co-ordination
- iv) Water & Sewage Management
  - (1) Public Market, Taxi-+ bus ranks, stations
  - (2) Catchments areas (pollution prevention)
  - (3) Clean & green initiatives
  - (4) Quality of effluent
  - (5) I.W. & S.M.P.
- v) Law Enforcement
  - (1) Public Market, Taxi- & Bus ranks, Stations
  - (2) Enforcement support to all role players
  - (3) Policing of markets etc. related pollution + keep clean initiatives

#### vi) Land Management/Town Planning/Tourism

- (1) Public Market
- (2) Taxi-& bus ranks
- (3) Stations
- (4) Open green spaces
- (5) Tourist attractions
- (6) Hawkers
- (7) Settlements

- (8) Squatters
- (9) S.D.F./Plan

### vii) Management Support

- (1) Communication, marketing & education.
- (2) Public Participation & Project Support
- (3) H.R. Services
- (4) Budget Support
- (5) P.M.U. // M.I.G.

### viii) Building Control

- (1) Building plans
- (2) Illegal "shacks"/Hawkers
- (3) Squatters
- (4) Unsightly buildings

### 6) GEOGRAPHIC AREAS TO BE ADDRESSED

- a) Locality:
  - i) The Greater Tzaneen Municipality is situated in the eastern quadrant of the Limpopo Province within the Mopani District Municipality's area of jurisdiction
  - ii) The Greater Tzaneen Municipality is bordered by Polokwane to the west, Greater Letaba to the north, Ba-Phalaborwa and Maruleng to the east, and Lepelle-Nkumpe to the south
- b) Description of the Municipal area:
  - i) The Greater Tzaneen Municipality comprises a land area of approximately 3240 sq. km
  - ii) Extending from Haenertsburg in the west, to Rubbervale in the east (85km), and just south of Duiwelskloof in the north, to Trichardtsdal in the south (47km)
  - iii) The municipal boundaries forms an irregular, inverted T-shape, which results in certain developmental implications for the municipality, and more specifically the difficulties in respect of service provision
  - iv) The Greater Tzaneen Municipality area encompasses the proclaimed towns of Tzaneen, Nkowankowa, Lenyenye, Letsitele and Haenertsburg
  - v) In addition, there are 129 rural villages, concentrated mainly in the south-east, and north-west, of the study area
  - vi) The municipal area is further characterized by extensive and intensive farming activities (commercial timber, cash crops, tropical and citrus fruit production)
  - vii) Mountainous, inaccessible terrain exist in the west and south, and even topography (gentle slopes) to the north and east, which are areas with exceptional natural beauty, with considerable untapped tourism potential
  - viii) The Phalaborwa S.D.I. transverses the Greater Tzaneen Municipal area, while one of the major links between Gauteng and the Kruger National Park also passes through the area
- c) Activities to be addressed as per strategies

### 7) STRATEGY MAP

- a) Vision
  - i) To create an environment which is safe and healthy to live and work in for all people in the area of jurisdiction
- b) Mission
  - i) To provide a comprehensive and integrated waste management service which is equitable, effective and sustainable through:-
    - (1) Waste Minimization
    - (2) Collection & Transport
    - (3) Treatment & Disposal
    - (4) Pollution Control
    - (5) Management, Information & Logistical Systems

# c) Values

- i) Honesty
- ii) Timiously / punctual
- iii) Transparency
- iv) Loyalty
- v) Fairness
- vi) Tidiness
- vii) Neatness

# 8) STRATEGY MAP (STRATEGIES, PROGRAMMES & PROJECTS)

Wa	aste Minimization				
А	National K.F.A	Basic Service Deli	very and Infrastruct	ure Development	
	K.P.I. Owner	Director Communi	ty Services		
	K.P.I.	% of Households	with access to a was	te management service	
		% of Business-prei	nises with access to	a waste management ser	vice
В	Divisional	Collection & Trans	sportation		
	K.F.A.				
	K.P.I. Owner	Divisional Manage	r		
	K.P.I.	1 x Recycling	1 x low-	1 x Firewood re-use	97 x R.W.M.
		Tender	technology	project	projects @
			composting-plant		designated schools
	Programmes	Recycling @	Composting @	Re-use of wood-logs	Rural Waste
		source	Landfill	from Landfill to	Management @
				R.W.M. projects	Regions North &
					South
С	Regional	Regional Collectio	n & Transportation		
	K.F.A.				
	K.P.I. Owner	<b>ч</b> ч	4 4	W.M.O. Region-	W.M.O. Rural
		Vort	Vort	North	Waste Management
		n-N n-S-n	N-n S-n		
		gic	egic ggic		
		Re Re	Re Re		
		0.1	0.1 1.0		
		W.M.O. Region-North W.M.O. Region-South	W.M.O. Region-North W.M.O. Region-South		
		A 12			l

	K.P.I.	ag @	ag @	Home-	Home-	1 x fire-wood drop- of	96 x active Eco- clubs @ designated
		d-wo.	yellow-bag œ	SS			rural schools
		1 x yellow-bag source	1 x yell source	1 x compost awareness	1 x compost awareness		
	Projects		- I S			Bulamahlo Cluster	Bulamahlo Cluster
						✓ 24 x Firewood Drop-off`s @	✓ 24 x Enviro- clubs @
			Ū.	dar	dar	D.o.C.s	Schools-
		D.	Nkwnk.C.B.D	Waste-calendar distributions	Waste-calendar distributions	✓ 24 x Bulk	D.o.C.s
		C.B	nk.(	e-ca buti	e-ca buti	removals @	✓ $4 \text{ x C.D.W.s for}$
		Tzn. C.B.D	Jkw	Vast istri	Vast istri	Schools-	Awareness-
		L	Z	л р	р р	D.o.C.s	Education
						Relela Cluster ✓ 24 x Firewood	Relela Cluster ✓ 24 x Enviro-
			tic			Drop-off`s @	clubs @
		tic	mes			D.o.C.s	Schools-
		mes	Doi			✓ 24 x Bulk	D.o.C.s
		Doi	kw.			removals @	✓ $4 \text{ x C.D.W.s for}$
		Tzn. Domestic	Nkwkw. Domestic			Schools-	Awareness-
		Ľ	~			D.o.C.s	Education
						Runnymede Cluster ✓ 24 x Firewood	Runnymede Cluster ✓ 24 x Enviro-
		50				Drop-off's @	clubs @
		Landfill recycling				D.o.C.s	Schools-
		recy				✓ 24 x Bulk	D.o.C.s
		IIII				removals @	✓ $4 \text{ x C.D.W.s for}$
		anc				Schools-	Awareness-
		I				D.o.C.s Lesedi Cluster	Education Lesedi Cluster
						$\checkmark$ 24 x Firewood	✓ 24 x Enviro-
						Drop-off's @	clubs @
						D.o.C.s	Schools D.o.C.s
						✓ 24 x Bulk	✓ $4 \text{ x C.D.W.s for}$
						removals @	Awareness-
						Schools- D.o.C.s	Education
Co	llection & Trans	portation				D.0.C.8	
A	National		ce Deliver	y and Infra	structure D	Development	
	K.F.A						
	K.P.I. Owner	Director Co	ommunity S	Services			
	K.P.I.					anagement service	
					ess to a wa	aste management servic	e
В	Divisional K.F.A.	Collection a	& Transpoi	tation			
	K.F.A. K.P.I. Owner	Divisional I	Manager				
	K.P.I. Owner K.P.I.		-	ctions & tra	ansportatio	on at urban-suburbs	
					r tutil		

	Programmes	Kerbsi collect		Bulk remov	als	H.C.R remov		Hazard remova facilita	al	Litter- picking	5	Transport	
С	Sub- Divisional K.F.A.	Regio	nal Coll	lection of	& Tran	sportati	ion						
	K.P.I. Owner	W.M.O.	W.M.O.	W.M.O.	W.M.O.	W.M.O.	W.M.O.	W.M.O.	W.M.O.	W.M.O.	W.M.O.	W.M.O.	W.M.O.
		Regional Region-North	Regional Region-South	Regional Region-North	Regional Region-South	Regional Region-North	Regional Region-South		Regional Region-South	Regional Region-North	Regional Region-South	Regional Region-North	Regional Region-South
	K.P.I.	Kerbsi collect @ 100 schedu urban- premis	tion )% of 1led	Bulk remov @ 100 schedu premis	)% of 1led	H.C.R remov @ 100 schedu premis	als )% of uled	Facilita of remova 100% designa premis	oil al @ of ated	Litter- picking 100% designa routes	of	1 x Tra procure request	ement
								100% collect fluores tubes dispose	ed cent- safely				
	Projects	L.S.P. @ Landfill- te operations	M.S.P. @ Nkwkw& Lenyenye removals	M.S.P. (NEW) Bulk removals	NEW Tender @ Bulk removals	S.P. @ H.C.R.W.	S.P. @ H.C.R.W.	.S.P. @ Inorganic il	l.S.P. @ Inorganic il	Bins replacements	Bins replacements	E.S.D. Fleet replacement	E.S.D. Fleet replacement
		Tzaneen M	Letsitele M	N	N at	M	M	@ Tube M.S	@ Tube M.S Oil				E
		G.T.M. removals	G.T.M. removals					M.S.P. @ removals	M.S.P. @ removals	M.S.P. Litterpicking	M.S.P. Litterpicking		
	eatment & Dispo	M.S.P. @ Recycling @ source	M.S.P. @ Recycling @ source					Tube-guzzlers @ sub-offices	Tube-guzzlers @ sub-offices	G.T.M. Litterpicking	G.T.M. Litterpicking		

			1.7.0	<b>.</b>			
A	Strategic objective	Basic Service Delivery and Infrastructure Development					
	K.P.I. Owner	Director Community Services					
	K.P.I.	% of Households with access to a licensed waste disposal/treatment facility					
		% of Business-premises with access to a licensed waste disposal/treatment facility					
В	Divisional	Treatment & disposal					
	Programme						
	K.P.I. Owner	Divisional Manager					
	K.P.I.	100% of all collected waste being disposed/treated at a licensed site/plant.					
	Programmes	Landfill management	Treatment n	nanagement	Urban D.o.C. Ma	anagement	
C.	Sub- Regional disposal and treatment practice						
	Divisional						
	Projects						
	K.P.I.	Regional W.M.O.	Regional	Regional	Regional	Regional	
	Owners	Region-North	W.M.O.	W.M.O.	W.M.O.	W.M.O.	
			Region-	Region-	Region-North	Region-South	
			North	South			
	K.P.I.	1x Operational	Licensed	/permitted	1 x operational U	rban-D.o.C.at 4 x	
		licensed Landfill 1	treatment-pl	-	urban suburbs		
	Projects	M.S.P. @ Landfill-site	Tender	Tender	Tender renewal	Tender renewal	
	5	operations	renewal	renewal	Ingwe	Ingwe	
		-	Ingwe	Ingwe		-	
		GRAP 19 Audit					
		H <sup>2</sup> O-samples					
		Construction/design					
		plan					
		Roads maintenance			Roads	Roads	
					maintenance	maintenance	
		Borehole maintenance					
		4 x internal quarterly			4 x internal	4 x internal	
		audits			quarterly audits	quarterly audits	
		Operations & general			Operations &	Operations &	
		maintenance			general	general	
					maintenance	maintenance	
Pol	lution Control		1	1			
A         National         Basic Service Delivery and Infrastructure Development			ent				
	K.F.A						
K.P.I. Owner Director Community Serv			ctor Community Services				
	K.P.I.	% of Households with access to a waste management service					
		% of Business-premises with access to a waste management service					
Div	visional K.F.A.	Pollution control			-		
В	K.P.I. Owner	Divisional Manager					
	K.P.I.	100% attendance to all visible & reported solid waste contraventions.					
	Programmes	Public-toilet cleansing Law-Enforcement Awareness programm				ogramme	
	0	management			F-Stame		
С	Sub-	Regional Pollution Contro	ol		1		
	Divisional						
	Projects						
	- J						

<u> </u>	K.P.I.	Dagional	Designal	Decional	Dagional	Decional	Dagional	
		Regional W.M.O.	Regional W.M.O.	Regional W.M.O.	Regional W.M.O.	Regional W.M.O.	Regional W.M.O.	
	Owners							
		Region-	Region-	Region-	Region-	Region-North	Region-South	
-	<b>WDI</b>	North	South	North	South			
	K.P.I.	Daily	Daily	35 x monthly	35 x monthly		2 x awareness	
		cleansing	cleansing	I.T.P. `s to	I.T.P. `s to	1	presentations	
		@ 6 x	@ 3 x	offenders	offenders s.	per annum	per annum	
		Toilet-	Toilet-					
		blocks	blocks					
	Projects	Industrial-	Nkwkw	5 x I.T.P. `s	5 x I.T.P. `s	1	Wise-up-on-	
		block	block	per month	per month		Waste to	
				per Team-	per Team-		Urban-	
				leader	leader	schools	schools	
		Taxi-rank	Lenyenye	100%	100%			
		block	block	prosecutions	prosecutions			
				of 2 <sup>nd</sup>	of 2 <sup>nd</sup>			
				offenders	offenders			
		Bus stop	Letsitele					
		block	block					
		Boxer						
		block						
		Crossing						
		block						
		O.K.						
		block						
		Annual	Annual					
		needs	needs					
		analyses	analyses					
Management, Administration & L			& Logistics			1		
А								
	objective							
	K.P.I. Owner	Directo	r Community	y Services				
	K.P.I.	% of H	% of Households with access to a licensed waste disposal/treatment facility					
	% of Households with access to a licensed waste disposal/treatment facility % of Business-premises with access to a licensed waste disposal/treatment facility				tment facility			
В	Divisional	Manag	ement, Admi	nistration & Log	gistics	_	-	
	Programme			-				
	K.P.I. Owner	Divisio	Divisional Manager					
			1 x operational management system					
			Annual planning, assessment & implementation of:-					
	C							
W.I.S. needs								
	<ul><li>W.I.S. needs</li><li>I.W.M.P. review &amp; merger with I.D.P.</li></ul>							
				-				
		Budget planning						
	• Infrastructure analyses egg. Vehicles, offices, stationery etc.							
		<ul><li>H.R. needs</li><li>Public communication via waste calendars</li></ul>						
	0 L D' ' '							
C.	Sub-Divisional Regional disposal and treatment practice							
	Projects		10010 -			100000	a d	
	K.P.I. Owners	Region	al W.M.O. R	egion-North	Regi	onal W.M.O. Reg	ion-South	

	K.P.I.	1 x sub-regional I.W.M. planning per	1 x sub-regional I.W.M. planning per	
		annum	annum	
Projects Waste minimization projects planning V		Waste minimization projects planning	Waste minimization projects planning	
		Collections & transport projects planning	Collections & transport projects	
			planning	
		Treatment & Disposal projects planning	Treatment & Disposal projects	
			planning	
			Pollution control projects planning	
			Management projects planning	

NB: All the plans and strategies were summarized above and the attached as annexure.

# 6. ENVIRONMENTAL MANAGEMENT PLAN

### 1. INTRODUCTION

Recent South African environmental legislative developments and environmental management practices have necessitated the updating and alignment of the existing Integrated Environmental Management Plan with current National Environmental Assessment and management requirements as well as international trends.

### 2. POLICY AND LEGISLATIVE MANDATE

The mandate to provide services to communities in an equitable and sustainable manner has been conferred to the Municipality by the Constitution. In providing these services, Greater Tzaneen Municipality is a regulator but is also regulated to ensure that legislative requirements are complied with. The Integrated Environmental Management Plan derives its mandate from the following pieces of legislation government policies:

- National Environmental Management Act (Act No 107 of 1998)
- National Environmental Management: Air Quality Management Act (Act no 107 of 1998)
- National Environment Management: Bio diversity Management Act (Act no 107 0f 1998)
- Environmental Conservation Act (Act 73 0f 1989)
- National Water Act (Act 73 0f 1989)
- Forest Act (Act 122 0f 1984)
- Atmospheric Pollution Prevention Act (Act no 45 of 19650
- Health Act(Act 107 of 1977)
- Development Facilitation Act (Act 67 of 1995)
- Housing Act (Act 107 of 1987)
- Electricity Act (Act 41 of 1987)
- National Building Regulations and Building Standard Act (Act 103 0f 1977)
- Minerals Act (Act 50 of 1991)
- National Road Act (Act 54 of 1971)
- Environmental Management Policy- DEAT
- Integrated Pollution and Waste Management Policy- DEAT

Policy commitment	Objectives	Targets	Responsible Department
<ol> <li>Ensuring that the Municipality's own activities and services comply with environmental legislation and other environmental requirements</li> <li>To become an environmentally sustainable community by creating a safe and healthy environment</li> </ol>	<ul> <li>To establish an Integrated Environmental Management system</li> <li>To evaluate and monitor the achievement, promotion and protection of a sustainable environment.</li> <li>To contribute to healthy environment by ensuring those envisaged projects Have no negative impact on the natural environment.</li> <li>To co-ordinate harmonize the environmental policies, plans, programmes and decisions of all the Departments in order to promote consistency in the exercise of functions that may affect the environment</li> </ul>	<ul> <li>Identifying environment aspects of new project and advice relevant department.</li> <li>Training on environmental management system for senior management and strategic middle management</li> <li>Conduct environmental Legal Compliance Audit by 30/06 of each year</li> <li>Monitor and evaluate once a year compliance to relevant environmental legislation and regulations</li> <li>Environment inputs in all contracts and projects by 30/06 of each year</li> <li>Monitor the implementation of the following plans:         <ul> <li>Integrated Waste Management Plan</li> <li>Water sector plan</li> <li>Infrastructural provision plan</li> <li>Transport plan</li> <li>Disaster management plan</li> </ul> </li> </ul>	CSD
3. Education and training on environment issues	<ul> <li>To develop a public participation strategy on Sustainable water usage</li> <li>Handling of hazardous domestic waste Energy</li> </ul>	<ul> <li>Arrange and host the cleanest school competition by 30/06 of each year</li> <li>Celebrate environmental theme days.</li> </ul>	CSM

# 3. ENVIRONMENTAL MANAGEMENT PROGRAMME

	officianay Natura		
4. Waste	<ul> <li>efficiency Nature conservation</li> <li>To educate and train employees whose work activities can have significant impact on the environment</li> <li>To minimize arrivirgement</li> </ul>	<ul> <li>Conduct an environmental</li> </ul>	CSD
management	<ul> <li>environment</li> <li>impact of public off</li> <li>loading facilities</li> <li>and rural waste</li> <li>minimization</li> <li>centers</li> <li>To ensure that the</li> <li>landfill site is</li> <li>operated and</li> <li>managed in</li> <li>compliance with</li> <li>the terms and</li> <li>conditions of the</li> <li>permit and relevant</li> <li>legislation</li> <li>To ensure that each</li> <li>waste type receives</li> <li>the correct method</li> <li>of disposal</li> </ul>	<ul> <li>compliance audit.</li> <li>Develop strategies for the collection and transfer facilities for hazardous domestic waste</li> </ul>	
5. Pollution prevention	<ul> <li>To minimize waste by promoting recycling and composting</li> <li>To ensure that EIA is conducted before the commencement of any listed activity</li> </ul>	<ul> <li>Promote recycling projects</li> <li>Composting of garden refuse/organics EIA conducted for all scheduled processes</li> </ul>	CSD
6. State of the Environment reporting system	<ul> <li>To establish and provide access to environmental information</li> </ul>	<ul> <li>Review the State of the Environment Report by June 2018</li> <li>Participate in the review of the Spatial Development framework</li> <li>Lobby for funding for the development of the Environmental Management Framework</li> </ul>	CSD

 Table 76: environmental Management Programme

# 7. DISASTER RISK MANAGEMENT PLAN

DISASTER MANAGEMENT ACT: NO 16 of 2015, (as amended) section 50, chapter 5

Each municipality must within the applicable municipal disaster management framework-prepare a disaster management plan for its area according to the circumstances prevailing in the area, section 53 (2)

A Disaster Management Plan for municipal area must-

- (a) Form an integral part of the municipality's Integrated Development Plan
- (b) Anticipate the types of disaster that are likely to occur in the municipal area and their possible effects
- (c) Place emphasis on measures that reduce the vulnerability of disaster- prone areas, communities and households.
- (d) Seek to develop a system of incentive that will promote disaster management in the municipality
- (e) Identify the areas, communities or households at risk.
- (f) Take into account indigenous knowledge relating to disaster management,
- (g) Promote disaster management research
- (h) Identify and address weaknesses in capacity to deal with possible disaster
- (i) Provide for appropriate prevention and mitigation strategies
- (j) Facilities maximum emergency preparedness and
- (k) Contain contingency plans and emergency procedures in the event of a disaster, providing for responsibilities
  - (i) The allocation of responsibilities to the various role players and co-ordination in the carrying out of responsibilities.
  - (ii) Prompt disaster response and relief
  - (iii) The procurement of essential goods and services
  - (iv) The establishment of strategic communication links
  - (v) The dissemination of information and,
  - (vi) Other matter that may be prescribed.

### STRATEGIES

#### FLOOD VULNERABILITY IS RELATED TO:

- Location of settlement in flood plains, flood lines
- Poor awareness of flooding hazard
- Reduction of absorptive capacity of land (Concrete Erosion)
- High risk infrastructural elements
- Unprotected crops, food stock and livestock,
- Lack of early warning system

#### MAIN MITIGATION STRATEGIES

- ZONING AND LAND-USE CONTROL
- FLOOD CONTROL: Dam, retention Basin, Diversion channels
- Flood protection
- Flood proofing : Construct building to reduce the potential for flood damage
- Flood forecasting :Warning systems
- Flood preparedness : protection of forest, wetlands, dam management
- Response plans
- Post flood rehabilitation

### WIND AND SEVERE STORMS

In determining the hazard, windstorm, within the Greater Tzaneen Municipal area the geographical lay-out of the area NP 333 must be taken into consideration,. Most of the towns, villages and rural areas are within a natural

basin caused by the mountain range. The areas outside this enclosed area are Haenertzburg and Veekraal area. With statistics and indigenous knowledge received from communities a wind prone area was identified.

### MITIGATION STRATGIES

- Planting of trees to form wind breakers.
- Proper building construction: training the community in building practices. Workshop with building inspectors, contractors on building methods.
- Within wind prone areas, training to the community in placing of shacks or house facing or not facing the wind. (Depending on the building ,methods used)

### FIRE

Fire must be classified into two categories: structural fires, forest and veld fires

### STRUCTURAL FIRES

- Structural fires are all building fires e.eg factories, home, businesses and school etc.
- Structural fires which took place between July 2016 to June 2017 were 168

Disaster Management assisted the communities with relief during July 2016 to June 2017 with 193 Mattresses, 227 Blankets and 15 Tents

The above information indicates that an average of three houses/shacks burnt down per month.

### MAIN MITIGATION STRATEGIES

- 1. Fire safety within houses
  - Correct usage of electrical appliances
  - Overloading of electrical wire/supply
  - Illegal connections
  - Fire awareness / communities
- 2. Fire prevention inspections by the Fire Brigade on businesses and factories on a regular basis
  - Fire resistant building methods
  - Fire drill to large businesses
  - Fire awareness training/ information sharing at schools and in communities.

#### FOREST AND VELD FIRES

Plantation and forest fires have a major impact on the economy of South Africa. These fires lead to job losses, shortage of wood for mining, furniture manufacturing and building construction. The paper industry is also affected to such a point that paper must be imported. Rehabilitation of a plantation until in full production can take up to 10 years for Eucalypt and 22 years for pine. Veld forest are common and on annual occurrences. Mostly the land belongs to the municipality is the one which is affected because most of the area (farm) is unoccupied.

The region would suffer severe financial loss if fire should sweeps through the plantation area living the George's Valley and Magoebaskloof. Areas most frequently by the fire are-

- Georges Valley
- Adams farm
- Deerpark
- California
- And other municipal land within the jurisdiction

Forest and veld fires that took place 2016 to 2017

Source: Mopani Fire Department, Risk Assessment Mopani District Municipality and LFPA.

### MAIN MITIGATION STRATEGIES

Fire Awareness: Total Communities were 09

- Enforcement of the National Forest Veld Fire Act
- The upkeep and maintenance of fire breaks on Municipal land
- The adherence to the fire probation times.

Awareness campaigns (fire and floods and communicable diseases) conducted to communities during 2016/2017 were 9. Special events that took place during 2016/2017 were 25.

Other Disaster Related Incidents.

#### 8. HIV/AIDS PLAN

### BACKGROUND

Since the democratic elections in December 2000, the issue of HIV/AIDS which always was a national and provincial matter becomes the responsibility of local government as well.

As the pandemic increase in severity and magnitude the following has *inter alia* become necessary for Council to consider.

- a) The approval of an appropriate policy on HIV/AIDS in the workplace.
- b) The approval of 5 years strategic plan of action for the whole area of jurisdiction.
- c) The establishment of a sub-district AIDS-Council from all relevant stakeholder to amalgamate all current ad-hoc HIV/AIDS activities and provide guidance on the way forward
- d) The drafting of appropriate awareness programs via the AIDS-Council and the implementation thereof in schools, communities e.t.c

The proposed policy in (a) above was drafted and served before council during July 2002. Approval by Council for establishing an AIDS-Council as in (c) above was granted recently. This is a major and time consuming task that requires a lot of research, liaison and negotiations with potential role players. This item serves the purpose of submitting a 5 year strategic action plan as in (b) above. Please note that a District Aids-Council was elected and launched for the Mopani District during December 2001. This council should provide guidance towards all local Municipalities in the Mopani District.

The role of the DISTRICT AIDS-COUNCIL (D.A.C) will include inter alia

- 1. Drafting of policies within national and provincial guideline
- 2. Advising municipalities in its of jurisdiction
- 3. Mobilizing resources
- 4. Providing information
- 5. Development of action plans
- 6. Co-ordination of program and funds
- 7. Play mandatory role for municipalities

- 8. Liaise between local, provincial and national government
- 9. Monitor and evaluate activities and outcomes

If the District Aids-Council is fulfilling its role and responsibilities as mentioned above will be paved for a local sub-district AIDS-Council, to operate smoothly. Council is therefore urged to liaise and negotiate with the chairperson of the District AIDS-Council as his mandate in the interest of public and community health and well-being.

# **IMPLEMENTING STRATEGY**

STRATEGY	IMPLEMENTATION	BY WHOM
1. Promote safe & healthy sexual	1.1 promotes safe sexual behavior	Mayor & Councilors
behaviour	in all official speeches.	
	1.2 Educational material &	PSM
	condoms available in all	HR & Cor Man
	workstations an toilets in municipal	Dist Manager
	buildings, health facilities e.t.c.	
	1.3 Implementation of life skills	PSM Dept of Education
	programs in all schools in GTM	Dist Manager
	1.4 Implementation of HIV/AIDS	PSM,HR&COr Man Trade
	policies & programme in workplace	Union
	1.5 Peer educator trained per	PSM, Trade union
	department	HR & Cor Man
	1.6 Improve communication with	PSM communication section
	communities via local radio/press	
2 Internet the management of	2.1 Training of all health	DCM
2.Improve the management & control of STD's	2.1 Training of all health care	PSM HR & Cor man
control of STD s	workers in:	
	- Management of STD	Trade Union Dist Manager
	<ul><li>Youth friendly services</li><li>HIV/AIDS- counseling</li></ul>	Dist Manager
3.Reduce Mother to Child	a. Training to all	PSM,HR&Cor Man Dist Manager
Transmission (MTCT)	health care	i Sivi, inteccor ivian Dist ivianager
	workers in HIV-	
	counseling	
	b. All healthy	
	facilities fully	PSM
	accessible &	Dist Manager
	offering a	
	comprehensive	
	services to HIV-	
	positive mother	
4. Provide appropriate post	4.1 Appropriate policies on needle	PSM Dist Manager
exposure service	stick exposure fully implemented in	
	all health facilities with all staff	
	trained in procedures	
5. Improve access to Voluntary	5.1 Training for all health care	PSM Dist Manager
Testing &Counseling	workers on VCT according to	
	national minimum standards	DOM D' / M
6. Provide treatment. Care &	6.1 Ensure complete guideline for	PSM Dist Manager
support services in health care	treatment & care of HIV/Aids	
facilities	patients fully implemented in health	
	care facilities	

	6.2 Ensure uninterrupted supply of appropriate drugs for treatment of opportunistic infections	PSM Dist Manager
	6.3 Ensure appropriate in service training for health care workers in treatment, care and support of HIV/AIDS,STD and TB patients	PSM Dist Manager
	6.4 Ensure significant reduction in TB incidence in GTM	PSM Dist Manager
7. Provide adequate treatment care & support services in communities	7.1 Ensure the implimentation of approved home based care guidelines	PSM Dist Man NGO's Youth Group PSM
	7.2 Ensure establishment of inter- sectoral task teams at community level to implement home-based care programs in wards	Dist Manager Ward Councilors
	7.3 Ensure establishment of poverty alleviation project via public/private & community partnership	Public service manager S&D Manger Dist Manager Chair person Local Economic portfolio
8.Develop & expand the provision of care to orphans & children	8.1 the health situation and social needs of children affected by HIV/AIDS to be addressed in all official speeches and meetings with national & provincial government & private business sector	Mayor Speaker Councilors
9.Investigate treatment & care options	9.1 Regular review of all policies on anti-retroviral use mother to child transmission e.t.c to keep within national guidelines	PSM Dist Manager
	9.2 Regular in-services training of health care workers to stay abreast of latest developments	PSM Dist Manager
10.Coduct regular surveillance	10.1 Co-ordinate surveys on prevalence & spread of pandemic, effect of programs & interventions	PSM Dist Manager
	10.2 Update data-base regularly	Public Service Manager Dist Man
11.Create a supportive and caring environment	11.1HIV/AIDS to be a standing agenda point on all political & Council meeting agendas.	Mayor Speaker Councilors

	11.2 All political leader to wear HIV/AIDS ribbons during public appearances	Mayor Speaker Councilors PSM Mayor MM
12. Develop an appropriate legal & policy environment	12.1 Full implementation of the HIV/Aids code of good practice with all health related activities	PSM Dist Manager Mayor MM

# **KPA 3: LOCAL ECONOMIC DEVELOPMENT**

# 9. LOCAL ECONOMIC DEVELOPMENT STRATEGY

# **EXECUTIVE SUMMARY**

In keeping with the legislative requirement which governs the Local Economic Development, The local Municipality has to develop the local economic strategy in alignment with the other legal frameworks including the Constitution of SA. These documents promote the development of the local economy and the upliftment of local communities.

The National Development Plan and the New Growth Path endeavour to encourage active championing of own development by community people. The Limpopo Employment, Growth and Development Plan is aimed to ensure that the natural and human resources are employed for the benefit of all by promoting sustainable livelihoods, green economy, social conditions and reducing of poverty. While the Mopani District and Greater Tzaneen Municipality strategies have consideration on agriculture and tourism particularly within the value chain context. The local IDP further indicates that electricity has service delivery constraints for urban and rural networks and the estimated capital costs is at R500 million. Water as a natural and critical resource undergoes the same challenge with no enough capacity from the dam source. Water and sanitation backlogs are unforeseeable in the near future.

The Vision and Mission of the Greater Tzaneen Municipality remains:

**Vision:** 'To become the most prosperous economy in the country where communities are integrated and have access to sustainable basic services'.

Mission: 'To stimulate economic growth through sustainable, integrated service delivery and partnerships'

The LED strategy of the local Municipality however recommends that communities themselves are capable of contributing significantly to such creative alternative options. The strategy has proposed five anchor projects as a basis to proceed with relevant initiatives that were previously identified and incorporated new development imperatives.

- Improved Municipal Service Delivery
- Community Development
- Nodal Development
- Unlocking Resource Potential
- Informal Sector Development Support

These anchor projects have been identified to achieve a target of 12 500 jobs in the Municipality within a five year period which translates to an average of 2 500 per annum. They are also informed by the natural resource potential and the local economic conditions.

Here follows a brief summary of the Greater Tzaneen Local Municipality Strategy:

# **Improved Municipal Service Delivery**

The institutional effectiveness and efficiency of the Municipality can be improved by recruiting relevant personnel, capacity building, integrated development management and cooperation between all organizations in the development process.

Service delivery backlogs are beyond the capability of the Municipality to resolve on its own. These service delivery constraints can through voluntary participation of community groups for residential infrastructure,

community social services and the mobilization of external funding, be addressed and have a significant adverse impact on the job creation targets of the Municipality.

# **Community Development**

The following framework is proposed for the community development component of the LED strategy:

- Community Development Principles
- Community Development Activities
- Community Development Communication
- Institutional Structure for Community Development

### **Nodal Development**

There is a direct relationship between nodal development and economic development. The strategic development objective of the Municipality for the 2012/13 planning period is to compile a long term urban development vision for Tzaneen to become a city in 2030. The development of primary nodes has considerable potential to promote economic growth, job creation and sustainable standard of living. It will also require best practice nodal development planning, upgrading of communal land rights and integration of the institutional (Municipal) plans. This should have been the focus until 2016 and later cascade Nkowankowa Lenyenye nodes with Letsitele and Tzaneen for a strong nodal establishment by 2030.

Secondly the Municipality has to identify rural nodes in order to promote integrated and sustainable rural development. Thereafter follows the element of preparation and implementation of sustainable development intervention packages. The concept of nodal hierarchy suggests that the intervention packages for rural municipal growth points are likely to be larger and more comprehensive than for local service points.

## **Unlocking Resource Potential**

A substantial amount of work has been done in the past to unlock the considerable potential that Greater Tzaneen Municipality has in terms of agriculture and tourism development. The focus of the proposed strategy for agriculture is to streamline the land reform process and specifically to fast-track the protracted land restitution process for claims that have been outstanding for a long time. Other focus includes fruit and nut cluster, forestry and Magoebaskloof Tea Estate.

In tourism a specific focus is on the development of the dams i.e. Tzaneen dam, Magoebaskloof dam, Ebenezer dam and Tours dam. The LED strategy has also recommended that GTEDA be the tourism development implantation agent for the Municipality with the following key performance areas: Tourism product development, tourism skills development, tourism marketing and events management.

Other strategic projects that are recommended as part of local economic development proposals include the Tivani Iron Ore mine, Nkowankowa industrial park revitalization, Bindzulani shopping center Development, Housing and Tzaneen Air Field Management. There is also an urgent need to upgrade the Greater Tzaneen Communications, Marketing and Branding Strategy to bring it in line with the local economic development strategy, especially in terms of community development communications, industrial and commercial investment promotion and branding.

### **Informal Sector Support**

The informal sector support programme could begin in Tzaneen town, Nkowankowa, Lenyenye and Letsitele. The programme is aimed at growing the sector beyond the survivalist mode and become progressive successful entrepreneurs. The proposed informal sector support programme could be:

- Zoning
- Trading Facilities
- Business development
- Organizational development and
- Regulation

# PROPOSED IMPLEMENTATION FRAMEWORK

PROGRAMME ACTION		RESPONSIBILITY	
Improved Municipal Service Delivery	<ul> <li>Filling of critical vacancies that impact on LED</li> <li>Customer satisfaction survey</li> <li>Public sector coordination</li> <li>Eradication of service delivery backlogs</li> <li>Financial management and leadership</li> </ul>	Institutional	
Community Development	<ul> <li>Volunteer group formation</li> <li>Community development communication</li> <li>Institutional structure for community development</li> <li>Community Works Programme (CWP)</li> </ul>	LED Corporate Services	
Nodal Development	<ul> <li>Urban nodes formation (Development of Retail nodes, Nkowankowa Industrial Park))</li> <li>Rural nodes development</li> </ul>	PED	
Unlocking Resource potential	<ul> <li>Agriculture Development (Sapekoe Tea Estate, Systematic Agricultural Scheme Support, Revitaliztaion of the Tours Scheme, Establishment of the Agri- Business Regional Center, Export Center</li> <li>Tourism Development (Tzaneen Tourism Landmark project)</li> </ul>	PED	
Informal Sector Support	<ul> <li>Zoning</li> <li>Trading Facilities</li> <li>Business Development</li> <li>Organizational Development</li> <li>Regulations</li> </ul>	PED Community Services	

# CHALLENGES

TOURISM	AGRICULTURE	INFORMAL TRADING	BUSINESS DIVERSIFICATION AND RETAIL DEVELOPMENT	COMMUNITY WORKS PROGRAMME
Functionality of the Local Tourism association Central coordination of events and creativity Tourism landmark project Tourism information	Delayed Land Reform processes Marketing and value addition programmes Skills development and programmes to empower developing farmers Global warming	Trading facilities Management and regulations Zoning and site allocation	Land availability Regulation (Policies) Investment Attraction	Old age workers Insufficient support from Municipality and Sector Departments Recruitment process is slow Shortage of protective clothing

The following initiatives have been achieved:

- The establishment and support of GTEDA since 2008 to date to the total amount of R12, 5m whilst IDC has been funding them annually until 2014/15 financial year with a total amount of R19m.
- The construction of the hawker's esplanades as funded by LEDET an amount of R1, 1m.
- The construction 16 chalets of Khalanga lodge funded by National Department of Tourism to an amount of R40m.
- GTEDA commissioned the feasibility study of 6 strategic projects to the total amount of R 1 704 456, 80 which were : Sapekoe, Livestock improvement, Subtropical Fruit and Nut Cluster, GTM Tourism Development Framework, Letaba river Mile and New Shopping Centers Development.
- GTEDA also established the Leather making Co-op in 2010/11 and assisted them in acquiring a site at Nkowankowa industrial. To date the project was assisted with an amount of R 1 118 598,00. In 2016 the Department of Rural Development and Land Reform has committed an amount of R 1,5m for the project.
- GTEDA further assisted the Municipality to establish a Community Radio Station. During its establishment the project received funding from MDDA to an amount of R 2 667 282. Mopani District Municipality had also funded the station an amount of R 50 000. GTEDA had also funded the project annually the total amount of R 1 313 614, 50.
- The construction of Maake plaza in 2008 funded by McCormick to an amount of  $\pm$  R20m.
- Support the SMME development through SEDA for an amount of R200, 000 annually.
- An in-house SMME database exists however this need to be consolidated and create a system which will be continuously updated.
- The Department of Agriculture has allocated funding to an amount of R40M Estate or the revitalization of the Sapekoe Tea Estate by GTEDA. More than 500 jobs were created however due to lack of more funding the project went down and more than 400 jobs were lost.
- In 2013 the Municipality hosted the Agriculture, Forestry and Land Reform Summit which led to the hosting of the Agricultural Expo in 2014 and annually as adopted and approved by Council. An amount of R500 000, 00 will be budget annually to host the event.
- The Municipality continues to coordinate the Land Reform Forum quarterly meetings for land claim beneficiaries and agriculture role players to support and create a platform for reporting on challenges and successes.

- The Municipality established the Local Tourism Association (GTTA) in 2013 to facilitate and promote tourism development and events within the Municipal area. Land Reform projects are continuously supported financially through Recapitalization process even though the funding remains insufficient.
- The introduction of the Community Works Programme in (year) has given considerable attention on Community Development programme by improving the livelihoods of some of the households in wards 16, 18, 22, 29, 30, 32, 33, and 34. An amount of R21,2m has been injected to implement the objectives of this initiative through COGTA.

# PARTNERSHIPS

Local Economic Development has only been proven to be improved through establishment and maintenance of partnership. The following partnerships remain and continue to make a service delivery a success in some of the aspects of the local economy. Some have shown greater support during the past year and this still needs to be formalized and strengthened.

- SEDA
- Department of Agriculture and Land Reform
- LANDBANK
- SALGA
- LEDET
- Tzaneen Chamber of Commerce
- Agri Letaba
- LTA
- University of Venda
- University of Limpopo
- Tompi Seleka and Madzivandila Colleges of Agriculture
- Farmer Unions and organizations

# GENERAL INFRASTRACTURE PLANNING

# EPWP

The Expanded Public work Programme phase 2 was launched in April 2009 at the University of Western Cape. Public bodies from all sphere of government (in terms of their normal mandate and budgets) and Non State sectors (supported by government incentives) are expected to deliberately optimize the creation of work opportunities for unemployed and poor people in South Africa through the delivery of public and community services. Training and enterprise development will be implemented in sector specific programmes to enhance service delivery and beneficiary well-being.

Responsibility of the municipality with regard to the selection of projects, the municipality must implement the following types of civil infrastructure.

- Low volume road (carrying typically less than 500 vehicle per day)
- Sidewalks and non motorized transport infrastructure
- Storm water drainage and
- Trenching

This guideline apply where such projects contain a significant amount of the construction activities for which the use of labour is specified in the generic labour intensive specification; I.e excavation, loading, short- distance hauling, offloading, spreading grassing and stone pitching. The municipality must be satisfied that sufficient local labour (willing to work) is available for the project before proceeding with the project as a labour – intensive project.

# Indigent policy

Great Tzaneen municipality has developed an indigent policy that undergoes annual review. The reviewing process is done annually and there are no cost implications.

# Free Basic services

Provision is made in Council budget to implement free basic services.

# **KPA 4: GOOD GOVERNANCE AND PUBLIC PARTICIPATION**

# **10. PUBLIC PARTICIPATION STRATEGY**

# INTRODUCTION

- The Municipal Structures Act is the primary statute to give effect to the constitutional commitment to community participation in local government. Fundamentally it defines the Municipality as compromising its political structures, its administrative and the community of the municipality. The Act thus makes it clear that communities are an integral part of the municipal governance of local government affairs. A municipality must develop 'a culture of municipal governance that complements formal representatives government with a system of participatory governance" (abstract from local government bulletin)
- This document will serve as a framework of the Greater Tzaneen municipality in deepening democracy through Public Participation. This policy shall serve to give a local perspective of the National Policy
- Framework

# LEGAL FRAMEWORK

- Section 152(1)(e) of the Constitution stipulates the Municipality must encourage the involvement of the community in the matters of local government.
- White paper on local Government defines this new developmental local government as the local government committed to work with citizens to find suitable ways that address the needs of the community
- Section 19 (3) of the local Government: Municipal Structures Act 117 of 1998 directs that a municipal council must develop mechanism to consult the community and community organizations in performing its function and exercising its powers.
- Section 16 (1) of the Local Government: Municipal Systems Act 32 of 2000 encourages that a municipality must develop a culture of governance that complements formal representative government with a system of participatory governance to encourage and create conditions for the local community to participate in the affairs of the municipality

# MUNICIPAL STRATEGIC OBJECTIVES (MSO) FOR COMMUNITY PARTICIPATION

- To empower Ward Committees, IDP representative forum, project steering committee and other relevant structure/representatives of such structures through various capacity building programs and information dissemination to support the MSOs
- To organise, mobilize, and empower communities to enable them to influence their social-economic conditions.
- To organise, mobilize, and empower communities through capacity building programs and set-up information dissemination mechanisms, processes and procedures
- Following the legislative framework i.e. Greater Tzaneen Municipality Ward Committee Establishment Notice, to continuously establish and maintain functioning of ward committees
- To encourage community participation in all relevant processes of the municipality through ward communities, political structures, councillors, locally recognised community organizations and traditional authorities as directed by the Municipal Systems Act
- To establish additional mechanisms, processes and procedures to ensure community participation e.g. IDP Representative Forum, Project Steering Committees etc.

- To generate and continuously update community profile for the 34 wards in the four clusters of the municipality
- To actively involve the broad community and appropriate structures in the governance processes aimed at accelerated services delivery for improved socio-economic in all wards.
- To develop and maintain a detailed database of potential stakeholders and key resource individuals and organizations within the wards for resource mobilisation.
- To foster links between the communities and sector departments in support of the general government programs on services delivery and information dissemination

# **11. COMMUNICATION STRATEGY**

# 1 BACKROUND

The Greater Tzaneen Municipality is a Grade B Municipality situated in the Eastern quadrant of the Limpopo Province within the Mopani District Municipality area of jurisdiction, together with Greater Giyani, Ba-Phalaborwa, Greater Letaba and Maruleng. Polokwane is on the West, Greater Letaba to the North, Ba-Phalaborwa and Maruleng to the East, and Lepelle-Nkumpi to the South.

The municipality compromises a land area of approximately 3240 km2, and extends from Haenertsburg in the west, to Rubbervale in the east (85 km), and just upon south of Modjadjiskloof in the north, to Trichardtsdal in the south 94km. The municipal boundaries from an irregular, inverted T-shape, which results in certain development implications for the municipality, and more specifically the distance to markets, difficulties in respect of service provision, and constraints to implementing development vision/strategy.The Greater Tzaneen Municipality area encompasses the proclaimed towns of Tzaneen, Nkowankowa, Lenyenye, Letsitele, and Haenertsburg. In addition, there are 125 rural villages, concentrated mainly in the South-East, and North-West, of the study area. Almost 80% of households reside in these rural villages.

There are four dominant languages spoken within the municipality i.e. Xitsonga, Northern Sotho, English and Afrikaans.

There are various legislation that give supremacy to this communication strategy:

- Constitution of the Republic of South Africa Act, 1996 (Act 108 of 1996 and in particular Chapter 2 which outlines the Bill of Rights, and Chapter 7 which points the tone of communication for local government
- Local Government Municipal Systems Act of 2000 (Act 32 of 2000)
- Local Government Municipal Structures Act of 1998 (Act 117 of 1998)
- Local government Municipal Finance Management Act of 1999
- Promotion of Access to information Act of 200 (Act 2 of 2000)
- Intergovernmental Relations Framework Act (Act 13 of 2005)
- White paper on Local Government Transformation and:
- State of the Nation address
- State of the Province address
- Budget Speech

# 2. OBJECTIVES

# 2.1GOVERNANCE AND ADMINISTRATION

• To inform and educate the community about the kind of services rendered by the municipality, as well as programs and resolutions of council.

- To encourage public involvement in the activities of the municipality
- To foster healthy relations with the communities, the media and all stakeholders as they identify with Council.
- To communicate and exhibit the achievements of council

## 2.2 ECONOMIC GROWTH

- To promote, market and brand Tzaneen as a premier destination for leisure, business and residence.
- To communicate economic opportunities in order to reduce unemployment.

# 2.3 SOCIAL, ENVIRONMENTAL SUSTAINABILITY AND INFRUSTRUCTURE DEVELOPMENT

• To encourage communities to look after their environment

# **12. ANTI CORRUPTION STRATEGY**

## 1. INTRODUCTION

This Anti – Corruption Strategy and Whistle Blowing Policies are instituted for the Greater Tzaneen Municipality in order to give effect to the expressed commitment of Council to address issues of fraud and corruption in an integrated manner and to promote good governance and accountability.

# 13. Anti-Corruption Strategy

The strategy is intended to set down the stance for GTM to fraud and corruption and to reinforce existing systems of controls, policies and procedures aimed at deterring, preventing, detecting and reducing the impact of fraud and corruption.

The anti-corruption strategy of GTM is zero tolerance to fraud and corruption. Fraud and corruption will be investigated and followed up by the application of all remedies available within the full extent of law and implementation of appropriate prevention and detection controls.

## 13.1 Responsibility in terms of anti-corruption strategy

The Accounting Officer is responsible for developing and implementing the strategy. It is the responsibility of all employees and councillors of the Municipality to report all incidents of fraud or corruption, or any other dishonest activities of a similar nature. Any fraudulent or corrupt behaviour must be reported immediately. All reports received will be acted upon, will be treated with the requisite confidentiality and will not be disclosed or discussed with parties other than those charged with investigation into such reports. All Directors and managers are responsible for the detection, prevention and investigation of fraud and corruption or any dishonest activities of a similar nature, within their areas of responsibility.

# 13.2 Investigation

In the case where there are fraudulent and corrupt activities; investigations must be initiated. Anonymous reports may warrant a preliminary investigations before any decision to implement an independent

investigation is taken. Investigations will be undertaken by appropriate experienced officials. All investigations performed and evidence obtained will be in accordance with acceptable practices and legal requirements. Any investigations initiated must be concluded by issuing a report by the person appointed to conduct such investigations. Reports will be disseminated to Accounting Officer so as to have access in order to implement whatever action is deemed appropriate as a result of investigation.

## **13. WHISTLE BLOWING POLICY**

In order to comply with Protected Disclosure (PDA) Act No 26 of 2000 GTM has prepared Whistle Blowing Policy in 2015, which is not yet approved by Council, to encourage and enable the employees to raise their concerns to the municipality rather than blowing the whistle through inappropriate channels and advise the employees on how to take the matter further if they are dissatisfied and also reassure employees that they will be protected from victimisation for blowing the whistle in good faith.

# 14. Who can raise a concern

- (v) Any person who has a reasonable belief that there is corruption or misconduct relating to any of the protected matters, specified in 5.3, may raise a concern;
- (vi) Concerns must be raised in good faith without malice and not for personal gain and the reporter must reasonably believe that the information disclosed, and any allegations contained in it, deserves to be investigated.
- (vii) The issues raised may relate to a manager, another staff member, a group of staff, individual's own section or a different section/division of the municipality or its agency. The perpetrator could be an outsider, an employee, a manager, a customer or an ex-employee of the municipality. An employee may even be aware of the system or a procedure in use, which may cause transgression of legal obligations.

For minor issues (e.g. personal use of stationery, tissue paper etc.) employees should report to the immediate manager or supervisor.

- (viii) Councillors;
- (ix) Members of the public.

# **RISK MANAGEMENT**

## 3.1 Status on Risk Management

# RISK MANAGEMENT STRATEGIES

In terms of Section 62 of MFMA, Accounting Officer must maintain an effective, efficient and transparent systems of financial and risk management and internal control. The municipality is continuously conducting risk assessments in terms of risk management framework ensuring that all objectives as set out in the IDP are achieved. Risk Management Unit has been established within the office of the Municipal Manager. Risk management strategy, policies plan are in place and being implemented. The risk management committee has been established to monitor the implementation of risk mitigation strategies employed by municipal departments on a quarterly basis. Risk Management and Anti-Corruption Committee has been established and are fully functional chaired by independent person not employed by the municipality. The committees meets four times a year.

# 3.2 GTM Strategic risks identified

- Increasing/abnormal power outages
- Failure to recover Systems data
- Abuse of overtime/Excessive overtime worked
- Unauthorised, Irregular, Fruitless and Wasteful Expenditure (UIF)
- Non-alignment of IDP, Budget & SDBIP
- Non-compliance with mSCOA regulations
- Non-compliance with OHS legislation and Framework
- Inadequate maintenance of buildings
- Non-compliance with MISS (minimum information security standards) and prescripts in term of security, that is, improper handling, storage and/or transmission
- Poor contract management

## 3.3 Risk Management Challenges

- The unit is not capacitated in terms of human capital
- Gaps in internal controls
- No tools of trade
- Lack of office space
- Policies not implemented
- Insufficient budget
- Critical positions not filled on time
- Lack of consequence management
- Lack of accountability and responsibility

# 4. INTERNAL AUDIT COMMITTEE

Greater Tzaneen Municipality has its own independent Audit Committee appointed by Council.

The Audit Committee is also the oversight committee of Council which consists of four outside members.

Audit committee meetings are held quarterly.

The committee performs amongst others the following duties:

- Advise Council, the political office bearers, the Municipal Manager, Management, the board and management of GTEDA on matters relating to:
  - > Internal financial control and internal audits
  - Risk management
  - Accounting policies
  - > The adequacy, reliability and accuracy of financial reporting and information
  - Performance management
  - > Effective governance
  - ➢ Compliance with legislation and
  - Performance evaluation
- Review the annual financial statements
- Respond to Council on issues raised by the Auditor General

# **5 INTERNAL AUDIT FUNCTION**

Greater Tzaneen Municipality has an in house Internal Audit Unit with four employees.

The Internal Audit Unit performs the following functions:

- Prepare a risk based audit plan and internal audit program for each financial year
- Advise the Municipal Manager and report to the Audit Committee on the implementation of the internal audit plan and matters relating to;
  - Internal Audit
  - Internal controls
  - Accounting procedures and practices
  - Risk and risk management
  - > Performance management
  - Loss control
  - Compliance with legislation

# 6. OVERSIGHT COMMITTEE (MPAC)

The Municipal Public Accounts Committee was established by Council on the 29<sup>th</sup> of August 2016. The committee is guided by the Annual work plan that is approved by Council annually. The committee hold its meetings according to the approved annual plan and as and when necessary the committee hold special meeting in order to meet its mandate. The following members were appointed as members serving only in MPAC.

- 10. Cllr Derrick Giyani Mkhabela (Chairperson)
- 11. Cllr Josephine Mokgolobotho
- 12. Cllr Irene Rapatsa
- 13. Cllr Dumisani Malemela
- 14. Cllr Thomas Mushwana
- 15. Cllr Malesela Mafokwane
- 16. Cllr Edward Ngobeni

- 17. Cllr Solomone Mohonone
- 18. Cllr Given Maunatlala

The Chairperson of the Committee was appointed on a full-time basis. The committee report to Council quarterly or as and when the terms of their duties dictates. Also the committee hold strategic session once yearly and the District wide session which is convened by the district once every year. The committee hold Public hearing on the oversight report during the month of March each year which must be held across the municipal clusters rotationally. The Committee is allocated its own budget of R100 000, 00. The position of MPAC Researcher has been filled.

## Challenges

- 6. Non adherence of time frames by management in responding to MPAC questions
- 7. Slow implementation of Council resolutions
- 8. Lack of sufficient funds to execute the oversight duties by the committee. (the budget allocated to MPAC does not cover the 4 public hearings that are supposed to be held every financial year as each quarter the committee is supposed to hold a public hearing which the public must be invited and catered for, the strategic session, District wide session and other district engagement that the committee is a part of e.g. District MPAC Forum, Provincial Forum

# **KPA 5: FINANCIAL VIABILITY AND MANAGEMENT**

# 14. REVENUE ENHANCEMENT STRATEGY

#### 13.1 Executive summary

This project is the culmination of the activities that were undertaken during a six-month period starting in July 2008 that were aimed at developing a better understanding of the current revenue situation at Greater Tzaneen Municipality and identifying opportunities for the improvement of the municipality's own revenue. The activities were undertaken in three stages:

a. Extraction and analysis of consumer data from the Promis billing system.

- b. Assessment of the revenue environment through personal interviews, review of documentation and observation.
- c. Development of a revenue enhancement strategy based on collected data.

The extracted data was presented through the Municipal data Analysis Model developed by CorpMD as a revenue and data management tool for use in municipal and service utility environments. The findings were also summarised in a separate report-some of which is repeated in section 2 of this report .the revenue environment assessment was done subsequent to the data analysis. The findings of this analysis are included in Section 3 of this report. Section 4 of this report presents a broad framework for revenue enhancement, developed over time by CorpMD based on their hands-on involvement in the municipal billing and revenue management project, and a proposed strategy for implementation by the municipality for the improvement and widening of their current revenue base.

The presentation of the information has highlighted the salient attributes of the financial data in the Greater Tzaneen Municipal revenue management system. More specifically, it provided an overview of the current consumer debt in Total and per the different classification s such as Debtor and Service types. It also reflected consumption and improvement valuations. The information was generally presented according to service type, suburb and ward, where these classifications were available.

A number of risk factors associated with the implementation of a revenue enhancement strategy have been highlighted.

- Successful revenue collection is dependent on reliable service to consumers. The current water services provider arrangement in the municipal area is unsatisfactory.
- Successful revenue collection is further dependant on perceived fairness of the mechanisms to measure consumption. On the one hand, meters must be installed on all serviced sites to ensure that accountability for collective consumption is distributed equitably amongst consumers.
- Finally, successful revenue collection is dependent on the assurance that the base information for the calculation of charges and the reconciliation of payments against outstanding balances is accurate. Data maintenance is a key area of risk.

The implementation of a revenue enhancement strategy has to conquer several constraining factors in the municipal environment with specific reference to human resources, administrative procedures, and effective management.

• Staff shortages as well as skills deficiencies of the present staff complement have the potential to render any changes to systems and procedures futile. Management of customer data including registration of new connections, disconnection of existing services (including deposit refunds) and regular update of verification and updating of customer details require new skills. To expert staff to perform functions in addition to their daily duties causes work stress and constraints the effectiveness of the systems and procedures and therefore of the efficiency of the local work environment.

- Relevant refresher training courses are necessary to ensure that all staff complies with customer care
  principles. In addition, technical competencies must be improved relating to computer skills and familiarity
  with specific software applications creating an enabling environment for prompt and efficient customer
  interaction.
- Moreover, the present efficiency of the revenue enhancement function is largely dependent on access and proper illustration of the Promis computerised system. The system's reporting capabilities should be fully used and if possible upgraded. While it is not clear to what extent the revenue function is managed hands on in relation to the municipality's strategic objectives, information is essential in tracking progress, identifying trends and developing responses to undesired results. System (Promis) deficiencies or staff inabilities to generate critical financial management information have a constraining effect on the budget and treasury department's ability to proactively manage its own revenue in pursuit of positive cash flows.
- The implementation of a fully-fledged revenue management system further requires a supportive institutional framework adopted by council a process that has yet to be finalised. Any delays in the finalisation of the required policies and bylaws and their adoption by council –a process that has yet to be finalised. Any delays in the finalisation of the required policies and bylaws and their adoption by council –a process that has yet to be finalised. Any delays in the finalisation of the required policies and bylaws and their adoption by Council could possibly dilute the authority of the municipality to implement the revenue enhancement strategy, which may hamper the full execution of the strategy. A demonstration of leadership and decisive management are imperative for the achievement of targets set by the budget and treasury department.

The definition of revenue protection and enhancement, or revenue management, is not restricted to increasing payments received, but correction/completing/updating of data that may lead to write-off of incorrect and/or irrecoverable debt; and indigent management that will lead to effective drawdown by municipality of equitable share.

A typical revenue protection and enhancement strategy begins with the establishment of a complete and correct customer base. Having established a sound basis for billing, service delivery needs to be monitored to ensure that all consumers are billed for the services delivered to the properties. The analysis of tariffs is an associated activity to ensure that the services are correctly billed according to the debtor status of the consumers. Billing coverage is a further aspect of revenue enhancement: ensuring that all properties without exemptions are billed for services unless exemption has been granted in accordance with approved policies. The use of GIS applications is useful in this regard: it provides a visual perspective on the extent to which properties are serviced and easily identifies properties that need to be added to the billing system or that need to be added to the billing system or that need to be added to the billing system or that need to be added to the billing system or that need to be added to the billing system or that need to be added to the billing system or that need to be added to the billing system or that need to be added to the billing system or that require further investigation. More advanced revenue management inputs includes the analysis of monthly consumptions ,monitoring of the expansion of the services to new developments, tracking of arrears for top debtors and the monitoring of indigent accounts for consumptions, billing and payments patterns.

A fundamental principles underlying this revenue enhancement strategy is that the services are delivered to all consumers. The delivery of sustainable services is the most critical consideration for the expansion of revenue

opportunities .The implementation of billing for services should follow progress made in the development of services infrastructure and where services are delivered to only select number of communities, services infrastructure ought to be expanded so that all communities have equitable access to municipal services. The municipality must therefore focus its attention on establishing a sustainable service delivery environment for instance by meeting national service delivery environments for instance by meeting national service delivery environments for instance by meeting national service implementation targets. Until all consumers have access to a basic level of service, and unless the necessary service provider arrangements have been clarified and fully established at the local level, service level remain an unlikely sources for the municipality

In our assessment, the Municipality is facing at least three strategic challenges:

- The current organisational capacity is a legacy of the past, geared towards managing service delivery to formalised areas with sound services delivery to formalised areas with sound services infrastructure and a consumer base that can pay for services. The first challenge of the Municipality is to expand its organisational capacity so that it can actively support service delivery to the entire municipal area of jurisdiction.
- 2. With a predominantly rural consumer base and limited municipal services in these areas, the challenge the Municipality is to create a realistic expectation of service delivery and develop appropriate infrastructure plans to meet national service delivery targets.
- **3.** In view of the gradual expansion of services to entire municipal area, a solid institutional foundation must be laid in relation to policies, bylaws and operational procedures. Without this in place, the administration will not be able to manage the transformation of the revenue environment .Undoubtedly; service expansion will require a closer consideration of indigent policies, a review of the allocation of national subsidies for basic service delivery and better management of consumer debt to curb revenue losses as a result of the prescription of arrears.

It is imperative that Greater Tzaneen Municipality strengthens the basis for its revenue function. This would not only improve the confidence of citizens in its administration, but also reveal new revenue opportunities. The current revenue management capacity offers of immediate opportunities in relation to the current revenue base (the accounts presently registered on the billing system). The expansion of the revenue base is, however, on the roll out of service delivery to under serviced areas. Implementation of short term activities that will result in immediate benefits requires Council approval.

# **1.2:** CONCLUSION

This report has detailed the results of our analysis of Greater Tzaneen Municipality's billing data and revenue management environment. This project has provided the municipality with an analysis of the present revenue environment, and the potential revenue generation opportunities that exist in the current environment. The view expressed in this report supports a rigorous implementation of service infrastructure development initiatives as the basis for any future revenue expansion initiatives. We further emphasized the strategic importance of linking service charges to service development goals and to frequently communicate these to consumers.

We are acutely aware that the present environment is extremely challenging and admit that no quick solutions are available. A clear revenue strategy that encompasses critical ancillary objectives and the cooperation of key stakeholders appears to be a winning solution.

# ANNUAL BUDGET

#### CONSOLIDATED BUDGET: GREATER TZANEEN MUNICIPALITY AND GTEDA EXCLUDING THE WATER AND SEWERAGE SERVICES

#### 4.1 Table 1: OPERATING INCOME BUDGET (REVENUE)

Row Labels	Sum of 2018 2019 Budget	Sum of 2019 2020 Budget	Sum of 2020 20121 Budget
01-Income	-1 176 765 189	-1 245 726 224	-1 323 934 687
001PROPERTY RATES 003PENALTIES IMPOSED AND COLLECTION CHARGES ON	-120 000 000	-126 600 000	-133 563 000
RATES	-6 800 000	-7 174 000	-7 568 570
005SERVICE CHARGES	-536 660 616	-566 176 950	-597 316 682
009RENT OF FACILITIES AND EQUIPMENT	-1 772 100	-1 869 566	-1 972 392
011INTEREST EARNED - EXTERNAL INVESTMENTS	-3 801 000	-4 010 055	-4 230 608
012INTEREST EARNED - OUTSTANDING DEBTORS 297	-17 000 000	-17 935 000	-18 921 425

016FINES	-4 501 136	-4 748 698	-5 009 877
018LICENSES & PERMITS	-771 000	-813 405	-858 142
020INCOME FROM AGENCY SERVICES	-51 164 291	-53 978 327	-56 947 135
022OPERATING GRANTS & SUBSIDIES	-454 310 000	-483 536 000	-519 824 000
024OTHER REVENUE	-12 235 046	-12 907 974	-13 617 912
026GAIN ON DISPOSAL OF PROPERTY PLANT & EQUIPMENT	-2 500 000	-2 637 500	-2 782 563
031INCOME FOREGONE	34 750 000	36 661 250	38 77 619

# **15. FIVE YEAR FINANCIAL PLAN**

# 1. INTRODUCTION

This plan is prepared in terms of Section 26 (h) of the Local Government: Municipal Systems Act, as amended, which stipulates that a Financial Plan must be prepared as part of the Integrated Development Plan.

The Constitution of the Republic of South Africa, Act 108 of 1996 also determines that a Municipality must conduct its business in such a manner that services are rendered sustainably. A Municipality must further manage its affairs, budgeting, administration and planning processes to give priority to the basic needs of the community, and to promote social and economic development in the community.

To comply with this it is important that the necessary planning be conducted to achieve the vision and objectives of the Greater Tzaneen Municipality.

The Five Year Financial Plan therefore includes:

- The Operating Budget,
- The Capital Budget,
- The Sources of Funding for the Capital Programme,
- Financial Strategy
- Strategies and Programmes, and
- Concluding remarks.

To meet the Developmental needs of our communities Greater Tzaneen Municipality has structured its Financial Plan in such a way that it promotes development in our area of jurisdiction.

It must also be emphasised that the services to be provided by GTEDA our Municipal Entity includes interalia the following:

- To market Greater Tzaneen's Economic Development potential and investment opportunities to the local, national and international business communities.
- To create a positive investment climate for the Greater Tzaneen Municipality.
- To facilitate strategic alliances, joint ventures and encourage participation of local communities, where appropriate.

- To promote private public partnerships.
- To provide business support services
- To create networking platforms by inviting local, national and international delegates to conferences and exhibitions.
- To promote Greater Tzaneen products to new markets through trade missions and exhibitions.
- To facilitate access to available factory space and industrial land.
- To conduct feasibility studies and facilitate project funding.

Communities have high expectations about Local Government service delivery and that Greater Tzaneen Municipality will significantly improve their living conditions, their quality of live and they insist on being involved in decision making processes.

The Five Year Financial Plan therefore focuses on the improvement of service delivery and the addressing of the daunting physical infrastructure backlog facing the Greater Tzaneen Municipality.

It must however be kept in mind that the MEC for Local Government in the Limpopo Province determined that the following powers and functions with regard to service delivery be vested with the following organizations:

Mopani District Municipality: - Water Service

	-	Sewer Services
	-	Environmental Health Service
Limpopo Province:	-	Community Health Service

Although these services have been transferred to Mopani District Municipality and Limpopo Province respectively, Greater Tzaneen Municipality has been appointed service provider for the Water and Sewer Services.

# 2. **PURPOSE**

The purpose of this Five Year Financial Plan is to create a medium term financial framework which allocates municipal resources, through the budgeting process, to ensure the financial viability and sustainability of the Municipalities operations.

# 3. **<u>RESPONSIBILITY</u>**

The Chief Financial Officer is charged with the responsibility of compiling the Financial Plan in close consultation with the Municipal Manager, Directors, IDP Representative Forum, Executive Committee and Mayor.

It is important to note that our responsibility as development agent can best be achieved through effective and efficient financial management. The plans and the strategies that have been formulated were prepared with this in mind.

Budget assumptions are determined in advance of the budget process to allow budgets to support the achievement of the longer-term financial and strategic targets.

These assumptions are influenced by a variety of Macro-Economic Factors and control measures such as that National Treasury determines the ceiling of the year-on-year increases in tariffs and the affect that Government Departments have on Service Delivery through the allocation of Grants and Subsidies.

# 4. OPERATIONAL BUDGETED PROJECTIONS

The Five Year Financial Plan includes:

- The Operating Budget,
- The Income and Expenditure Budget,
- The Capital Programme per Department and
- The Capital Programme per Funding Source for the years ending 30 June 2019 to 30 June 2024.

The information contained in these tables are based on information available at the time of drafting this document and these estimates could therefore possibly change in the future.

During the Performance Management Process Greater Tzaneen Municipality identified the following objectives to comply with the requirements of the Constitution.

- Apply innovative systems to retain existing customers;
- Promote community based problem solving;
- Improve service delivery in a sustainable manner;
- Enhance economic development through funding and partnerships;
- Optimally leverage capital investment and utilization; and
- Increase financial viability.

The following will also receive special attention during the 2018/2019 financial year:

- Training of new Councillors
- Strengthening of Ward Committees
- Strengthening of partnerships with private sector
- Intergovernmental relations
- Job creation

It must also be mentioned that Greater Tzaneen Municipality has the capacity to generate income, which will be utilized to accommodate the operational cost to improve and extend services to the communities.

The budgeted figures below are based on the following:

- The inflation rate has been estimated to be a 5,2% upper limit.
- The budget is based on current service levels and does not make provision for major expansion of services.
- Provision has been made for tariff increases relating to property rates at 5,2% and for other service charges at 5,2% on the previous years tariffs, for electricity at an average of 6,847%.

# CONSOLIDATED BUDGET: GREATER TZANEEN MUNICIPALITY AND GTEDA EXCLUDING THE WATER AND SEWERAGE SERVICES 4.1 Table 1: OPERATING INCOME BUDGET (REVENUE)

	Sum of 2018	Sum of 2019	Sum of 2020
	2019	2020	20121
Row Labels	Budget	Budget	Budget
01-Income	-1 176 765 189	-1 245 726 224	-1 323 934 687

001PROPERTY RATES	-120 000 000	-126 600 000	-133 563 000
003PENALTIES IMPOSED AND COLLECTION CHARGES ON RATES	-6 800 000	-7 174 000	-7 568 570
005SERVICE CHARGES	-536 660 616	-566 176 950	-597 316 682
009RENT OF FACILITIES AND EQUIPMENT	-1 772 100	-1 869 566	-1 972 392
011INTEREST EARNED - EXTERNAL INVESTMENTS	-3 801 000	-4 010 055	-4 230 608
012INTEREST EARNED - OUTSTANDING DEBTORS	-17 000 000	-17 935 000	-18 921 425
016FINES	-4 501 136	-4 748 698	-5 009 877
018LICENSES & PERMITS	-771 000	-813 405	-858 142
020INCOME FROM AGENCY SERVICES	-51 164 291	-53 978 327	-56 947 135
022OPERATING GRANTS & SUBSIDIES	-454 310 000	-483 536 000	-519 824 000
024OTHER REVENUE	-12 235 046	-12 907 974	-13 617 912
026GAIN ON DISPOSAL OF PROPERTY PLANT & EQUIPMENT	-2 500 000	-2 637 500	-2 782 563
031INCOME FOREGONE	34 750 000	36 661 250	38 677 619

# CONSOLIDATED BUDGET: GREATER TZANEEN MUNICIPALITY AND GTEDA EXCLUDING THE WATER AND SEWERAGE SERVICES

The total revenue for the 2018/2019 financial year amounts to R1,177 billion, which represents an increase of R26,8 million over the 2017/2018 financial year. This increase is mainly due to the increase in property rates, and external grants from Government.

The total revenue budget includes an amount of R338 million which represents the equitable share allocation to the Greater Tzaneen Municipality.

An amount of R120 million will be levied by way of property tax and R536 million will be sourced from user charges. National allocations to fund operational activities amount to R23,6 million which includes the Finance Management Grant of R2,1 million the EPWP of R5,5 million and the INEP allocation of R15,9 million.

# 4.2 TABLE 2: OPERATING EXPENDITURE BUDGET:

The figures with regard to Operating expenses are summarized as follows:

	Sum of 2018	Sum of 2019	Sum of 2020
Row Labels	2019 Budget	2020 Budget	20121 Budget
02-Expense	1 161 994 758	1 213 531 803	1 271 857 062
051EMPLOYEE RELATED COSTS - WAGES & SALARIES	278 729 679	294 059 811	310 233 101
053EMPLOYEE RELATED COSTS - SOCIAL CONTRIBUTIONS	64 287 406	67 823 213	71 553 490
055EMPLOYEE COSTS CAPITALIZED	0	0	0
056EMPLOYEE COSTS ALLOCATED TO OTHER OPERATING		-155 662 359	
ITEMS	-147 547 260		-164 223 789
058REMUNERATIONS OF COUNCILLORS	27 425 152	28 933 535	30 524 880
060BAD DEBTS	29 400 000	31 017 000	32 722 935
062COLLECTION COSTS	1 200 000	1 266 000	1 335 630
063INVENTORY SURPLUS/LOSS	0	0	0
064DEPRECIATION	133 475 496	135 403 832	138 917 142
066REPAIRS AND MAINTENANCE	201 699 700	212 793 183	224 496 808
068INTEREST EXPENSE - EXTERNAL BORROWINGS	22 999 879	24 264 872	25 599 440
072BULK PURCHASES	340 000 000	358 700 000	378 428 500
074CONTRACTED SERVICES	54 066 372	57 040 022	60 177 224
076GRANTS & SUBSIDIES PAID	23 651 000	18 145 000	14 645 000

077GRANTS & SUBSIDIES PAID-UNCONDITIONAL	7 153 673	7 550 545	7 968 585
078GENERAL EXPENSES – OTHER	125 453 662	132 197 147	139 478 116
Grand Total	1 161 994 758	1 213 531 803	1 271 857 062

# CONSOLIDATED BUDGET: GREATER TZANEEN MUNICIPALITY AND GTEDA EXCLUDING THE WATER AND SEWERAGE SERVICES

An amount of R1,162 Billion has been made available on the operational budget for expenditure. This substantial increase is largely due to the increase in salaries, repairs and maintenance and general expenses. The Expenditure amount includes R343 million for salaries, R201 million for repairs and maintenance and R340 million for the purchase of bulk electricity.

# **GTEDA BUDGET**

The total revenue of GTEDA's Budget amounts to R6,735 million which represents an increase of R1,2 million on the 2015/2016 annual budget. The total revenue amount consist of a Grant from GTM.

The total operational expenditure amounts to R6,500 million of which R3,465 million of the total expenditure represents salaries and an amount of R1,1 million of total expenditure represents general expenditure.

An amount of R235 thousand has been provided for IT equipment in the capital budget.

# 4.3 TABLE 3: CAPITAL BUDGET

LOANS

A Loan of R108 million will be taken up during the 2018/2019 financial year to finance Capital Projects.

DEPARTMENT NUMBER	DEPARTMENT	2018/2019	2019/2020	2020/2021
002	Municipal Manager	100.000	0	0
052	Companyta Comilaca	100 000	0	0
052	Corporate Services	100 000	0	0
032	Financial Services	100 000	0	0
140	Community Services	400 000	0	0
0062	Engineering Services	100 000	0	
				1 200 000
162	Electrical Engineering	15 100 000	15 000 000	15 000 000
	Services			
012	PED	100 000	0	0
	TOTAL	16 000 000	15 000 000	16 200 000

## CAPITAL PROJECTS FROM OWN SOURCES, EXCLUDING GTEDA

# **CAPITAL FROM GRANT FUNDING**

DEPARTMENT	DEPARTMENT	2018/2019	2019/2020	2020/2021
NUMBER				
002	Municipal Manager	0	0	0
052	Corporate Services	0	0	0
032	Budget & Treasury Office	0	0	0

140	Community Services	0	0	0
062	Engineering Services (MIG)	87 699 250	89 549 850	94 667 500
162	Electrical Engineering	0	0	0
	Services (EED)			
012	PED (NDPG)	0	0	0
	TOTAL	87 699 250	89 549 850	94 667 500

# **CAPITAL FROM LOANS**

DEPARTMENT	DEPARTMENT	2018/2019	2019/2020	2020/2021
NUMBER				
002	Municipal Manager	0	0	0
052	Corporate Services	5 000 000	0	0
032	Budget & Treasury Office	0	0	0
140	Community Services	3 000 000	0	0
062	Engineering Services (MIG)	50 000 000	0	0
162	Electrical Engineering Services (EED)	50 000 000	30 000 000	30 000 000
012	PED (NDPG)	0	0	0
	TOTAL	108 000 000	30 000 000	30 000 000

An amount of R211,7 million has been allocated for capital expenditure for the 2018/2019 financial year. This amount includes the MIG allocation of R87,6 million which will be spend on roads and low level bridges. Capital from own sources amounts to R16 million.

# 5. **<u>FUNDING RESOURCES</u>**

# CAPITAL INVESTMENT PROGRAMME PER FUNDING SOURCE: 1 JULY 2018 TO 30 JUNE 2021

# 2018/2019

DEPARTMENT	OWN SOURCES	LOANS	GRANTS	TOTAL
Eng. Services	100 000	50 000 000	87 699 250	137 799 250
Elect. Services	15 100 000	50 000 000		65 100 000
Solid Waste	400 000	3 000 000		3 400 000
Finance	100 000			100 000
Corporate Services	100 000	5 000 000		5 100 000
PED	100 000			100 000
MM	100 000			100 000
TOTAL	16 000 000	108 000 000	87 699 250	211 699 250

# 2019/2020

DEPARTMENT	OWN SOURCES	LOANS	GRANTS	TOTAL
Eng. Services		0	89 549 850	89 549 850
Elect. Services	15 000 000	30 000 000	0	45 000 000
TOTAL	15 000 000	30 000 000	89 549 850	134 549 850

# 2020/2021

SOURCES	DEPARTMENT OWN LOANS GRANTS TOTAL
---------	-----------------------------------

Eng. Services	1 200 000	0	94 667 500	95 867 500
Elect. Services	15 000 000	30 000 000	0	45 000 000
TOTAL	16 200 000	30 000 000	94 667 500	140 867 500

# 6. FINANCIAL STRATEGY

Managing Municipal finances involves both a strategic and operational component. Strategically, the finances must be managed to accommodate fluctuations in the economy and the resulting changes in costs and revenues. Operationally, the Municipality must put in place clear financial goals, policies, and tools to implement its strategic plan.

When a strategy is developed it must be noted that not all Municipalities are the same and this must be kept in mind when the financial health of a municipality is assessed.

A Municipality can be categorised into either:

- Developed Maintenance Municipality
- Developing Growing Municipality

Greater Tzaneen Municipality can be categorised as a developing – growing municipality. Such Municipalities require significant additional resources and funding to conduct the growth that is expected of them. In contrast, already developed – maintenance Municipalities are mainly concerned with the need to maintain existing infrastructure.

The financial plan is drafted to ensure the viability and sustainability of our Municipality. The financial plan and related strategies address a number of key areas in order to achieve this goal. The areas, which have been identified, are detailed below under item 7.3.

# 7. STRATEGIES AND PROGRAMMES TO INCREASE REVENUE

The Financial Policies of Greater Tzaneen Municipality are to provide a sound financial base and the resources necessary to sustain a satisfactory level of Municipal Services for the citizens in its area of jurisdiction.

Strategies and programmes have been identified and form part of the financial plan to achieve the desired objective, the financial viability and sustainability of the Municipality.

## 7.1 Revenue Raising Strategies and Programmes

The Strategic Objectives of this project are to introduce systems and manage all processes and procedures supported by customized software for:

- The determination of the collectability of the Debt Book and recommended write-offs.
- The Operational management of credit control processes and procedures.
- The management, maintenance and up-date of the Register for Indigents and monitoring and control of services consumptions by registered indigents.
- The management of collection related processes on accounts without service consumption, inactive accounts and accounts where the credit control processes yielded no success, before legal action is taken.

- To develop and implement a communication and capacity building programme to assist the municipality to make the public aware of the revenue enhancement project and the option and benefits of registering as an indigent.
- Revenue Protection through Stand Data Verification.

The following are some of the more significant programmes and policies that have been identified.

This programme involves the appointment of a consultant to ensure that the following activities with regard to revenue protection and revenue enhancement are performed.

# • Revenue Protection

Stand data verification

Referral Management

Indigent Management

Repair of water leaks

Upgrade Electricity Distribution Network

## Revenue Enhancement

Management of credit control processes, procedures and field actions.

Management of the debt collection process

Management, maintenance and up-date of register for indigents.

Consumption management

Capacity building for the Indigent Process

## • Billing System

Greater Tzaneen Municipality aims to enhance its billing system to ensure reliability in providing effective and efficient billing to its consumers. Customer care will be promoted to ensure that all consumers who visit the Municipal office for clarity on their billing statements are assisted.

## • Credit Control and Debt Collection Policy

Details all areas of credit control and debt collection of amounts billed to customers.

# • Indigent Support Policy

This Policy defines the qualification criteria for an indigent, and the level of free basic services that will be enjoyed by indigent households.

# • Tariff Policy

The policy defines the framework in which tariffs need to be calculated.

## PART 1: GENERAL INTRODUCTION AND OBJECTIVE

A tariff policy must be compiled, adopted and implemented in terms of Section 74 of the Local Government: Municipal Systems Act 2000, such policy to cover, among other things, the levying of fees for municipal services provided by the Greater Tzaneen Municipality itself or by way of service delivery agreements.

The tariffs policy has been compiled taking into account, where applicable, the guidelines set out in Section 74 (see part 9 of this policy)

#### 2.6 Metering of service consumption and determination of fixed tariffs

In the case of directly measurable services, namely electricity and water, the consumption of such services shall be properly metered by the Greater Tzaneen Municipality, and meters shall be read, wherever circumstances reasonably permit, on a monthly basis. Where readings cannot be made an estimate based on the average consumption over the past 12 months shall be made. This is to smooth out the highs and lows in consumption due to seasonal variations. The charges levied on consumers shall be proportionate to the quantity of the service which they consume.

In addition, the Greater Tzaneen Municipality shall levy monthly availability charges for the services concerned, and these charges shall be fixed for each type of property as determined in accordance with the detailed policies set out below. Generally, consumers of water, sewer and electricity shall therefore pay two charges: one, relatively minor, which is unrelated to the volume of consumption and is levied because of the availability of the service concerned; and another directly related to the consumption of the service in question.

In considering the costing of its water, electricity and sewerage services, the Greater Tzaneen Municipality shall take due cognisance of the high capital cost of establishing and expanding such services, and of the resultant high fixed costs, as opposed to variable costs of operating these services. The Greater Tzaneen Municipality therefore undertakes to plan the management and expansion of the services carefully in order to ensure that both current and reasonably expected future demands are adequately catered for, and that demand levels which fluctuate significantly over shorter periods are also met. This may mean that the services operate at less than full capacity at various periods, and the costs of such surplus capacity must also be covered in the tariffs which are annually levied.

In adopting what is fundamentally a two-part tariff structure, namely a fixed availability charge coupled with a charge based on consumption, the Greater Tzaneen Municipality believes that it is properly attending to the demands which both future expansion and variable demand cycles and other fluctuations will make on service delivery.

It is therefore accepted that part of the Greater Tzaneen Municipality's tariff policy for electricity services will be to ensure that those consumers who are mainly responsible for peak demand, and therefore for the incurring by the Greater Tzaneen Municipality of the associated demand charges from Eskom, will have to bear the costs associated with these charges. To this end the Greater Tzaneen Municipality shall therefore install demand meters to measure the maximum demand of such consumers during certain periods. Such consumers shall therefore pay

the relevant demand charge as well as a service charge directly related to their actual consumption of electricity during the relevant metering period.

## 2.10 Enforcement of tariffs

The Greater Tzaneen Municipality shall consistently enforce its tariffs and in order to deal with non-payment of municipal services by consumers, the Credit Control and Debt Collection By-Law will be applied.

## 2.11 Promotion of local economic development

In order to promote and ensure local economic development, competitiveness and sustainability, the Greater Tzaneen Municipality shall not place too high a burden on local business and industrial activities when determining the tariffs for services charge.

## **Categories of tarrifs includes**

- Water
- Electricity
- Refuse
- Sewerage
- Sundry tarrifs

#### Property Rates and Valuation Policy

This will ensure that a Property Rates Policy and an updated Valuation Roll is applied in the Greater Tzaneen Municipal area and it will ensure that valuations are systematically carried out on a regular basis for all properties.

# 7.2 Asset Management Strategies and Programmes

Councils Asset Management Division is supported by a Consultant to ensure that the following programme is managed:

The programme involves a Consultant to review the Asset Management Policy, unbundle all Council's assets to comply with the requirements of the GRAP Standards, the capturing of all assets on the asset register and the linking of assets to a GPS co-ordinates. The programme also involves the verification of all assets and reporting thereon to Council.

# 7.3 Financial Management Strategies and Programmes

#### SUSTAINABILITY

It is important that Service Charges are set at affordable levels to ensure that the revenue billed can be recovered. Revenue in any budget is the limiting factor and care must be taken that

collection levels are managed at such levels that the budgeted expenditure is accommodated through available cash.

## CASH/LIQUIDITY POSITION

Cash and cash management is the tool through which the viability of a municipality is determined. Greater Tzaneen Municipality established an effective cash management process through the approval and implementation of a cash management and Investment Policy that will contribute to a positive current ration. The Policy addresses inter alia the following:

- Objectives
- Responsibility / Accountability
- Management of the current assets
- Receipts and payments
- Management of stock
- Management of cash
- Payment of creditors
- Management of Bank Overdraft
- Investment Instruments
- Investment Ethics
- Investment principals
- General investment practice
- Call and fixed deposits
- Other external deposits
- Control over investments
- Indemnification of investment officials

# 7.4 Capital Financing Strategies and Programmes

# LONGTERM FINANCIAL PLANNING

Greater Tzaneen Municipality implemented a Long Term Financial Planning Policy to provide a sound financial base and the resources necessary to sustain a satisfactory level of municipal services for the consumers of the Municipality.

The Long Term Financial Planning Policy addresses the following issues:

- General Conditions
- Financial Recourses
- Revenue Raising
- Asset Management
- Financial Management
- Capital Financing
- Operational Financing
- Cost Effectiveness
- Financial issues and Strategies

## FUNDING AND RESERVES POLICY

The Policy applies to the funding of both, capital and operational projects to ensure that the annual budget of Greater Tzaneen Municipality is fully funded and that all funds and reserves are maintained at the required level to avoid future year unfunded liabilities. The Policy aims to give effect to the requirements and stipulations of the Municipal Finance Management Act and Municipal Budget and Reporting Framework.

The Policy applies to all the relevant parties within the Greater Tzaneen Municipality that are involved throughout the budget process and financial management disciplines, and addresses the calculation basis as well as the funding sources of the capital budget.

## 7.5 **Operational Financing Strategies and Programmes**

## FUNDING AND RESERVE POLICY

The Policy applies to the funding of both the Capital and Operational projects to ensure that the annual budget of Greater Tzaneen Municipality is fully funded and that all funds and reserves are maintained at the requirement level to avoid future year unfunded liabilities. The Policy aims to give effect to the requirements and stipulations of the Municipal Finance Management Act and Municipal Budget and Reporting Framework.

The Policy applies to all the relevant parties within the Greater Tzaneen Municipality that are involved throughout the budget process and Financial Management disciplines and addresses the basis of calculation and assumptions of the various budget categories.

It also addresses the funding of the following operational budget categories.

- Service Charges
- Taxes
- Grants and Subsidies
- Interest on Investments
- Rental fees
- Fines
- Other Income

## **30.10.2 Supply Chain policies**

The Supply Chain Management Unit is further regulated by the Supply chain management policy that is derived from the Treasury SCM policy model and customized to the needs of Greater Tzaneen Municipality. This policy after being customized it is tabled at Council to be approved and be implemented as a working tool for the Unit. There are Treasury practice notes and circulars that strengthen the implementation of the supply chain policy.

## **30.10.3 Supply Chain Committees**

The approved policy by Council determines the committees and their quorums. According to our policy there are three bid committee structures that are legitimate. And those committees are:

- The Bid Specification Committee
- The Bid Evaluation Committee
- The Bid Adjudication Committee

It should further be noted that all these committee are well functioning as it is required by the law.

# **30.11 Tariffs and Charges book**

Council is permitted to levy rates, fees and charges in accordance with the Local Government Municipal Property Rates Act, the Local Government: Municipal Systems Act, Act 32 of 2000, Section 75A and the Municipal Finance Management Act, no. 56 of 2003, 17 (a)(ii).

# **30.12 Inventory**

- 1. Purchase of inventory done according to Supply Chain management policy and procedures.
- 2. Issue of inventory only receipt of issue document signed by the manager
- 3. Supplier and early settlement discount negotiated to secure lower prices.
- 4. Spot checks or inventory done on a daily basis
- 5. Verification of inventory done on a daily basis
- 6. To improve the inventory turnaround rate
- 7. Identification of absolute inventory to be sold on the annual auction.

### **30.13** Assets management

The assets management has formed a greater scope of the overall audit of the municipality in 2012/13 Financial year.

Although the audit opinion has improved from disclaimer to qualified, there is still much space for improvement particularly on assets.

The findings on land and properties, depreciation as well as impairment of infrastructure were very key to the audit opinion.

The new service provider who is willing to spend enough time at GTM particularly during the year end was appointed to ensure that prior year issues are addressed.

The improvements done include:

- The impairment was done by firstly addressing the prior year issues
- Depreciation well calculated
- Assets take on date corrected
- Fair value cost on properties adjusted in line with recent valuation roll
- Adjusting the transfers in and out on properties
- Classification of properties accordingly
- Duplicated assets taken out of asset register
- The general ledger balanced to the asset register

The results of assets verification are reported to council with suggestions such as recommendations for disposal of scraps, duplications and further investigations for the missing assets.

All the required assets notes are placed on the Annual Financial Statements as asset register is balancing the general ledger

# **30.14 Financial Challenges**

The challenges facing Greater Tzaneen Municipality are, inter alia, the following:

- Debt collection and Credit control
- The levying of property rates with emphasis on sub-divisions and consolidations
- · Recovering of all Greater Tzaneen Municipality income with emphasis on land sales
- Manage procurement of GTM
- Management of Expenditure

# **16. CAPITAL INVESTMENT FRAMEWORK**

# 1. INTRODUCTION

Greater Tzaneen Municipality uses its Capital Investment Framework (CIF) to identify and prioritize capital projects to be implemented in the following financial year and the medium term period of three years.

This framework includes the Capital projects of our newly established Municipal Entity, GTEDA. The Entity was established to inter-alia market Greater Tzaneen's Economic Development potential and investment opportunities to the Local, National and International Business Communities.

The marketing includes:

- The creation of a positive investment climate for Greater Tzaneen Municipality.
- To facilitate strategic alliance, joint ventures and encourage participation of local communities where appropriate.
- To promote private public partnerships and
- To provide business support services

The Capital Investment Framework (CIF) of Greater Tzaneen Municipality provides the procedure that leads to the implementation of the IDP as far as capital programmes and infrastructure is concerned. It is the framework through which the Municipality identifies and prioritizes capital projects for implementation in the forthcoming financial year.

The CIF has two components:

- A series of engagements with the Sector Departments, District Municipality and Community to identify critical capital projects.
- The production of a list of capital projects that meet the desired developmental and spatial outcomes of the Municipality.

# 2. CHALLENGES IN THE IMPLEMENTATION OF THE CAPITAL INVESTMENT FRAMEWORK

There are a number of challenges that affect the achievement of the CIF and these challenges can be summarized as follows:

- There are a growing number of households with low income in the Municipal area which result in poor payment for services.
- The poor payment for services contributed to poor payment levels and insufficient funds to finance capital projects.
- An increased demand for social facilities and infrastructure within communities, e.g. streetlights, multi-purpose centres, sport field and libraries that do not generate income and must therefore be financed and maintained from other financial sources.
- The high outstanding loan amount which places a limitation on financing capital projects through loans.
- In established residential areas infrastructure is ageing and capacity needs are increasing. This places additional demand on the Municipalities capital expenditure.

# 3. CONCLUSION

Given the limited funding available to Finance Capital Projects the Municipality had to prioritize the implementation of its capital programme over a three year period. The prioritization of the capital programme considered the following:

- Reduce infrastructure backlogs
- > Enhance the infrastructure base of the Municipality
- Improve service delivery
- > Contribute towards the eradication of service delivery backlogs.
- Ensure that the capital programme of Greater Tzaneen Municipality promotes sustainable development

# **KPA 6: MUNICIPAL TRANSFORMATION AND ORGANISATIONAL**

DEVELOPMENT

# **17. MUNICIPAL INSTITUTIONAL PLAN**

## **1. BACKGROUND OF THE MUNICIPALITY**

#### 1.1 Establishment

- 1.1.1 The MEC of Local Government in the Limpopo Province has by notice in the Provincial Gazette established the Greater Tzaneen Municipality. (Provincial Gazette No 28 of 1 October 2000). This area consists of the former Tzaneen Transitional Local Council, Letsitele/Gravelotte and Haenertsburg Rural Local Councils and a vast area under control of the former Northern District Council. Staff, equipment, assets and liabilities of the latter administrative units were transferred to the newly established Municipality. A new institutional framework was created and arrangements made accordingly based on the obligation of co-operative governance in terms of the Local Government Municipal Systems Act, 2000.
  - 1.1.2 The Greater Tzaneen Municipality is a category B municipality, which operates on the Executive Committee system. The Municipality has been divided into 35 wards (35 wards has been added by the Demarcation Board in 2015 in preparation for the Local Government election) each ward being represented by a ward Councilor. There are five full time councilors, who occupy the positions of Mayor, Speaker and nine Executive Committee members and leading the various clusters.

# **COUNCIL COMMITTEES**

The Greater Tzaneen Municipality has **11** Council Committees which assist the Council in the running of the municipality. The Committees have been classified according to the Key Performance Areas for Local Government where possible. Each Committee has been allocated a Chairperson who is the Executive Committee member. The Committees are composed by the Chairperson, the other assigned Councilors and members of Senior Management. Their main tasks include the processing of items before EXCO, receiving management reports and making recommendations to the EXCO. All the committees are functional and hold meetings accordingly. The main challenges include adherence of corporate calendar due items not ready by date of meetings and not meeting quorums during meetings.

The committees are as follows:

- Planning and Economic Development
- Infrastructure
- Corporate Governance & Shared Services
- Budget & Treasury
- Sports, Arts and Culture
- Health, Environment and Social Development
- Public Transport, Safety and Security
- Special Programmes
- Municipal Public Accounts
- Programming Committee
- Rules, Ethics, Petitions and Social Welfare

The municipality is composed of the Political and Administrative components which are responsible for the decision making and implementation respectively. The Mayor is a head of the Political component and the Municipal Manager heads the Administrative component. The Greater Tzaneen Municipality has **8** Council Committees which assist the Council in the running of the municipality. The Committees have been classified according to the Key Performance Areas for Local Government where possible. Each Committee has been allocated a Chairperson who is the Councilor. The Committees are composed by the Chairperson, the other assigned Councilors and members of Senior Management. The committees serve as a central nerve centre between the political structure and the Administrative structure of Council. Their main tasks include the processing of items before EXCO, receiving management reports and making recommendations to the EXCO. They also discuss policy imperatives and recommend to Council for Approval. EXCO then receive these recommendations and further recommend to Council. All the committees are functional and hold meetings accordingly. The main challenges include adherence of corporate calendar due items not ready by date of meetings and not meeting quorums during meetings.

Name of Committee	Support Department	Cluster
Planning and Economic	Planning & Economic	Economic growth
Development and Spatial Planning	Development	-
Infrastructure	Engineering Services	Basis Services
Good Governance & Shared	Corporate Services	Good governance
Services	-	_
Budget & Treasury	Finance	Financial Viability
Sports, Arts and Culture	Community Services	Social and Basic services

The committees are as follows:

Health, Environment and Social	Community Services	Social and Basic services
Development		
Public Transport, Safety and	Community Services	Social and Basic services
Security		
Special Programmes	Office of the Mayor	Corporate

# 2. PURPOSE AND BENEFITS

# 2.1 Purpose

The purpose of a Municipal Institutional Plan (MIP) is to develop an internal plan that enables the Municipality to organize and deploy its Human Recourses and systems in such a way that it will achieve its strategic objectives.

# 2.2 Benefits

The benefits of a MIP are the following:

- It improves organizational effectiveness and efficiency.
- Better service delivery with the right people and skills.
- Assist the Municipality to drive its objectives.
- Allows for the integrated implementation of the IDP.
- Assist Municipality to comply with legislative requirements.
- Allows for optimal utilization of human capital.
- Ensures optimal utilization of human capital.
- Contributes to clean audit.
- Enables the Municipality to perform its powers and functions and its allocation thereof.

# **3. ADOPTION AND IMPLEMENTATION**

The draft MIP will be presented to Council together with the draft IDP in March. It will then go for Public Participation together with the IDP. The public comments obtained during consultation will then be incorporated into the final draft. The final draft will then go back to Council for final approval.

The operational plans will then be transferred to the SDBIP for implementation. The implementation of the approved MIP will start on the 1<sup>st</sup> July.

# 4. MONITORING, REVIEW AND IMPLEMENTATION

The monitoring of the implementation of the MIP will be done on a regular basis. The reports on the implementation of the MIP will be done on a quarterly basis. The review of the MIP will be done annually together with the IDP.

# **18. WORKPLACE SKILLS PLAN**

# Introduction

It is a requirement of the Skills Development Act, Act No. 97 of 1998 that every employer that employs more than fifty employees with a turn-over of more than R500 000 must have a Workplace Skills Plan (WSP) for the organization. Secondly, the organization must appoint a Skills Development Facilitator (SDF) to deal specifically with training matters.

#### Purpose [Variable]

The Workplace Skills Plan assists the organization (Municipality) to critically plan and identifies gaps to be addressed through training interventions. The WSP is compiled by fulfilling the following processes:

- Skills Audit
- Training Needs Analysis
- Consult with Training Committee
- Eventually, the development of Workplace Skills Plan

## Legislative requirements

Workplace Skills Plan is regulated by the Skills Development Act. Coupled to the Act is the National Skills Development Strategy for the period April 2011 to March 2016 which is updated by the Department of Labour every five (5) years.

If the Municipality does not develop and report to the relevant SETA on training matters, the Municipality will not be eligible to claim any of the mandatory and discretionary funds to assist it in implementing their training plan for the next two financial years.

The Greater Tzaneen Municipality has been complying with the Skills Development Act, 1998 since its inception. The Municipality develops the Workplace Skills Plan annually. This Plan, with the Annual Training Report (ATR) for the previous year is available for perusal at the Office of the Skills Development Facilitator

#### **20. PERSONNEL PROVISIONING POLICY**

## 1. POLICY STATEMENT

We believe that Human Resource is our most important asset and guarantee for an effective organisation. To this end we strive in our provisioning efforts to attract the most suitable candidates for appointment in accordance with the functional needs of Council. We are committed to create and maintain a diverse workforce in pursuance of Employment Equity and establishing a sound human resources management function.

## 2. OBJECTIVE

The objective of the Personnel Provisioning Policy of Greater Tzaneen Municipality is to provide for a comprehensive policy which accommodates the need for staff provisioning in the most efficient, professional and cost-effective way in order that:

- No unfair discriminatory practices exist in the provisioning discipline of Council;
- Such policy contributes and enhances a diverse culture and environment whereby all staff can contribute to the goals of Council and where such staff make-up is representative of the demographic environment where recruitment is done.

# 2. INTENT

To ensure that Personnel Provisioning accommodates a comprehensive process which is a result of an agreement reached between all stakeholders concerned. The Policy should be inclusive of the following processes:

- Recruitment procedure
- Selection procedure
- Advertising procedure
- Interviewing procedure
- Objection procedure
- Qualification and experience requirements

# 21. INTEGRATED PERFORMANCE MONITORING AND EVALUATION FRAMEWORK (IPMEF)

During 2017 GTM reviewed its Performance Management Framework to be in line with legislative prescripts and guidelines as issued by various Departments. Herein the directives of the Departments of Cooperative Governance and Traditional Affairs; Treasury and; Performance Monitoring and Evaluation all play an important role. The framework integrates the requirements for managing performance information from the onset of strategic planning, through processes of public participation, continuous performance monitoring, reporting and periodical evaluations to the eventual interventions. The roles and responsibilities of all stakeholders in each of these processes are clearly outlined. In summary the IPMEF guides the process as follows:

# 1. Legislative Prescripts

The prescripts contained in legislation forms the backbone of the IPMEF, these include:

- Municipal Structures Act of 1998 (Act 117 of 1998)
- Municipal Systems Act (Act 32 of 2000)
- Municipal Finance Management Act (Act 56 of 2003)
- Municipal Planning and Performance Management Regulations (Reg. 796 of 2001)
- Municipal Performance Regulations for Municipal Managers and Managers Directly Accountable to Municipal Managers (Reg. 805 of 2006)

# 2. Sectoral Guidelines

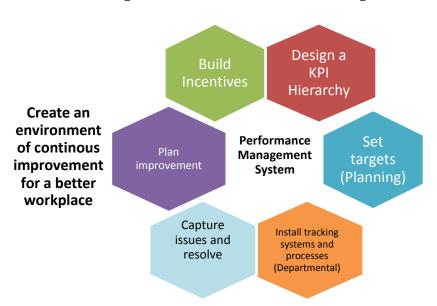
Various guidelines have been developed by other stakeholders to assist in regulating the management of performance information. The main sectoral guidelines that were taken into account are:

- Treasury Framework for Managing Programme Performance Information (FMPPI)
- Performance Management Guide for Municipalities (2001) DPLG
- Policy Framework for the Government-wide Monitoring and Evaluation System, 2007

# 3. Objectives of the IPMEF

The objective of the framework is to create an efficient and effective Performance Management System for the Greater Tzaneen Municipality in order to:

- Translate the municipality's vision, mission and objectives from the IDP into clear measurable outcomes, indicators and performance levels that define success and that are shared throughout the municipality and with the municipality's customers and stakeholders;
- Ensure the implementation of the plans and programmes;
- Provide a tool for assessing, managing and improving the overall performance of business processes and systems;
- Measure development impact;
- Ensure efficient utilisation of resources;
- Create a culture of best practice;
- Promote accountability;
- Include measures of quality, cost, customer service and employee alignment, motivation and skills to provide an in-depth and predictive Performance Management System;
- Assess performance of the municipality and its employees.



**Figure 1: Intention of Performance Management Framework** 

4. Key Steps in Performance monitoring and Evaluation



The key steps in implementing the performance cycle (see figure above) are as follows:

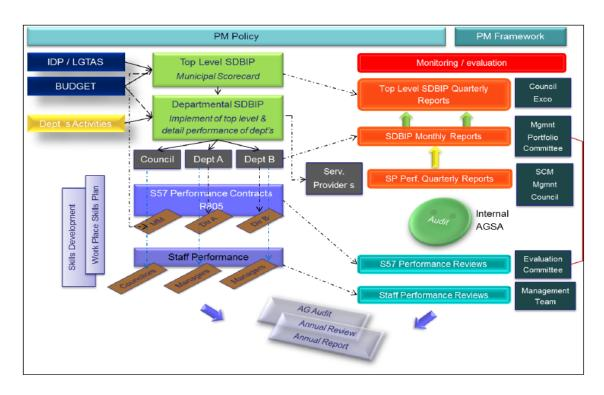
- A. IDP consultation and strategic processes to determine;
  - i. Priorities of the community;
  - ii. Establish the Municipal Key Performance Areas,
  - iii. Strategic Objectives aligned with the National Agenda and local needs,
  - iv. Design Strategic Focus Areas or Programmes,

- v. Determine Strategic Key Performance Indicators and desired performance levels,
- B. Prioritise projects for budgeting purposes, aligned with municipal strategy and approved methodology;
- C. Start with the allocation of financial resources (budget processes);
- D. Determine organisational KPI's in terms of the IDP and the budget;
- E. Obtain baseline figures and past year performance;
- F. Set multi-year performance targets;
- G. Determine milestones to achieve budget and KPI targets;
- H. Assign strategic focused KPIs to Senior Management (Top Layer SDBIP);
- I. Assign organisational KPIs to directorates and members of management (Departmental SDBIP);
- J. Prepare individual performance agreements aligned with budget and SDBIP (Municipal Manager and Directors);
- K. Prepare performance plans for all staff and align the Workplace Skills Plan (WSP) with development plans;
- L. Provide monthly/quarterly status reports on progress in achieving KPI targets and with programme and project implementation;
- M. Evaluate performance on individual (1/2 yearly) and organisational levels (monthly and quarterly);
- N. Compilation of various performance reports (monthly, quarterly, mid-yearly and annually);
- O. Auditing of performance reported and portfolio of evidence (POE's) on a monthly basis;
- P. Appoint oversight committee to analyse and prepare report on improvement of performance;
- Q. Submit year-end report to various stakeholders.

# 5. Performance Management Model

The diagram below depicts the methodology of the adopted performance management model.

Figure 5: Performance management model



# 6. Strategic Key Performance Indicators

The IPMEF determines that the Key Performance Indicators should be determined through a process of public participation and this is managed through the Integrated Development Planning Process. The Strategic Key Performance Indicators and targets for a 5 year period can be found in the IDP Strategies Phase.

# 7. Roles and Responsibilities of key stakeholders in PME

The overarching roles and responsibilities of the key stakeholder in the management of performance in the organisation is presented below:

TABLE 1: KEY STA	KEHOLDERS IN PME	
STAKEHOLDERS	INVOLVEMENT	BENEFITS
Mayor	• Facilitate the development of a long term	Ensures Council ownership of SDBIP
	Vision regarding IDP and PMS.	and accounting process
	• Mayor is responsible for the performance or	
	the organisation and needs to approve the	
	SDBIP	
Executive	• Support to the Mayor	Oversight provided on implementation
Committee		of IDP and performance reporting

TAKEHOLDERS       INVOLVEMENT       BENEFITS         • Provide strategic awareness and manage the development of the IDP and PMS.       •         ortfolio       • Monitor the implementation of the PMS.       Facilitates the process of benchmarking and collaboration with other the IDP and the PMS.         councillor       • Adopt the PMS policy and approve the IDP.       Provides a mechanism for the implementation and review of PMS and
development of the IDP and PMS.         Fortfolio         • Monitor the implementation of the PMS.         Facilitates the process of benchmarking         • Review and monitor the implementation of the IDP and the PMS.         • Review and monitor the implementation of the IDP and the PMS.         • Adopt the PMS policy and approve the IDP.         Provides a mechanism for the
Fortfolio       • Monitor the implementation of the PMS.       Facilitates the process of benchmarking and collaboration with other municipalities.         Council       • Adopt the PMS policy and approve the IDP.       Provides a mechanism for the
Councillor       • Review and monitor the implementation of the IDP and the PMS.       and collaboration with other municipalities.         Council       • Adopt the PMS policy and approve the IDP.       Provides a mechanism for the provides a mechanism for provides a mechanism for provides a mechan
the IDP and the PMS.     municipalities.       Council     • Adopt the PMS policy and approve the IDP.     Provides a mechanism for the
Council       • Adopt the PMS policy and approve the IDP.       Provides       a mechanism       for       the
• Oversight role to ensure that performance implementation and review of PMS and
management processes are monitored. IDP achievement.
<b>funicipal</b> • Ensure the implementation of the IDP and theClarifiesgoals, targetsandwork
IanagerPMS.expectations of the management team,
• Communicate with the Mayor and Senior other Directors, line managers and
Management Team. individual employees.
enior • Manage departmental and individual Facilitates the identification of training
Ianagement Teamperformance.and development needs at different
• Review and report on performance. levels in the municipality.
<b>Il other Managers</b> Implement the departmental business /operational Provides an objective basis upon which
plans and monitor the individual performance to reward good performance and
plans. correcting under performance.
ndividualExecute individual performance plans.Mechanism for early warning indicators
mployees of poor performance.
<b>eporting Officer</b> • Monitor and assess work done or service Ensure quality and effective
<b>For service</b> provided as per the service delivery agreement performance of service providers.
rovider or contract.
• Report on the performance of the service
provider.
upply Chain • Manage the performance monitoring process Enhances service delivery and
Ianagementof service providers.performance.
• Report on contract management and service Addresses weak performance by service
provider performance to council quarterly. providers timeously.
Report to council annually on the performance
of service providers.
• Investigate and report on the impact of the
interventions on areas of underperformance as
part of the quarterly and annually report.
• Liaise with departments on interventions for
under-performing areas.

TABLE 1: KEY STA	KEHOLDERS IN PME	
STAKEHOLDERS	INVOLVEMENT	BENEFITS
Internal Audit	Assess the functionality, integrity, effectiveness and legal compliance with the PMS.	Enhances the credibility of the PMS and the IDP.
Representative Forums/ward committees	<ul> <li>Inform the identification of community priorities.</li> <li>Public involvement in setting Key Performance Indicators</li> </ul>	Provide a platform for the public/communities to inform and communicate with council.
Auditor-General	Audit legal compliance and performance processes.	Ensures credible and reliable performance reporting.
Performance Audit Committee	Independent oversight on legal compliance.	Provides warning signals of underperformance.
Oversight Committee	Review Quarterly Reports and Annual Report and suggest corrective action to address shortfalls.	Improved performance.

# APPROVAL PHASE

The Greater Tzaneen Municipality Council, in its meeting held on the 29<sup>th</sup> MARCH 2018, hereby approves the Draft IDP for the 2018/2019 Financial Year. The Public Participation will be done in April 2018 in all the Wards of the four clusters.